

# DATA HYGIENE REPORT

## RIGHT HONDA

11/05/2024

	Action	Records
<b>STEP: 1</b>	<b>Records Imported</b> Total records imported during downloads. This number does not include records that are not able to be imported. Records missing key data elements such as name, address, vin and transaction dates are excluded from the initial import.	<b>120,770</b>
<b>STEP: 2</b>	<b>Companies Identified</b> Records identified as companies. There are a number of factors that may flag a record as a company address. An example is the name including company key words such as "Chevrolet" or "Industries". Records with know company addresses are also flagged as companies.	<b>2,223</b>
<b>STEP: 3</b>	<b>Address Changes</b> Records Updated by the NCOA Process. When records are processes through NCOA (National Change of Address), those with a valid forwarding address are updated. Addresses that are returned as moved without forwarding address are flagged as invalid.	<b>0</b>
<b>STEP: 4</b>	<b>Undeliverable Addresses</b> Addresses that have been flagged as undeliverable by postal standardization software. All addresses are processed through CASS (Coding Accuracy Support System) and DPV (Delivery Point Validation). These processes ensure address accuracy and deliverability.	<b>50,429</b>
<b>STEP: 5</b>	<b>Household Duplicates</b> Duplicate records based on address match. Often more than one vehicle from a household has visited the dealership. Multiple records are identified to minimize duplicate mail.	<b>20,938</b>
<b>STEP: 6</b>	<b>Beyond 100 mile Radius</b> Records beyond 100 miles from the dealership. All addresses are geocoded to identify latitude and longitude. This is then used to identify distinance from the dealership.	<b>8,907</b>
<b>STEP: 7</b>	<b>Usable Records</b> Records available after the cleaning processes is completed.	<b>47,713</b>

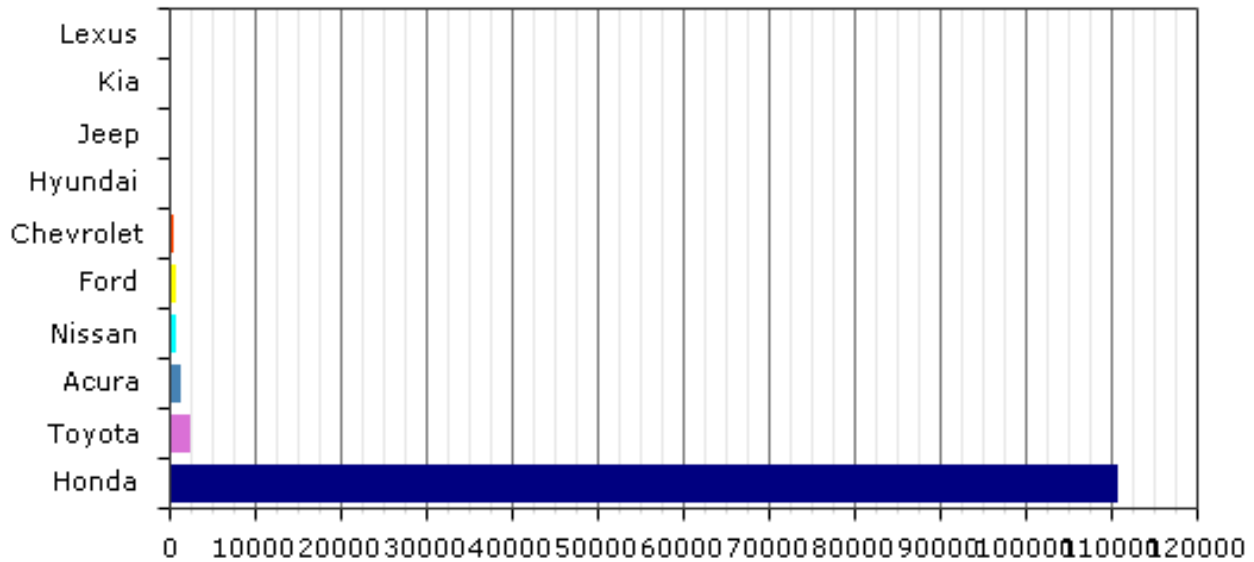
<b>Total records initially extracted from dealer:</b>	<b>120,770</b>
<b>Total records updated or removed during data cleaning:</b>	<b>82,497</b>
<b>Percent data improvement after data cleaning:</b>	<b>68%</b>
<b>Total records available after cleaning:</b>	<b>47,713</b>

# TOP 10 VEHICLE MAKES

## RIGHT HONDA

11/05/2024

### Vehicle Count By Make



<b>Honda</b>	<b>112,133</b>
--------------	----------------

Honda	110,706
Acura	1,427

<b>Toyota</b>	<b>2,731</b>
---------------	--------------

Toyota	2,454
Lexus	277

<b>Nissan</b>	<b>806</b>
---------------	------------

Nissan	806
--------	-----

<b>Ford</b>	<b>721</b>
-------------	------------

Ford	721
------	-----

<b>GM</b>	<b>613</b>
-----------	------------

Chevrolet	613
-----------	-----

<b>Hyundai</b>	<b>412</b>
----------------	------------

Hyundai	412
---------	-----

<b>Chrysler</b>	<b>333</b>
-----------------	------------

Jeep	333
------	-----

<b>Kia</b>	<b>326</b>
------------	------------

Kia	326
-----	-----

# TOP SALES AND SERVICE ZIP CODES

## RIGHT HONDA

11/05/2024

### SALES

ZIP	DIST	CITY	Count
85260	0.0	SCOTTSDALE	2209
85255	5.7	SCOTTSDALE	2088
85254	3.3	SCOTTSDALE	2028
85032	6.3	PHOENIX	1376
85050	7.9	PHOENIX	1145
85258	3.5	SCOTTSDALE	1104
85259	4.6	SCOTTSDALE	1073
85331	16.0	CAVE CREEK	1001
85268	7.9	FOUNTAIN HILLS	957
85251	8.3	SCOTTSDALE	759
85022	8.9	PHOENIX	613
85250	6.0	SCOTTSDALE	568
85024	9.8	PHOENIX	522
85085	15.4	PHOENIX	479
85383	23.3	PEORIA	453
85028	6.8	PHOENIX	431
85054	6.0	PHOENIX	422
85257	10.7	SCOTTSDALE	406
85253	6.2	PARADISE VALLEY	400
85266	11.2	SCOTTSDALE	387

### SERVICE

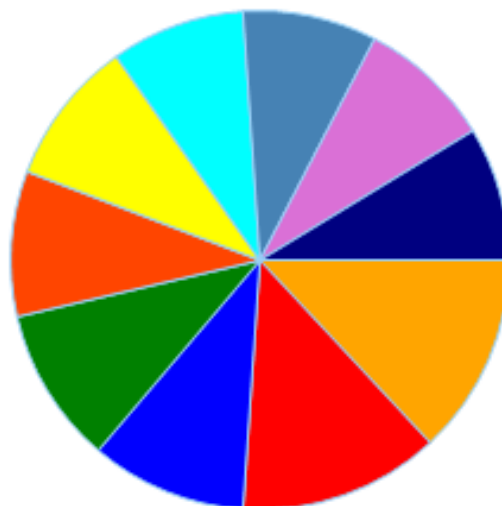
ZIP	DIST	CITY	Count
85260	0.0	SCOTTSDALE	4050
85254	3.3	SCOTTSDALE	3836
85255	5.7	SCOTTSDALE	3645
85032	6.3	PHOENIX	2168
85258	3.5	SCOTTSDALE	2070
85050	7.9	PHOENIX	1904
85259	4.6	SCOTTSDALE	1811
85331	16.0	CAVE CREEK	1680
85268	7.9	FOUNTAIN HILLS	1492
85251	8.3	SCOTTSDALE	1336
85250	6.0	SCOTTSDALE	1003
85024	9.8	PHOENIX	773
85054	6.0	PHOENIX	767
85266	11.2	SCOTTSDALE	706
85022	8.9	PHOENIX	702
85028	6.8	PHOENIX	654
85253	6.2	PARADISE VALLEY	651
85257	10.7	SCOTTSDALE	640
85262	22.0	SCOTTSDALE	625
85085	15.4	PHOENIX	615

# TOP TRADE-IN RIGHT HONDA

11/05/2024

TRADE VEHICLE PAST 365 DAYS	COUNT
Hyundai Elantra	18
Volkswagen Jetta	18
Jeep Cherokee	14
Kia Sorento	14
Jeep Grand Cherokee	13
Jeep Wrangler Unlimited	13
Acura MDX	12
BMW 3 series	12
Hyundai Santa Fe	12
Kia Soul	12
Kia Forte	11
Subaru Outback	11
Volkswagen Tiguan	11
Audi Q5	10
Hyundai Tucson	10
Dodge Grand Caravan	9
Acura RDX	8
Buick Encore	8
GMC Sierra	8
Jeep Wrangler	8
Subaru Crosstrek	8
Kia Optima	7
BMW 5 series	6
Dodge Challenger	6
Dodge Durango	6

## TOP TEN TRADES

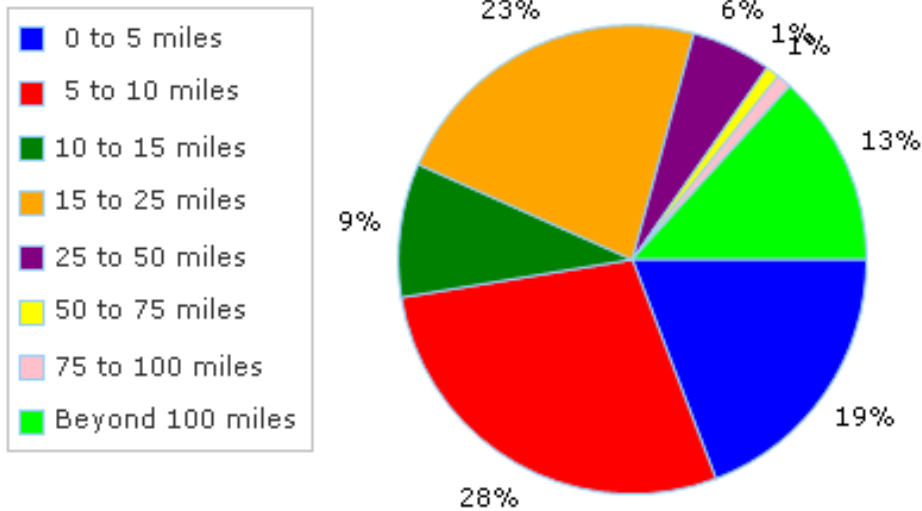


# Customer Counts by Distance & Year

## Right Honda

11/05/2024

### Customer Distance Groupings



#### 0 to 5 Miles

MILES	ZIP	CITY	Count	Total	2025	2024	2023	2022	2021	2020	2019	2018	2017	2016	2015
0.0	85260	SCOTTSDALE	4,585	4,585	44	108	128	157	103	121	149	176	203	247	3149
3.3	85254	SCOTTSDALE	4,291	8,876	36	98	123	159	104	115	172	189	185	198	2912
3.5	85258	SCOTTSDALE	2,336	11,212	23	54	49	73	61	68	87	107	81	105	1628
4.6	85259	SCOTTSDALE	2,046	13,258	15	64	56	83	58	69	78	94	101	93	1335
<b>0 to 5 Miles</b>			<b>13,258</b>	<b>13,258</b>											

#### 5 to 10 Miles

MILES	ZIP	CITY	Count	Total	2025	2024	2023	2022	2021	2020	2019	2018	2017	2016	2015
5.7	85255	SCOTTSDALE	4,119	17,377	43	93	122	153	107	151	185	162	179	236	2688
6.0	85054	PHOENIX	912	18,289	14	37	36	42	29	38	46	52	49	48	521
6.0	85250	SCOTTSDALE	1,149	19,438	13	20	25	38	27	33	51	39	53	50	800
6.2	85253	SCOTTSDALE	30	19,468	0	1	3	0	1	3	3	4	2	2	11
6.2	85253	PARADISE VALLEY	756	20,224	5	18	22	25	14	28	29	29	28	33	525
6.3	85032	PHOENIX	2,598	22,822	21	76	105	116	83	87	128	94	114	152	1622
6.8	85028	PHOENIX	774	23,596	11	18	18	25	22	19	27	32	33	44	525
7.0	85252	SCOTTSDALE	33	23,629	0	0	1	0	0	1	0	0	0	4	27
7.0	85261	SCOTTSDALE	71	23,700	0	0	0	0	1	3	1	1	3	3	59
7.0	85267	SCOTTSDALE	84	23,784	0	2	1	0	0	2	1	3	2	4	69
7.0	85269	FOUNTAIN HILLS	66	23,850	0	0	0	0	1	1	2	2	4	1	55
7.0	85271	SCOTTSDALE	7	23,857	0	0	0	0	0	1	0	1	0	0	5
7.9	85050	PHOENIX	2,202	26,059	30	55	74	76	61	74	103	88	91	116	1434
7.9	85268	FOUNTAIN HLS	56	26,115	0	1	2	0	1	2	1	0	4	7	38

7.9	85268	SCOTTSDALE	9	26,124	0	0	0	0	0	0	0	1	1	1	6
7.9	85268	FOUNTAIN HILLS	1,744	27,868	23	52	61	65	49	51	80	74	84	75	1130
8.3	85251	SCOTTSDALE	1,584	29,452	16	39	46	55	49	60	53	71	63	83	1049
8.9	85018	PHOENIX	508	29,960	2	13	14	21	14	14	19	25	23	22	341
8.9	85022	PHOENIX	941	30,901	10	30	33	51	28	39	46	35	52	43	574
9.1	85020	PHOENIX	383	31,284	4	9	7	19	21	20	15	26	22	18	222
9.3	85256	SCOTTSDALE	87	31,371	1	3	6	7	5	3	6	2	7	4	43
9.6	85016	PHOENIX	443	31,814	7	17	12	28	17	25	24	24	25	28	236
9.8	85024	PHOENIX	929	32,743	13	37	34	52	31	35	41	33	36	48	569
<b>5 to 10 Miles</b>			<b>19,485</b>	<b>32,743</b>											

10 to 15 Miles															
MILES	ZIP	CITY	Count	Total	2025	2024	2023	2022	2021	2020	2019	2018	2017	2016	2015
10.7	85257	SCOTTSDALE	779	33,522	10	19	27	35	31	31	30	38	28	30	500
11.0	85023	PHOENIX	375	33,897	10	16	19	17	18	6	16	19	25	24	205
11.2	85266	SCOTTSDALE	780	34,677	9	19	24	29	25	26	37	44	32	41	494
11.3	85014	PHOENIX	306	34,983	5	9	14	20	6	13	16	16	12	19	176
11.4	85008	PHOENIX	380	35,363	3	15	20	27	15	15	16	19	24	20	206
11.4	85021	PHOENIX	263	35,626	7	6	5	17	15	12	12	14	15	12	148
11.4	85203	MESA	221	35,847	3	11	9	13	9	17	14	8	12	8	117
11.7	85029	PHOENIX	238	36,085	2	13	13	8	15	14	10	8	18	12	125
11.7	85201	MESA	319	36,404	4	10	23	13	18	21	12	10	24	23	161
11.9	85012	PHOENIX	81	36,485	1	2	6	6	1	6	3	4	2	4	46
12.1	85027	PHOENIX	501	36,986	8	22	15	20	20	16	28	22	24	27	299
12.3	85281	TEMPE	273	37,259	3	7	15	17	12	10	15	11	18	12	153
12.5	85013	PHOENIX	195	37,454	2	9	7	13	8	8	7	14	14	13	100
12.9	85213	MESA	251	37,705	1	2	18	14	10	18	11	13	15	12	137
13.1	85006	PHOENIX	84	37,789	1	4	4	2	1	2	3	6	4	9	48
13.1	85053	PHOENIX	184	37,973	1	4	8	13	11	13	4	14	9	8	99
13.3	85015	PHOENIX	152	38,125	5	7	5	7	7	11	7	13	4	8	78
13.4	85051	PHOENIX	162	38,287	4	9	9	17	6	8	12	6	13	8	70
13.5	85211	MESA	9	38,296	0	0	2	0	0	0	0	0	0	0	7
13.5	85216	MESA	1	38,297	0	0	0	0	0	0	0	0	1	0	0
13.5	85274	MESA	4	38,301	0	0	0	0	0	0	0	1	1	1	1
13.5	85275	MESA	4	38,305	0	0	0	0	0	0	0	0	0	0	4
13.5	85277	MESA	4	38,309	0	0	0	0	1	0	0	0	0	1	2
13.6	85280	TEMPE	3	38,312	0	0	0	0	0	0	1	0	0	0	2
13.6	85285	TEMPE	8	38,320	0	0	0	1	0	0	0	0	0	3	4
14.0	85034	PHOENIX	29	38,349	0	0	3	3	2	1	1	2	1	2	14
14.2	85215	MESA	135	38,484	3	4	6	7	5	4	3	7	12	9	75
14.3	85377	CAREFREE	134	38,618	0	2	4	0	1	2	2	3	4	5	111
14.4	85017	PHOENIX	77	38,695	1	1	8	5	6	6	9	7	6	3	25
14.6	85263	RIO VERDE	209	38,904	5	8	8	15	9	9	12	13	11	9	110
14.6	85263	SCOTTSDALE	1	38,905	0	0	0	0	0	0	1	0	0	0	0
14.7	85004	PHOENIX	100	39,005	1	2	6	6	2	2	1	7	7	7	59
14.9	85001	PHOENIX	4	39,009	0	0	0	0	0	0	0	1	0	0	3
14.9	85002	PHOENIX	1	39,010	0	0	0	0	0	0	0	0	1	0	0
14.9	85010	PHOENIX	2	39,012	0	0	0	0	0	0	0	1	0	0	1
14.9	85011	PHOENIX	3	39,015	0	0	0	0	0	0	0	0	1	0	2
14.9	85030	PHOENIX	3	39,018	0	0	0	0	0	1	0	0	0	0	2
14.9	85036	PHOENIX	2	39,020	0	0	0	0	0	0	0	0	0	0	2
14.9	85046	PHOENIX	15	39,035	0	0	0	0	0	0	1	1	0	0	13
14.9	85060	PHOENIX	8	39,043	0	0	0	0	0	0	2	0	0	0	6
14.9	85061	PHOENIX	2	39,045	0	0	0	0	0	0	0	0	1	0	1
14.9	85064	PHOENIX	14	39,059	0	0	0	0	0	0	0	1	0	0	13
14.9	85066	PHOENIX	1	39,060	0	0	0	0	0	0	0	1	0	0	0
14.9	85067	PHOENIX	6	39,066	0	0	0	0	0	0	0	0	0	1	5
14.9	85068	PHOENIX	13	39,079	0	0	0	1	0	0	0	1	0	0	11
14.9	85069	PHOENIX	5	39,084	0	0	0	0	0	0	0	0	0	0	5
14.9	85070	PHOENIX	3	39,087	0	0	0	0	0	0	0	0	0	1	2
14.9	85071	PHOENIX	2	39,089	0	0	0	0	0	0	0	0	0	0	2

14.9	85076	PHOENIX	6	39,095	0	0	0	0	0	0	0	0	0	0	6
14.9	85078	PHOENIX	12	39,107	0	0	0	0	0	1	0	0	0	0	11
14.9	85079	PHOENIX	3	39,110	0	0	0	0	0	0	0	0	0	1	2
14.9	85080	PHOENIX	8	39,118	0	0	0	0	0	0	0	1	1	0	6
14.9	85082	PHOENIX	7	39,125	0	0	0	0	0	0	0	2	2	0	3
15.0	85003	PHOENIX	76	39,201	0	3	3	3	5	3	2	3	3	5	46
<b>10 to 15 Miles</b>			<b>6,458</b>	<b>39,201</b>											

15 to 25 Miles															
MILES	ZIP	CITY	Count	Total	2025	2024	2023	2022	2021	2020	2019	2018	2017	2016	2015
15.1	85282	TEMPE	413	39,614	5	6	14	17	18	25	20	37	30	18	223
15.2	85019	PHOENIX	71	39,685	2	7	7	2	4	3	4	7	6	3	26
15.3	85205	MESA	229	39,914	4	8	11	17	10	9	19	17	9	18	107
15.4	85085	PHOENIX	782	40,696	10	36	36	37	23	30	37	45	44	39	445
15.4	85306	GLENDALE	134	40,830	4	6	8	5	12	4	12	12	10	8	53
15.5	85304	GLENDALE	126	40,956	0	4	8	4	2	3	7	6	8	9	75
15.5	85327	CAVE CREEK	77	41,033	0	0	1	1	1	1	3	1	1	1	67
15.6	85202	MESA	245	41,278	2	10	15	15	9	15	11	15	11	9	133
15.7	85007	PHOENIX	62	41,340	2	1	3	4	1	0	3	1	4	4	39
15.8	85040	PHOENIX	90	41,430	0	4	5	10	5	4	5	5	3	7	42
15.8	85204	MESA	255	41,685	3	9	20	14	16	18	16	10	10	17	122
15.8	85210	MESA	169	41,854	1	5	10	13	8	6	11	12	8	14	81
15.9	85302	GLENDALE	165	42,019	5	8	8	11	5	8	8	12	12	11	77
16.0	85331	CAVE CREEK	1,926	43,945	14	55	62	76	57	61	94	88	102	88	1229
16.3	85308	GLENDALE	531	44,476	6	12	23	33	17	16	22	30	32	30	310
16.4	85083	PHOENIX	288	44,764	3	0	10	20	9	18	12	15	11	19	171
16.5	85005	PHOENIX	1	44,765	0	0	0	0	0	0	0	0	0	0	1
16.6	85301	GLENDALE	148	44,913	3	5	9	9	5	6	12	7	14	9	69
16.6	85311	GLENDALE	2	44,915	0	0	0	0	0	0	1	0	0	0	1
16.6	85312	GLENDALE	4	44,919	0	0	0	0	0	0	0	1	1	0	2
16.6	85318	GLENDALE	14	44,933	2	0	0	0	0	0	0	0	1	1	10
16.7	85310	GLENDALE	209	45,142	4	6	12	14	5	10	11	18	12	10	107
16.9	85031	PHOENIX	33	45,175	0	3	2	1	3	3	4	1	3	2	11
17.0	85009	PHOENIX	112	45,287	4	3	11	7	7	3	5	5	4	6	57
17.2	85283	GUADALUPE	3	45,290	0	0	0	2	0	1	0	0	0	0	0
17.2	85283	TEMPE	335	45,625	4	10	11	19	11	10	25	21	19	21	184
17.4	85206	MESA	173	45,798	2	4	9	14	6	10	11	13	10	10	84
17.4	85207	MESA	277	46,075	7	11	10	15	14	13	14	11	21	13	148
18.0	85385	PEORIA	4	46,079	0	0	0	0	0	0	0	1	0	0	3
18.4	85042	PHOENIX	247	46,326	3	13	11	19	16	7	22	13	14	8	121
18.4	85381	PEORIA	157	46,483	6	4	5	3	10	7	13	5	9	5	90
18.5	85303	GLENDALE	95	46,578	3	3	7	8	6	5	6	5	7	5	40
18.7	85233	GILBERT	243	46,821	3	2	12	21	17	16	11	13	11	16	121
18.7	85234	GILBERT	269	47,090	1	6	19	15	15	20	15	19	14	13	132
18.7	85299	GILBERT	8	47,098	0	0	2	1	0	0	0	0	0	0	5
18.7	85380	PEORIA	3	47,101	0	0	0	0	1	0	0	0	0	0	2
18.9	85035	PHOENIX	83	47,184	2	4	5	7	6	2	4	7	7	4	35
19.0	85033	PHOENIX	87	47,271	0	3	2	7	3	5	1	7	4	6	49
19.2	85284	TEMPE	144	47,415	1	1	7	9	9	10	6	5	14	9	73
19.3	85382	PEORIA	280	47,695	1	14	9	18	16	14	11	10	16	18	153
19.4	85044	PHOENIX	255	47,950	4	6	7	8	15	15	12	23	23	17	125
19.7	85041	PHOENIX	225	48,175	5	8	14	20	16	13	7	9	15	22	96
19.8	85208	MESA	123	48,298	2	3	12	10	4	4	6	6	8	9	59
19.8	85224	CHANDLER	294	48,592	3	7	15	23	18	14	19	13	14	20	148
19.9	85345	PEORIA	232	48,824	2	12	14	19	9	11	9	12	19	18	107
20.0	85225	CHANDLER	353	49,177	5	10	14	23	18	17	15	25	17	31	178
20.3	85043	PHOENIX	104	49,281	3	10	10	14	4	8	6	6	4	4	35
20.3	85296	GILBERT	292	49,573	5	11	14	21	11	13	23	20	22	15	137
20.3	85305	GLENDALE	80	49,653	1	3	8	7	5	3	6	4	6	3	34
20.4	85246	CHANDLER	7	49,660	0	0	0	0	1	0	0	0	0	0	6
20.4	85372	SUN CITY	6	49,666	0	0	0	0	0	1	0	0	0	0	5

20.6	85376	SUN CITY WEST	1	49,667	0	0	0	0	0	0	0	0	0	0	1
21.0	85086	PHOENIX	487	50,154	10	14	24	20	15	17	11	20	19	24	313
21.0	85086	ANTHEM	233	50,387	0	8	3	9	7	6	11	7	6	11	165
21.2	85209	MESA	228	50,615	3	15	17	23	11	13	9	12	16	13	96
21.2	85244	CHANDLER	6	50,621	0	0	0	0	0	1	1	0	0	0	4
21.2	85351	SUN CITY	94	50,715	2	3	2	13	1	2	4	7	4	8	48
21.5	85048	PHOENIX	242	50,957	2	8	7	14	9	9	17	17	17	16	126
21.6	85236	HIGLEY	4	50,961	0	0	0	0	0	0	0	0	0	0	4
22.0	85262	SCOTTSDALE	708	51,669	7	19	26	36	16	27	25	25	19	35	473
22.4	85037	PHOENIX	139	51,808	4	11	7	12	12	10	7	6	8	9	53
22.4	85295	GILBERT	324	52,132	2	8	19	25	18	13	28	18	25	12	156
22.4	85363	YOUNGTOWN	29	52,161	0	2	2	3	4	2	0	2	3	1	10
22.5	85117	APACHE JUNCTION	2	52,163	0	0	0	0	0	0	1	0	0	0	1
22.5	85120	APACHE JUNCTION	88	52,251	1	2	8	4	6	8	4	4	2	8	41
22.5	85178	APACHE JUNCTION	1	52,252	0	0	0	0	0	0	0	0	0	0	1
23.3	85383	PEORIA	645	52,897	9	18	29	55	47	28	47	37	37	40	298
23.5	85307	GLENDALE	30	52,927	1	1	1	3	2	2	1	3	1	3	12
23.6	85335	EL MIRAGE	87	53,014	1	2	8	8	7	2	5	6	5	7	36
23.8	85212	MESA	295	53,309	7	10	12	26	15	18	21	22	33	11	120
23.8	85286	CHANDLER	330	53,639	5	7	17	22	12	26	14	27	19	19	162
24.0	85119	APACHE JUNCTION	64	53,703	0	5	8	9	5	1	4	6	1	4	21
24.0	85226	CHANDLER	300	54,003	3	18	14	15	18	18	13	11	19	20	151
24.2	85392	AVONDALE	146	54,149	0	6	9	10	13	9	9	11	9	8	62
24.3	85045	PHOENIX	51	54,200	0	0	2	3	2	1	2	4	3	6	28
24.3	85297	GILBERT	196	54,396	2	3	8	19	12	10	12	14	11	16	89
24.3	85353	TOLLESON	90	54,486	3	4	6	6	9	5	7	7	3	6	34
24.7	85339	LAVEEN	219	54,705	3	6	19	16	9	15	20	15	14	14	88
25.0	85087	NEW RIVER	111	54,816	3	4	4	11	5	4	4	5	5	4	62
25.0	85329	CASHION	1	54,817	0	0	0	0	0	0	0	0	1	0	0
<b>15 to 25 Miles</b>			<b>15,616</b>	<b>54,817</b>											

25 to 50 Miles															
MILES	ZIP	CITY	Count	Total	2025	2024	2023	2022	2021	2020	2019	2018	2017	2016	2015
25.1	85378	SURPRISE	29	54,846	1	0	2	0	1	3	2	2	2	1	15
25.8	85375	SUN CITY WEST	120	54,966	3	3	6	5	5	4	9	10	5	7	63
26.2	85374	SURPRISE	151	55,117	2	2	3	6	8	7	10	14	7	6	86
26.5	85248	CHANDLER	227	55,344	3	4	10	10	7	12	12	15	12	13	129
26.5	85248	SUN LAKES	21	55,365	0	0	1	2	1	1	0	1	1	2	12
26.5	85379	SURPRISE	192	55,557	0	10	12	11	11	11	11	15	9	11	91
26.8	85309	LUKE AIR FORCE BASE	4	55,561	0	0	0	1	0	0	0	0	1	0	2
26.9	85298	GILBERT	207	55,768	3	3	9	11	11	8	9	18	13	13	109
27.2	85249	CHANDLER	262	56,030	4	7	5	11	7	13	14	12	18	19	152
27.6	85264	SCOTTSDALE	1	56,031	0	0	0	0	0	0	1	0	0	0	0
27.6	85264	FORT MCDOWELL	28	56,059	0	1	0	2	1	2	0	0	1	1	20
28.0	85373	SUN CITY	76	56,135	3	1	3	1	3	2	6	3	4	6	44
28.3	85340	LITCHFIELD PARK	169	56,304	4	7	3	11	10	11	11	11	10	18	73
28.4	85355	WADDELL	65	56,369	1	2	0	2	4	3	6	2	8	3	34
28.7	85395	GOODYEAR	132	56,501	5	2	4	11	9	8	9	13	8	6	57
29.2	85323	AVONDALE	101	56,602	4	3	8	9	5	5	7	6	7	8	39
29.4	85388	SURPRISE	104	56,706	0	6	4	10	9	8	10	7	7	7	36
29.7	85118	GOLD CANYON	39	56,745	1	1	2	4	3	1	3	3	1	2	18
29.7	85118	QUEEN VALLEY	2	56,747	0	1	0	0	0	0	0	0	1	0	0
29.8	85127	CHANDLER HEIGHTS	2	56,749	0	0	0	0	0	0	0	0	0	0	2
31.5	85387	SURPRISE	141	56,890	2	6	14	6	16	8	10	8	11	10	50
31.8	85140	SAN TAN VALLEY	186	57,076	5	7	12	9	9	7	15	8	16	6	92
32.2	85338	GOODYEAR	229	57,305	7	8	12	23	14	12	11	13	19	17	93
32.4	85142	QUEEN CREEK	316	57,621	6	1	19	31	23	19	32	25	21	22	117



34.1	85553	TONTO BASIN	9	57,630	0	0	0	0	0	0	0	1	2	1	5
34.2	85324	BLACK CANYON CITY	14	57,644	0	0	0	1	1	0	1	0	0	1	10
36.6	85143	SAN TAN VALLEY	138	57,782	4	7	6	12	6	7	10	11	12	6	57
37.7	85147	SACATON	3	57,785	0	0	0	0	0	0	0	0	0	1	2
37.7	85396	BUCKEYE	130	57,915	4	2	12	12	6	10	8	6	10	8	52
37.8	85138	MARICOPA	196	58,111	7	8	16	19	15	17	13	15	9	9	68
39.0	85361	WITTMANN	31	58,142	0	0	0	1	1	4	3	4	2	1	15
40.0	85342	MORRISTOWN	6	58,148	0	0	0	0	0	2	0	0	1	0	3
43.6	85121	BAPCHULE	2	58,150	0	0	0	0	0	0	0	0	0	0	2
46.3	85541	PAYSON	270	58,420	3	9	9	10	11	15	14	15	8	12	164
46.5	85139	MARICOPA	56	58,476	1	2	4	1	5	1	5	7	7	4	19
47.8	85173	SUPERIOR	3	58,479	0	0	0	0	0	0	0	0	0	0	3
48.1	85128	COOLIDGE	30	58,509	0	1	1	1	0	2	8	2	2	0	13
49.7	85539	MIAMI	9	58,518	0	2	0	1	0	0	0	1	1	1	3
49.9	85130	CASA GRANDE	2	58,520	0	0	0	0	0	0	0	0	0	0	2
50.0	85194	CASA GRANDE	23	58,543	0	0	3	4	0	3	2	1	1	0	9
<b>25 to 50 Miles</b>			<b>3,726</b>	<b>58,543</b>											

50 to 100 Miles															
MILES	ZIP	CITY	Count	Total	2025	2024	2023	2022	2021	2020	2019	2018	2017	2016	2015
50.9	85193	CASA GRANDE	5	58,548	1	0	0	1	0	0	0	0	0	1	2
51.2	85358	WICKENBURG	4	58,552	0	0	0	0	0	1	0	0	0	0	3
51.6	85122	CASA GRANDE	112	58,664	4	6	8	9	10	5	5	12	5	3	45
51.7	86333	MAYER	10	58,674	0	2	1	5	0	1	0	0	1	0	0
52.4	85547	PAYSON	10	58,684	0	1	0	0	0	0	0	0	0	0	9
52.8	85322	ARLINGTON	2	58,686	0	0	0	0	0	1	0	0	0	0	1
53.5	85326	BUCKEYE	124	58,810	1	3	5	13	19	12	7	8	8	6	42
53.6	85132	FLORENCE	62	58,872	1	4	5	6	2	8	5	5	3	3	20
57.1	85554	YOUNG	1	58,873	0	0	0	1	0	0	0	0	0	0	0
59.2	85131	ELOY	21	58,894	1	2	2	1	3	1	0	1	1	2	7
59.3	85532	CLAYPOOL	1	58,895	0	1	0	0	0	0	0	0	0	0	0
59.8	85354	TONOPAH	9	58,904	1	0	0	0	1	0	1	0	0	0	6
60.0	85390	WICKENBURG	27	58,931	1	1	0	3	2	1	3	0	0	2	14
60.1	85544	PINE	25	58,956	0	1	1	1	3	1	1	1	0	3	13
60.8	85123	ARIZONA CITY	5	58,961	0	0	0	2	0	0	0	0	0	2	1
61.0	85502	GLOBE	2	58,963	0	0	0	0	0	0	0	0	1	0	1
61.9	85501	GLOBE	18	58,981	0	1	1	0	2	0	2	1	1	1	9
62.7	85137	KEARNY	1	58,982	0	0	1	0	0	0	0	0	0	0	0
63.2	86322	CAMP VERDE	24	59,006	0	1	1	1	0	1	3	1	2	1	13
63.3	85362	YARNELL	2	59,008	0	0	0	0	0	0	0	0	0	0	2
63.8	86327	DEWEY	30	59,038	0	0	0	3	1	3	1	3	2	3	14
65.2	85337	GILA BEND	1	59,039	0	0	0	0	0	0	0	0	1	0	0
65.4	85141	PICACHO	1	59,040	0	0	0	0	0	0	0	1	0	0	0
66.1	86329	HUMBOLDT	1	59,041	0	0	0	0	0	0	0	0	0	0	1
67.2	86303	PRESCOTT	46	59,087	0	2	2	3	0	1	2	1	4	2	29
71.3	86302	PRESCOTT	2	59,089	0	0	0	0	0	0	0	0	1	1	0
71.3	86304	PRESCOTT	3	59,092	0	0	0	0	0	0	1	0	0	1	1
71.5	86335	RIMROCK	23	59,115	0	2	3	1	0	1	0	0	1	1	14
71.8	86326	COTTONWOOD	62	59,177	1	2	5	3	3	4	3	5	3	0	33
72.7	86312	PRESCOTT VALLEY	3	59,180	0	0	0	0	0	0	0	0	0	1	2
75.2	86301	PRESCOTT	73	59,253	1	3	1	6	5	6	5	8	5	3	30
75.3	86024	HAPPY JACK	6	59,259	0	1	0	0	0	0	0	0	0	0	5
75.5	86314	PRESCOTT VALLEY	92	59,351	0	2	5	11	4	7	8	9	8	6	32
76.1	86332	PEEPLS VALLEY	1	59,352	0	0	0	0	0	0	0	1	0	0	0
76.1	86332	KIRKLAND	4	59,356	0	0	0	0	0	0	0	0	0	0	4
76.5	86336	SEDONA	53	59,409	3	1	0	4	2	0	3	1	1	4	34
76.9	86315	PRESCOTT VALLEY	24	59,433	0	1	2	1	3	1	1	3	0	2	10
77.4	85145	RED ROCK	5	59,438	0	0	0	0	0	0	1	1	1	1	1

77.7	86331	JEROME	1	59,439	0	0	0	0	0	0	0	0	1	0	0
78.2	86325	CORNVILLE	22	59,461	0	0	1	0	0	1	0	1	2	1	16
78.8	85631	SAN MANUEL	1	59,462	0	0	0	0	0	0	0	0	0	0	1
78.9	85192	WINKELMAN	1	59,463	0	0	0	0	0	0	0	1	0	0	0
80.3	86351	SEDONA	40	59,503	0	1	0	1	1	1	1	3	5	4	23
82.9	86338	SKULL VALLEY	1	59,504	0	0	0	0	0	0	0	0	0	0	1
84.4	85658	MARANA	17	59,521	1	1	0	0	0	0	1	2	0	2	10
85.0	86324	CLARKDALE	19	59,540	0	0	1	1	0	1	0	0	1	0	15
86.4	86340	SEDONA	3	59,543	0	0	0	0	0	0	1	0	0	0	2
87.3	86339	SEDONA	8	59,551	0	0	0	0	0	0	0	0	0	2	6
87.3	86341	SEDONA	1	59,552	0	0	0	0	0	0	0	0	0	0	1
88.1	85653	MARANA	19	59,571	0	0	2	2	3	2	1	1	3	1	4
89.1	86323	CHINO VALLEY	29	59,600	0	0	1	3	0	2	1	2	2	3	15
90.6	85623	ORACLE	12	59,612	1	0	1	0	2	0	1	0	4	0	3
92.0	85933	OVERGAARD	15	59,627	0	0	0	0	0	0	2	0	0	1	12
92.2	86017	MUNDS PARK	7	59,634	0	0	0	0	0	0	0	0	1	1	5
92.7	85755	TUCSON	15	59,649	1	0	3	1	3	0	2	0	0	0	5
92.7	85755	ORO VALLEY	11	59,660	0	0	0	0	0	2	1	2	0	0	6
92.7	86305	PRESCOTT	75	59,735	1	2	3	9	3	3	5	3	2	4	40
93.5	85348	SALOME	1	59,736	0	0	0	0	1	0	0	0	0	0	0
93.9	85742	TUCSON	43	59,779	0	3	1	1	2	1	5	3	4	5	18
94.5	85739	TUCSON	22	59,801	0	1	0	2	1	1	2	5	0	1	9
95.1	85530	BYLAS	1	59,802	0	0	0	0	0	0	0	0	0	0	1
97.1	85941	WHITERIVER	1	59,803	0	0	0	0	0	0	0	0	0	0	1
97.4	85934	PINEDALE	2	59,805	0	0	0	0	0	0	0	0	0	0	2
97.5	85737	TUCSON	26	59,831	1	0	1	2	1	1	2	2	1	0	15
97.5	85737	ORO VALLEY	8	59,839	1	0	1	0	0	0	2	1	1	0	2
98.5	85743	TUCSON	29	59,868	1	0	1	4	1	2	2	2	3	1	12
98.8	86334	PAULDEN	4	59,872	0	1	1	1	0	0	0	0	0	0	1
99.1	85321	AJO	6	59,878	1	0	0	0	0	0	0	0	0	1	4
99.2	85741	TUCSON	22	59,900	0	2	0	2	3	0	2	2	2	1	8
<b>50 to 100 Miles</b>			<b>1,357</b>	<b>59,900</b>											