

Get Trailforks Pro with Outside+ Start 14-Day Free Trial

close



Mountain Bike

Search for Trails, Regions, e

search

Home Map Trails Routes Reports Ride Log Events Apps More

Get Trailforks Pro

United States » Indiana » Southern Indiana » Warrick County » Lynnville » Interlake Offroad State Recreation Area

001 Multi-Use - All Uses / multi-use trail ▲

Overview

Stats

Photos (0)

3D Tour

Videos (0)

Reports (0)

Comments (0)

Ride Logs

Leaderboard

Add / Edit

1.3

miles

Distance

29 ft

Climb

-88 ft

Descent

565 ft

High Point

Status:

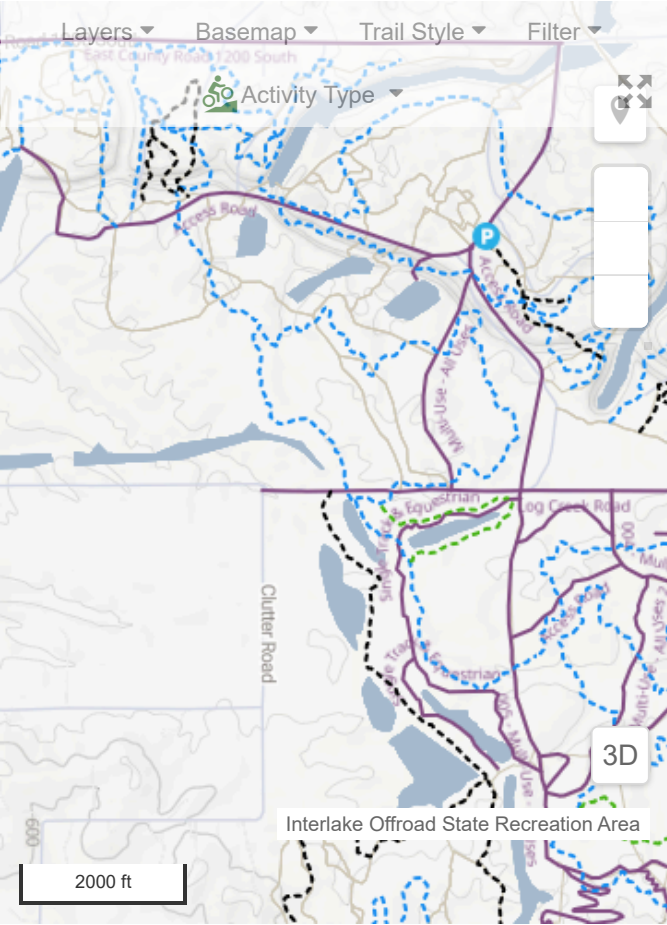
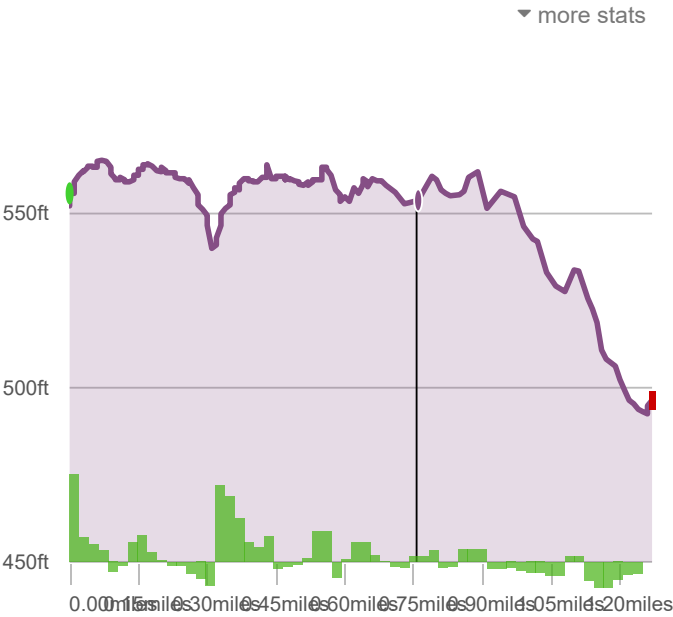
☆☆☆☆☆

no votes yet

Completed

Check-in

view (6)



Directions to 001-multiuse-all-uses trailhead (38.213710, -87.220780)

Photos



Details

No photos have been added for 001 Multi-Use - All Uses yet, [add a photo](#).

No

- Activities:
- Mountain Bike
- Horse
- Dirtbike/Moto
- ATV/ORV/OHV

Riding Area:

Interlake Offroad State Recreation Area

Lynnville, Indiana

Difficulty Rating:

Access Trail or Doubletrack

[Rate](#)

Local Popularity:

5 in Mountain Biking [\[+\]](#)

Trail Type:

Dirt/Gravel Road

Direction:

Both Directions

Physical Rating:

Easy

OSM Way:

#155432128

Vehicle Info

Max Width:

72 inches

[View More...](#)

Recent Activity on Trail

Past Week	6 Months	All
0 rides	0 rides	0 rides
		Last: Sep 10, 2017

001 Multi-Use -...

[update trails status or condition](#)

Trail Reports

no reports have been added for 001 Multi-Use - All Uses yet, [add a trail report](#).

Trail reports are used to indicate a trails current condition and inform builders and other riders about any issues on a trail.



Reviews / Comments

No reviews yet, be the first to write a review or ask a question.
Use [trail reports](#) to comment on trail conditions.

Post a Comment

Submit

Nearby Trails Interlake Off...

- ▲ Access Road 856 ft

▲ Main Staging Area

Access Road 869 ft

▲ Main Staging Area 869 ft

▲ Access Road 1,430 ft

▲ Access Road 1,516 ft
- Interlake Offroad State Recreation Area Trails


Interlake Offroad State Recreation Area Trail Map

Interlake Offroad State Recreation Area Trail Reports

Local Weather


Oakland City

11th Thu




37°F - 38°F
humidity: 68
sunset: 5:29 pm

12th Fri




35°F - 41°F

13th Sat



18°F - 35°F



14th Sun





8°F - 16°F


FB Tweet Pin


[embed 001 Multi-Use - All Uses trail on your website](#)


Updated on Tue 2024-04-02 @ 1:54pm
Submitted on Wed 2024-03-27 @ 7:49am
By [WillieJacobsz](#)  TRAILFORKS  & [contributors](#)
#739324 - 91 views

 Follow/Subscribe

 Add To Favorites

 Flag

 Download



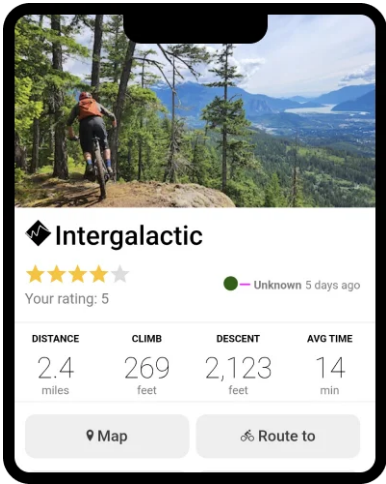


[edit] [activity log for 001 multi-use - all uses multi-use trail trail]

Hit the Trail

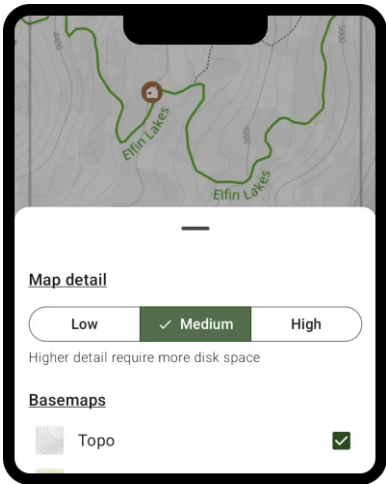
Open in App

Get this trail on your phone instantly.



Download Trail

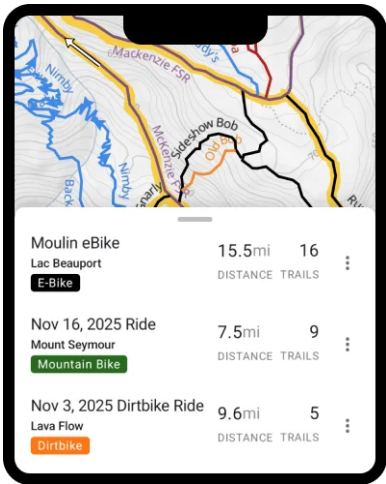
Save to wishlist, Garmin & download.



Find Related Routes

Find routes and users activities that include this trail.





Outside

- [About](#)[Pro](#)[Sign Up!](#)
- [Features](#)[Blog](#)[Tools](#)
- [Contact](#)[Widgets](#)[Garmin](#)
- [Privacy Policy](#)[Sitemap](#)[Help](#)
- [Trail Associations](#)
- [Affiliates](#)
- [Support Forum](#)
- [Cookie Preferences](#)

Download The App



0.055170 ms
Copyright © 2025. Outside Interactive Inc. All rights reserved.

