

Maharashtra Census Report

Predicted 2021 & 2031 Population Report



महाराष्ट्र शासन



[GO TO DASHBOARD](#)



Population Snapshot (2001–2011)



97M

Population of 2001

112M

Population of 2011

51.16K

Population_Density_2011

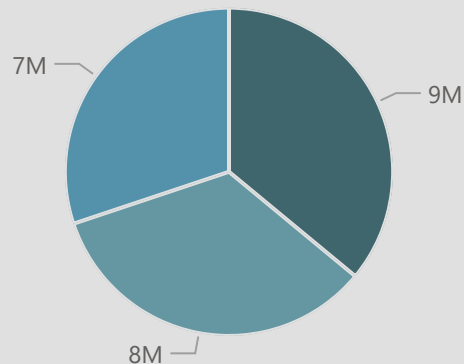
49.64K

Population_Density_2001

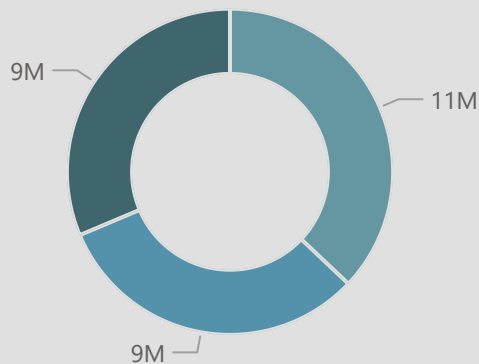
1.39%

Avg Annual_Growth_Rate

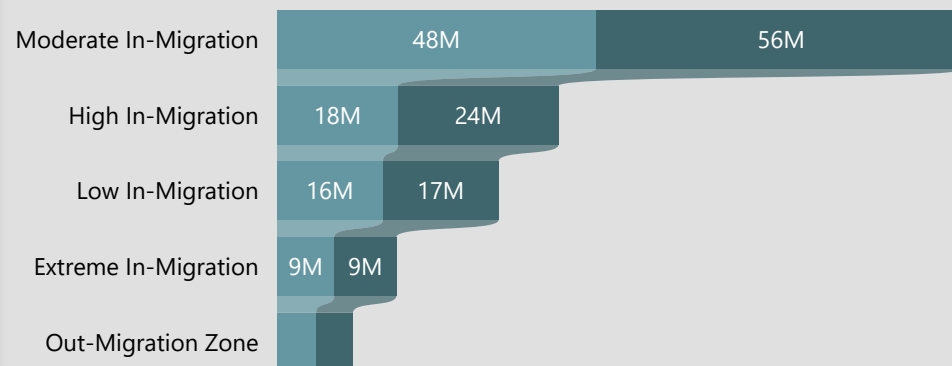
Population of 2001 by District



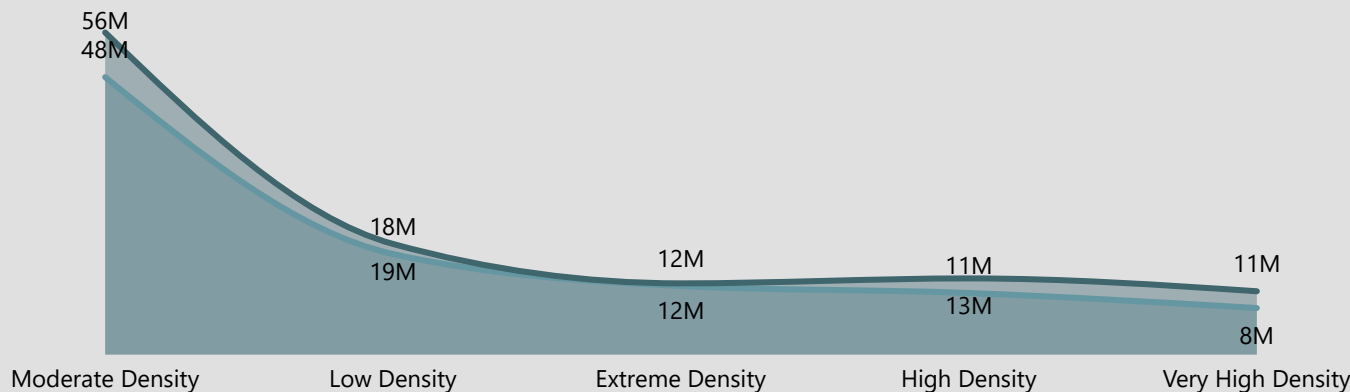
Population of 2011 by District



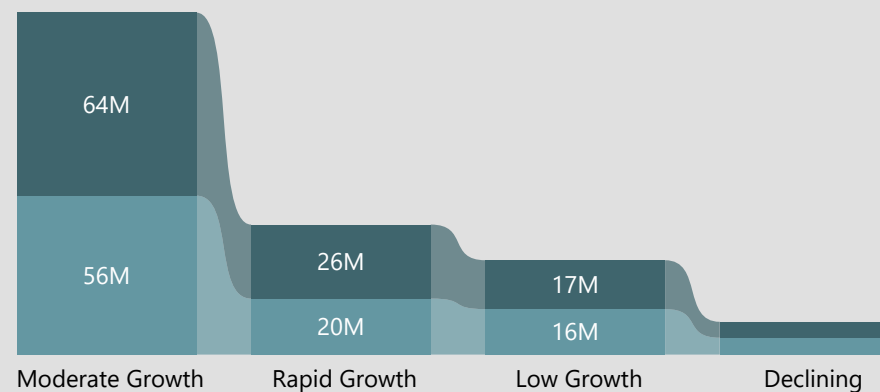
Population of 2001 vs 2011 by Migration Zone



Population of 2001 vs 2011 by Urban Pressure Category



Population of 2001 vs 2011 by Growth Category



Pandemic Impact on Population (2021)

30.57M

Population of 2021 without Pandemic

30.51M

Population of 2021 with Pandemic

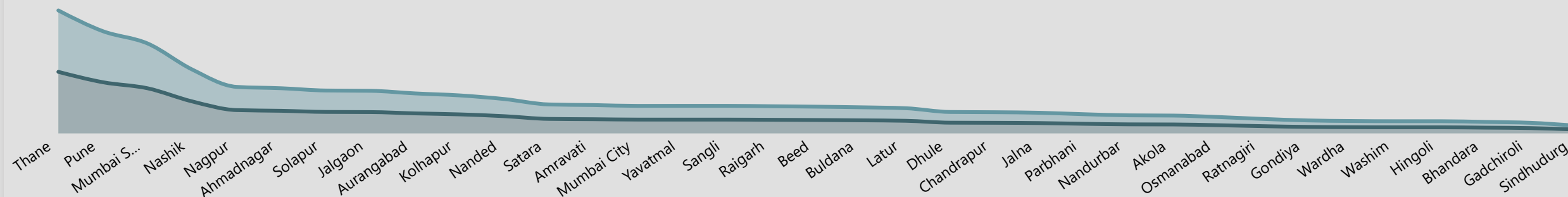
371.45

Avg Covid Exposure Index

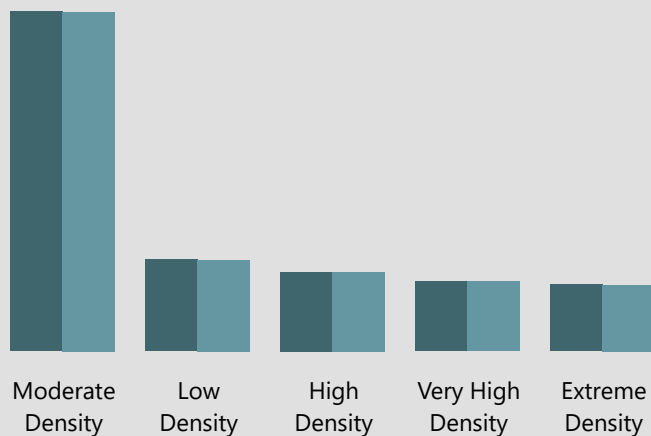
16.99K

Avg Pandemic Deaths_2021

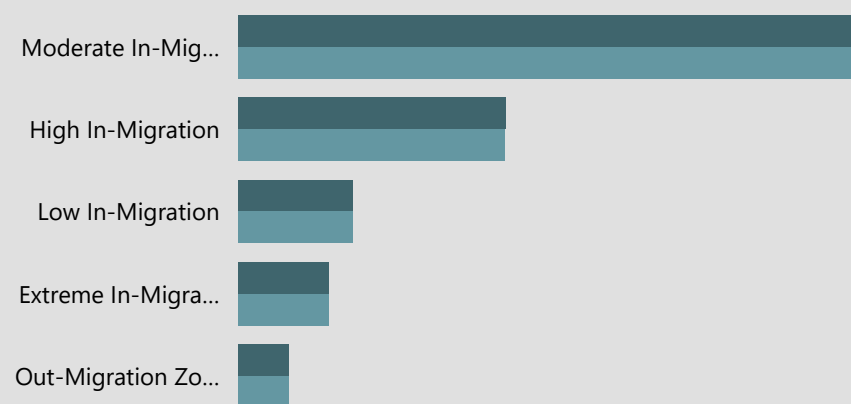
Pandemic vs without Pandemic 2021 Population by District



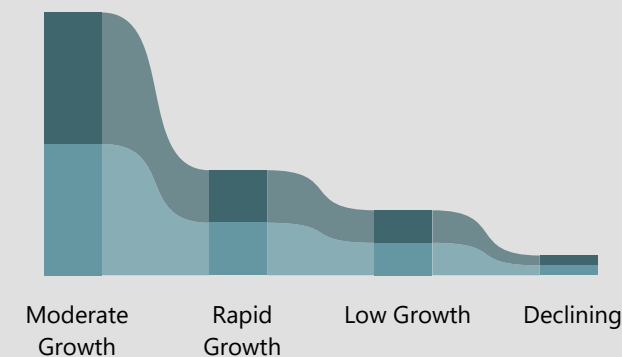
Pandemic vs without Pandemic 2021 Population by Urban Pressure Category



Pandemic vs without Pandemic 2021 Population by Migration Zone



Pandemic vs without Pandemic 2021 Population by Migration Zone



Predicted Population Snapshot (2021–2031)

30.51M

Calculated 2021 Population

29M

ML Predicted Population of 2021

1.53M

Population 2021 Error

36.10M

Calculated 2031 Population

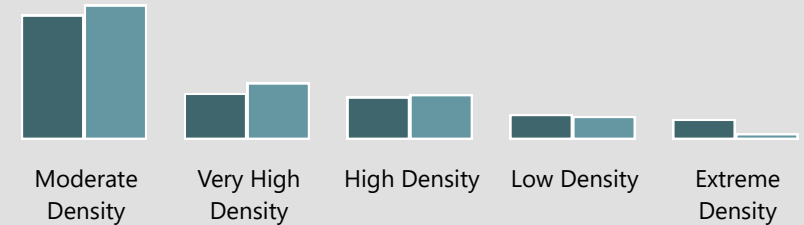
33M

ML Predicted Population of 2031

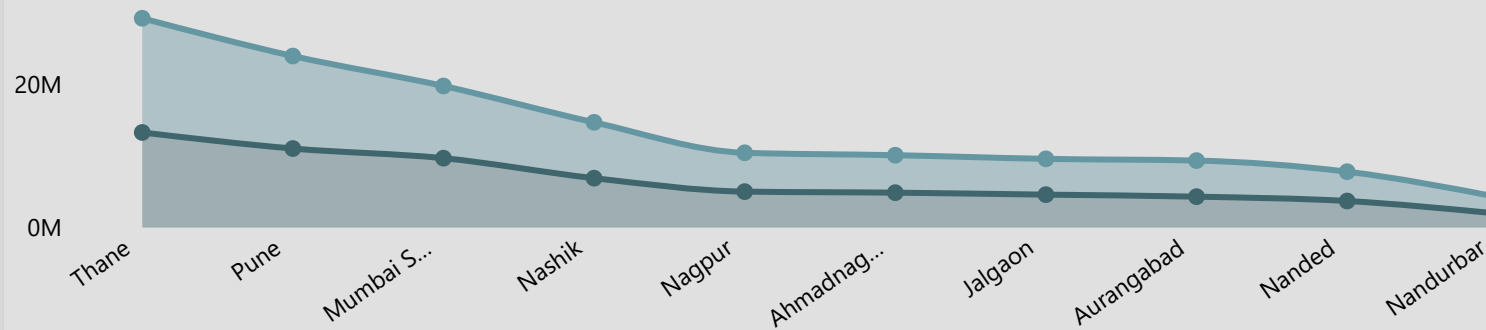
2.72M

Population 2031 Error

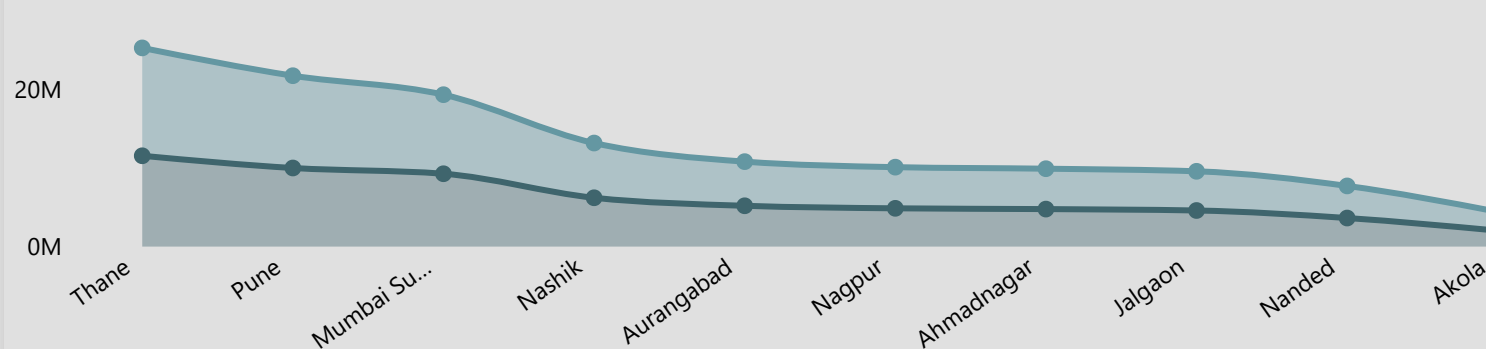
Population 2021 vs 2031 Error by District



Top 10 Districts by Calculated Population of 2021 vs 2031



Top 10 Districts by Predicted Population of 2021 vs 2031



District	Population 2021 Error	Population 2031 Error
Ahmadnagar	86,823.04	74,595.40
Akola	-110,302.80	-362,001.52
Amravati	114,800.94	189,122.00
Aurangabad	-890,709.54	-597,211.76
Beed	-97,306.83	26,945.33
Bhandara	-78,959.78	-95,635.84
Buldana	-20,958.65	-38,185.25
Chandrapur	24,930.33	-68,255.30
Dhule	120,840.86	125,688.82
Gadchiroli	-105,180.22	-80,364.23
Gondiya	64,909.73	57,754.72
Hingoli	-59,103.26	-76,615.88
Jalgaon	-10,329.01	-5,156.49
Jalna	63,325.74	42,140.27
Kolhapur	-104,466.72	-116,903.74
Latur	-88,918.20	-30,682.03
Mumbai City	-1,318,057.89	-1,587,460.79
Mumbai Suburban	387,996.78	-16,494.13
Nagpur	135,325.86	164,891.97
Nanded	63,017.90	-3,849.21
Total	1,338,885.14	1,637,811.34