













Land Use Overview: Beverly, Chicago, IL

Land Use 2018

	Single Family	1,046.33 Acres (51.34%)
	Multi-Family	58.4 Acres (2.87%)
	Commercial	65.12 Acres (3.2%)
	Industrial	0.54 Acres (0.03%)
	Institutional	43.09 Acres (2.11%)
	Open Space	257.61 Acres (12.64%)
	Transit/Utility	548.81 Acres (26.93%)
	Vacant	8.13 Acres (0.4%)
	Other	
	Water	

