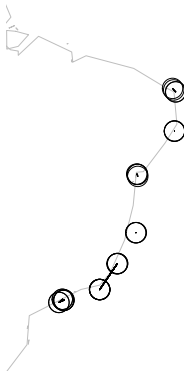
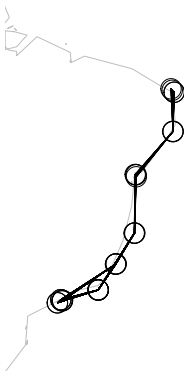


# Influence of different neighborhood distances


**N=3**



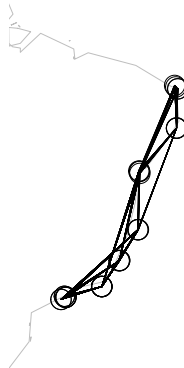
**N=6**




**N=9**




**N=12**




**N=15**



**N=18**



**N=20**



**N=24 lat-long**

