







Fire Hydrants Location



Legend

-  Supply
-  Water Demand Nodes
-  PIPING
-  Revised Boundary
-  World Street Map

Coordinate System: WGS 1984 Transverse Mercator
Projection: Transverse Mercator
Datum: Hartebeesthoek 1994
False Easting: 0.0000
False Northing: 0.0000
Central Meridian: 19.0000
Scale Factor: 1.0000
Latitude Of Origin: 0.0000
Units: Meter

Sources: Esri, HERE, Garmin, USGS, Intermap, INCREMENT P, NRCan, Esri Japan, METI, Esri China (Hong Kong), Esri Korea, Esri (Thailand), NGCC, (c) OpenStreetMap contributors, and the GIS User Community, Source: Esri, Maxar, Earthstar Geographics, and the GIS User Community

0 0.075 0.15 0.3 0.45 0.6
Kilometers

1:5 000

