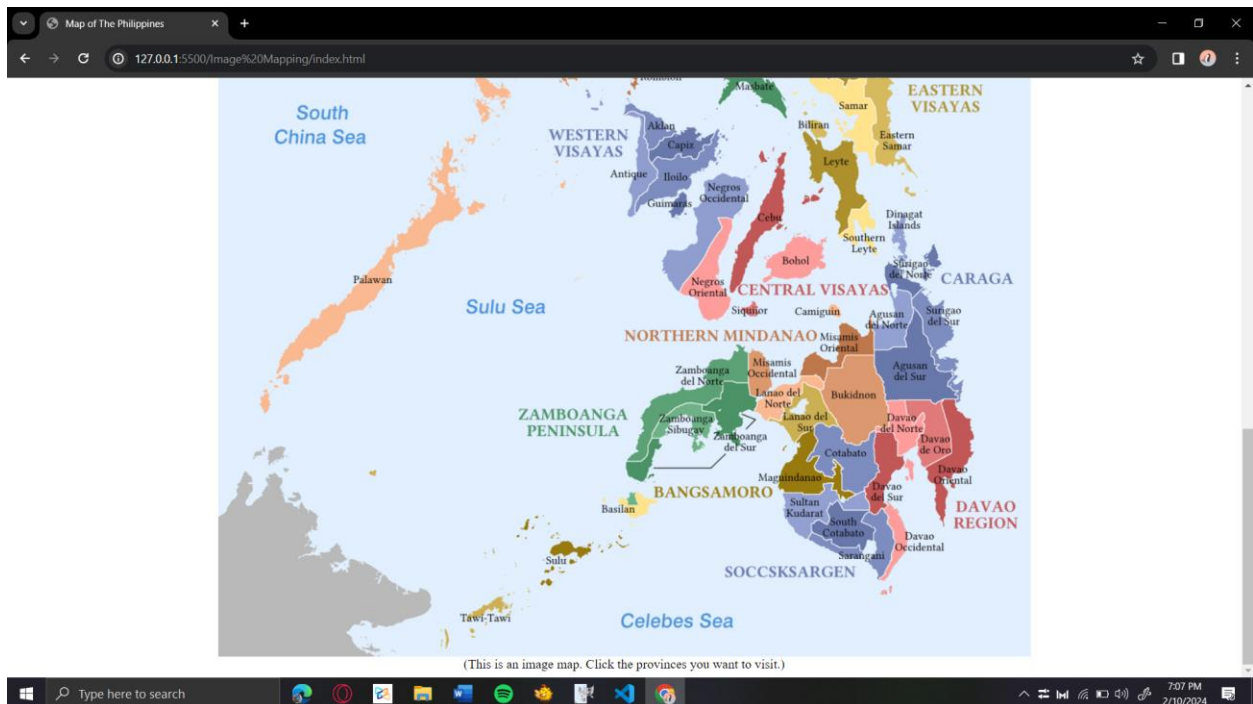
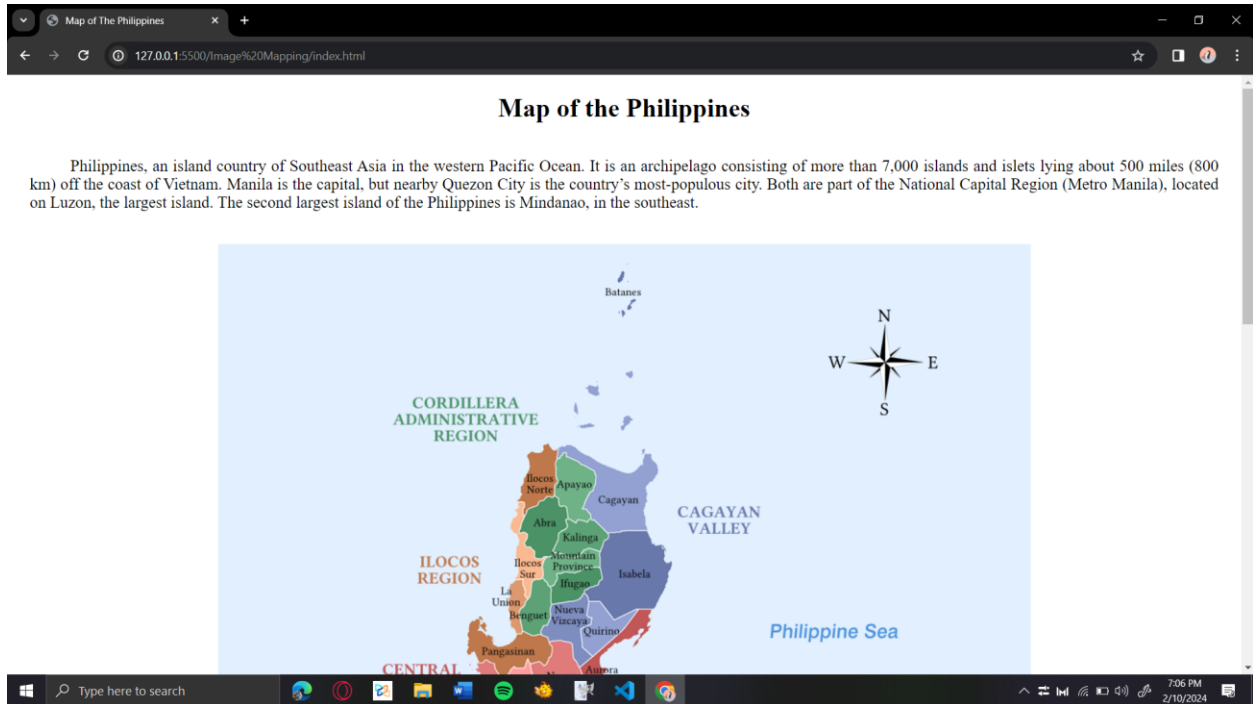


Lubay, Robert Deniel M.

BSCS 2A



Batanes Province Information

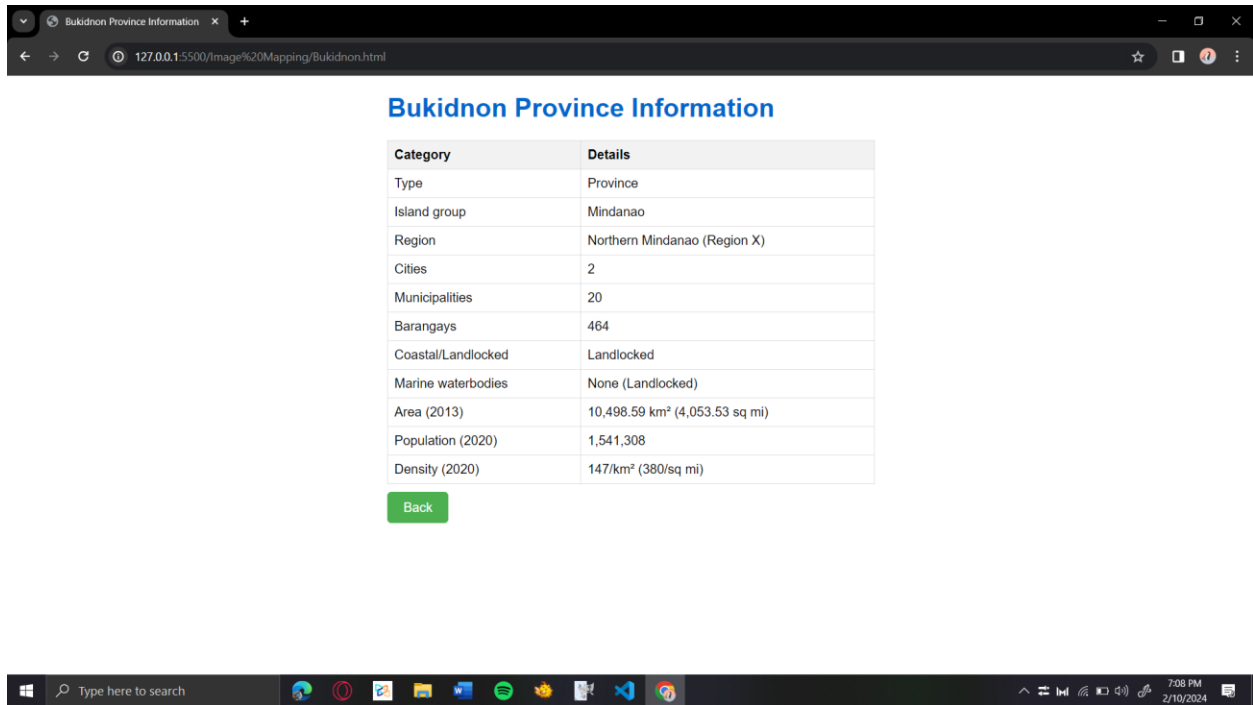
Category	Details
Type	Province
Island group	Luzon
Region	Cagayan Valley (Region II)
Cities	0
Municipalities	6
Barangays	29
Coastal/Landlocked	Coastal
Marine waterbodies	South China Sea, Luzon Strait (Bashi Channel), Balintang Channel
Area (2013)	203.22 km² (78.46 sq mi)
Population (2020)	18,831
Density (2020)	93/km² (240/sq mi)

Back

Leyte Province Information

Category	Details
Type	Province
Island group	Visayas
Region	Eastern Visayas (Region VIII)
Highly urbanized cities	1
Cities	2
Municipalities	40
Barangays [note]	1,503
Coastal/Landlocked	Coastal
Marine waterbodies	Philippine Sea, Visayan Sea, Camotes Sea, Samar Sea
Area (2013) [note]	6,335.44 km² (2,446.13 sq mi)
Population (2020) [note]	1,776,847
Density (2020) [note]	280/km² (726/sq mi)

Back



HTML codes here.

https://drive.google.com/drive/folders/1NXEbDYmqbetdKZspO_0Iq29Y86dS1Utx?usp=sharing