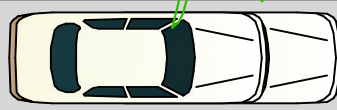


SK REAL TECH

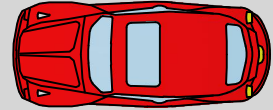
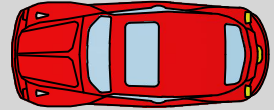


KMP

PROPOSED METRO



KMP



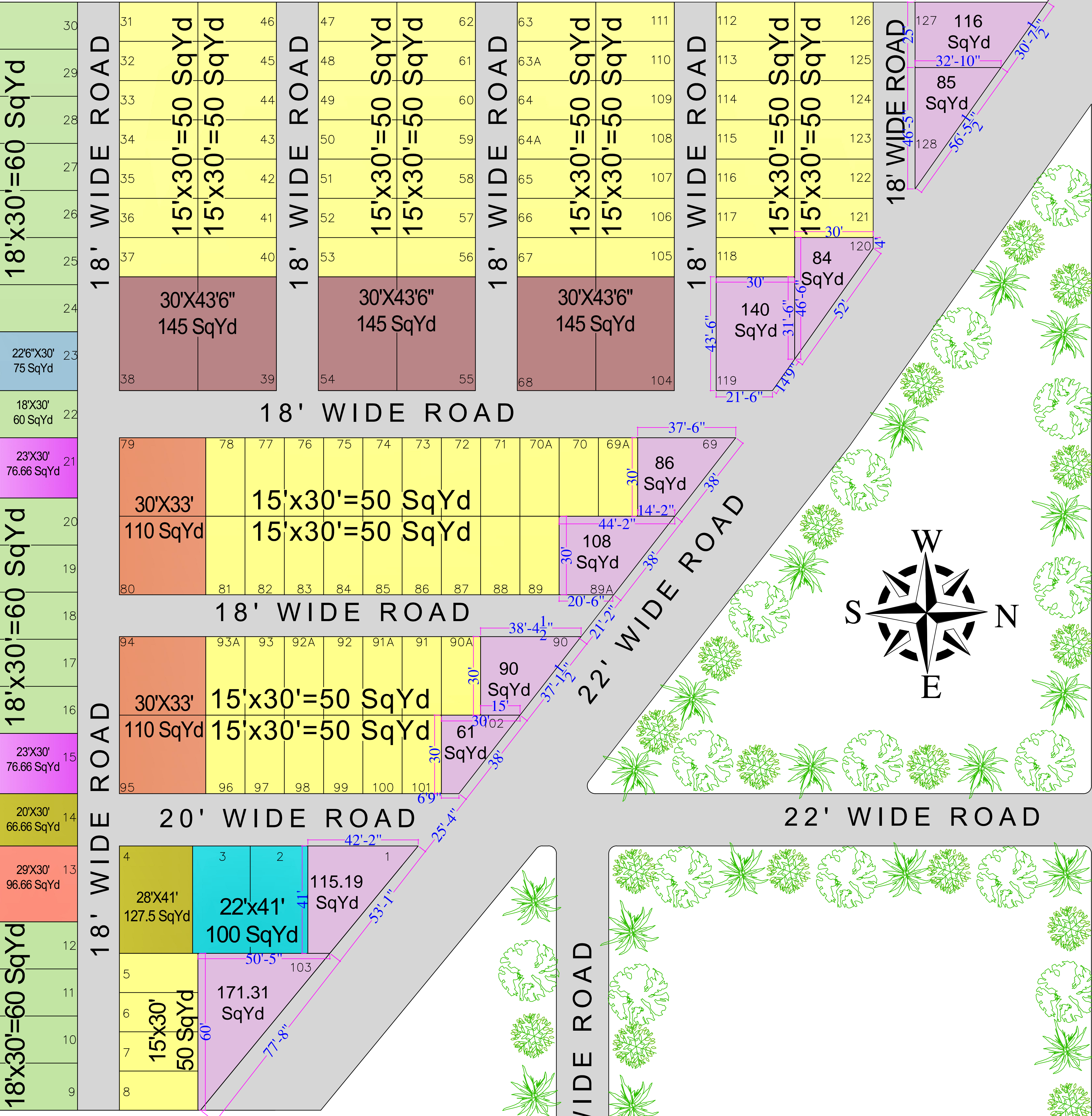
TO MANDKOLA

SAI DHAM



TEMPEL


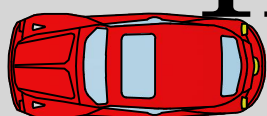
:- LEGEND :-			
Total Land Area = 11477.69 Sq. Yds.			
Total Plots Area = 8705.09 Sq. Yds.			
Total Road Area = 2772.6 Sq. Yds.			
Colour Ind.	Sr. No. of Plots	Plots Size in sq. yds	No.of Plots
	1	115.19	1 Nos.
	2,3,	100	2 Nos.
	4	127.5	1 Nos.
	5-8,31-37,40-53,56-67,69A-78,81-89,90A-93A,96-101,105-118,121-126,	50	92 Nos.
	9-12,16-20,22,24-30,	60	17 Nos.
	13	96.66	1 Nos.
	14	66.66	1 Nos.
	15,21,	76.66	2 Nos.
	23,	75	1 Nos.
	38,39,54,55,68,104,	145	6 No.
	63-67,	70	5 No.
	103,	171.31	1 No.
	69,	86	1 No.
	89A,	108	1 No.
	90,	90	1 No.
	102,	61	1 No.
	119,	140	1 No.
	120,	84	1 No.
	127,	116	1 No.
	128,	85	1 No.
	79,80,94,95,	110	4 No.
TOTAL PLOT - 142 NOS.			



KEY DISTANCES

GURGAON TO SITE	30 K.M.
SOHNA TO SITE	10.2 K.M.
PROPOSED PLAN RAILWAY STATAION	4 K.M.
KMP EXPRESSWAY	1 K.M.
EDUCATIONAL HUB	3 K.M.
WESTON RESORT	4 K.M.
NATIONAL HIGHWAY	3 K.M.
IMT SOHNA	4 K.M.
GOVT. SCHOOL	2 K.M.
IMT ROJKA MEO	3 K.M.
GOLD SOUK	2.5 K.M.

KHADLI ROAD



TO SILANI