

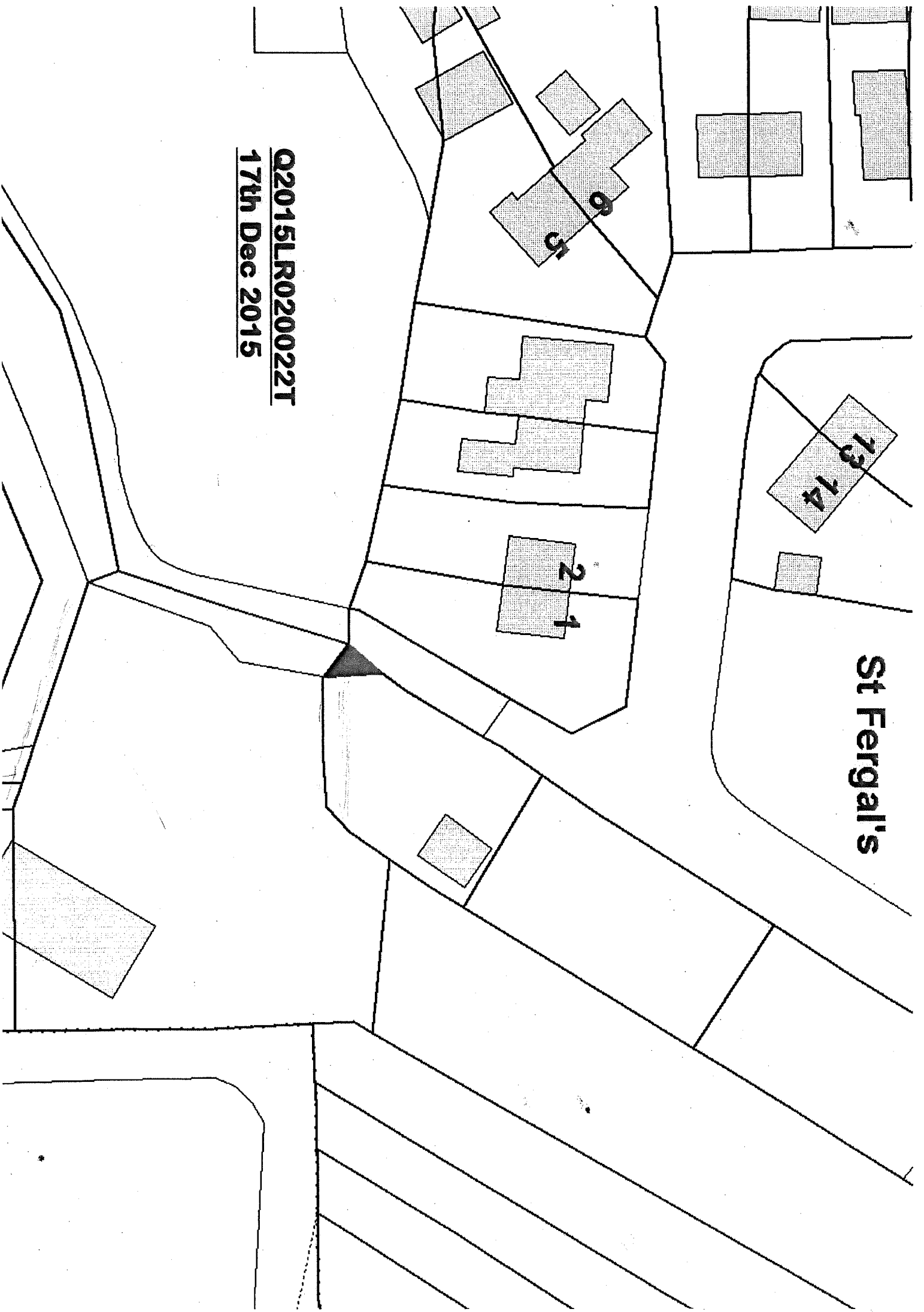
St Fergal's

13  
14

6  
5

2  
1

Q2015LR020022T  
17th Dec 2015



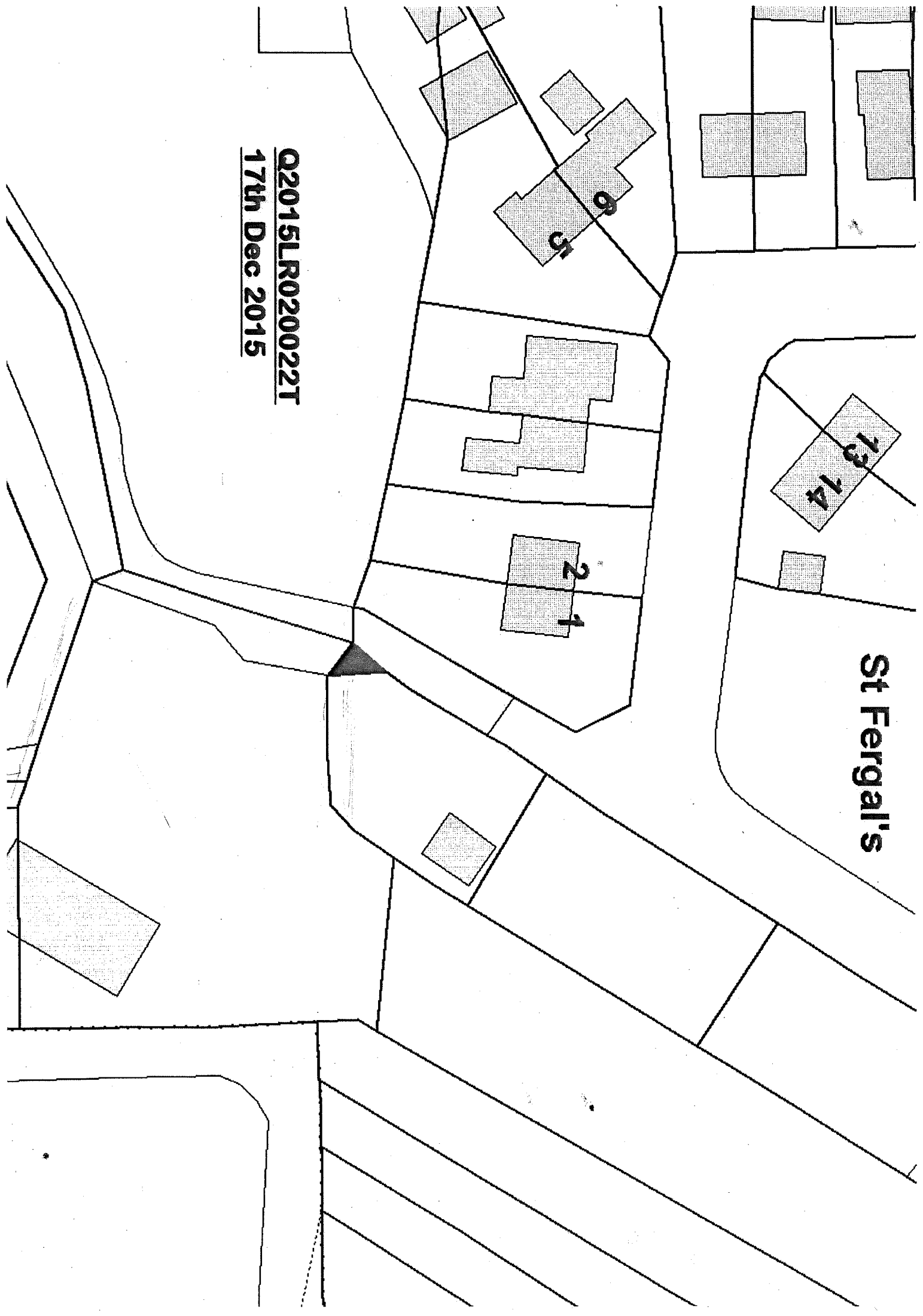
**St Fergal's**

**13 14**

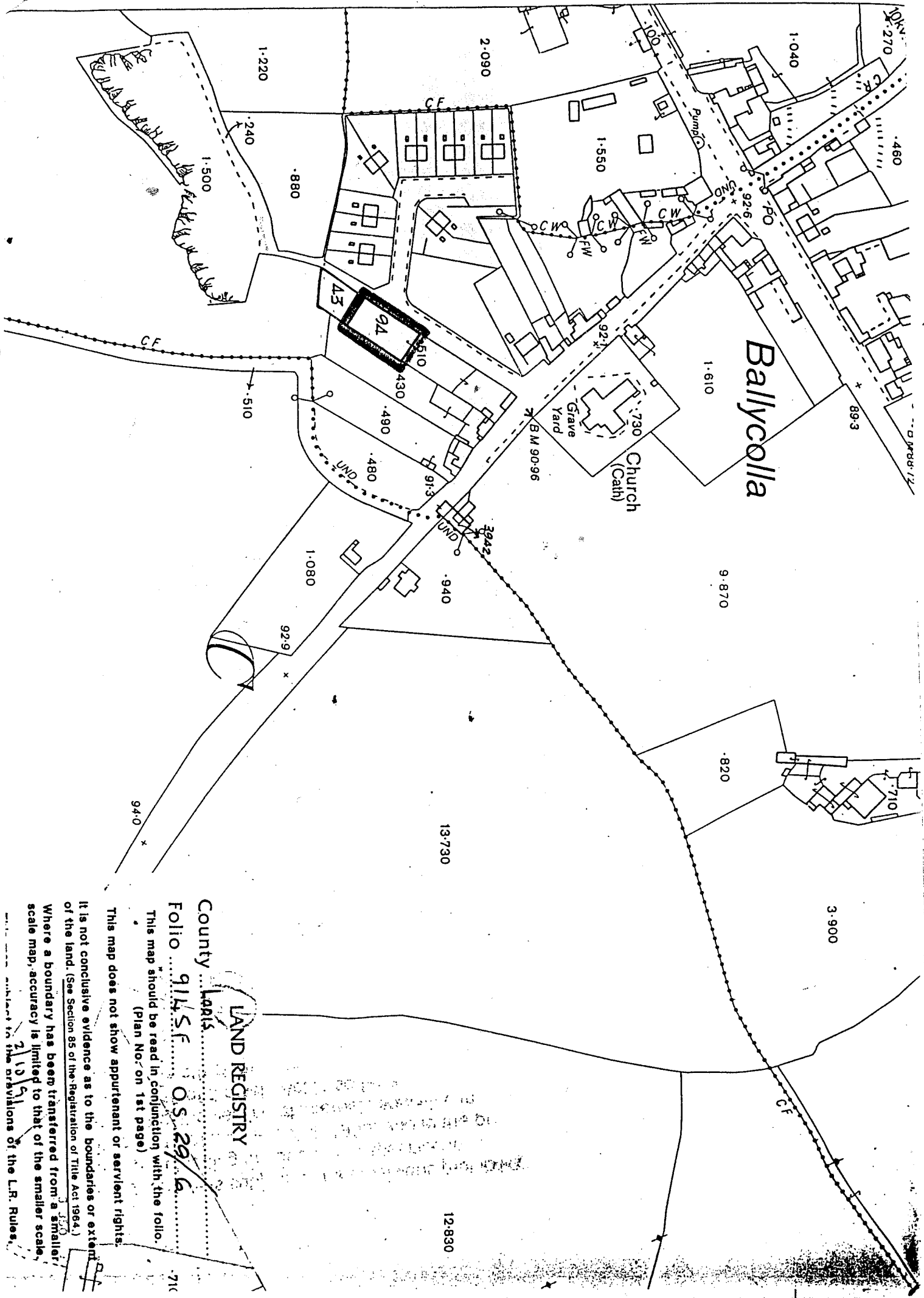
**6 5**

**2 1**

**Q2015LR020022T**  
**17th Dec 2015**



0502 22044



LAND REGISTRY

County Lais

Folio 914 SF OS 29/6

This map should be read in conjunction with the folio (Plan No on 1st page)

This map does not show appurtenant or servient rights.

It is not conclusive evidence as to the boundaries or extent of the land. (See Section 85 of the Registration of Title Act 1964.)

Where a boundary has been transferred from a smaller scale map, accuracy is limited to that of the smaller scale.

210/51