


T1.lat1

550


2500





T1.lat2


550


2500


























T2.lat1

550


2500





T2.lat2


550


2500


























T3.lat1

550


2500





T3.lat2

550

2500









T3.ser.front

200


638



T3.ser.long

200


501



T3.ser.right


200

501




T3.ser.back

200




638



T3.ser.front

200


638



T3.ser.long

200


501



T3.ser.right

200

501








T3.ser.back

200

638








T4.lat1

550


2500





T4.lat2

550

2500







T4.ser.front

200

638






T4.ser.long

200


501



T4.ser.right

200


501




T4.ser.back

200

638






T4.ser.front

200


638



T4.ser.long

200


501



T4.ser.right


200

501




T4.ser.back


200





638



































T5.spate

932

2500



T5.lat1

500

2500



T5.lat2

550


2500

A vertical gray bar with a black outline, representing a data range from 0 to 2500. The bar is positioned on the left side of the image. The value 550 is labeled at the top of the bar, and 2500 is labeled to the left of the bar, indicating the total height or range.

T6.lat1

500


2500



T6.lat2

500

2500






T6.jos

500


1464



T6.sus

500


1464



T6.pol

480

1464



T6.pol

480

1464

