







NO.	SYMBOL	DESCRIPTION	USED
1		OLD CONCRETE MARK (FOUND)	✓
5		NEW PIPE	✓
13		EARTH DRAIN	✓
19		SLOPE	✓
21		TAR ROAD	✓
22		TRACK	✓

SURVEYOR

JURUKUR KHOO

(JURUKUR TANAH BERLESEN)

No.11-B, Jalan Jaguh 1
Taman Harmoni 2, 81300 Skudai, Johor.

Tel : 07-556 8915, Fax 07-556 3915
email : jkland121@yahoo.com.

Sr.ERNEST KHOO HOCK OON

B.Eng. (Geomatics) Hons, M.Sc. (LAD)
M.R.I.C.S., M.R.I.S.M., M.A.A.L.S.,
Certificate Underground Utility & Mapping (LJT 083)
Hydrographic Surveyor, Category A (IH0/FIG/ICA)
Land Surveyor, Licensed under Act 458 (Revised 1991)

SURVEYED BY	RASHIDI	16.01.2019
DRAWN BY	MSMI	18.01.2019
CHECKED BY	TTC	25.01.2019
STD SHEET	51 C & 58 A	
SCALE	1 : 750 (A2)	
WORK ORDER NO	1901/015	
PLAN NO	KH/T002/19/P1	