

Project Edit View Layer Settings Plugins Vector Raster Database Web Processing Help



Browser



PostGIS

svr

agents

public

simdata

actors

actors

braking

braking

map_test

precondition


precondition

status

MSSQL

DB2

Layers

☒ precondition☒ precondition☒ braking☒ planet_osm_polygon☒ planet_osm_line☒ actors☒ map_test

Type to locate (Ctrl+K)

1 legend Coordinate -278242.0,6674926.4

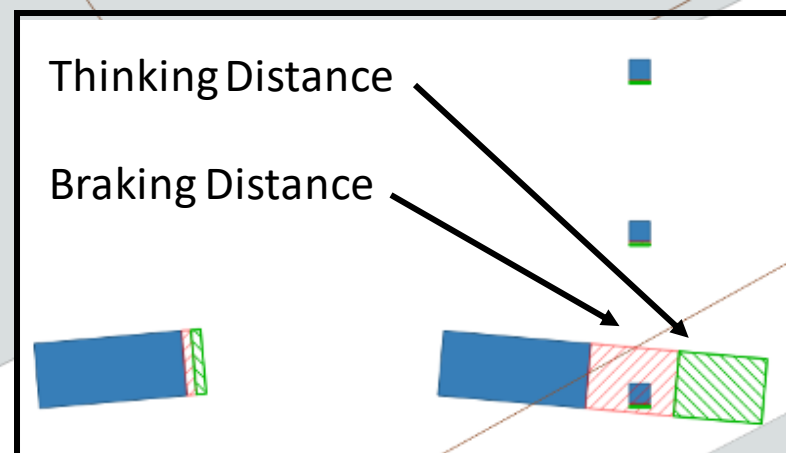
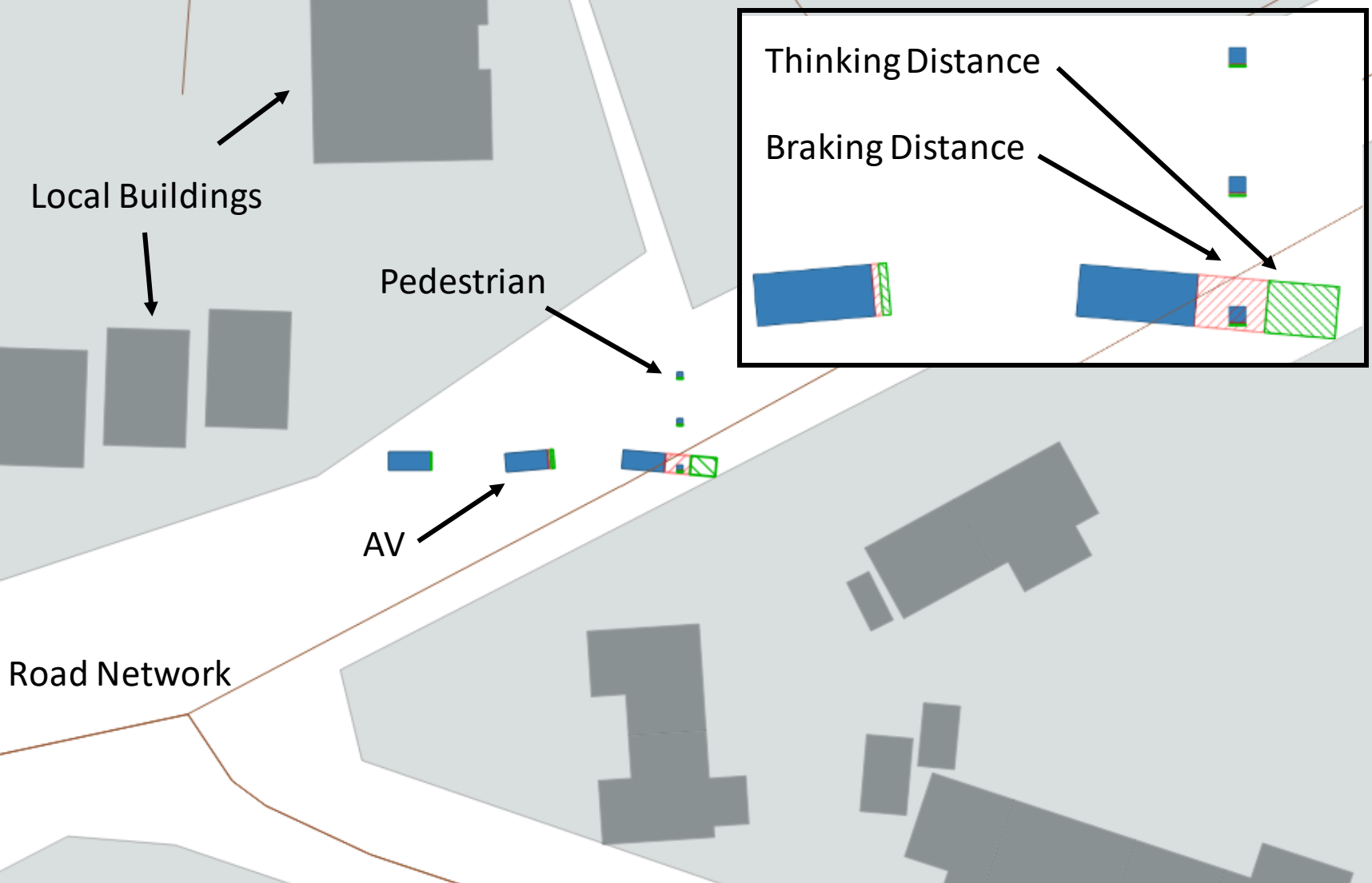
Scale 1:753

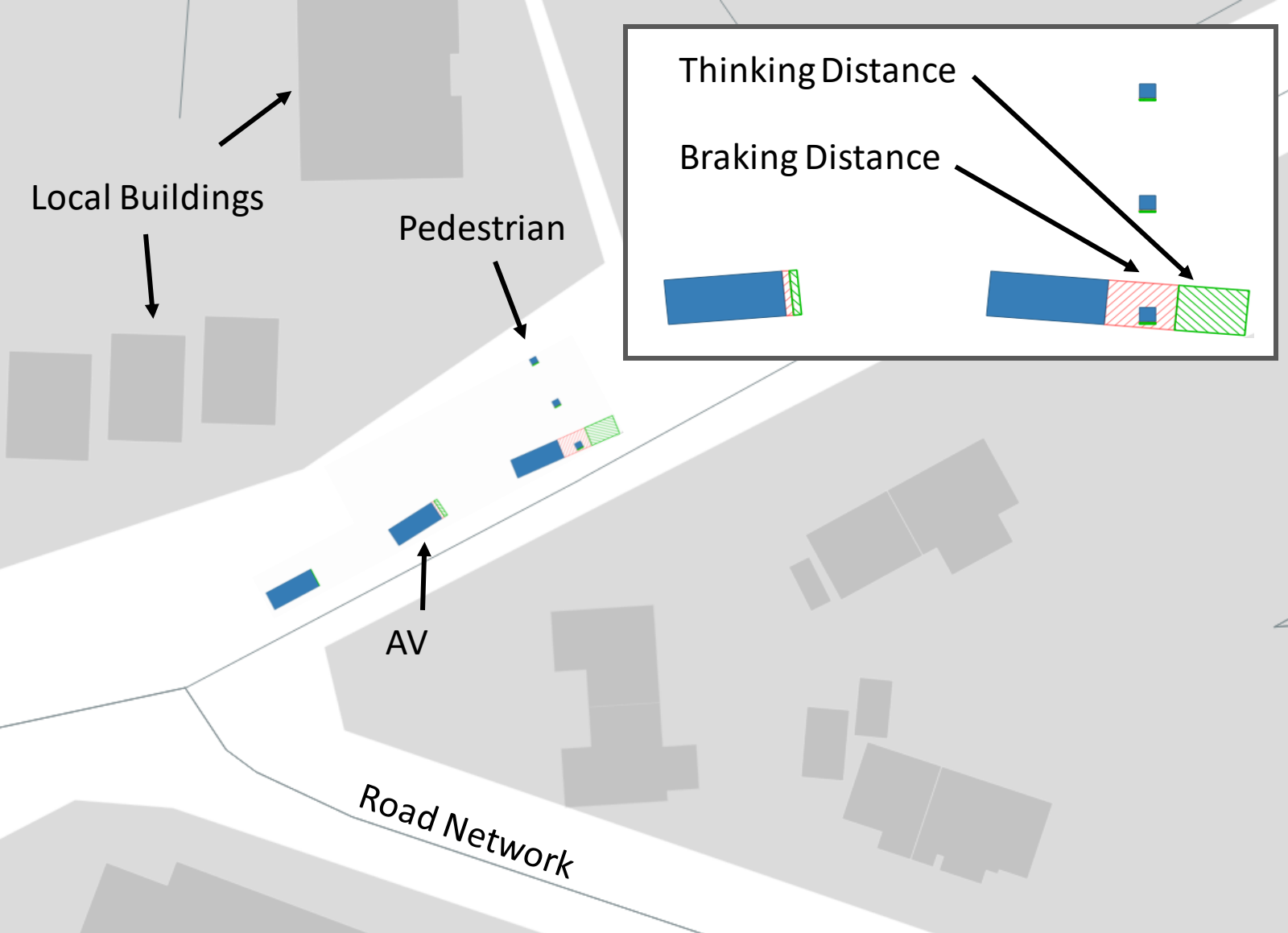
Magnifier 100%

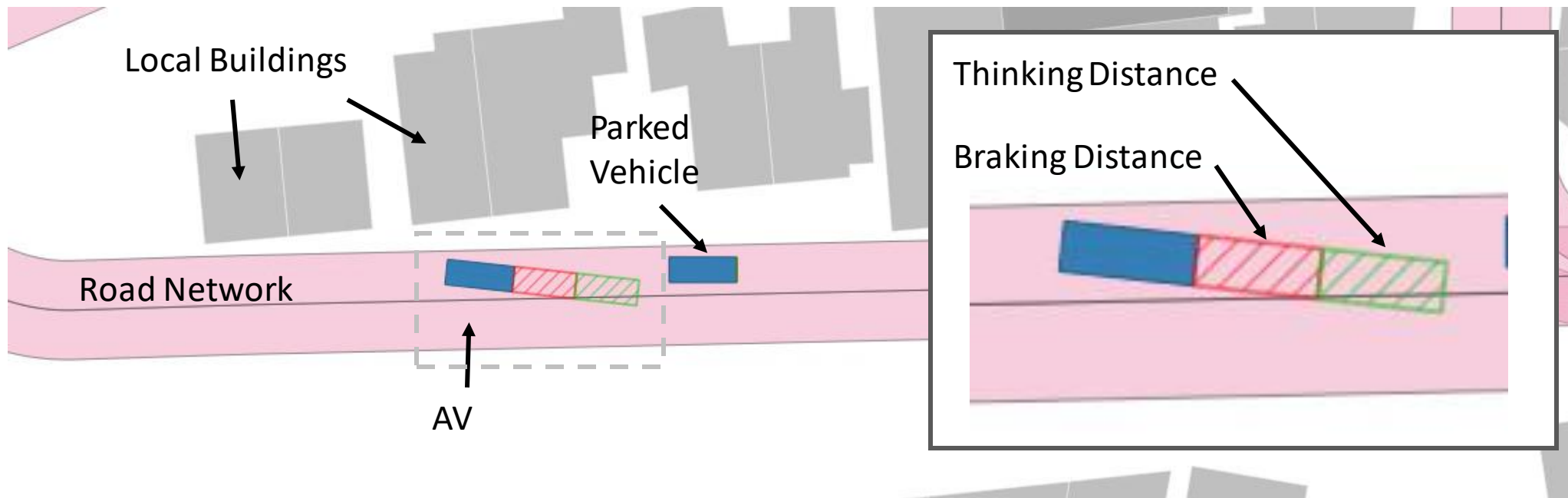
Rotation 0.0°

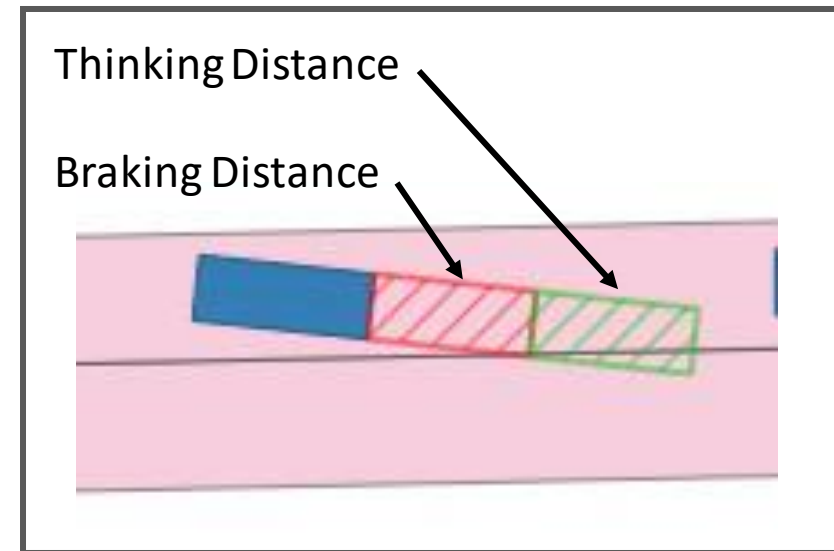
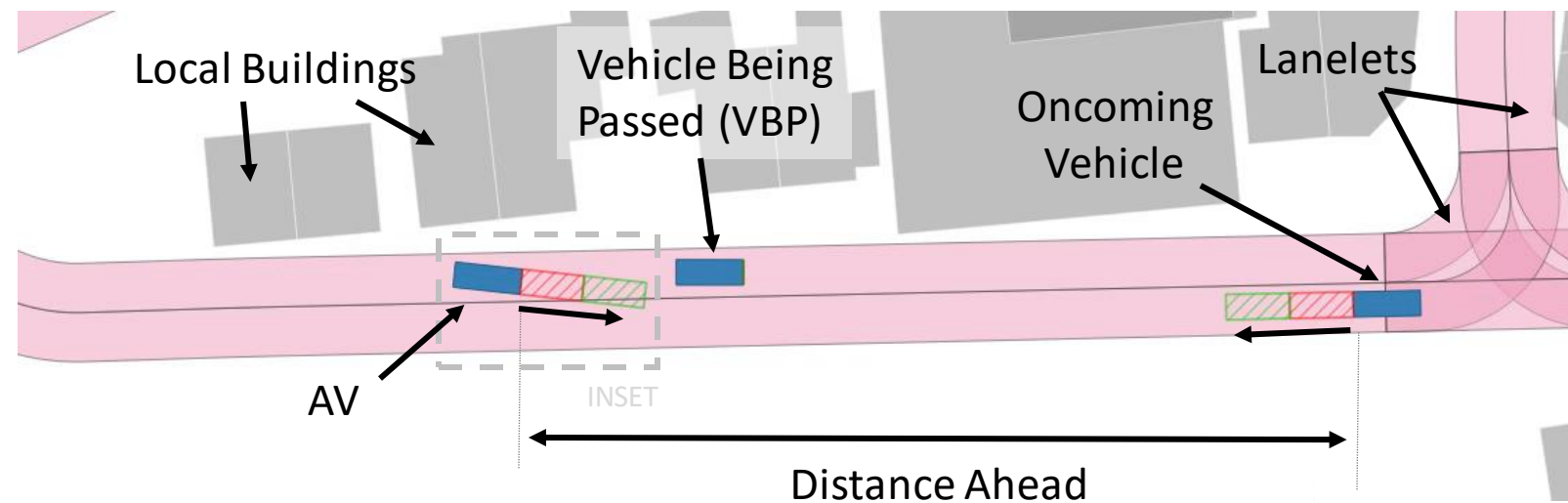
☒ Render

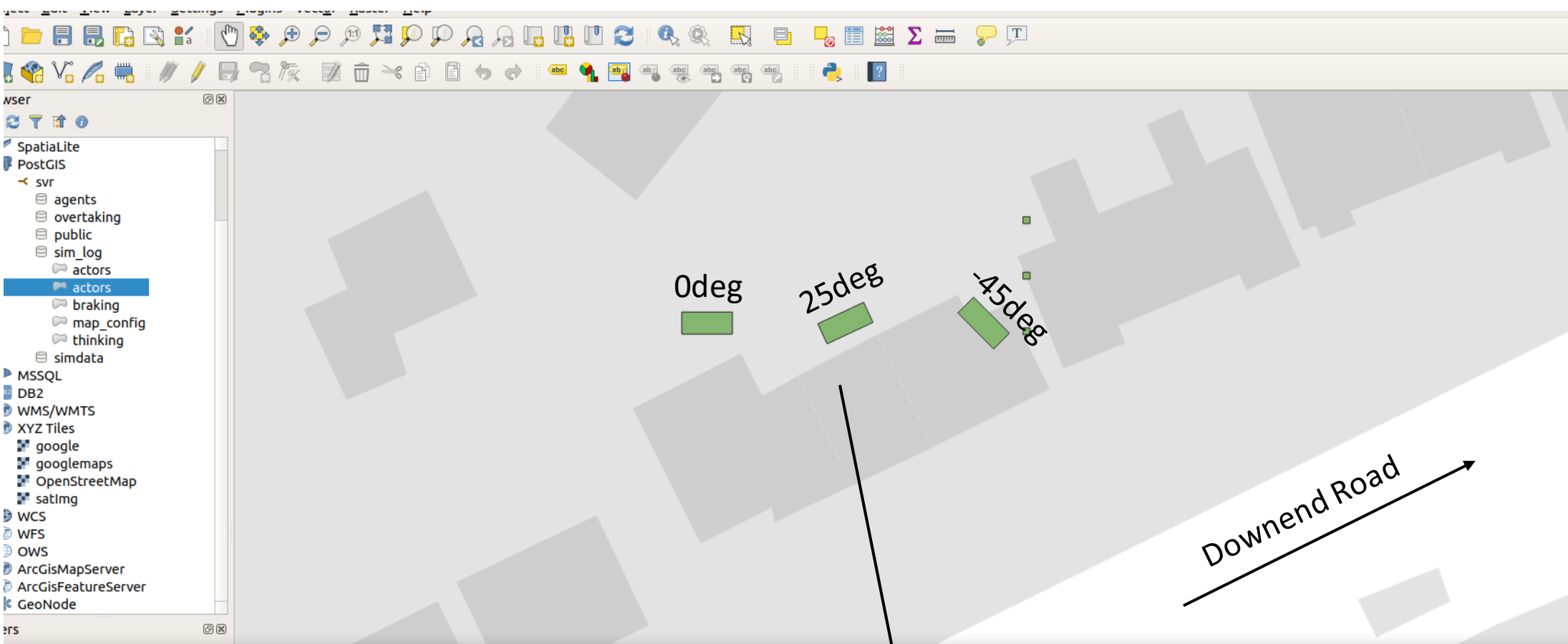
EPSG:3395











~/git/CAV-Database/testQT/lboro_static_tests_short.txt - Sublime Text (UNREGISTERED)

testNo,	repeatNo,	agentNo,	agentID,	agentType,	agentTypeNo,	x,	y,	z,	yaw,	vel_x,	vel_y,	vel_z,	speed,	time,	sim time,	fps
1,	1,	1,	666,	walker.pedestrian.0010,	2,	23.550,	-45.000,	0.00,	-90,	0.000,	0.000,	0.000,	1.000,	0.000,	21.150,	0.000
1,	1,	1,	666,	walker.pedestrian.0010,	2,	23.550,	-41.000,	0.00,	-90,	0.000,	0.000,	0.000,	1.000,	0.100,	21.250,	0.000
1,	1,	1,	666,	walker.pedestrian.0010,	2,	23.550,	-37.000,	0.00,	-90,	0.000,	0.000,	0.000,	1.000,	0.200,	21.350,	0.000
1,	1,	0,	668,	vehicle.westfield.pod,	0,	0.450,	-37.590,	0.00,	0.00,	0.000,	0.000,	0.000,	0.000,	0.000,	21.150,	0.000
1,	1,	0,	668,	vehicle.westfield.pod,	0,	10.45,	-37.590,	0.00,	25.0,	0.000,	0.000,	-0.979,	0.979,	0.100,	21.250,	0.000
1,	1,	0,	668,	vehicle.westfield.pod,	0,	20.45,	-37.590,	0.00,	-45.0,	0.000,	0.000,	-1.958,	2.958,	0.200,	21.350,	0.000

