

Road Accident Analysis Dashboard

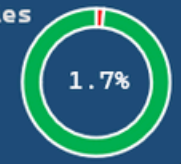
Total Casualties **417882**

Total Casualties by Vehicle Type



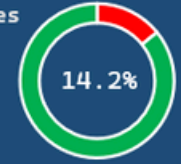
Fatal Casualties

7135



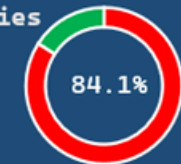
Serious Casualties

59312



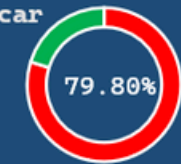
Slight Casualties

351435

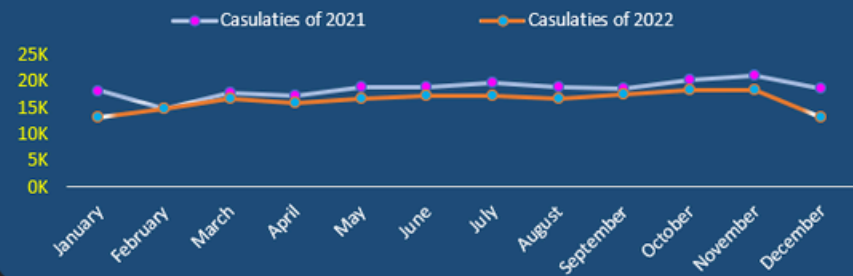


Casualties by car

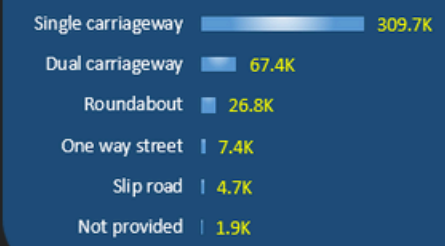
333484




Casualties Monthly Trends: 2021 vs 2022



Casualties by Road Type



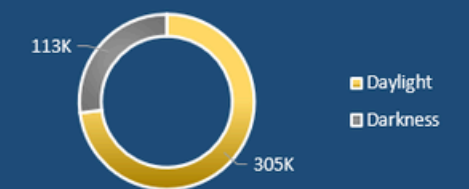
Casualties by Road Surface



Casualties by Location/Area



Casualties by Light Condition



Filter Panel

Urban_or_Rural_Area

Rural

Urban

Accident Date

All Periods MONTHS

2022

JAN FEB MAR APR MAY JUN

Timeline slider

	A	B	C	D	E	F	G	H	I	J	K	L
1	Accident_Index	Accident Date	Months	Years	Day_of_Week	Junction_Control	Junction_Detail	Accident_Severity	Latitude	Light_Conditions	Local_Authority_(District)	Carriageway_Hazards
2	200901BS70001	1/1/2021	January	2021	Thursday	Give way or uncontrolled	T or staggered junction	Serious	51.512273	Daylight	Kensington and Chelsea	None
3	200901BS70002	1/5/2021	January	2021	Monday	Give way or uncontrolled	Crossroads	Serious	51.514399	Daylight	Kensington and Chelsea	None
4	200901BS70003	1/4/2021	January	2021	Sunday	Give way or uncontrolled	T or staggered junction	Slight	51.486668	Daylight	Kensington and Chelsea	None
5	200901BS70004	1/5/2021	January	2021	Monday	Auto traffic signal	T or staggered junction	Serious	51.507804	Daylight	Kensington and Chelsea	None
6	200901BS70005	1/6/2021	January	2021	Tuesday	Auto traffic signal	Crossroads	Serious	51.482076	Darkness - lights lit	Kensington and Chelsea	None
7	200901BS70006	1/1/2021	January	2021	Thursday	Give way or uncontrolled	T or staggered junction	Slight	51.493415	Daylight	Kensington and Chelsea	None
8	200901BS70007	1/8/2021	January	2021	Thursday	Give way or uncontrolled	T or staggered junction	Serious	51.480177	Daylight	Kensington and Chelsea	None
9	200901BS70008	1/2/2021	January	2021	Friday	Auto traffic signal	Crossroads	Slight	51.491957	Daylight	Kensington and Chelsea	None
10	200901BS70009	1/7/2021	January	2021	Wednesday	Give way or uncontrolled	T or staggered junction	Slight	51.49646	Daylight	Kensington and Chelsea	None
11	200901BS70010	1/10/2021	January	2021	Saturday	Auto traffic signal	Crossroads	Slight	51.48115	Daylight	Kensington and Chelsea	None
12	200901BS70011	1/7/2021	January	2021	Wednesday	Auto traffic signal	Crossroads	Slight	51.482076	Darkness - lights lit	Kensington and Chelsea	None
13	200901BS70012	1/16/2021	January	2021	Friday	Auto traffic signal	Crossroads	Slight	51.494995	Darkness - lights lit	Kensington and Chelsea	None
14	200901BS70015	1/12/2021	January	2021	Monday	Data missing or out of range	Not at junction or within 20 metres	Slight	51.498778	Daylight	Kensington and Chelsea	None
15	200901BS70016	1/9/2021	January	2021	Friday	Give way or uncontrolled	T or staggered junction	Slight	51.506187	Daylight	Kensington and Chelsea	None
16	200901BS70017	1/17/2021	January	2021	Saturday	Give way or uncontrolled	T or staggered junction	Slight	51.493077	Daylight	Kensington and Chelsea	None
17	200901BS70019	1/25/2021	January	2021	Sunday	Auto traffic signal	Crossroads	Serious	51.482076	Darkness - lights lit	Kensington and Chelsea	None
18	200901BS70020	1/26/2021	January	2021	Monday	Give way or uncontrolled	Crossroads	Slight	51.488673	Darkness - lights lit	Kensington and Chelsea	None
19	200901BS70021	1/26/2021	January	2021	Monday	Data missing or out of range	Not at junction or within 20 metres	Slight	51.482363	Darkness - lights lit	Kensington and Chelsea	None
20	200901BS70023	1/19/2021	January	2021	Monday	Give way or uncontrolled	T or staggered junction	Slight	51.49391	Daylight	Kensington and Chelsea	None
21	200901BS70024	1/27/2021	January	2021	Tuesday	Data missing or out of range	Not at junction or within 20 metres	Slight	51.509296	Darkness - lights lit	Kensington and Chelsea	None
22	200901BS70025	1/21/2021	January	2021	Wednesday	Give way or uncontrolled	T or staggered junction	Slight	51.50228	Darkness - lights lit	Kensington and Chelsea	None
23	200901BS70026	1/22/2021	January	2021	Thursday	Give way or uncontrolled	T or staggered junction	Slight	51.507588	Darkness - lights lit	Kensington and Chelsea	None
24	200901BS70027	1/31/2021	January	2021	Saturday	Auto traffic signal	Crossroads	Serious	51.488585	Daylight	Kensington and Chelsea	None
25	200901BS70028	2/3/2021	February	2021	Tuesday	Give way or uncontrolled	T or staggered junction	Slight	51.528344	Daylight	Kensington and Chelsea	None
26	200901BS70030	1/31/2021	January	2021	Saturday	Give way or uncontrolled	T or staggered junction	Slight	51.499201	Darkness - lights lit	Kensington and Chelsea	None
27	200901BS70031	1/31/2021	January	2021	Saturday	Give way or uncontrolled	T or staggered junction	Serious	51.517081	Daylight	Kensington and Chelsea	None
28	200901BS70032	1/29/2021	January	2021	Thursday	Auto traffic signal	Crossroads	Slight	51.48944	Daylight	Kensington and Chelsea	None
29	200901BS70033	1/31/2021	January	2021	Saturday	Give way or uncontrolled	Crossroads	Slight	51.494521	Daylight	Kensington and Chelsea	None
30	200901BS70035	1/29/2021	January	2021	Thursday	Auto traffic signal	Crossroads	Slight	51.508624	Daylight	Kensington and Chelsea	None
31	200901BS70036	1/31/2021	January	2021	Saturday	Auto traffic signal	Crossroads	Slight	51.491173	Darkness - lights lit	Kensington and Chelsea	None
32	200901BS70037	1/28/2021	January	2021	Wednesday	Give way or uncontrolled	T or staggered junction	Slight	51.495478	Daylight	Kensington and Chelsea	None
33	200901BS70039	1/27/2021	January	2021	Tuesday	Auto traffic signal	Crossroads	Serious	51.495658	Daylight	Kensington and Chelsea	None

Casualties by Road types		
Row Labels		Sum of Number_of_Casualties
Not provided		1.9K
Slip road		4.7K
One way street		7.4K
Roundabout		26.8K
Dual carriageway		67.4K
Single carriageway		309.7K
Grand Total		417882

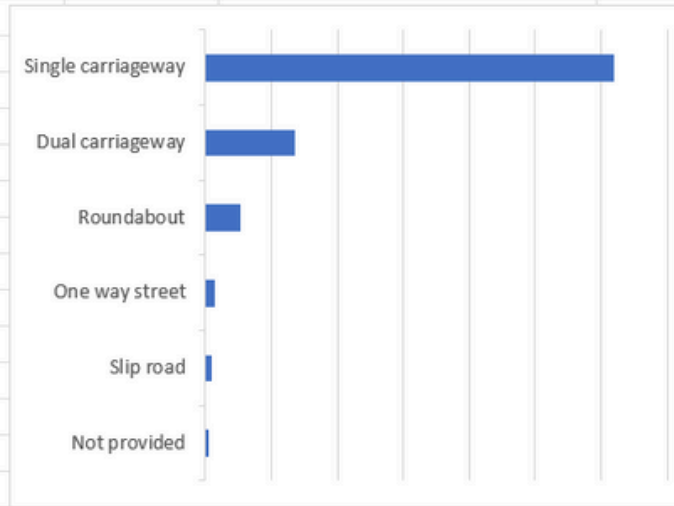


Chart Area

distribution of casualties by road surface		
Row Labels		Sum of Number_of_Casualties
Dry		279445
snow ice		22780
Flood Wet		115261
Grand Total		417486

Road surface	No. of Casualties
Dry	279445
Snow	22780
Flood Wet	115261

