




CHAURJAHARI MUNICIPALITY

Karnali Province
August 2019

-  Municipality boundary
-  Ward boundary




Roads

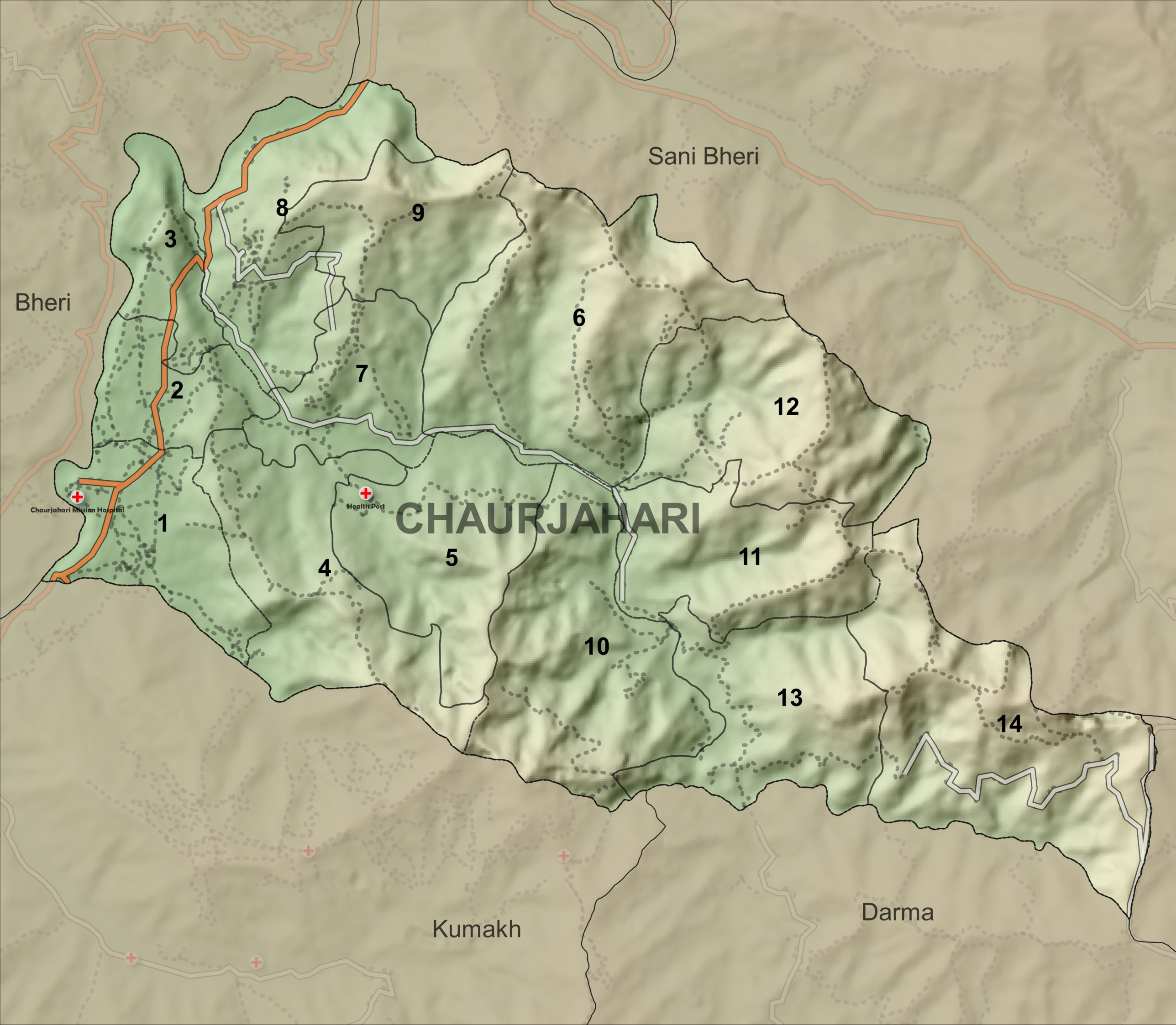
-  Major roads
-  Drivable roads
-  Walking path

Infrastructure

-  Hospitals

Elevation (metres)

-  5
-  1500
-  3000



0 1 2 km

Sources:
International IDEA, OpenStreetMap, DOR, DOLI,
MOH, Survey Department, NASA