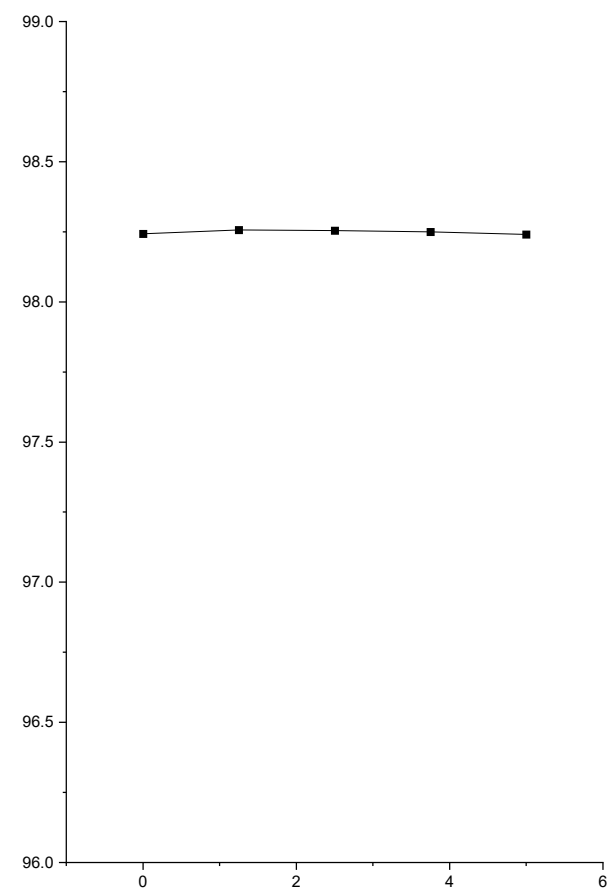
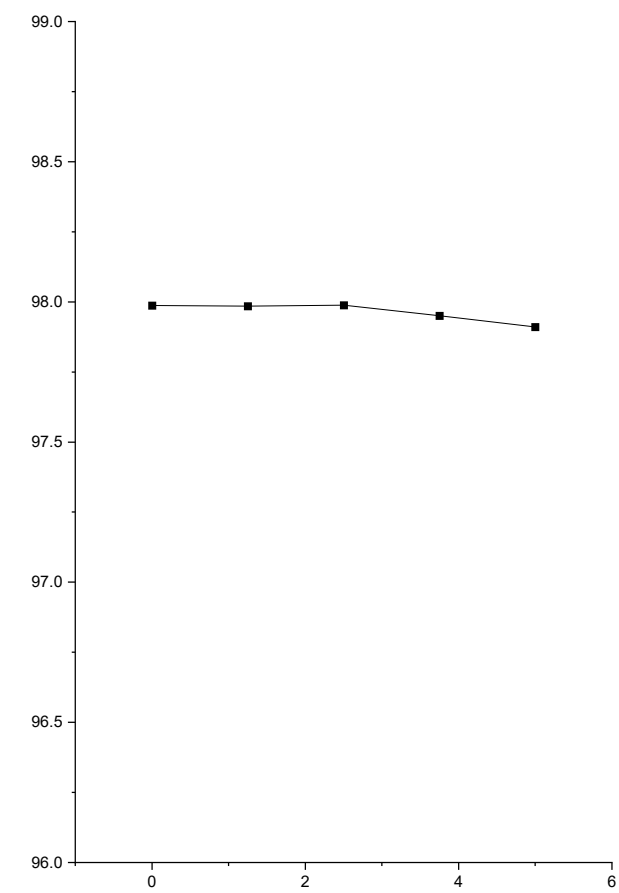


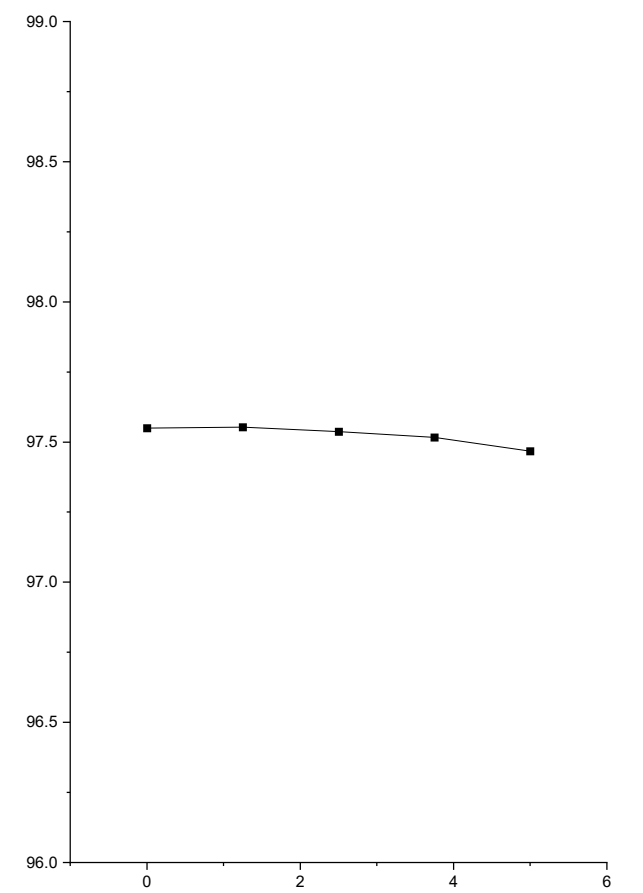
Cross-section @x=0 m



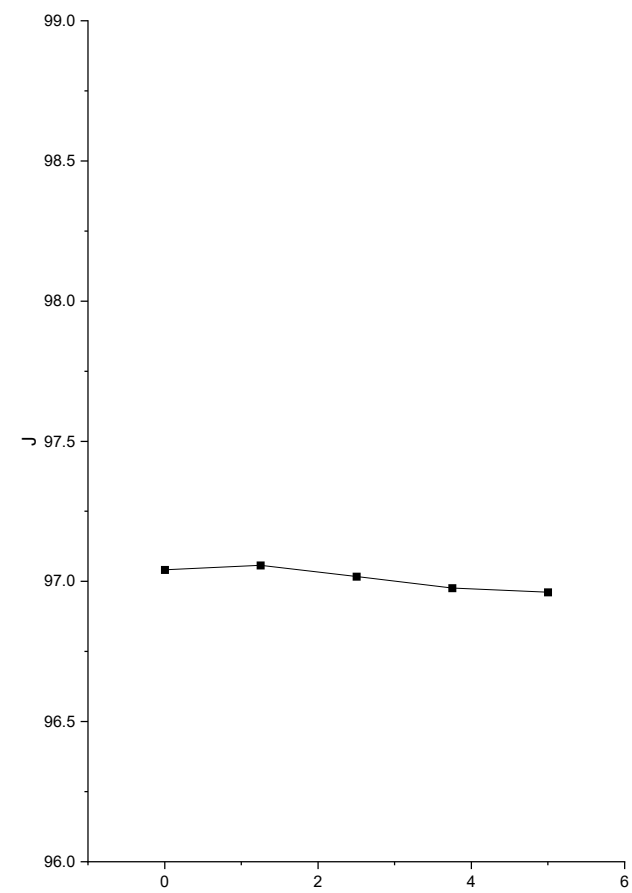
Cross-section @x=5 m



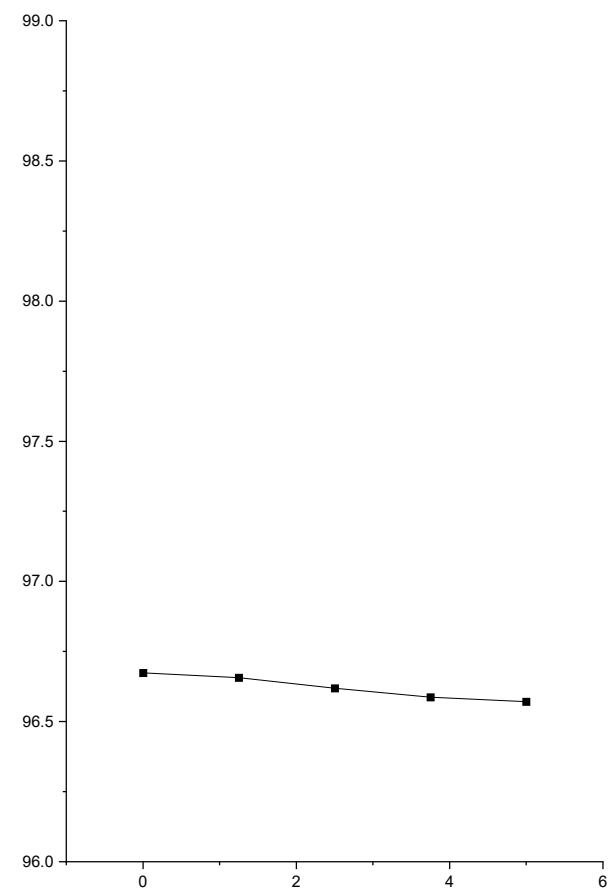
Cross-section @x=10 m



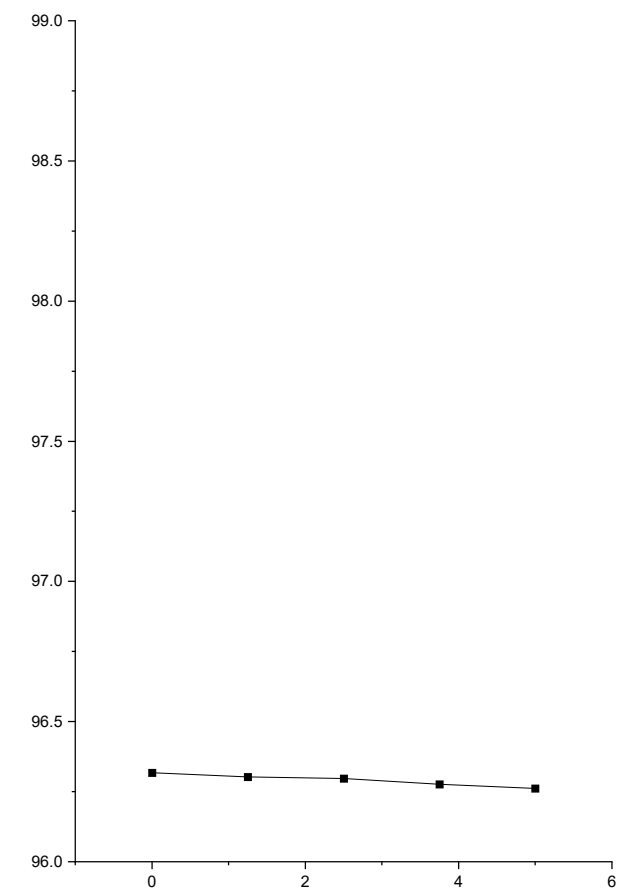
Cross-section @x=15 m



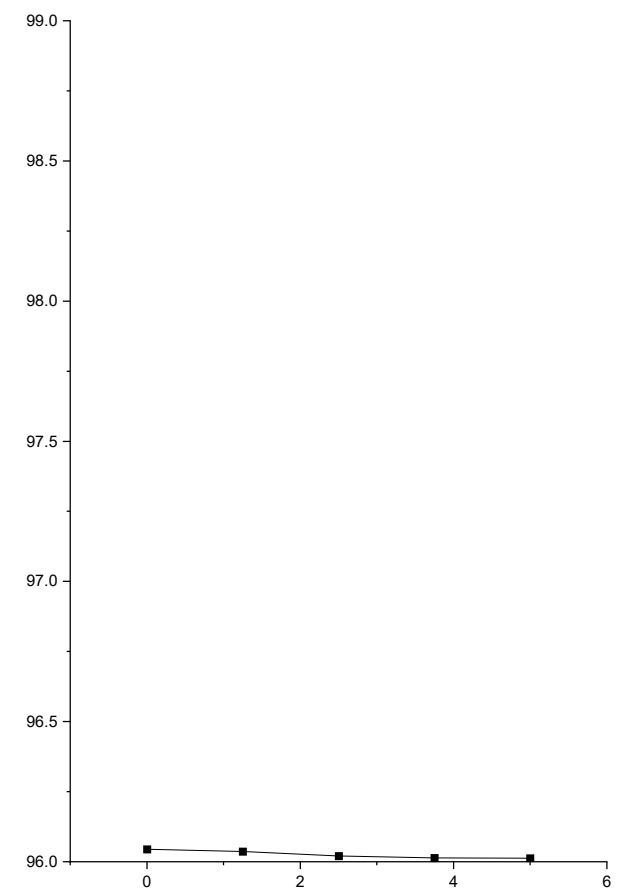
Crossection @x=20 m



Cross-section @x=25 m

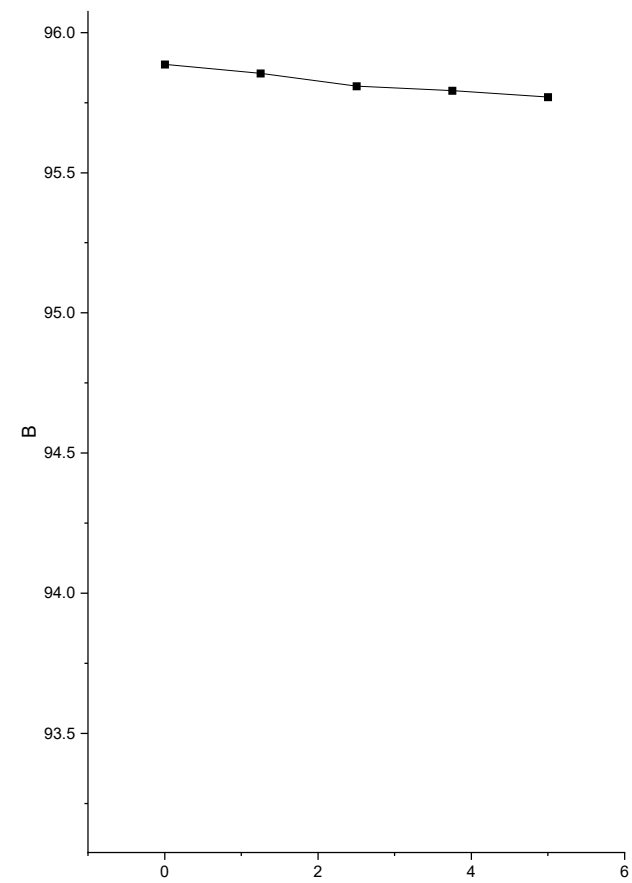


Cross-section @x=30 m

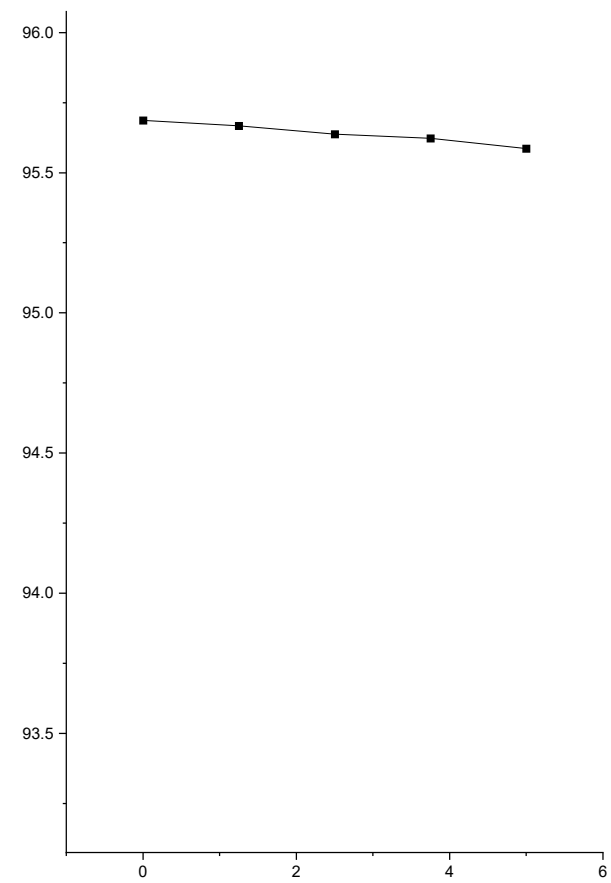


Cross-section @x=35 m

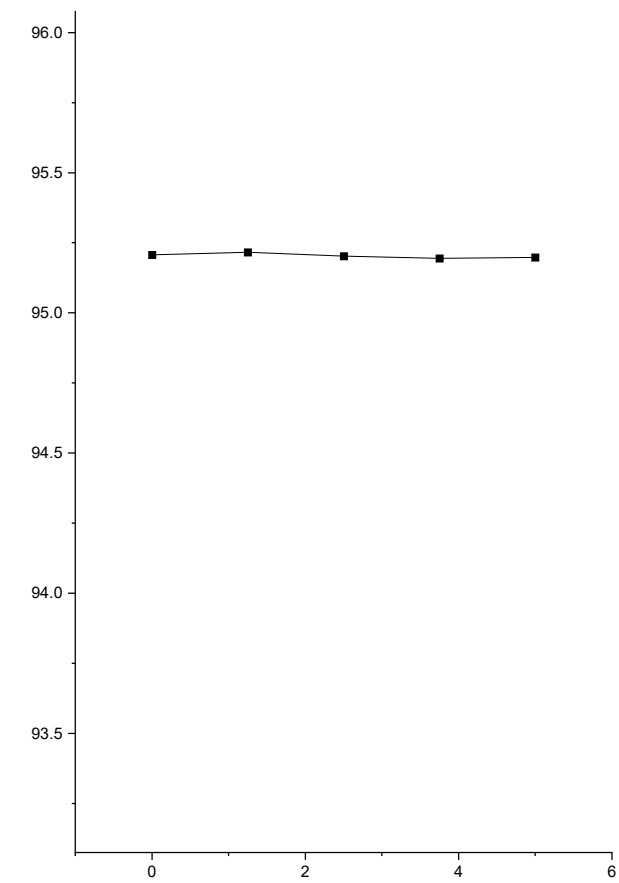
Group 6  
Road Profile



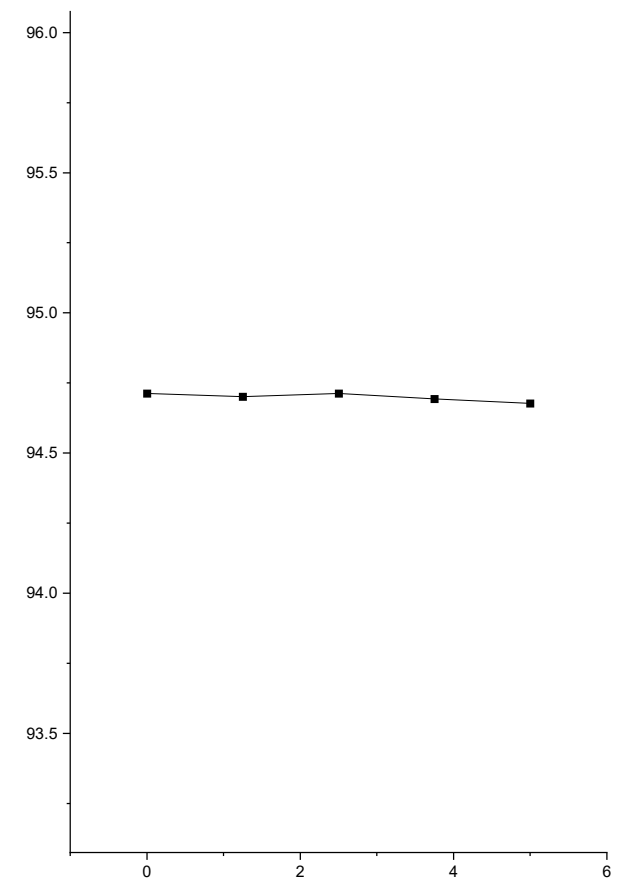
Cross-section @x=40 m



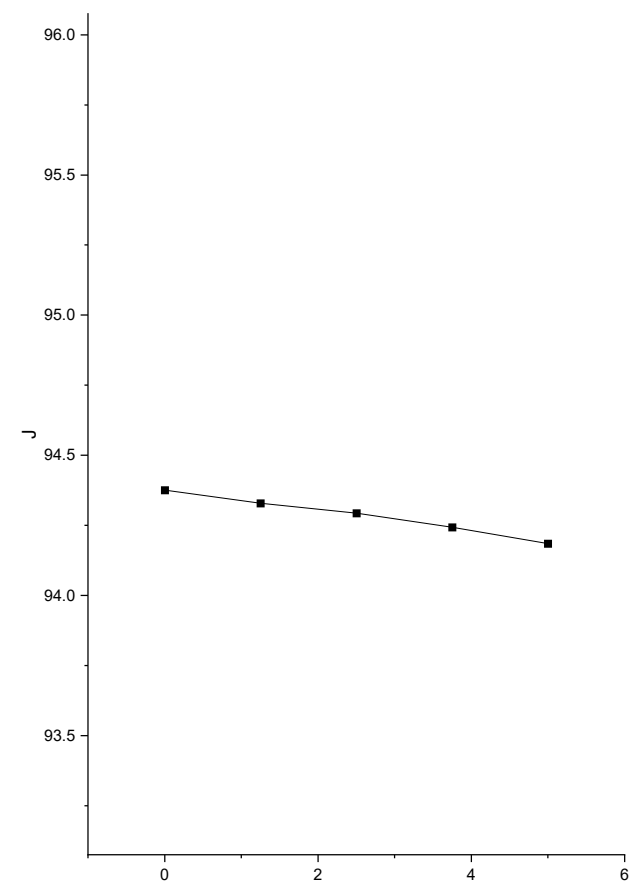
Cross-section @x=45 m



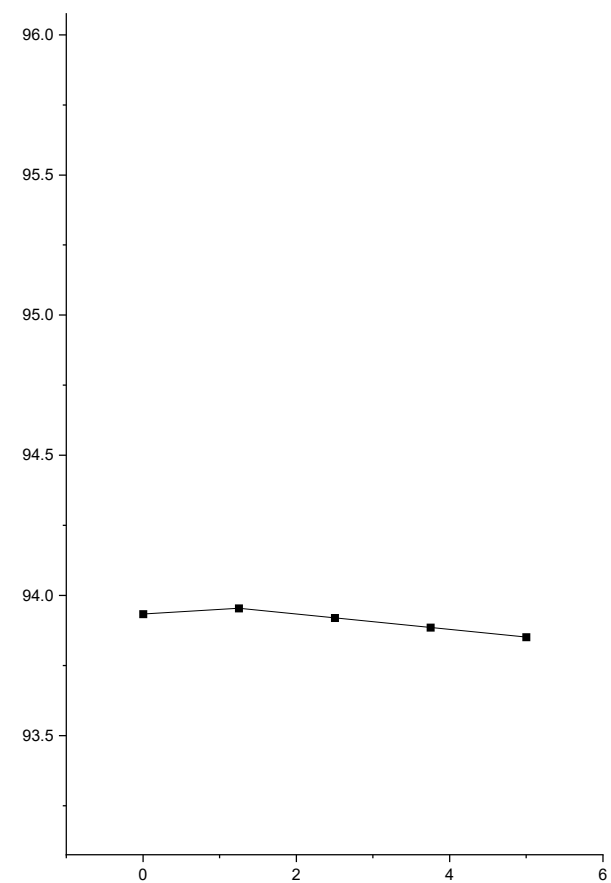
Cross-section @x=50 m



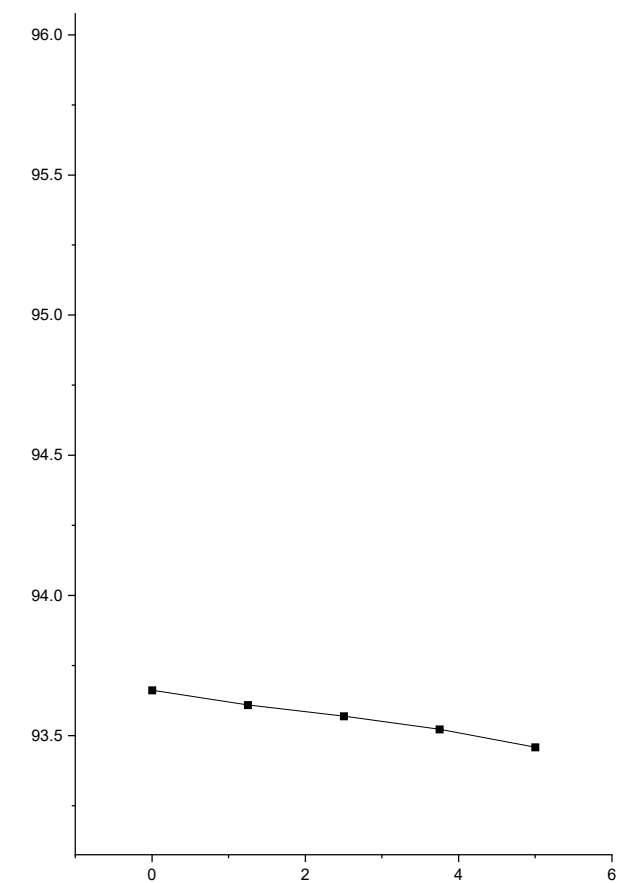
Cross-section @x=55 m



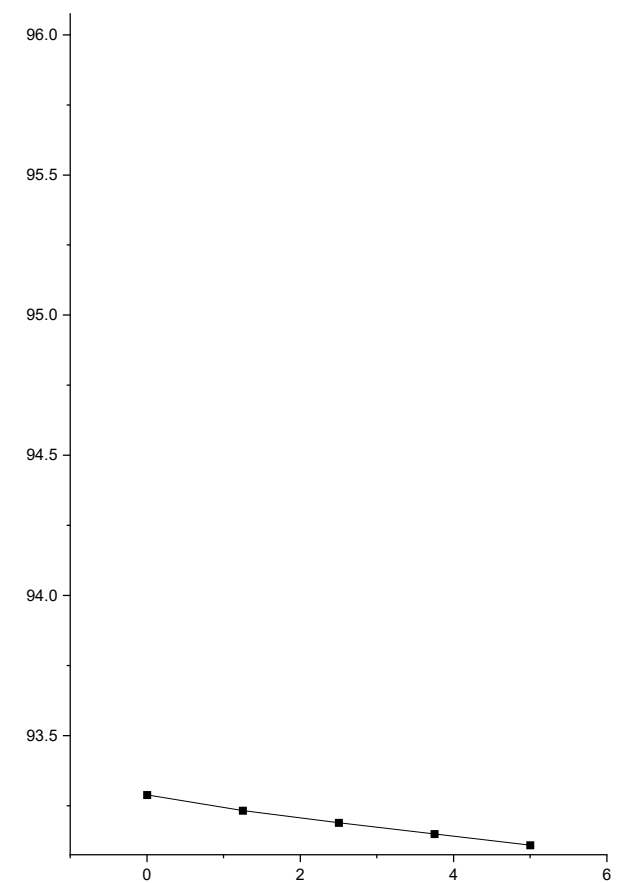
Cross-section @x=60 m



Cross-section @x=65 m

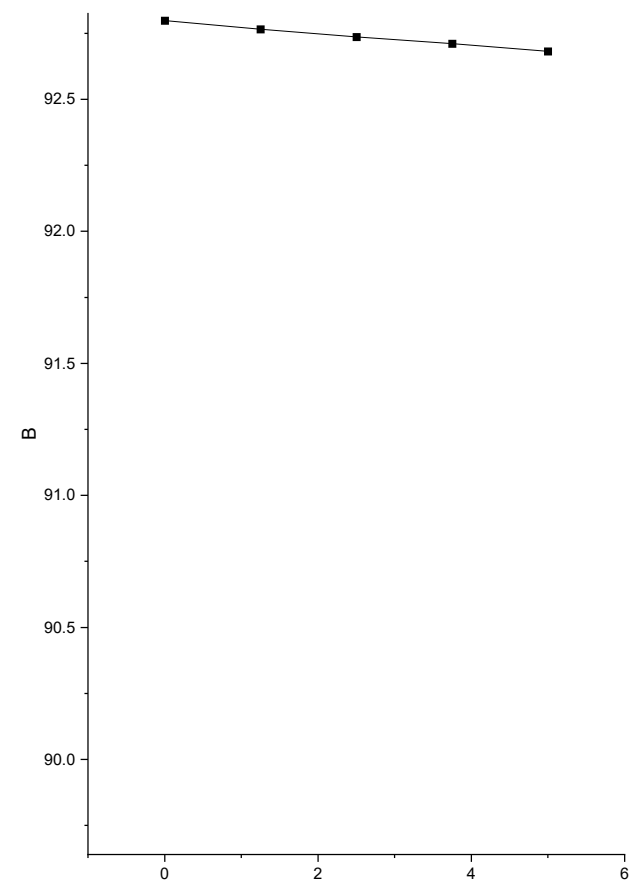


Cross-section @x=70 m

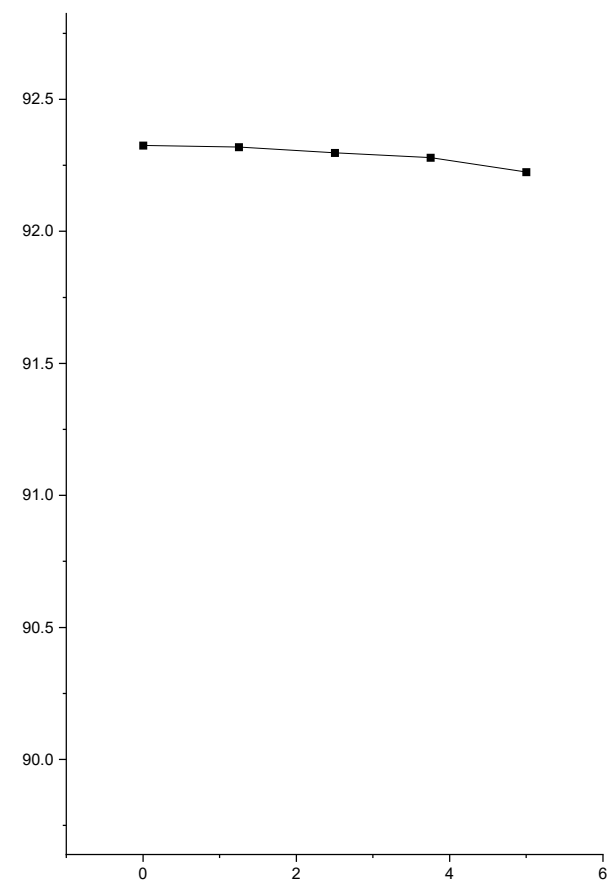


Cross-section @x=75 m

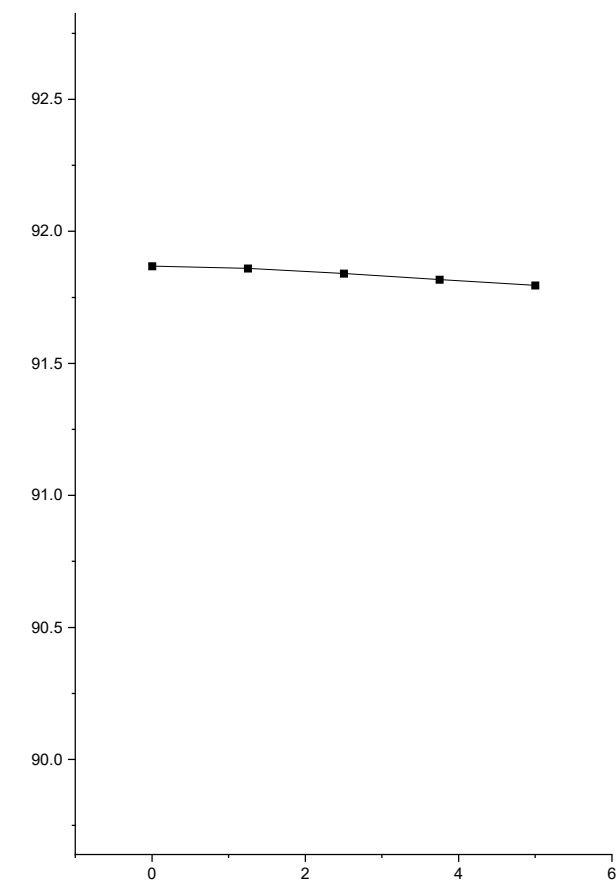
Group 6  
Road Profile



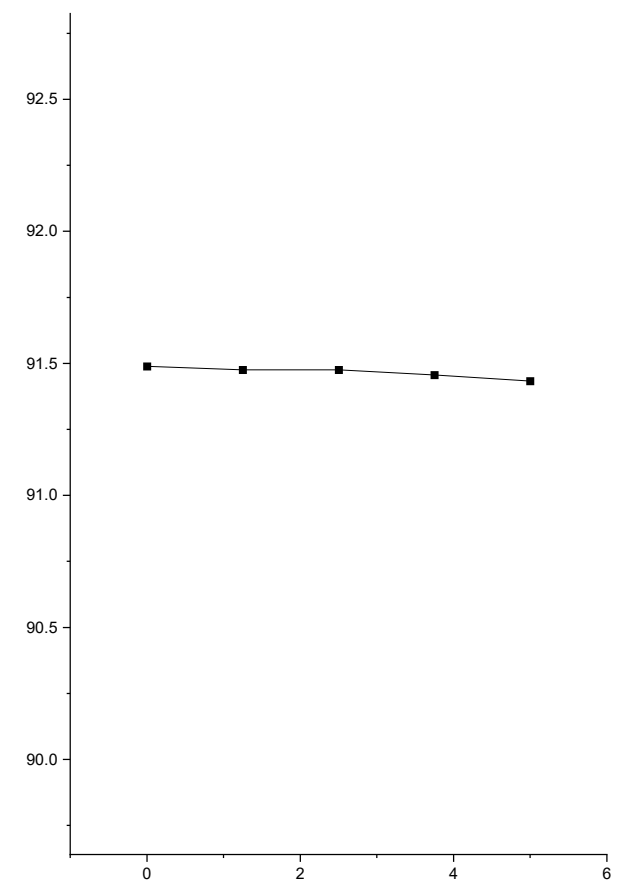
Cross-section @x=80 m



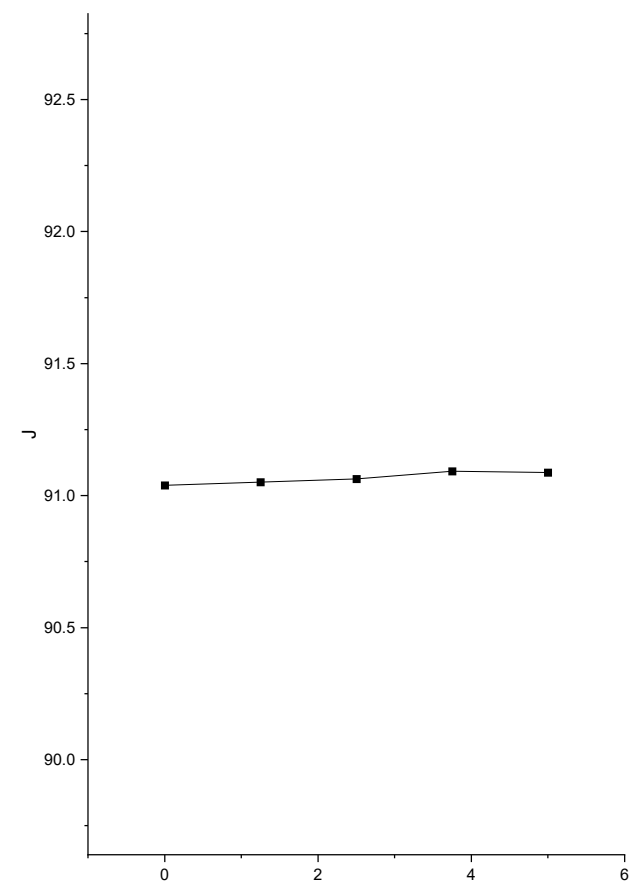
Cross-section @x=85 m



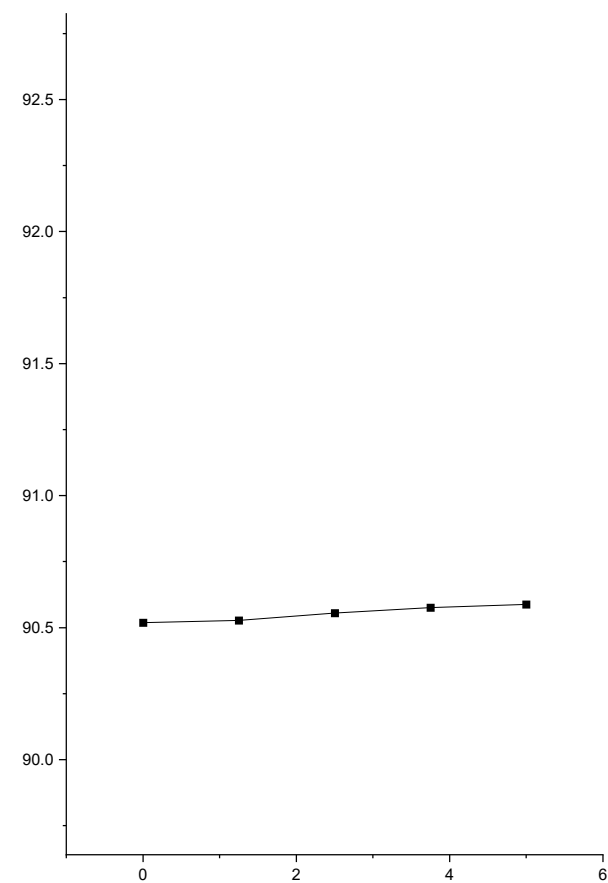
Cross-section @x=90 m



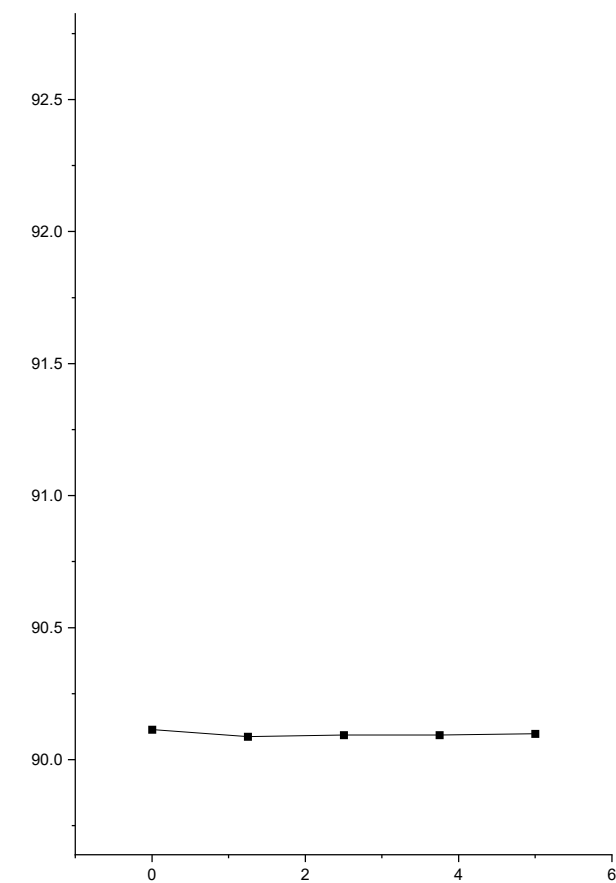
Cross-section @x=95 m



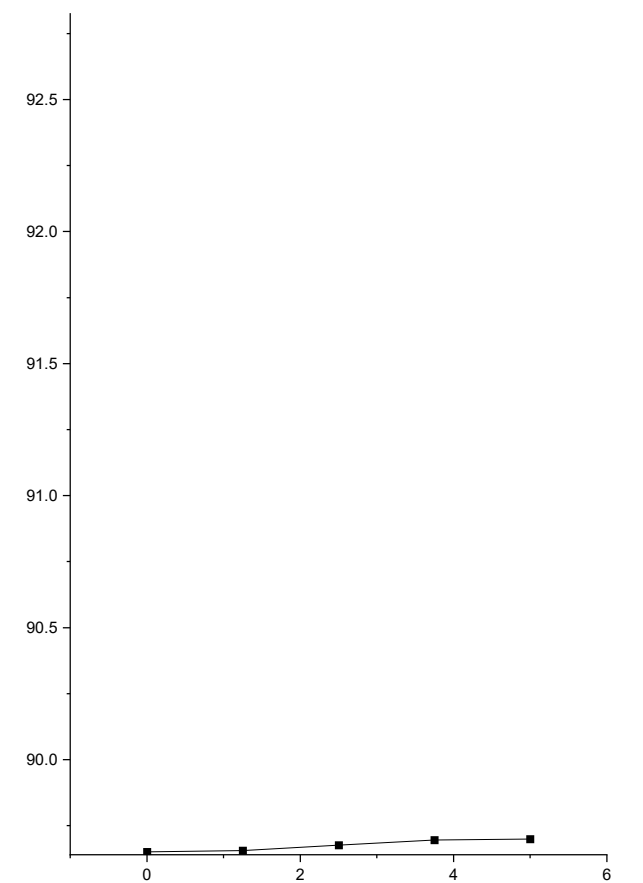
Cross-section @x=100 m



Cross-section @x=105 m

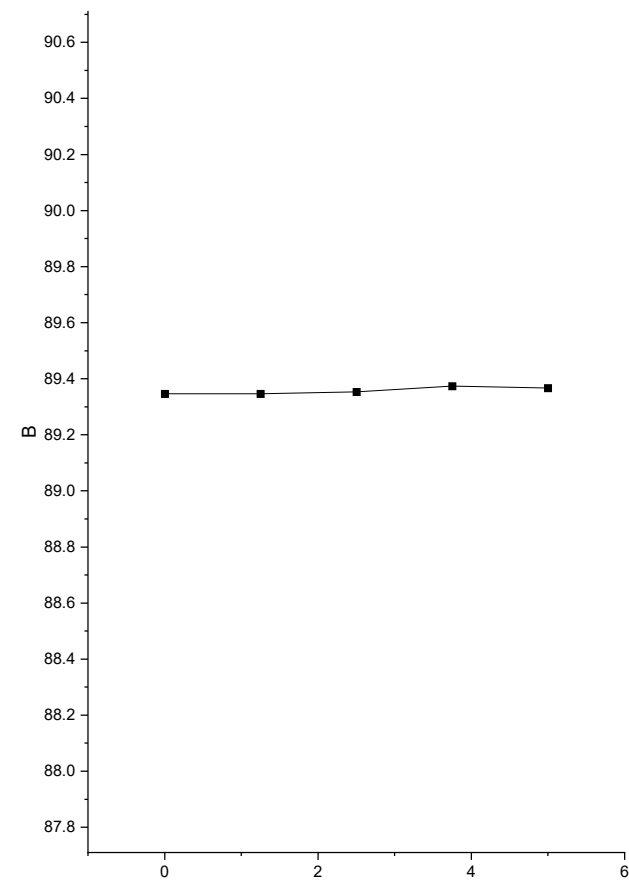


Cross-section @x=110 m

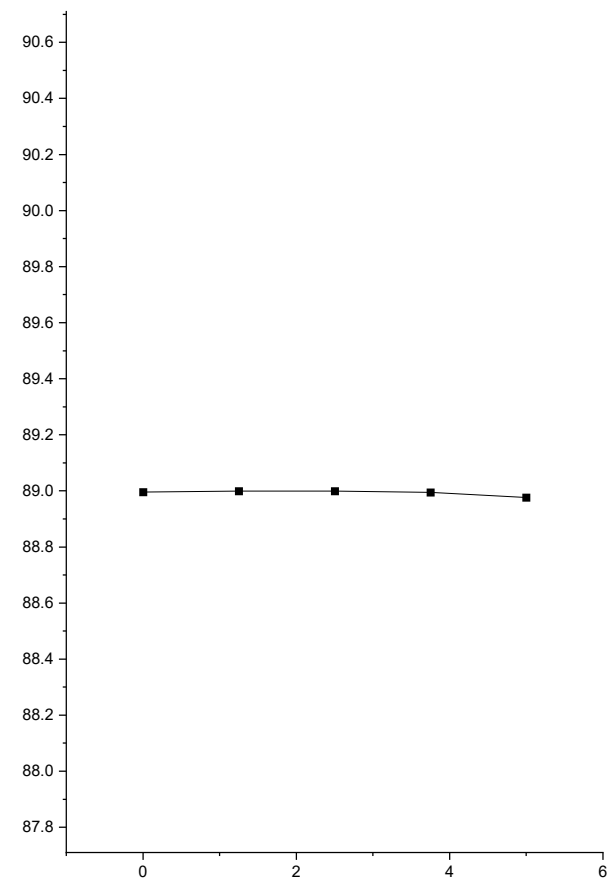


Cross-section @x=115 m

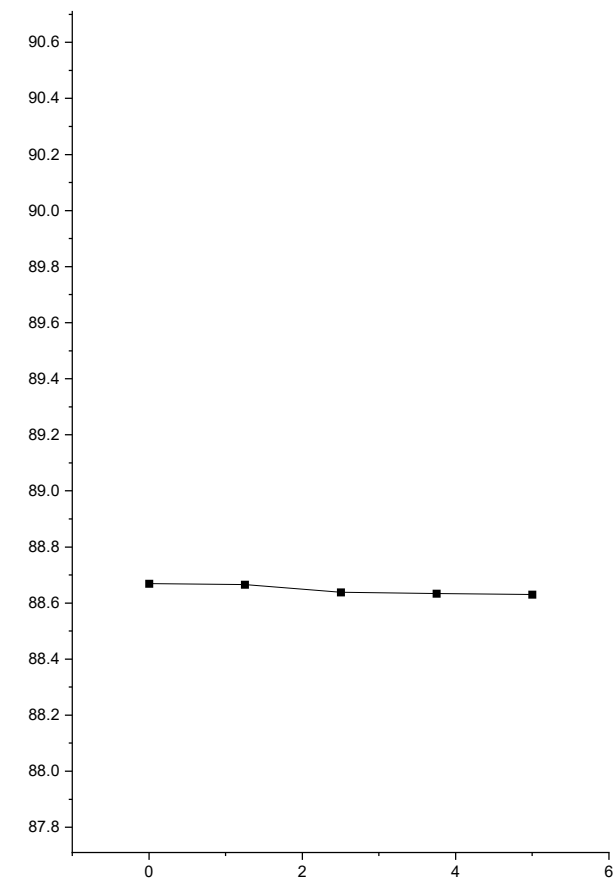
Group 6  
Road Profile



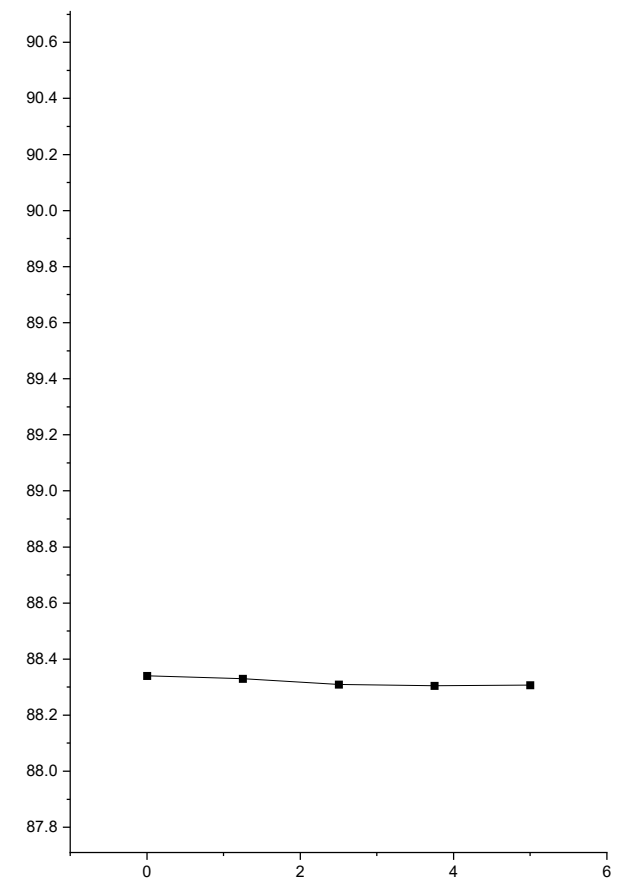
Cross-section @x= 120 m



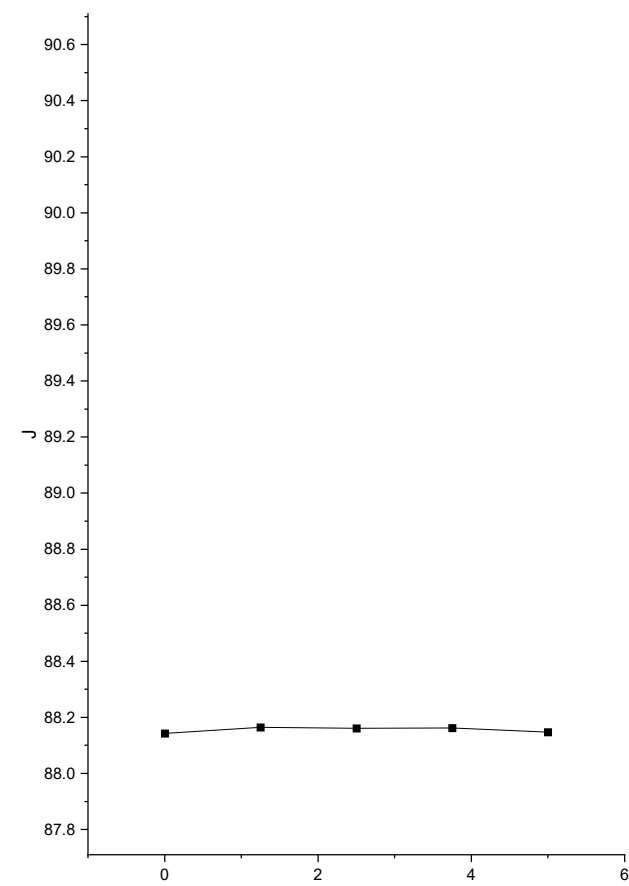
Cross-section @x=125 m



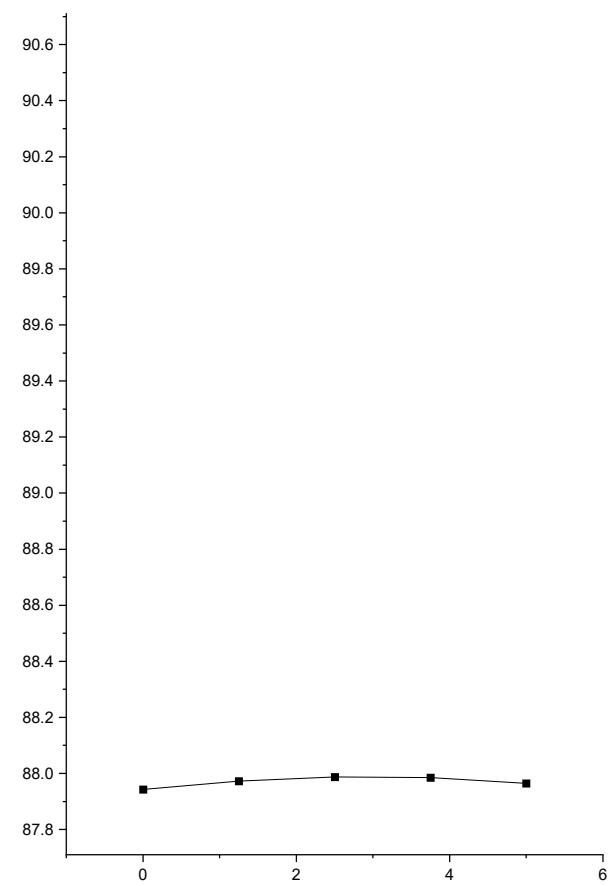
Cross-section @x=130 m



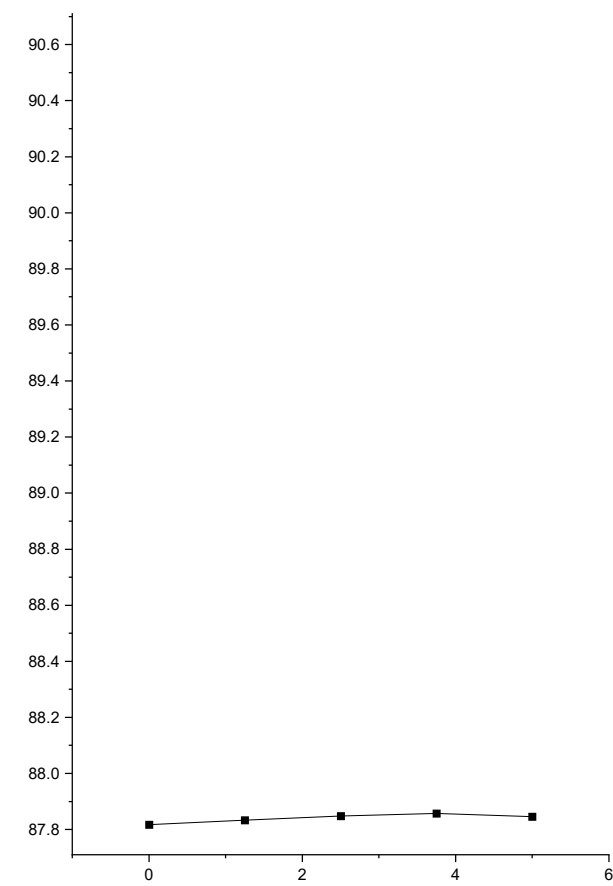
Cross-section @x=135 m



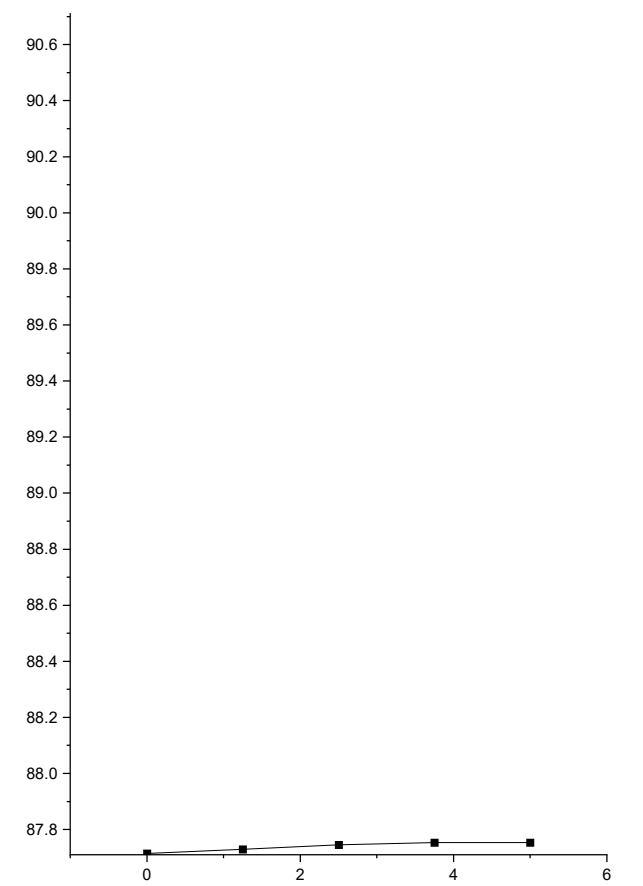
Cross-section @x=140 m



Cross-section @x=145 m

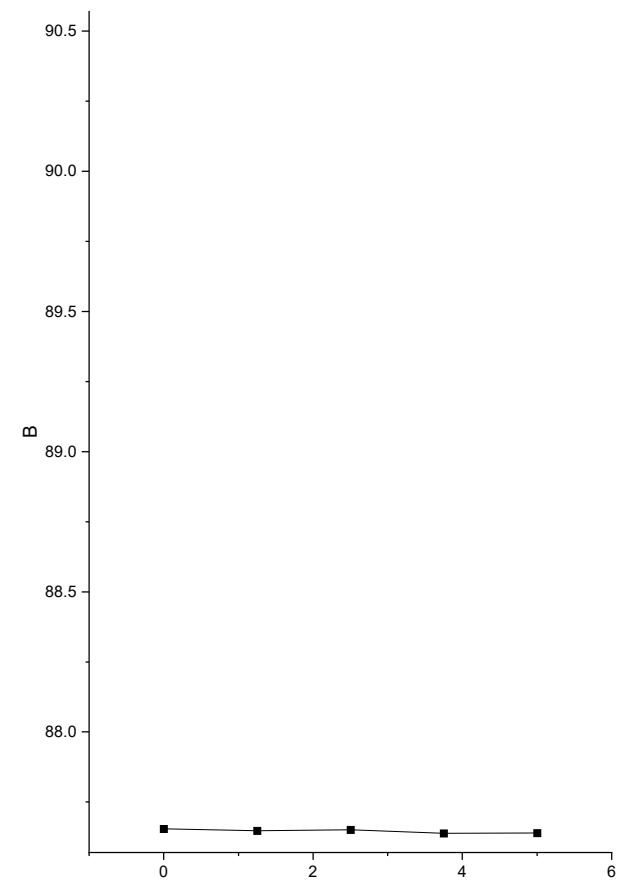


Cross-section @x=150 m

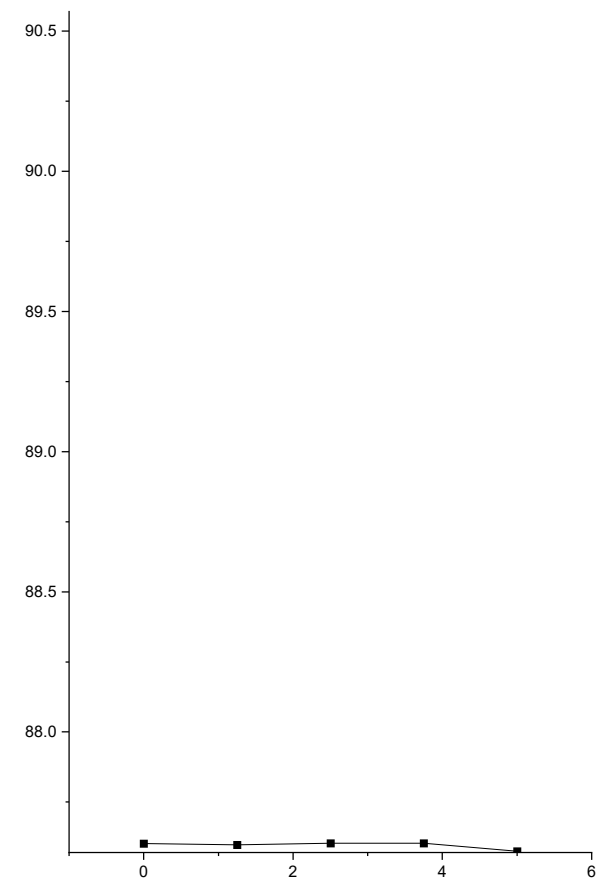


Cross-section @x=155 m

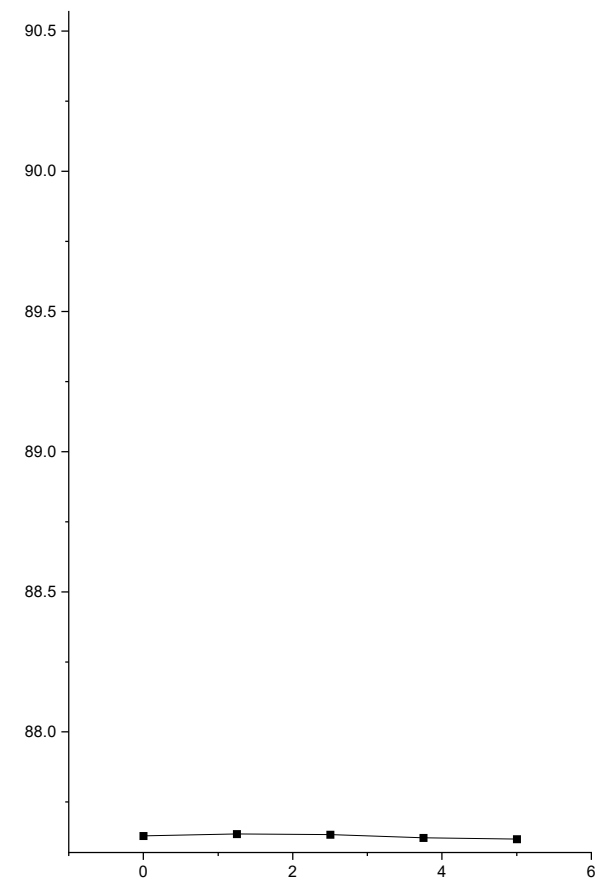
Group 6  
Road Profile



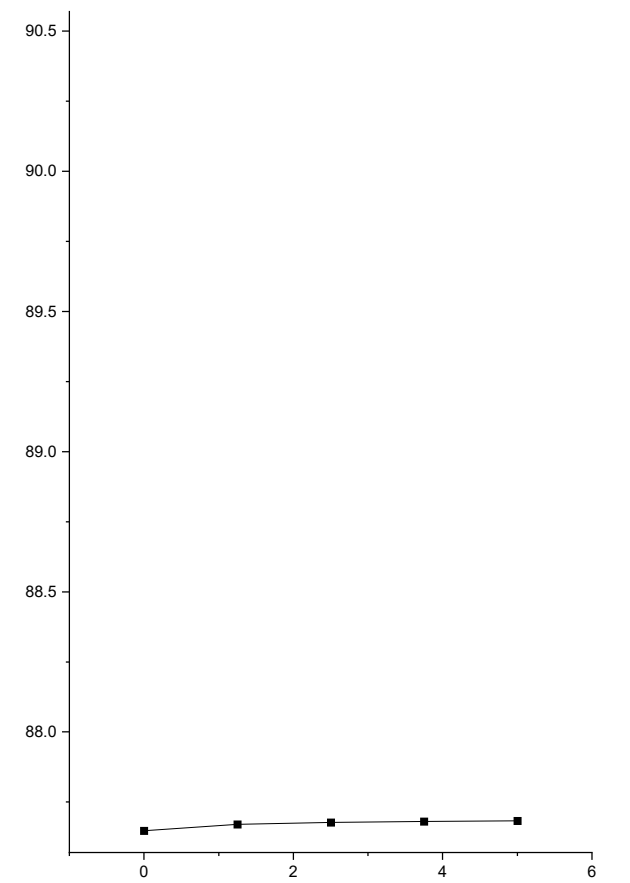
Cross-section @x= 160m



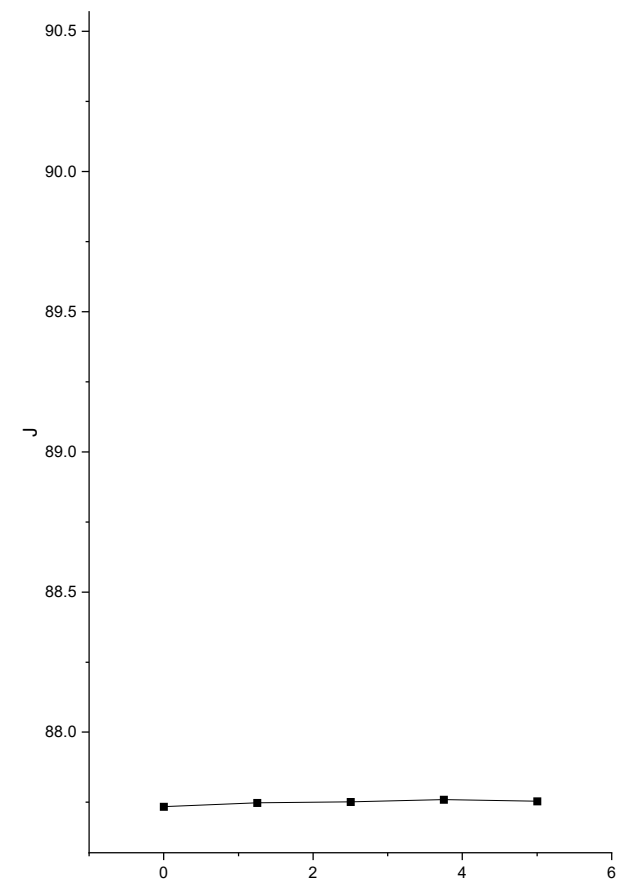
Cross-section @x=165 m



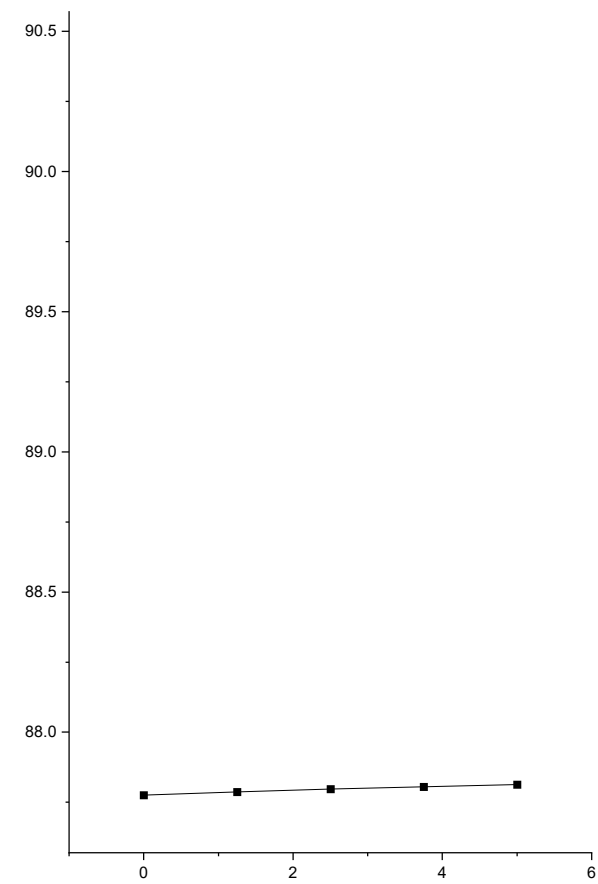
Cross-section @x=170 m



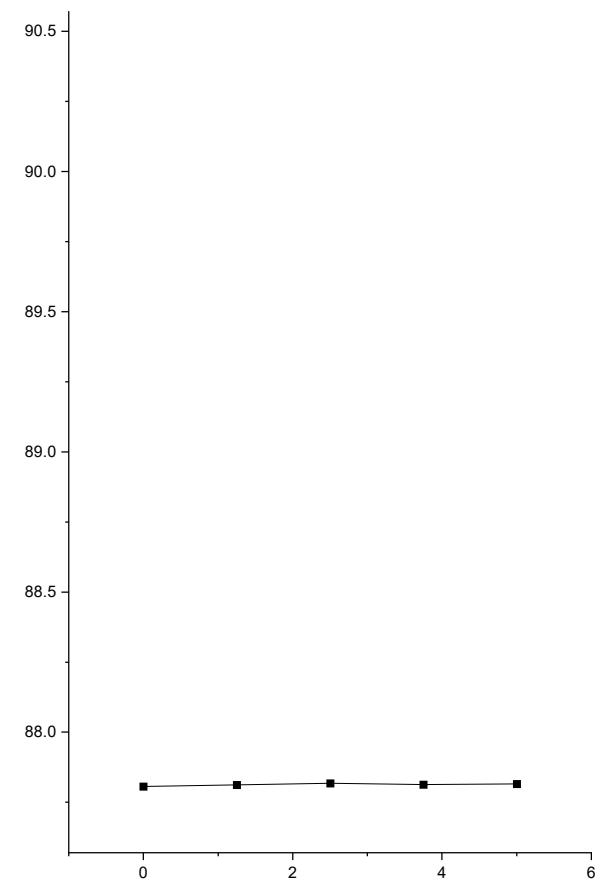
Cross-section @x=175 m



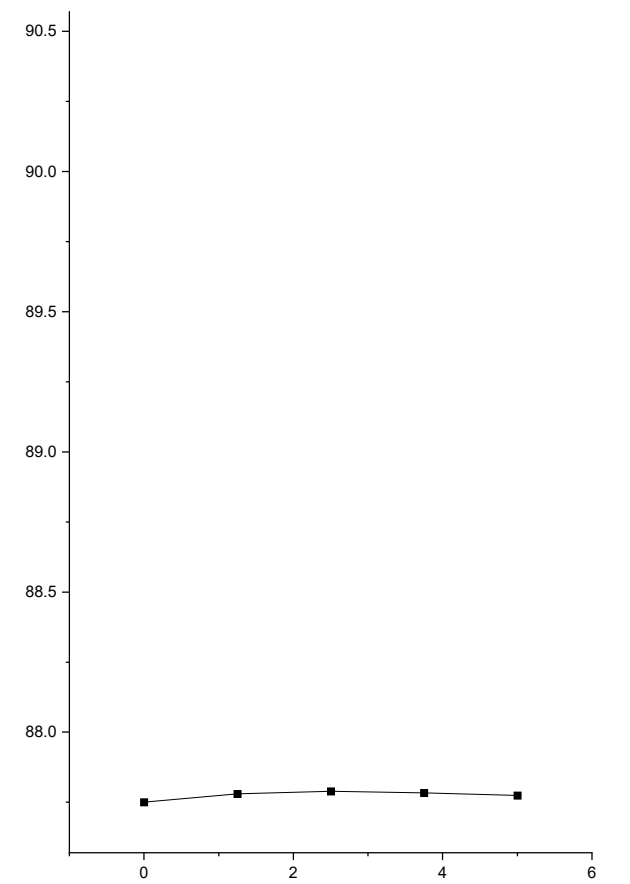
Cross-section @x=180 m



Cross-section @x=185 m

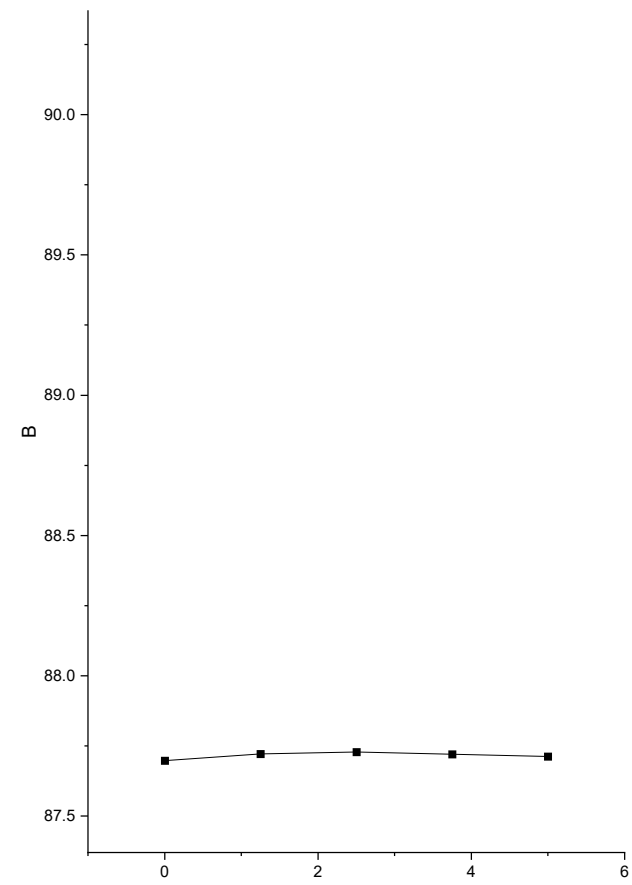


Cross-section @x=190 m

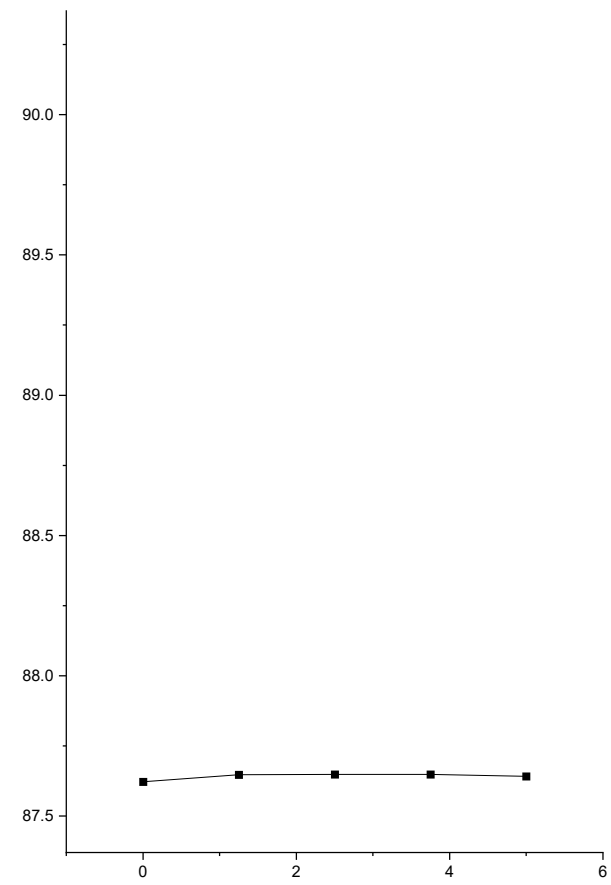


Cross-section @x=195 m

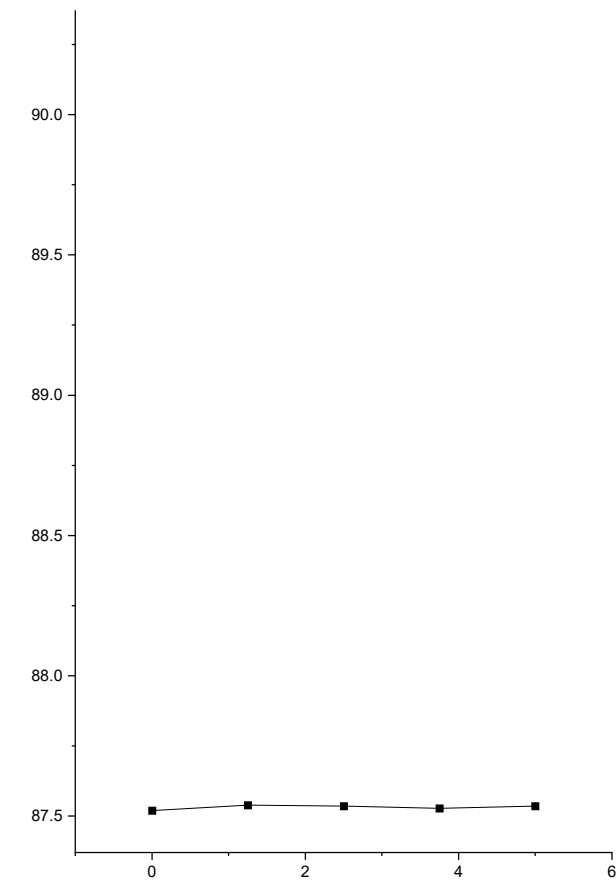
Group 6  
Road Profile



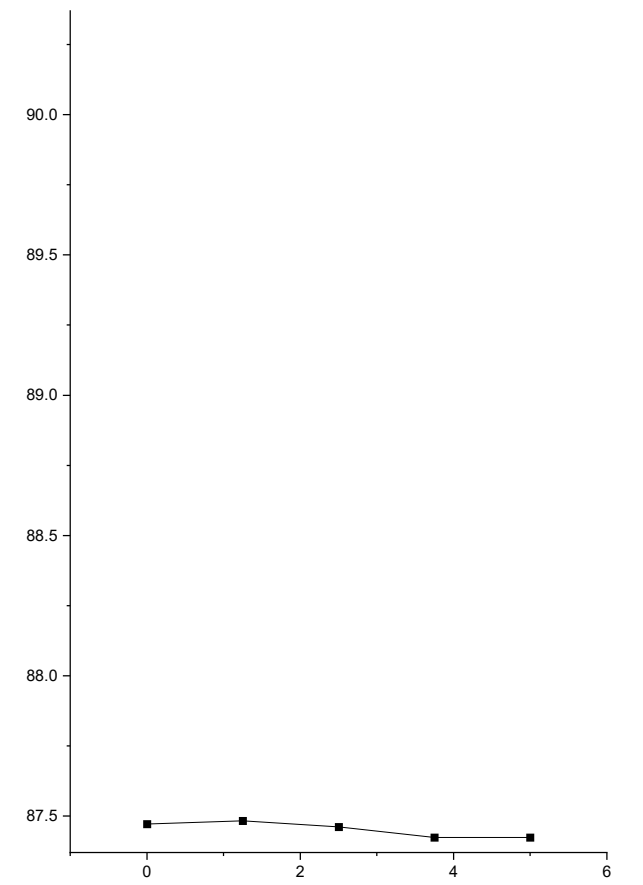
Cross-section @x= 200 m



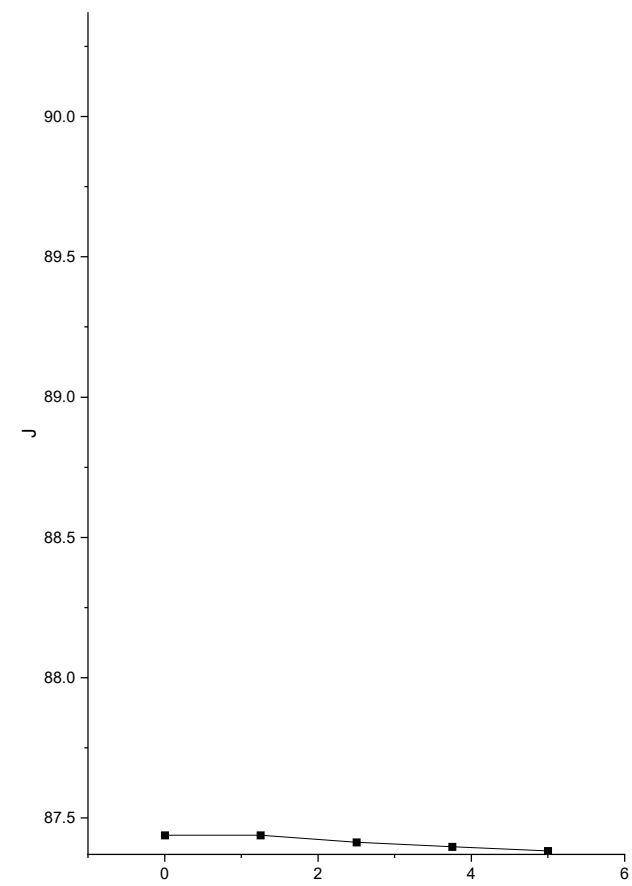
Cross-section @x=205 m



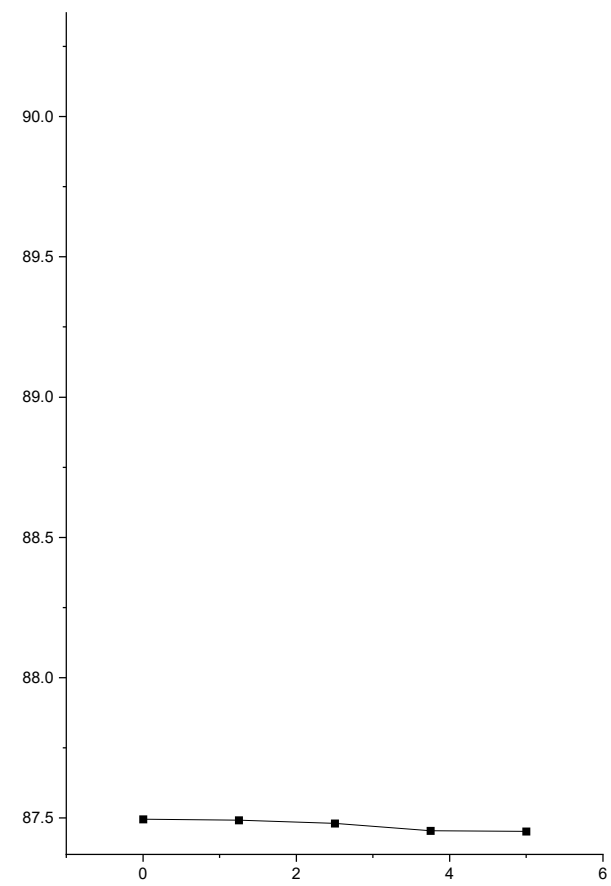
Cross-section @x=210 m



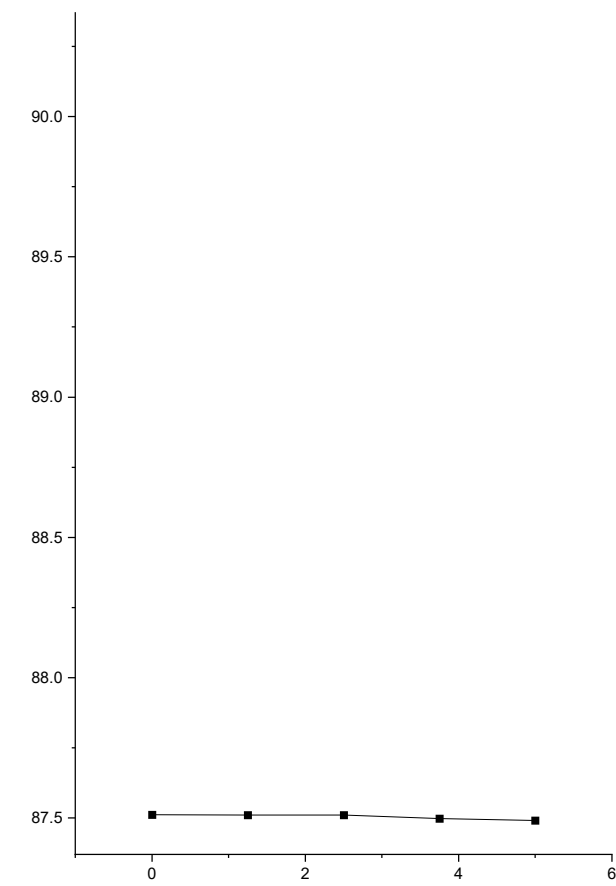
Cross-section @x=215 m




Cross-section @x=220 m



Cross-section @x=225 m

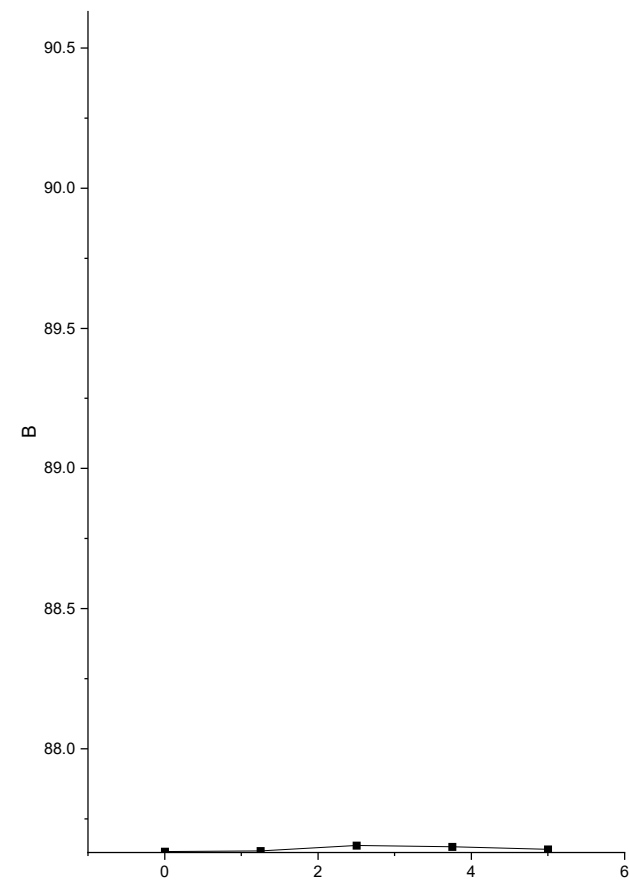


Cross-section @x=230 m

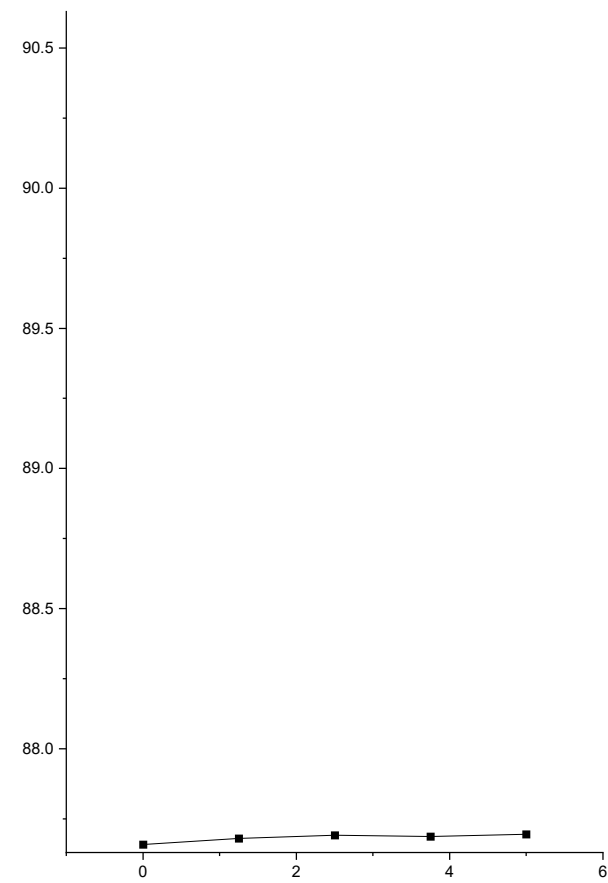


Cross-section @x=235 m

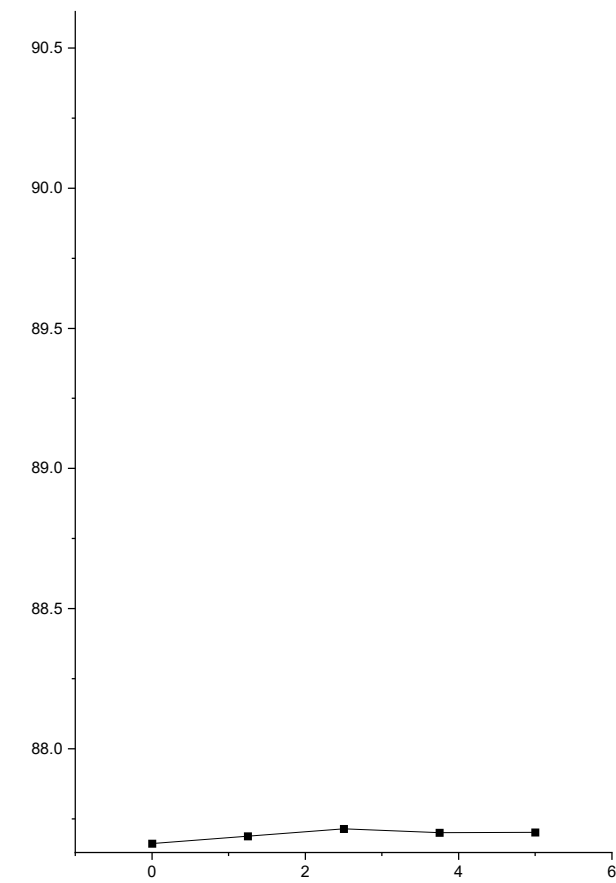
Group 6  
Road Profile



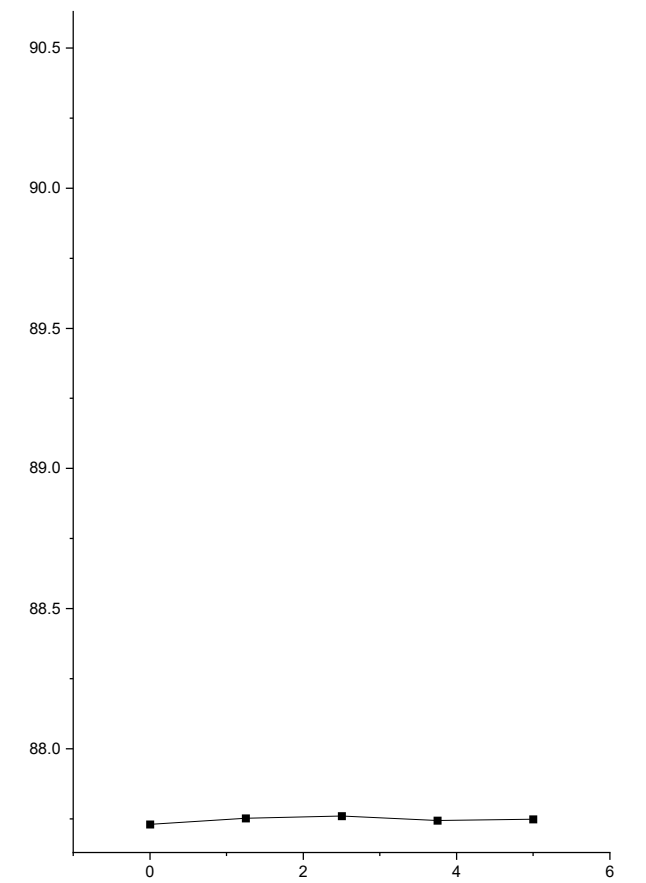
Cross-section @x=240 m



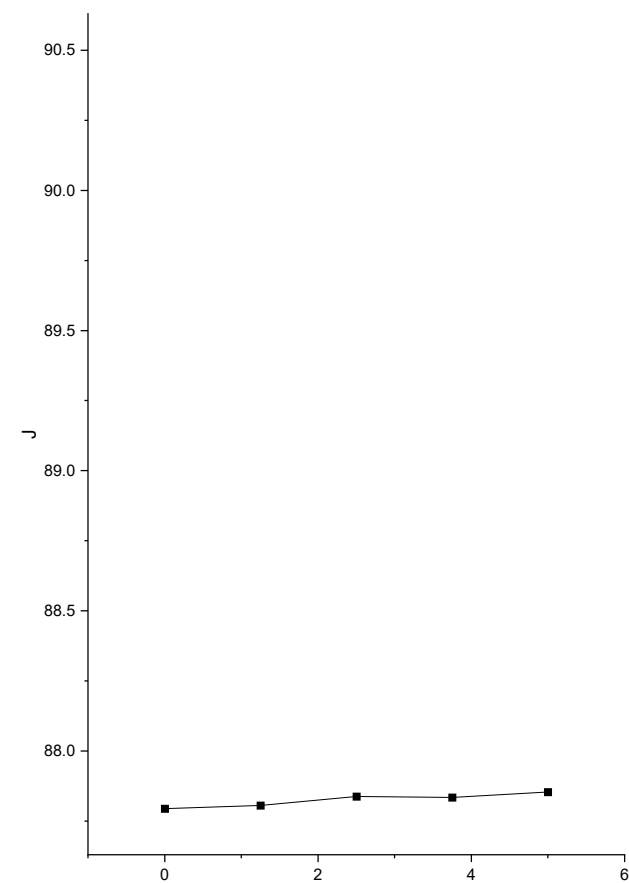
Cross-section @x=245 m



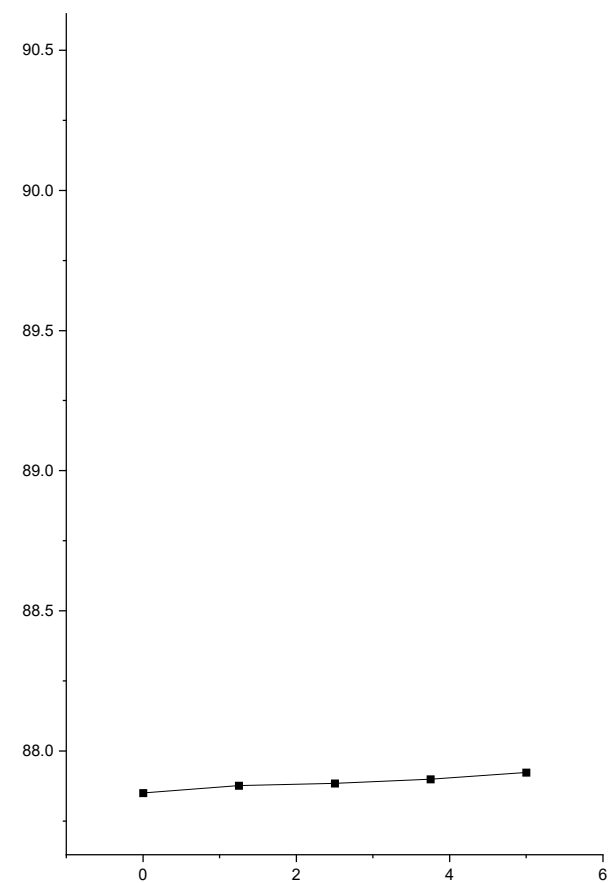
Cross-section @x=250 m



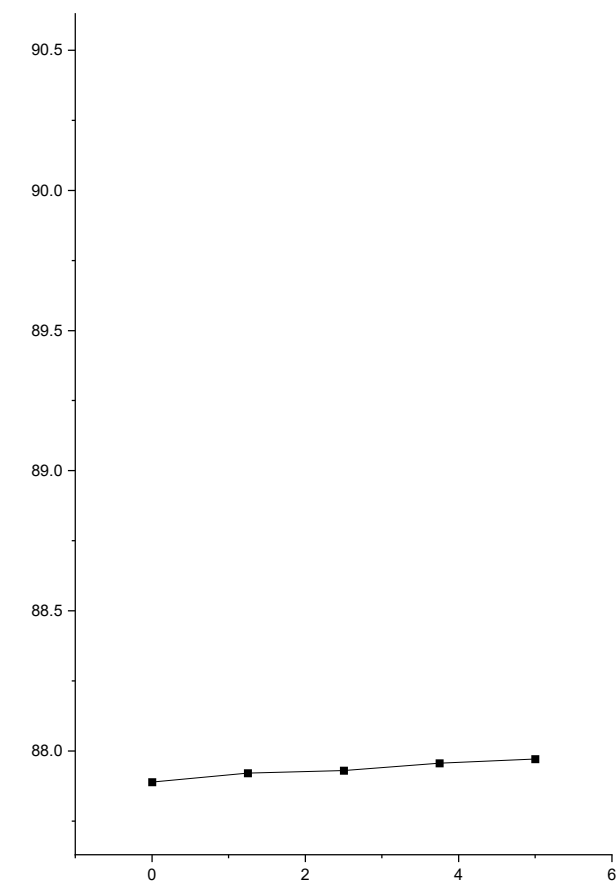
Cross-section @x=255 m



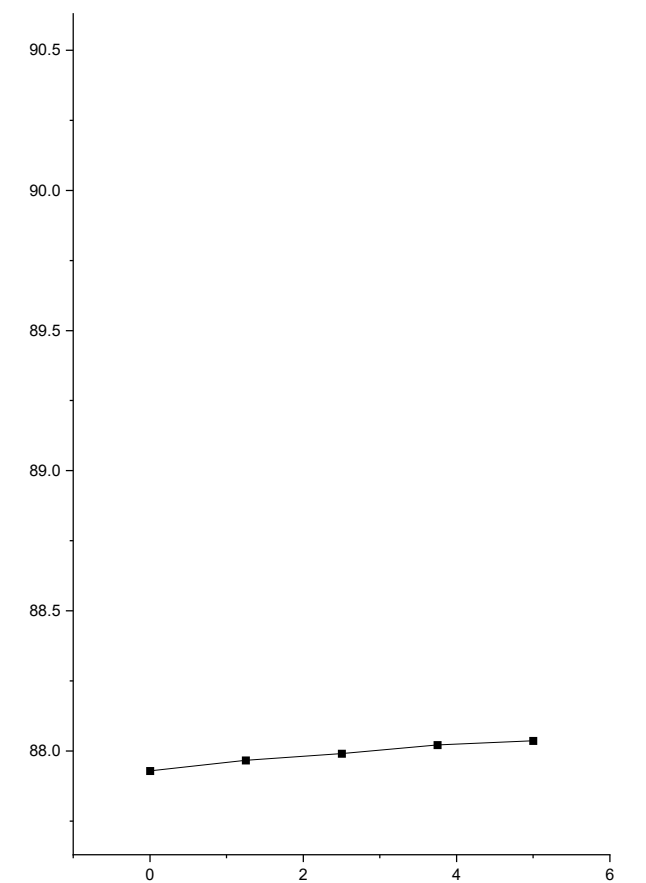
Cross-section @x=260 m



Cross-section @x=265 m

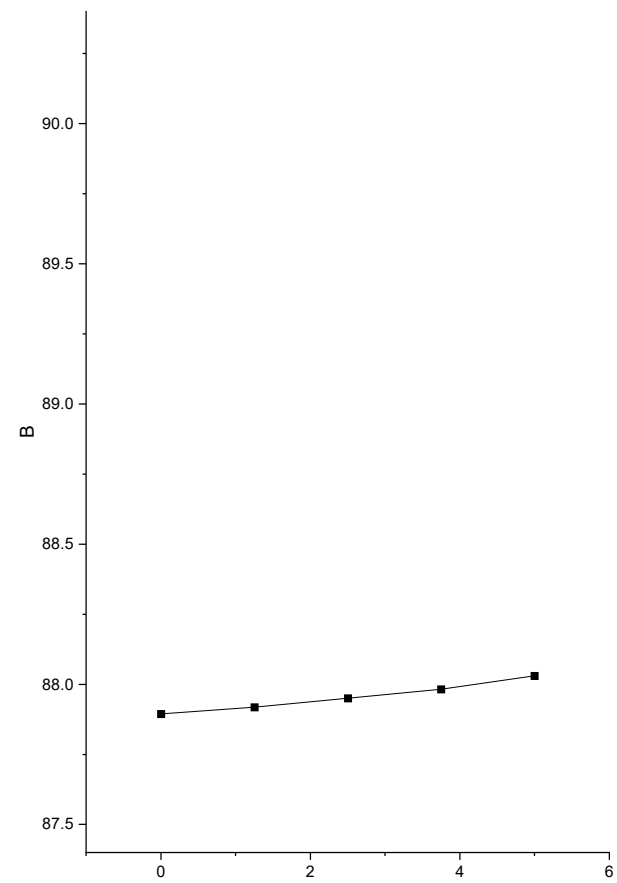


Cross-section @x=270 m

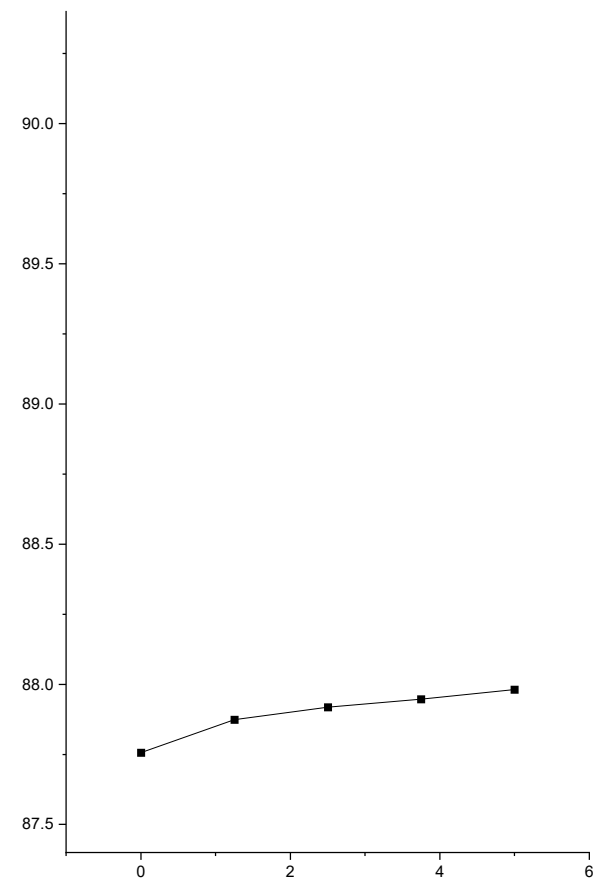


Cross-section @x=275 m

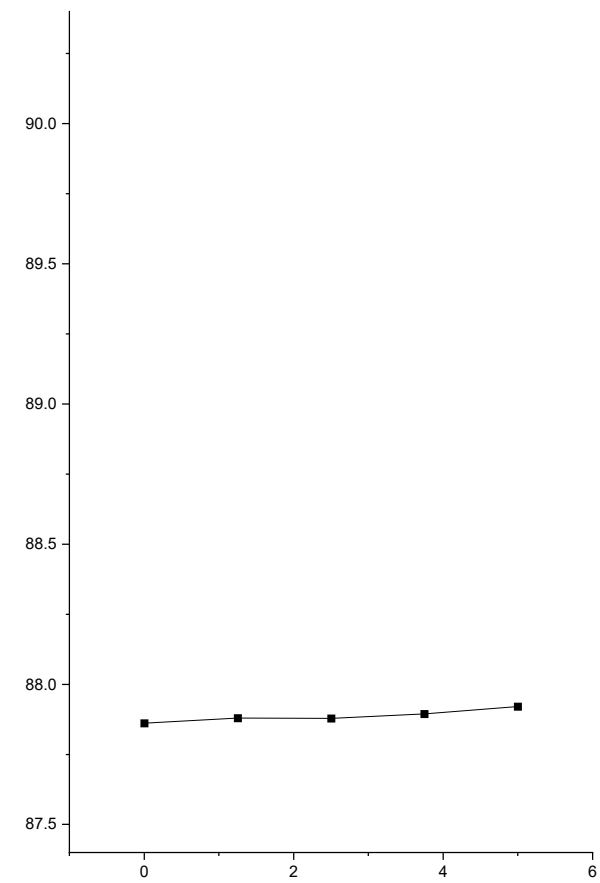
Group 6  
Road Profile



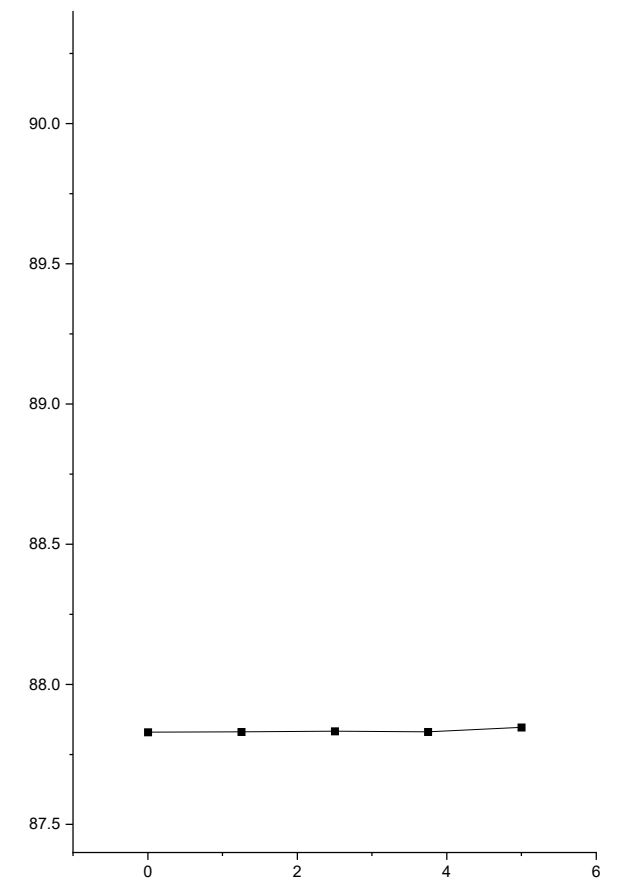
Cross-section @x=280 m



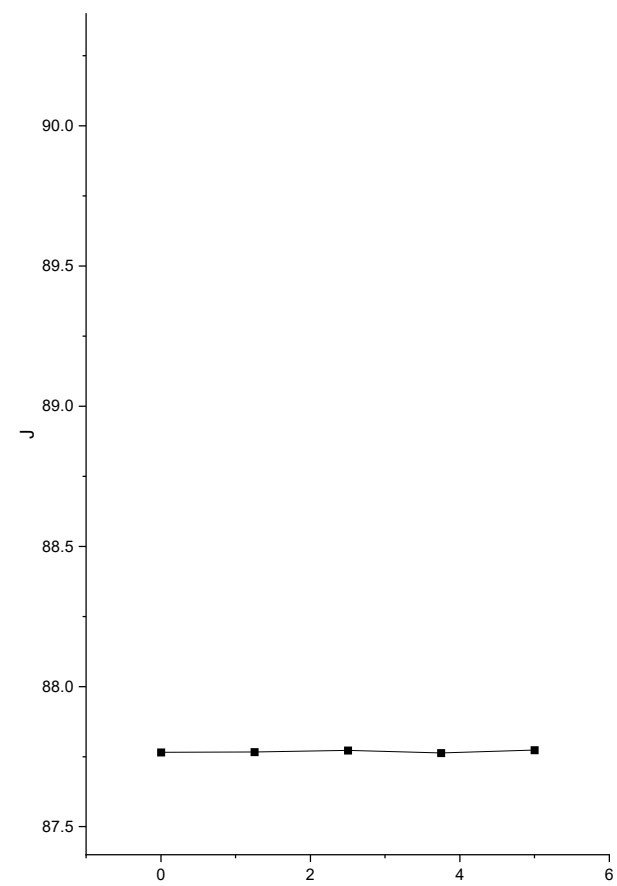
Cross-section @x=285 m



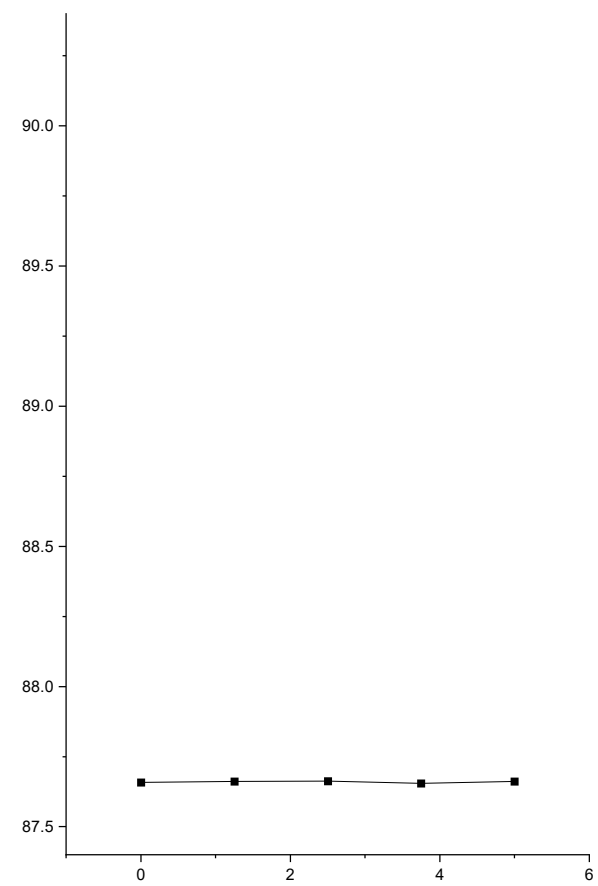
Cross-section @x=290 m



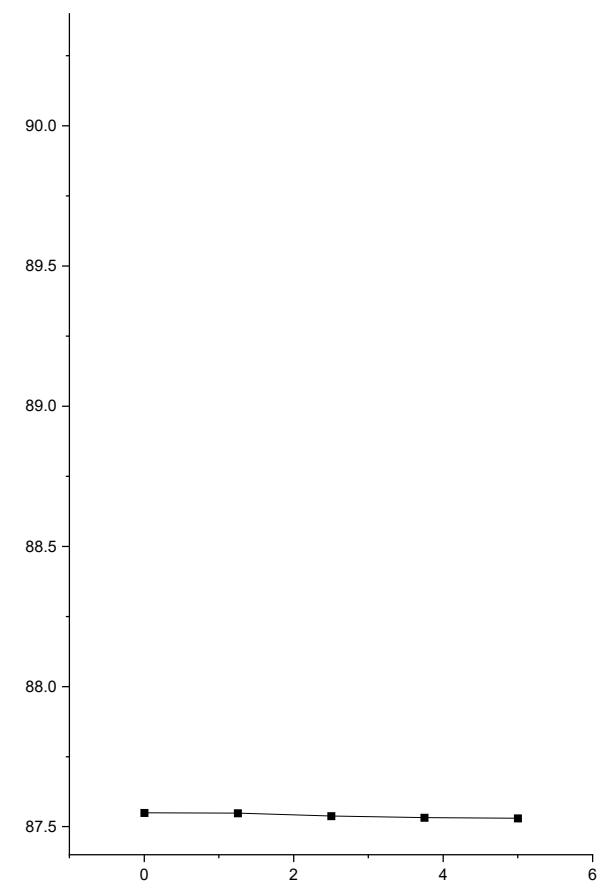
Cross-section @x=295 m



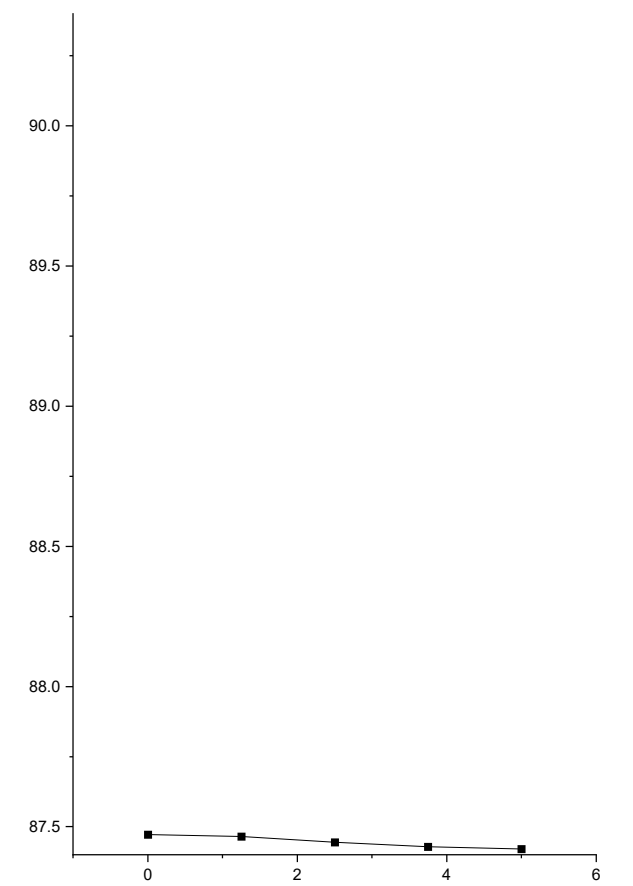
Cross-section @x=300 m



Cross-section @x=305 m



Cross-section @x=310 m



Cross-section @x=315 m

Group 6  
Road Profile