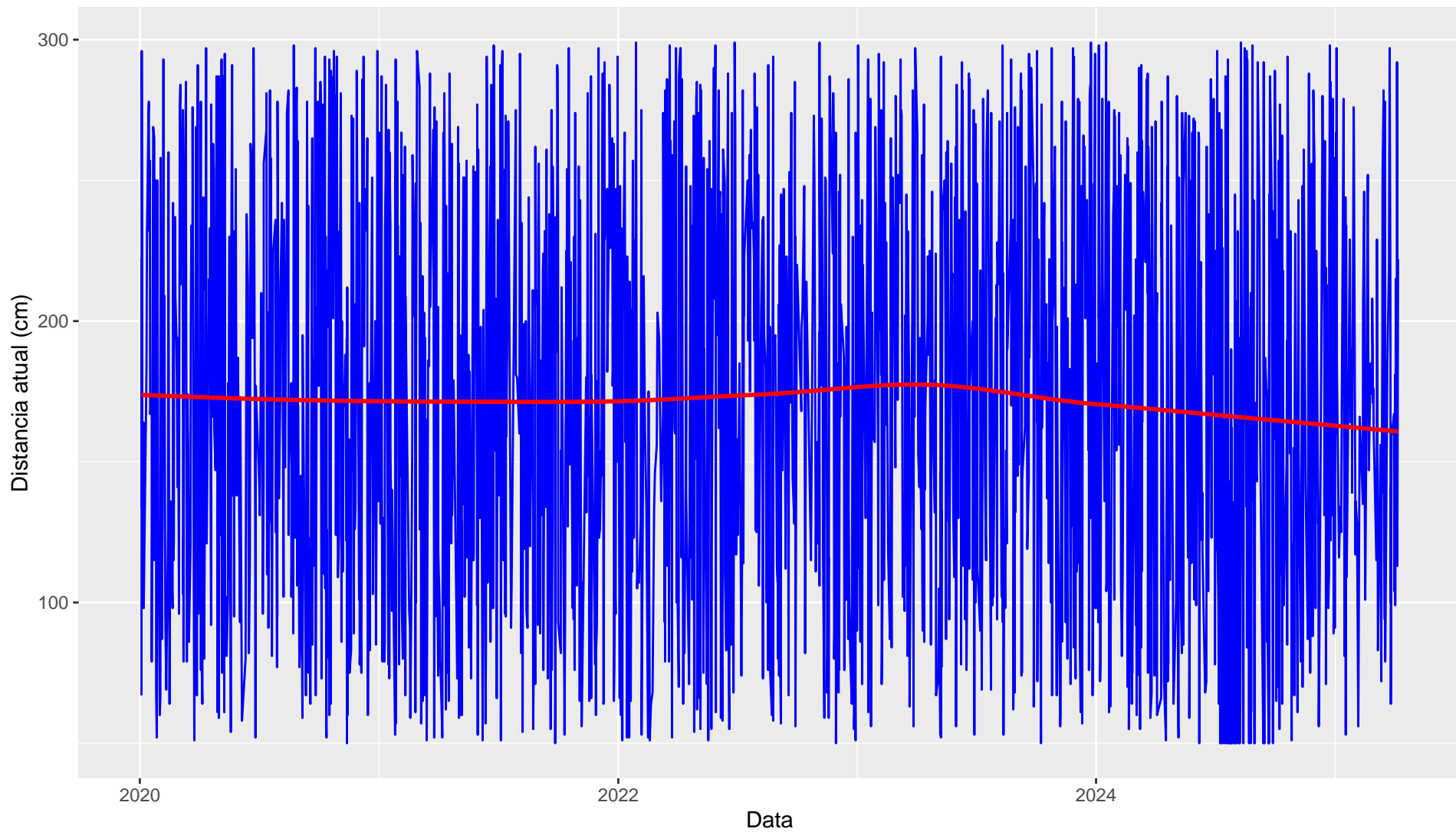
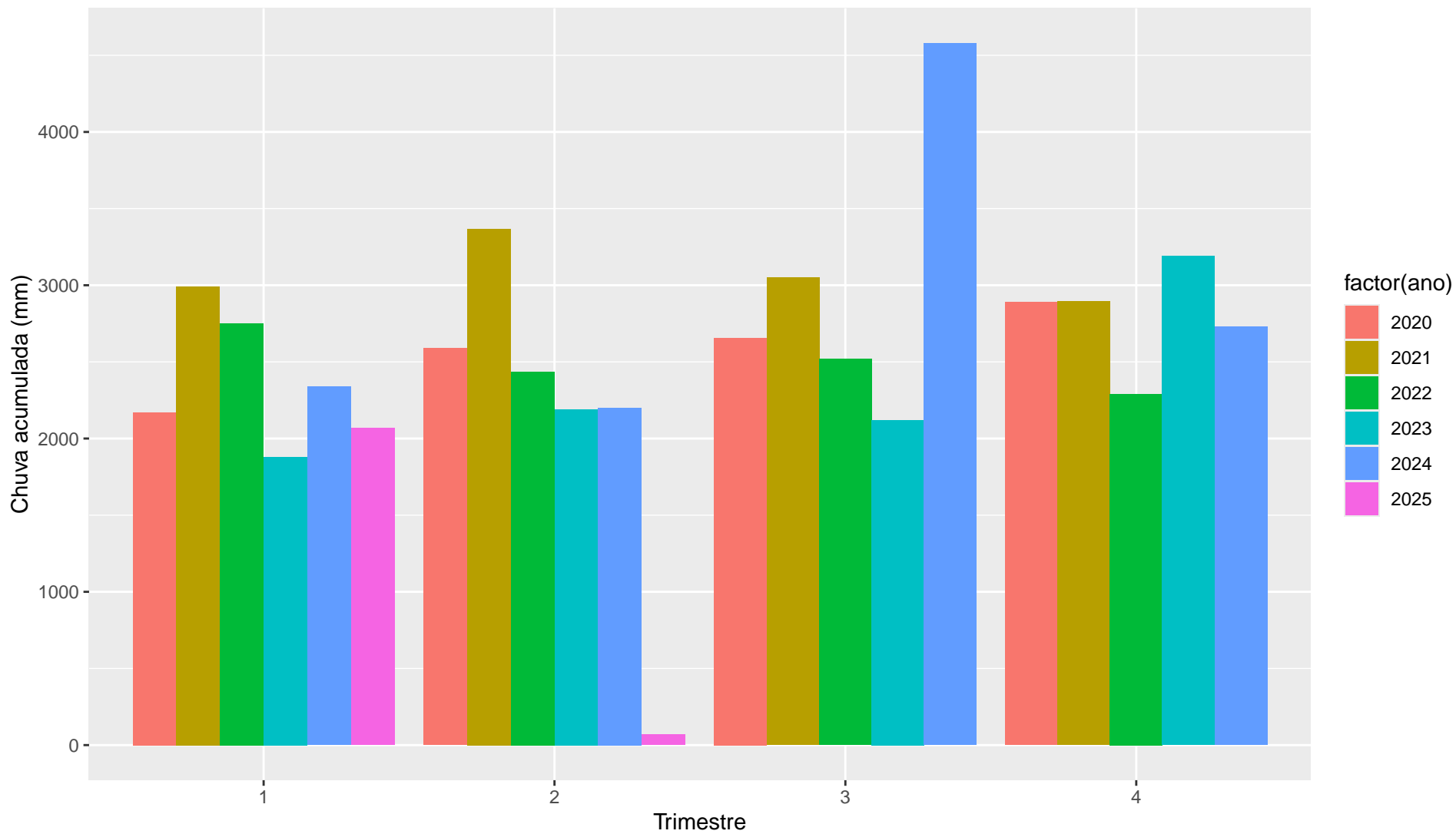


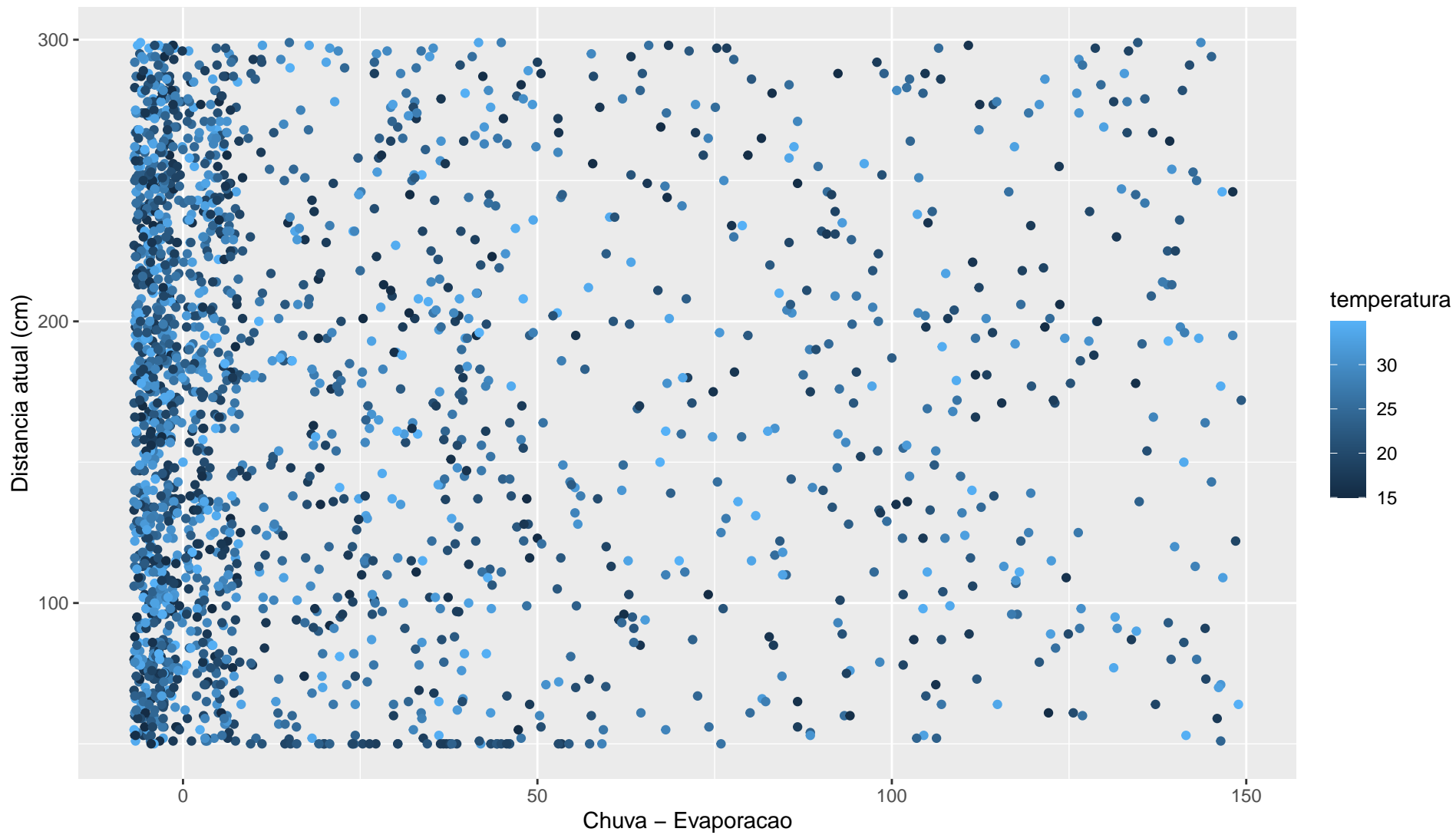
Tendência do nível do rio



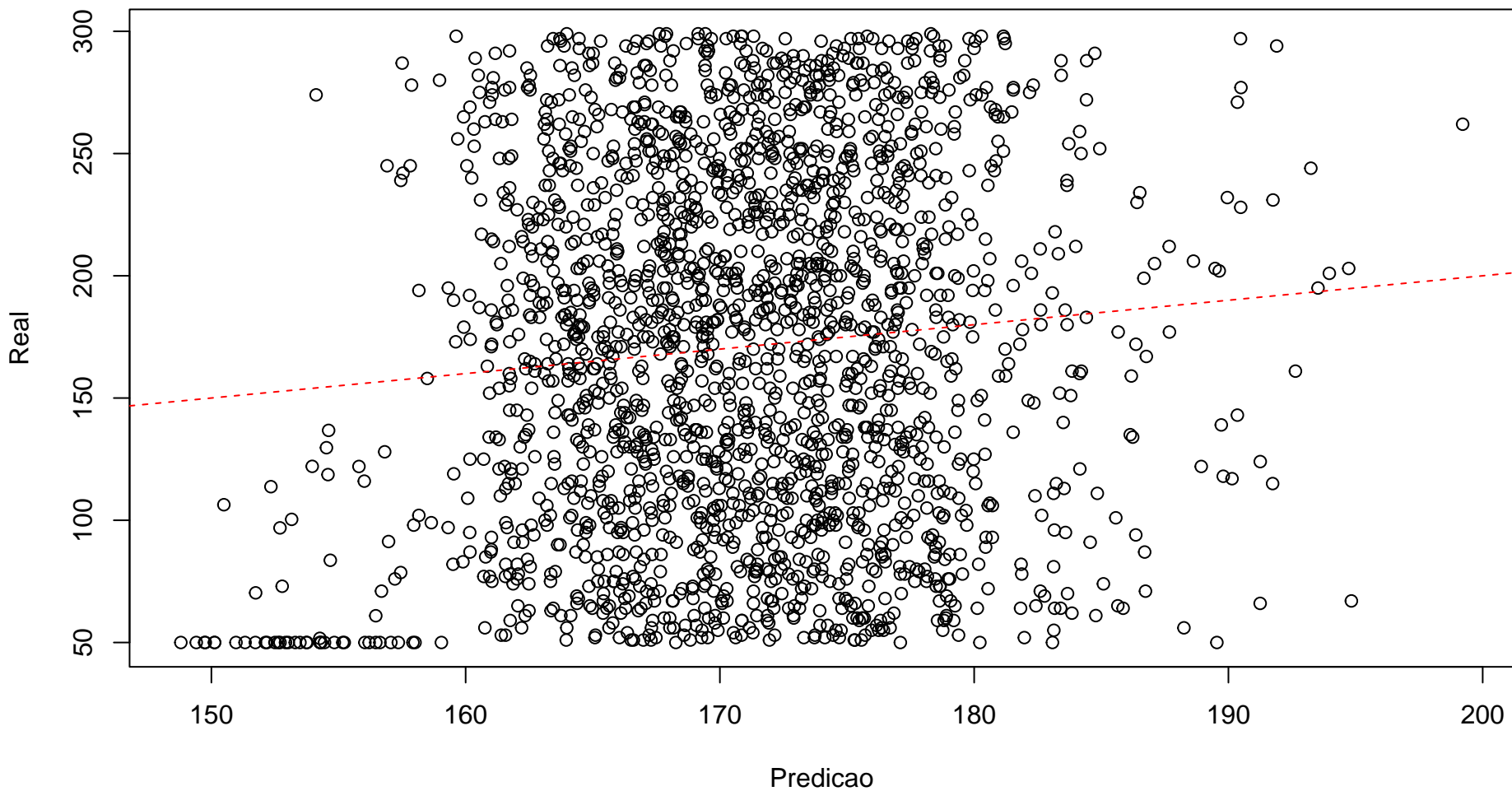
Chuva trimestral por ano



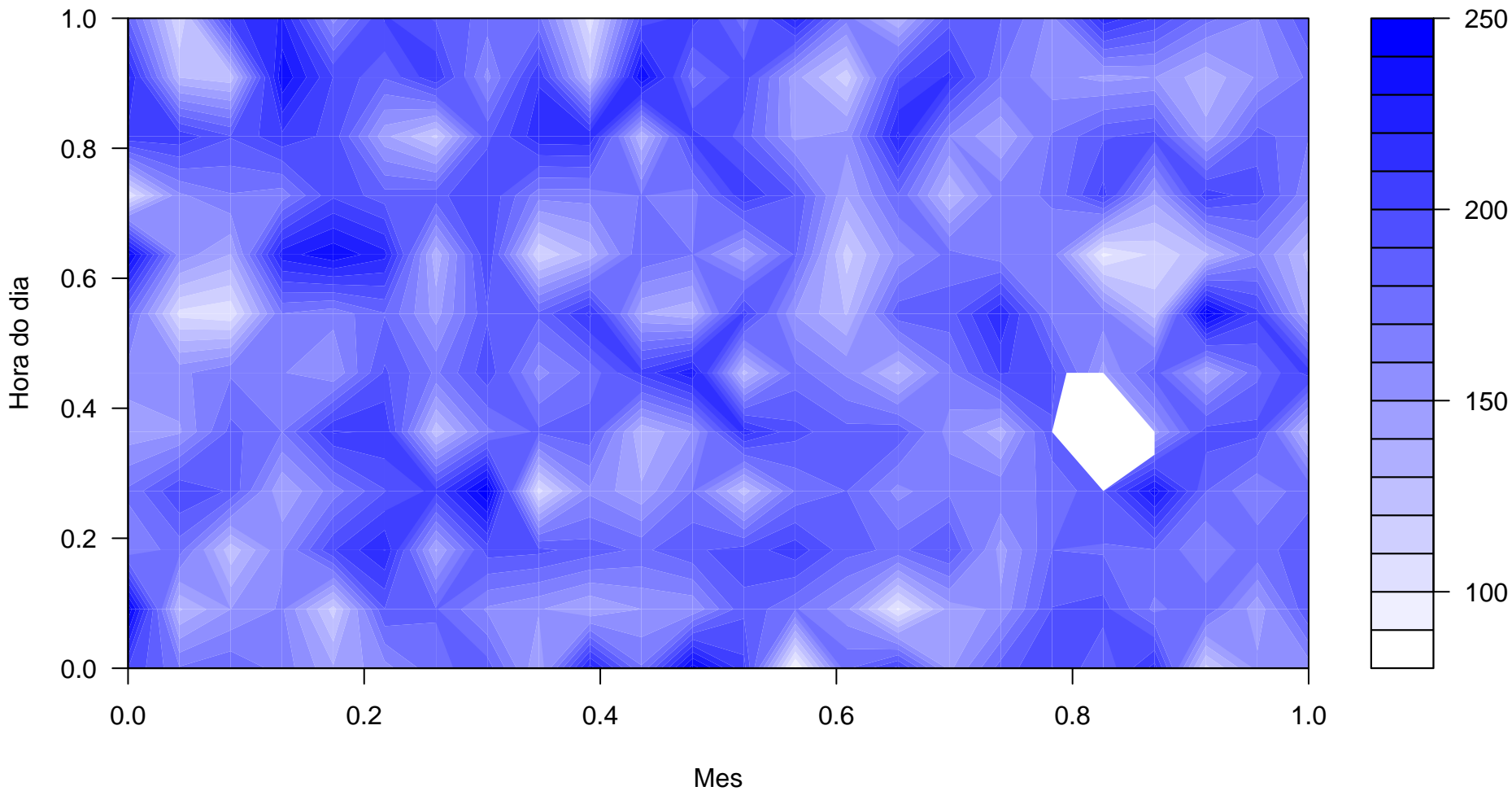
Saldo hidrico vs Distancia do rio



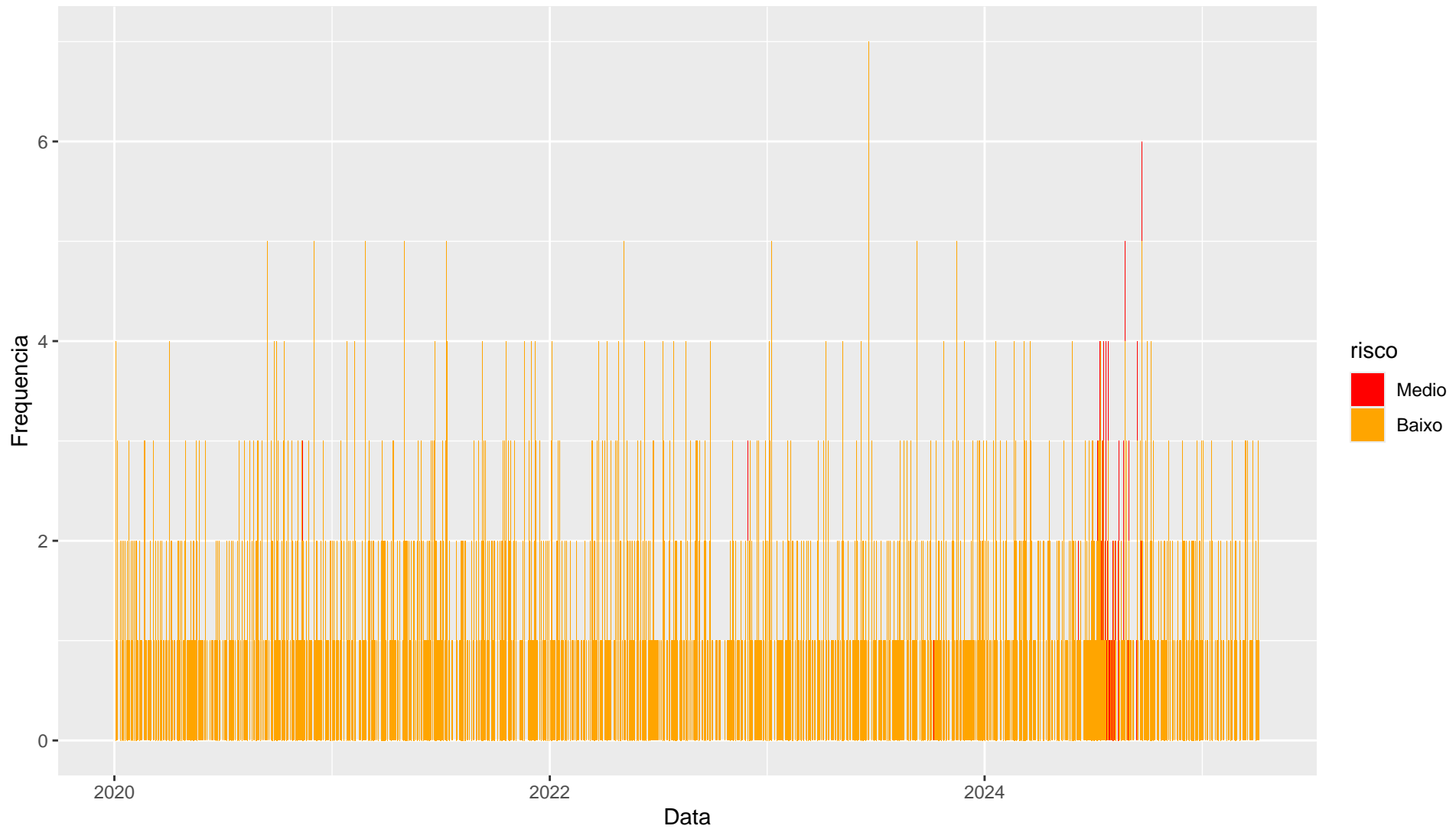
Predicao vs Real – Modelo Linear



Mapa de calor: nivel medio por hora e mes



Risco de transbordamento por data



Tendencia do nível do rio

