

System Features (Citizen's side)

1. Search locations in map and get directions to go there, Citizen can add his house location in to map
2. Reporting Emergency
3. Scheduling Appointment
4. Request a service
5. Inform a legal case
6. Submit documents

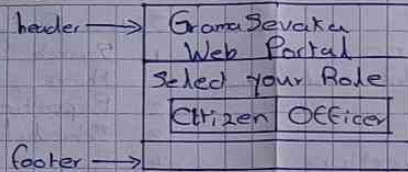
Service → Land Verification, Birth Certificate
Business License, Income Tax, Permit.

Form type → Description
(Form should submit)

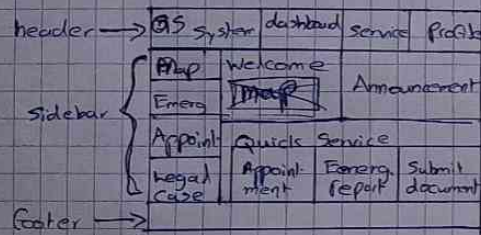
Document Submit → Upload File
Document Type (select)
Describe about it.

Citizen

Officer



Login	Register
Username	
P.W.	

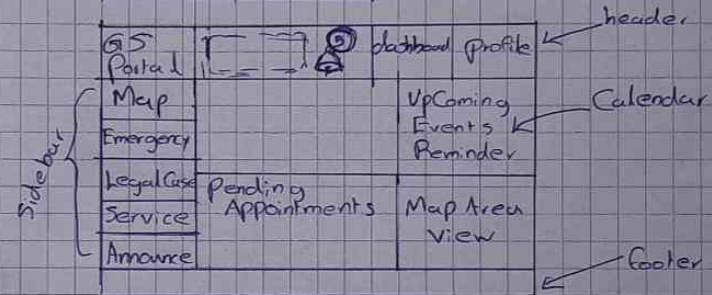
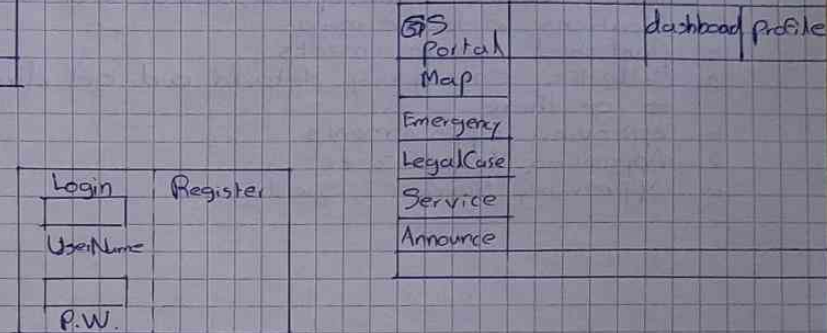


GIS Mapping → Search locations + Map (Hospital, GOA, etc)
Get directions
Add / Update Personal location

Emergency Reports → Emergency type select
select location on Map
Description about emergency
Upload Photos

Appointment → Select Service type
select Date → Calendar + Time
Description
* Showing appointment status → Approve

Legal Cases → My Case list
[Add Case] → Case Type
Description
Hearing date
* Showing status



GIS Mapping → Search locations on Map
Get directions
Add / Update / Delete location on Map
* GIS should see Area Overview on his Map tab

Emergency → Should Come Notification / Alert
Map see location in Map (Emergency)
Get directions to Go there

Legal Case → Showing → Total, Pending, Resolved Cases List

Announcement → Creating Announcement → Title
Content → Paragraph
Attachments
Create, update, delete

System Features (GS Officer's Side)

1. Search locations and get directions to go there, Officer can update, delete and add new locations in to the map
2. Published Announcements
3. Collecting emergency details and get directions to go there.
4. Approving appointments
5. Approving legal cases.
6. Approving Service requests.

Upcoming Event → Appointments should also remind there.
 Reminder legal Cases also remind

Service → Services Request List → Status + Action (Showing)