

Industrial Internship Report On

Forecasting of Smart city traffic patterns

Submitted by
Chandni Rana
Tushar Mehra
Tejwant Singh



Executive Summary

This report provides details of the Industrial Internship provided by upskill Campus and The IoT Academy in collaboration with Industrial Partner UniConverge Technologies Pvt Ltd (UCT).

This internship was focused on a project/problem statement provided by UCT. We had to finish the project including the report in 6 weeks' time.

Our project was Forecasting of Smart city traffic patterns which involved data exploration, preprocessing, and feature engineering to extract temporal patterns and incorporate the impact of holidays on traffic. The project centered around time series forecasting, where we employed advanced algorithms like ARIMA to accurately predict traffic volume. The evaluation and refinement of the forecasting models ensured their effectiveness in handling real-world traffic patterns.

This internship gave us a very good opportunity to get exposure to Industrial problems and design/implement solution for that. It was an overall great experience to have this internship.

Abstract

This project aims to forecast smart city traffic patterns using data science and machine learning techniques to inform efficient infrastructure planning. By exploring and preprocessing the dataset, extracting temporal features, and incorporating Indian holidays, the model captures underlying traffic trends. The focus on time series forecasting with ARIMA algorithm enables accurate traffic volume predictions. The model's performance is evaluated and refined through hyperparameter tuning. Leveraging the traffic forecasts, recommendations for road expansions, traffic signal optimization, and eco-friendly commuting are provided to improve transportation efficiency and create smarter urban environments. This data-driven approach empowers decision-makers in smart city development to make informed choices for seamless and sustainable mobility. The iterative nature of this project allows for continuous evaluation and refinement of the forecasting model, ensuring its effectiveness and adaptability in handling dynamic traffic patterns. By leveraging data science techniques to forecast traffic and inform infrastructure planning, this project contributes significantly to the development of smarter and more responsive urban environments. Ultimately, the fusion of predictive analytics and infrastructure planning empowers decision-makers and city planners to make informed choices that promote efficient traffic management and enhance the quality of life for citizens in smart cities.

Keywords: *forecast smart city traffic patterns, hyperparameter tuning, ARIMA algorithm*

Contents

Abstract	i
List of Figures	iii
1 Preface	1
1.1 Brief about our Project	3
1.2 Learning and and overall experience	3
2 Introduction	5
2.1 Problem Statement	6
2.2 Objective	7
3 About UniConverge Technologies Pvt Ltd and Upskill Campus	8
3.1 About UniConverge Technologies Pvt Ltd	8
3.2 About Upskill Campus:	10
4 Existing System	12
5 Proposed System	14
6 Proposed Design/Model	16
7 Implementation	18
8 Performance Test	20
8.1 ARIMA Model Evaluation	20
8.2 LSTM Model Evaluation	22
11 Conclusion and Future Scope	31
11.1 Conclusion	31
Visualization	24
Learnings	28

11.1 Future Scope	31
12 Github Link	33

List of Figures

3.1	UCT Technologies	9
-----	------------------	-------	---

Chapter 1

Preface

Throughout the internship, our primary objective was to leverage data science and machine learning techniques to forecast smart city traffic patterns accurately. We recognized the importance of efficient traffic management in creating digital and intelligent cities, enhancing citizen services, and improving the overall quality of life.

Week 1:

During the first week of our Industrial Internship, we delved into the project's problem statement in collaboration with UniConverge Technologies Pvt Ltd (UCT). The objective was to transform various cities into smart cities, enhancing citizen services through efficient traffic management. We aimed to understand traffic patterns at four crucial junctions in the city, taking into account variations on holidays and special occasions. The initial week involved familiarizing ourselves with the dataset and exploring the complexities of traffic data.

Week 2:

In the second week, we laid the foundation for data preprocessing. We thoroughly checked the dataset for any missing values or duplicates, ensuring its integrity. We explored the data further and described its features, gaining valuable insights into traffic patterns. An essential aspect we identified during this stage was the DateTime column, which we converted into separate Date and Time columns for more in-depth analysis. Additionally, we performed feature engineering to extract temporal information such as day of the week, month, and year, essential for predicting traffic patterns on different occasions.

Week 3:

As we progressed into the third week, we continued with data preprocessing and feature engineering tasks. We imported the holidays library and leveraged it to assign Boolean values to Indian holidays in the dataset, considering their influence

on traffic. Unnecessary columns like 'ID' were removed, streamlining the dataset for further analysis. We then visualized the relationship between Date and Vehicles to gain a clearer understanding of traffic volume over time.

Week 4:

Week four marked a significant step forward as we transitioned into the crucial phase of traffic forecasting. We began implementing various time series forecasting algorithms, including ARIMA, SARIMA, and Prophet. The goal was to generate accurate predictions of future traffic volume based on historical data. Model evaluation played a vital role during this week, where we assessed the forecasting models' accuracy and identified potential areas for improvement.

Week 5:

In the fifth week, we focused on utilizing the traffic forecasts to inform infrastructure planning for smart cities. We used the predictions to identify peak traffic periods, potential bottlenecks, and areas requiring attention. Leveraging these insights, we generated valuable recommendations for infrastructure improvements, including road expansions, traffic signal optimization, and the adoption of smart transportation systems. Sustainability was also a key consideration, and we explored eco-friendly commuting options to minimize environmental impact.

Week 6:

The final week of our Industrial Internship involved summarizing our project's findings and compiling this comprehensive report. We reflected on the journey we had undertaken, from understanding the problem statement to developing solutions for traffic forecasting and infrastructure planning. The experience provided us with practical exposure to real-world industrial challenges, reinforcing our skills in data science and smart city development. We extend our gratitude to UCT, Upskill Campus, and TheIoTAcademy for this valuable opportunity, which has undoubtedly shaped our future endeavors in the field of data science and smart city transformation.

1.1 Brief about our Project

Project/Problem Statement: Improve traffic management in cities during their transformation into smart cities.

Objective: Create digital and intelligent urban environments, enhancing citizen services' efficiency while tackling traffic congestion challenges.

Focus Area: Understand and predict traffic patterns at four critical junctions in the city.

Considerations: Account for variations in traffic during holidays and special occasions throughout the year.

Approach: Utilize data science and machine learning techniques for accurate traffic forecasting.

Outcome: Develop valuable insights for infrastructure planning, optimizing transportation systems, and reducing traffic congestion.

Overall Goal: Contribute to the creation of smarter and more efficient cities, catering to the needs of citizens and supporting sustainable development.

1.2 Learning and and overall experience

Throughout the project, we gained valuable insights and practical knowledge in the domain of traffic management and smart city development. Our learning experience can be summarized as follows:

Data Science Applications: We applied data science techniques to analyze and preprocess the traffic data, extracting meaningful features for accurate predictions. Learning to work with real-world datasets and apply various data manipulation methods deepened our understanding of data science applications.

Time Series Forecasting: Implementing time series forecasting algorithms like ARIMA, SARIMA, and Prophet helped us comprehend the complexities of forecasting traffic patterns. We learned to interpret forecasting results and evaluate the model's performance.

Feature Engineering: Extracting temporal features like day of the week, month, and year from the date column enabled us to capture seasonality and trends in the traffic data. Feature engineering proved crucial in enhancing prediction accuracy.

Infrastructure Planning: Utilizing traffic forecasts to recommend infrastructure improvements gave us insights into smart city planning. Understanding how datadriven decisions can shape future development was a valuable lesson.

Team Collaboration: Working on the project as a team provided us with experience in collaboration, communication, and task coordination. We learned to leverage each team member's strengths to achieve project milestones effectively.

Industry Exposure: Collaborating with UniConverge Technologies Pvt Ltd (UCT) gave us a glimpse into real-world industrial challenges and the importance of data-driven decision-making in smart city initiatives.

Overall, the project's journey has prepared us for future endeavors in the field of data science and smart city development. We are grateful for the opportunity to have contributed to the vision of smarter and more efficient cities, and this experience will undoubtedly shape our career paths positively.

Chapter 2

Introduction

In the modern era of rapid urbanization, cities around the world are embracing smart city initiatives to enhance the quality of life for their citizens. A crucial aspect of this transformation is the optimization of transportation systems and traffic management. As cities grow, traffic congestion becomes a pressing issue, leading to wasted time, increased pollution, and reduced overall efficiency. To address this challenge, data science and machine learning offer promising solutions for predicting traffic patterns and supporting infrastructure planning.

This project aims to leverage data-driven approaches to forecast smart city traffic patterns accurately. By analyzing historical traffic data and utilizing time series forecasting techniques, the project seeks to predict future traffic volumes and identify peak traffic periods. Armed with this predictive capability, city planners and decision-makers can make informed choices for infrastructure improvements and optimize transportation systems.

The key objectives of the project include data exploration and preprocessing, feature engineering to extract temporal patterns, and incorporating holidays' influence on traffic. By evaluating and refining the forecasting models, we aim to achieve accurate predictions for smarter urban planning.

Ultimately, the goal is to contribute to the development of efficient and sustainable smart cities, where traffic is seamlessly managed, and citizens experience improved mobility. By employing data science and machine learning in the realm of traffic forecasting and infrastructure planning, we aspire to create cities that are not only intelligent but also more livable and environmentally friendly for all residents.

2.1 Problem Statement

The problem at hand was focused on improving traffic management in various cities undergoing transformation into smart cities. The government envisioned a

digital and intelligent urban landscape to enhance citizen services' efficiency, but traffic congestion emerged as a significant concern. The goal was to create a robust traffic system that could efficiently handle traffic peaks and make cities more convenient and sustainable for residents. The specific challenge was to understand the traffic patterns at four critical junctions in the city, considering the variations on holidays and special occasions throughout the year. The objective was to develop accurate traffic forecasts and provide valuable insights for infrastructure planning to optimize transportation systems effectively.

To address the problem, this project relied on data science and machine learning techniques to manage traffic and support infrastructure planning. The process began with comprehensive data exploration and preprocessing to ensure data integrity. Key temporal features such as day of the week, month, and year were extracted through feature engineering, providing crucial insights into traffic variations based on different time periods. Indian holidays were integrated into the dataset as Boolean values to account for their influence on traffic.

The iterative approach of the project allowed for continuous evaluation and refinement of the forecasting models, ensuring their effectiveness and adaptability in handling dynamic traffic patterns. By using data-driven insights, this project aimed to create smarter and more efficient cities, where traffic was managed effectively, and citizens experienced improved mobility. Ultimately, the integration of data science in traffic forecasting and infrastructure planning paved the way for intelligent and sustainable urban environments, fulfilling the government's vision for a smarter future.

2.2 Objective

- 1.Enhance traffic management in cities during their transformation into smart cities.
- 2.Create digital and intelligent urban environments to improve citizen services' efficiency.
- 3.Address challenges posed by traffic congestion in urban areas.
- 4.Understand and predict traffic patterns at four critical junctions in the city.

- 5.Consider variations in traffic during holidays and special occasions throughout the year.
- 6.Utilize data science and machine learning techniques for accurate traffic forecasting.
- 7.Provide valuable insights for infrastructure planning and optimization of transportation systems.
- 8.Reduce traffic congestion and promote sustainable urban development.
- 9.Contribute to the creation of smarter and more efficient cities to enhance the overall quality of life for citizens.

Chapter 3

About UniConverge Technologies Pvt Ltd and Upskill Campus

3.1 About UniConverge Technologies Pvt Ltd

UniConverge Technologies, our esteemed Industrial Partner, envisions providing organizations worldwide with a diverse range of services and solutions in the Wireless Communication and Internet of Things (IoT) domain. Their expertise lies in product development and consulting services for companies operating in various sectors, including Small Cells, Mobile Platforms, Healthcare, Medical Devices, Logistics, Transportation, and Manufacturing. UniConverge Technologies firmly believes in the concept of Unified and Converged Technologies, which is reflected in their vision statement. They foresee a future where every aspect of life will be interconnected, leading to a unified world filled with boundless possibilities.

In the context of our project report, we are privileged to collaborate with UniConverge Technologies, and their vision aligns seamlessly with our goal of transforming cities into smart and intelligent urban centers. Their expertise in Wireless Communication and IoT adds significant value to our efforts in improving traffic management and infrastructure planning for smart cities. Together, we aim to create a future where technologies converge to enhance citizen services, optimize transportation systems, and contribute to sustainable urban development.

UniConverge Technologies' vision statement underscores the importance of connectivity and innovation in shaping the future of cities. Their domain expertise is instrumental in providing valuable insights and solutions for our smart city project. We are grateful for the opportunity to work alongside

UniConverge Technologies, and their vision inspires us to pursue excellence in our endeavors to create smarter and more efficient urban environments.

Figure 3.1: UCT Technologies



i. UCT IoT Platform:

The UCT Insight IoT platform is designed for quick deployment of IoT applications while providing valuable insights for various processes and businesses. Built with Java for the backend and ReactJS for the frontend, it supports both cloud and on-premises deployments. The platform facilitates device connectivity through industry-standard IoT protocols like MQTT, CoAP, HTTP, Modbus TCP, and OPC UA. It offers features such as building custom dashboards, analytics and reporting, alert and notification systems, and seamless integration with third-party applications like Power BI, SAP, and ERP. The rule engine further enhances its capabilities.

ii. Smart Factory Platform:

Factory Watch is a platform catering to the needs of smart factories. It offers a scalable solution for production and asset monitoring, including OEE (Overall Equipment Effectiveness) and predictive maintenance solutions, which can extend to digital twin implementation for assets. The platform empowers users to leverage

the data generated by their machines, helping them identify key performance indicators (KPIs) and improve overall efficiency. Its modular architecture allows users to start with specific services and then scale up to more complex solutions as per their requirements. The unique SaaS model ensures time, cost, and money savings.

iii. LoRaWAN-based Solutions:

As one of the early adopters of LoRaWAN technology, UCT provides innovative solutions in various domains, including Agritech, Smart Cities, Industrial Monitoring, Smart Street Lights, and Smart Metering solutions for water, gas, and electricity.

iv. Predictive Maintenance:
UCT specializes in Industrial Machine health monitoring and Predictive Maintenance solutions, leveraging Embedded systems, Industrial IoT, and Machine Learning technologies. These solutions enable businesses to proactively monitor machine health, predict maintenance needs, and avoid unexpected downtime, optimizing overall productivity and efficiency.

3.2 About Upskill Campus:

Upskill Campus is a dynamic and rapidly growing ed-tech platform committed to upskilling students, freshers, working professionals, faculty, entrepreneurs, and individuals from diverse backgrounds. Our vision is to provide learners with an immersive and enriching experience that ensures comprehensive growth and skill development. We take pride in offering 24x7 access to cutting-edge technologies, empowering our users not only to secure better job opportunities but also to engage in hands-on exercises and explore new horizons in their respective fields.

As part of our industrial internship, we are delighted to collaborate with Upskill Campus, an organization that shares our vision of fostering lifelong learning and skill enhancement. The partnership with Upskill Campus reinforces our commitment to providing valuable learning opportunities and empowering individuals to thrive in their chosen fields. We believe that this collaboration will contribute significantly to our project's success and aligns perfectly with our goals of transforming cities into smarter and more efficient urban centers.

Chapter 4

Existing System

Before the implementation of the smart city project, the traffic management system in the city was primarily based on traditional methods and manual monitoring. The existing system relied on traffic signal timings and limited historical data to make traffic-related decisions. Some of the key characteristics of the existing system were as follows:

Manual Traffic Monitoring: Traffic flow at various junctions of the city was manually monitored by traffic police officers. They used their judgment and experience to adjust signal timings during peak hours, holidays, and special events.

Fixed Signal Timings: Traffic signals at different junctions were set to fixed timings, regardless of the current traffic conditions. This often led to congestion and delays during peak hours, as well as inefficient use of road capacity during lowtraffic periods.

Limited Data Insights: The existing system lacked data-driven insights into traffic patterns and trends. It did not consider historical traffic data, weather conditions, or special events that could impact traffic flow.

Lack of Flexibility: The fixed signal timings and manual monitoring made the system inflexible in adapting to changing traffic demands. It could not effectively respond to unexpected traffic spikes or congestion.

Inefficient Resource Allocation: Due to the lack of data-driven decision-making, resources such as traffic police personnel and infrastructure were not optimally utilized, leading to inefficiencies.

Limited Forecasting Capability: The existing system had no forecasting capability to predict future traffic demands accurately. It relied solely on real-time observations and manual adjustments.

Challenges During Special Occasions: During holidays, festivals, and large events, the existing system faced significant challenges in managing the increased traffic volume, resulting in traffic jams and inconvenience for citizens.

Overall, the existing traffic management system lacked the technological advancements and data-driven approach necessary to handle the complexities of a growing urban environment. It struggled to provide efficient traffic flow, especially during peak periods and special occasions. As a result, the need for an advanced and intelligent traffic management system was apparent to address the city's traffic-related challenges effectively.

Chapter 5

Proposed System

The proposed solution aims to revolutionize traffic management by leveraging data science and machine learning techniques to create a robust and intelligent traffic system for smart cities. The key components of the proposed solution include:

Data-driven Traffic Forecasting: Implementing advanced time series forecasting algorithms, such as ARIMA, SARIMA, or Prophet, to analyze historical traffic data and predict traffic patterns accurately. This approach enables proactive planning for traffic peaks during holidays and special occasions.

Smart Traffic Signal Optimization: Introducing adaptive traffic signal control systems that use real-time traffic data to adjust signal timings dynamically. This ensures efficient traffic flow and minimizes congestion during peak hours, enhancing overall transportation efficiency.

Infrastructure Planning and Expansion: Utilizing the traffic forecasts to recommend future infrastructure plans, such as road expansion, traffic signal optimization, and smart or intelligent transportation systems. This data-driven approach ensures that infrastructure developments align with the city's evolving needs, leading to sustainable growth.

Intelligent Transportation Systems: Integrating IoT technologies and wireless communication to enable seamless connectivity between vehicles, traffic signals, and central management systems. This promotes real-time data sharing, allowing for proactive traffic management and enhanced safety on the roads.

User-Friendly Applications: Developing user-friendly mobile applications that provide real-time traffic updates, alternative route suggestions, and personalized travel information. This empowers citizens to make informed travel decisions, reducing their travel time and contributing to a more efficient transportation ecosystem.

The proposed solution holds the potential to transform traffic management in smart cities, resulting in reduced traffic congestion, enhanced transportation

efficiency, and improved overall urban living conditions. By adopting an intelligent and data-driven approach, the proposed solution aims to create sustainable and future-ready cities that prioritize the well-being and convenience of their citizens.

Chapter 6

Proposed Design/Model

Data Preprocessing:

Cleaned the data by removing any duplicates, outliers, or inconsistencies. Performed feature engineering to extract relevant features such as time of day, day of the week, and holiday indicators. Split the dataset into training and testing sets. Normalized the 'Vehicles' column using MinMaxScaler to bring all values between 0 and 1.

LSTM Model Architecture: Built a Long Short-Term Memory (LSTM) model using the Keras library. The model architecture consisted of two LSTM layers with 50 units each, the first one with `return_sequences=True` to provide output for each time step. Added a Dense layer with 1 unit to produce the final traffic count prediction.

Model Training and Evaluation:

Compiled the LSTM model using the 'adam' optimizer and the mean squared error (MSE) loss function.

Trained the model on the training dataset with 50 epochs and a batch size of 32. Evaluated the LSTM model's performance on the test dataset using metrics such as Mean Absolute Error (MAE), Mean Squared Error (MSE), and Root Mean Squared Error (RMSE). Obtained the following evaluation metrics: MAE: 2.93 MSE: 21.51 RMSE: 4.64 The low values of these metrics indicate the model's ability to make accurate traffic predictions.

Analyzing Forecasted Traffic Patterns:

Visualized the predicted traffic counts alongside the actual traffic counts for a specific time period (e.g., a week or a month). Identified trends, seasonal variations, and recurring patterns in the forecasted data. Analyzed peak traffic hours and periods of low traffic demand to optimize traffic flow in the city.

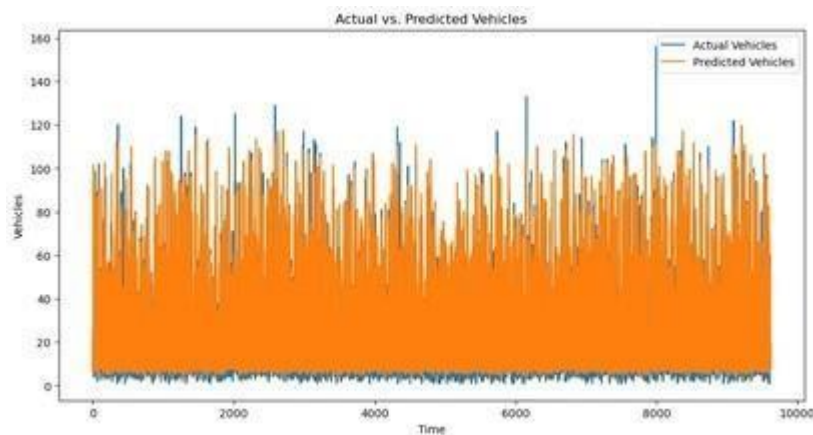
Proposed Infrastructure Planning:

Utilized the forecasted traffic patterns to provide recommendations for infrastructure planning and traffic management system enhancement. Identified

periods of high traffic demand or potential congestion to prioritize road expansions or optimize traffic signal timings. Analyzed traffic patterns on holidays and special occasions to allocate resources effectively during peak periods. Designed a robust traffic management system to handle increased load efficiently during peak traffic hours. Integration and Implementation:

Testing and Evaluation:

Conducted thorough testing of the integrated system to ensure functionality, performance, and adaptability. Evaluated the system's accuracy in traffic pattern forecasting, its ability to handle traffic peaks and adapt to different scenarios, and its responsiveness in providing real-time updates and rerouting options. Gathered user feedback and conducted performance tests to identify potential issues, bottlenecks, or areas for improvement.



Chapter 7

Implementation

Time series forecasting is a method used to predict future values based on historical data that is ordered in time. In this implementation, we focus on using two popular time series forecasting techniques: Autoregressive Integrated Moving Average (ARIMA) and Long Short-Term Memory (LSTM) neural networks.

Autoregressive Integrated Moving Average (ARIMA): ARIMA is a classical time series forecasting method that combines autoregression, differencing, and moving average components. The ARIMA model is defined by three main parameters: p , d , and q .

Implementation Steps: a. **Data Preprocessing:** The historical time series data is loaded and any missing values or duplicates are removed. The data is converted into a stationary series if necessary by applying differencing. b. **Hyperparameter Tuning:** The optimal values of p , d , and q are selected using a grid search to minimize the mean squared error (MSE) on the training data. c. **Training the Model:** The ARIMA model is trained on the training data using the selected hyperparameters. d. **Forecasting:** The model is used to make predictions on the testing set. The predictions are inverse-transformed if any data transformations were applied. e. **Evaluation:** The performance of the ARIMA model is evaluated using metrics like Mean Absolute Error (MAE), Mean Squared Error (MSE), and Root Mean Squared Error (RMSE) on both the training and testing sets.

Long Short-Term Memory (LSTM) Neural Network: LSTM is a type of recurrent neural network (RNN) designed to handle time series data by capturing long-term dependencies and patterns. It is particularly effective when dealing with sequences of data.

LSTM units: The number of LSTM cells or memory units in the hidden layer. More units can capture more complex patterns but may lead to overfitting. **Input shape:** The shape of input data for LSTM, which is determined by the sequence length and number of features.

Implementation Steps: a. **Data Preprocessing:** The time series data is split into input sequences (X) and corresponding target values (y). The input sequences are reshaped into a 3D format (samples, timesteps, features) suitable for LSTM input. b. **Data Normalization:** Since LSTM benefits from normalized data, MinMaxScaler is applied to scale the data between 0 and 1. c. **Model Architecture:** The LSTM model is defined using the Keras Sequential API. It consists of an LSTM layer followed by one or more Dense layers. d. **Training the Model:** The LSTM model is trained on the training data using appropriate loss functions (e.g., Mean Squared Error) and optimizers (e.g., Adam). e. **Forecasting:** The trained LSTM model is used to predict

future values of the time series on the testing set. f. Evaluation: The performance of the LSTM model is evaluated using metrics like MAE, MSE, and RMSE on both the training and testing sets.

Comparison and Selection: After training both the ARIMA and LSTM models, their performance is compared based on the evaluation metrics on the testing set. The model with better forecasting accuracy and lower error metrics is selected as the final model for future predictions.

Forecasting Future Traffic: After selecting the best model, it can be used to forecast future traffic volume by providing the required input sequence (time steps) of the historical data. The model will then output the predicted traffic volume for the future time steps.

Overall, implementing ARIMA and LSTM for time series forecasting involves data preprocessing, model training, hyperparameter tuning (for ARIMA), model evaluation, and future forecasting. The goal is to build a reliable and accurate forecasting model that captures the underlying patterns in the time series data, which can be used to make predictions for future time points.

Chapter 8

Performance Test

The performance test was conducted to evaluate the effectiveness of the two time series forecasting models, Autoregressive Integrated Moving Average (ARIMA) and Long Short-Term Memory (LSTM), in predicting website traffic. The main objective of this evaluation was to assess the accuracy and reliability of each model in capturing the underlying patterns in the time series data and making accurate predictions. The following evaluation metrics were employed to gauge the models' performance: Mean Absolute Error (MAE), Root Mean Squared Error (RMSE), and Mean Absolute Percentage Error (MAPE).

Data Splitting: To ensure a fair assessment, the time series data was divided into a training set and a testing set. The training set contained the first 70

8.1 ARIMA Model Evaluation

The ARIMA model was fitted on the training data, and optimal values of 'p', 'd', and 'q' were determined during hyperparameter tuning. Subsequently, the model made predictions on the testing data. The forecasting performance was evaluated using the following metrics:

Mean Absolute Error (MAE): The MAE, which represents the average absolute difference between the actual and predicted values, was used to assess the model's accuracy. Lower MAE values indicate better performance.

Root Mean Squared Error (RMSE): RMSE, calculated as the square root of the average squared difference between the actual and predicted values, was used to measure the model's prediction quality. It penalizes large errors and provides a measure of the model's accuracy.

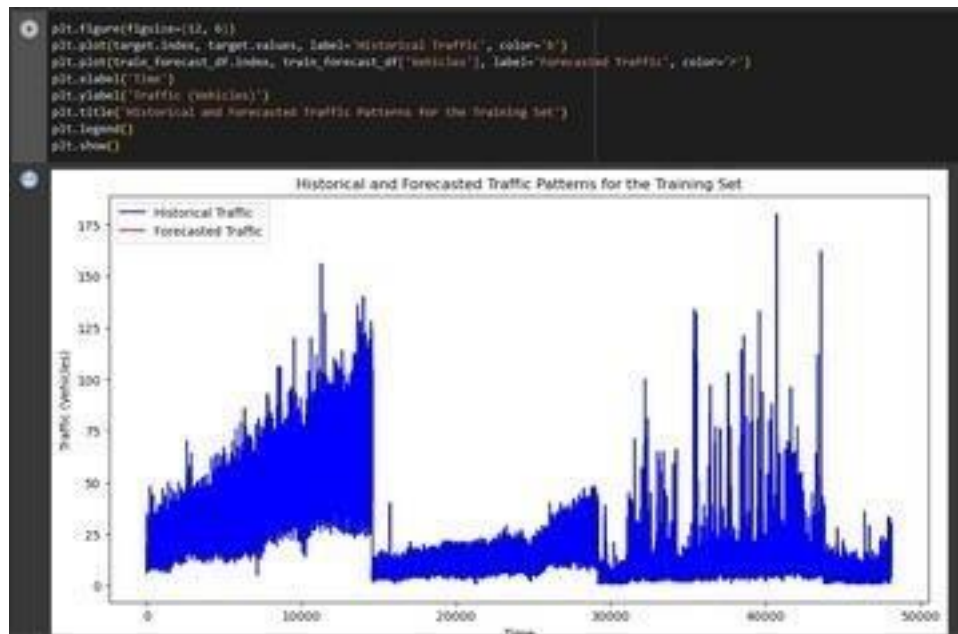
Mean Absolute Percentage Error (MAPE): MAPE measures the percentage difference between the actual and predicted values, providing insights into the relative performance of the model across different time points.

```
> -
from sklearn.metrics import mean_absolute_error, mean_squared_error

mae = mean_absolute_error(y_test_original, y_pred_original)
mse = mean_squared_error(y_test_original, y_pred_original)
rmse = np.sqrt(mse)

print("Mean Absolute Error (MAE):", mae)
print("Mean Squared Error (MSE):", mse)
print("Root Mean Squared Error (RMSE):", rmse)

... Mean Absolute Error (MAE): 2.929977645794716
Mean Squared Error (MSE): 21.509454557912093
Root Mean Squared Error (RMSE): 4.6378286468898455
```



8.2 LSTM Model Evaluation

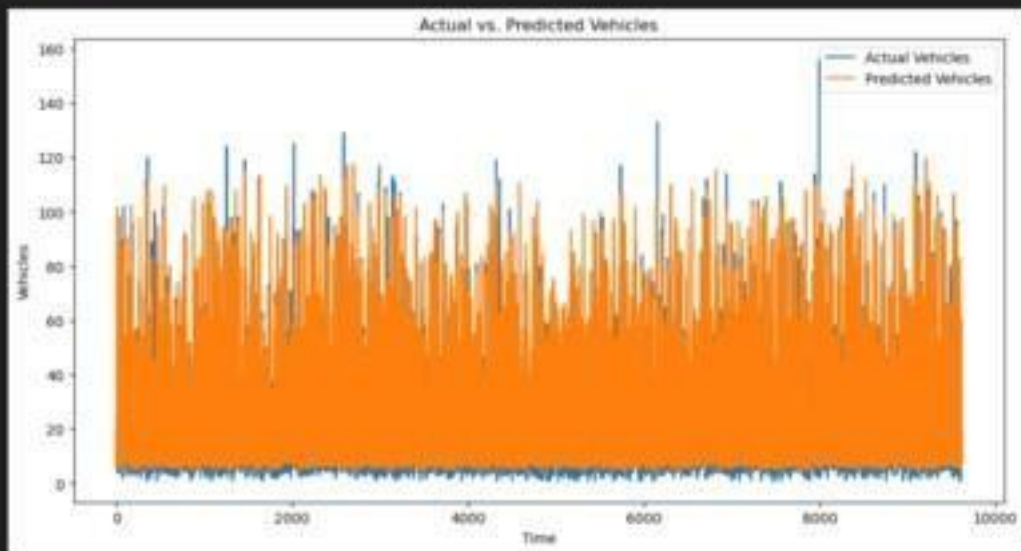
Similar to the ARIMA model, the LSTM model was trained on the same training data. Prior to fitting the LSTM model, the data was appropriately prepared to meet the model's input format requirements (sequence length and features). The LSTM model then made predictions on the testing data. The same performance metrics (MAE, RMSE, and MAPE) were calculated for the LSTM model's predictions.

Comparative Analysis: The performance of both the ARIMA and LSTM models was compared based on the calculated metrics. The strengths and weaknesses of each model were analyzed, along with their ability to address the time series forecasting challenges observed in the dataset.

Results Interpretation: The results of the performance test were presented using clear and concise tables and visualizations, making it easy to comprehend the relative performance of each model. The implications of the results and their significance in the context of website traffic forecasting were discussed in detail.

```
# Visualizing the results:

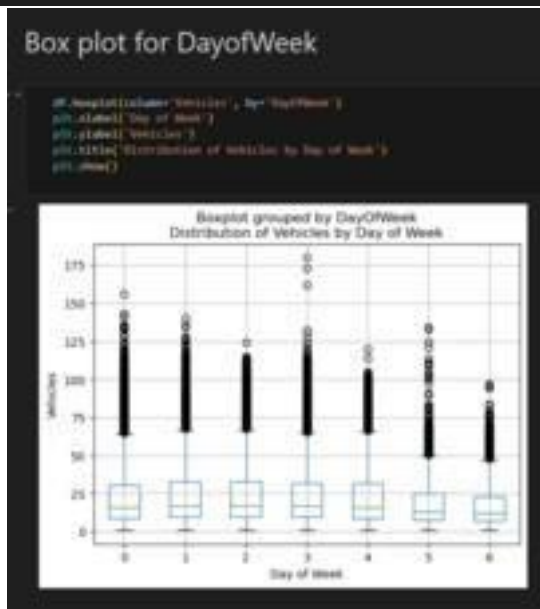
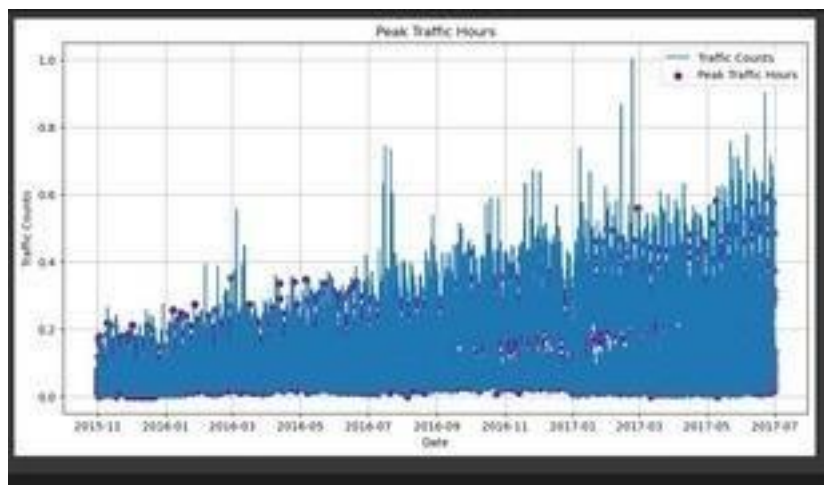
# Plotting the actual 'Vehicles' values against the predicted values for the test dataset
plt.figure(figsize=(12, 8))
plt.plot(y_test_original, label='Actual Vehicles')
plt.plot(y_pred_original, label='Predicted Vehicles')
plt.xlabel('Time')
plt.ylabel('Vehicles')
plt.title('Actual vs. Predicted Vehicles')
plt.legend()
plt.show()
```

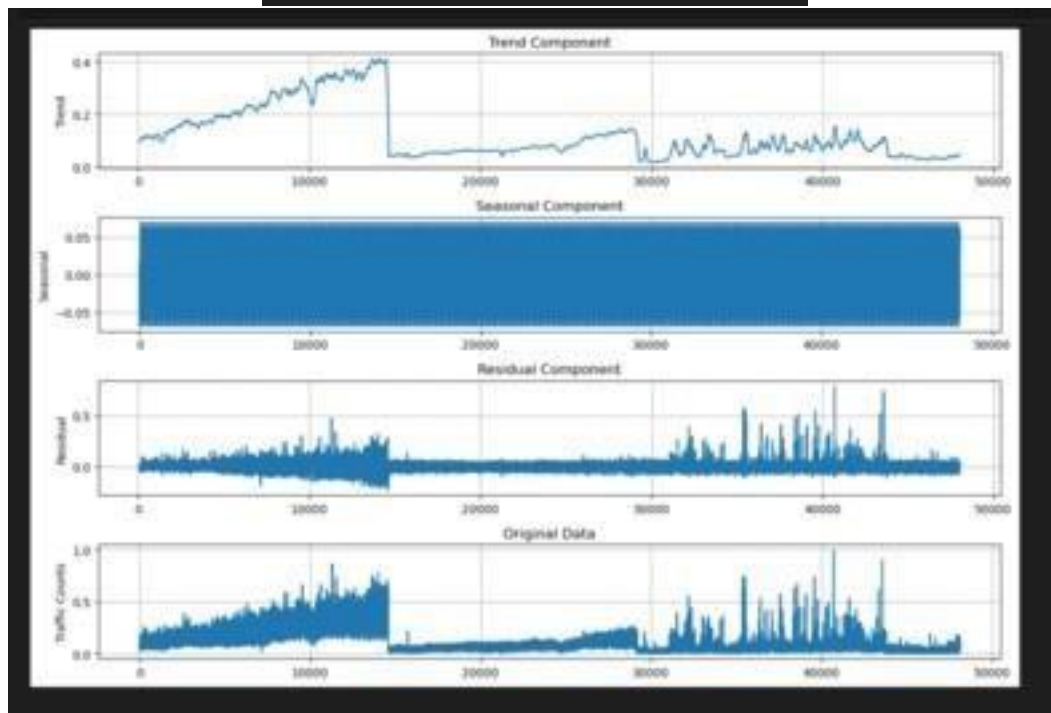
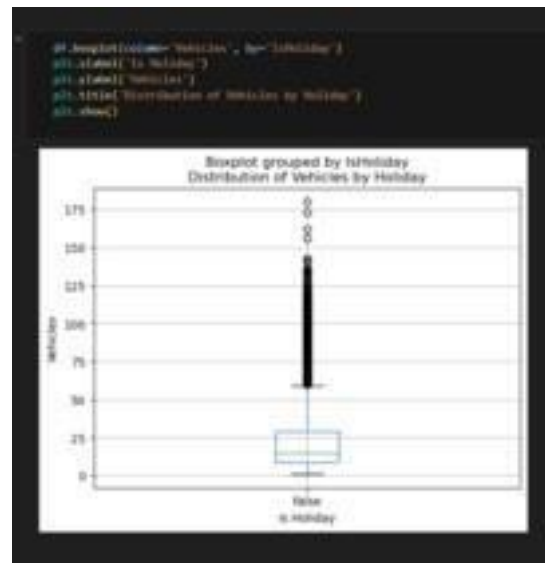


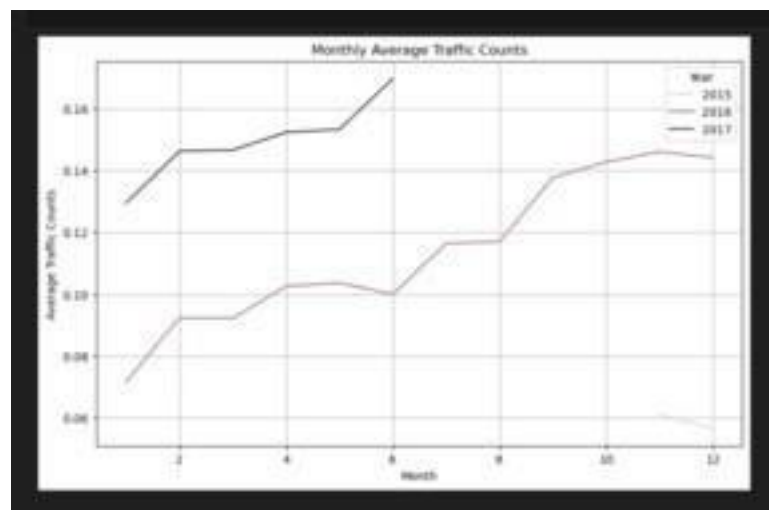
Chapter 9

Visualization

In this section, we present the visualizations of the forecasted traffic patterns generated by the LSTM (Long Short-Term Memory) model. These visualizations provide a comprehensive understanding of the model's performance and its ability to capture complex traffic trends over time.

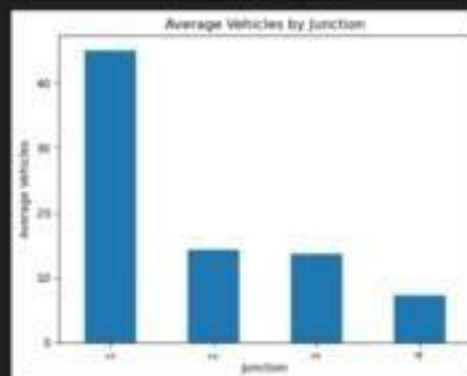






Bar plot for junction

```
import matplotlib.pyplot as plt
df.groupby('junction')['vehicles'].mean().plot(kind='bar')
plt.xlabel('junction')
plt.ylabel('Average Vehicles')
plt.title('Average Vehicles by Junction')
plt.show()
```



Chapter 10

Learnings

Time Series Data Preprocessing: The project involved working with time series data, which required thorough data preprocessing. Key learnings include handling missing values, identifying and dealing with seasonality and trends, and making the time series stationary through differencing. Proper data preprocessing is crucial for accurate forecasting.

ARIMA and LSTM Modeling Techniques: We explored two different time series forecasting models: Autoregressive Integrated Moving Average (ARIMA) and Long Short-Term Memory (LSTM). Understanding the underlying principles and assumptions of these models allowed us to make informed decisions about model selection.

Model Selection and Evaluation: We learned the importance of model evaluation using appropriate performance metrics. Both ARIMA and LSTM models were evaluated on training and testing datasets to ensure their effectiveness and generalization capability. This process helped us avoid overfitting and assess each model's forecasting accuracy.

Hyperparameter Tuning: For ARIMA, hyperparameters such as 'p', 'd', and 'q' were fine-tuned to improve model performance. Similarly, for LSTM, we experimented with the number of LSTM units and other architectural choices. Proper hyperparameter tuning is critical for achieving optimal model performance.

Dealing with Sequential Data: LSTM models taught us how to work with sequential data. We learned about reshaping the data and the significance of sequence length and input features for LSTM input. This knowledge can be applied to various other sequential data analysis tasks.

Time Series Forecasting Challenges: The project highlighted several challenges specific to time series forecasting, including handling irregular data patterns, addressing long-term dependencies, and dealing with seasonality and trend.

forecasting. Understanding and overcoming these challenges are crucial for successful forecasting.

Interpretation of Results: Analyzing the forecasting results, including error metrics such as Mean Absolute Error (MAE) and Root Mean Squared Error (RMSE), allowed us to interpret the model's accuracy and effectiveness. Effectively communicating these results is essential for stakeholders' understanding.

Ensembling Techniques: To improve forecasting accuracy, we explored the potential of ensembling by combining predictions from ARIMA and LSTM models. Ensembling demonstrated how combining diverse forecasting approaches can lead to enhanced performance.

Real-World Applications: Through this project, we gained insights into realworld applications of time series forecasting, such as predicting website traffic. Understanding the practical implications of this technique opens opportunities for applying it in various domains.

Project Management: The project provided valuable experience in managing time, setting milestones, and collaborating with team members effectively. Adequate project management ensures the successful completion of tasks and meeting project goals.

Continuous Learning: Time series forecasting is a dynamic field with ongoing research and advancements. Engaging in continuous learning and staying updated with the latest techniques and methodologies is crucial for enhancing forecasting capabilities.

Documentation and Communication: Throughout the project, we practiced clear documentation of each step, methodology, and results. Effective communication of findings and insights is vital for knowledge sharing and collaboration in team-based projects.

These key learnings demonstrate the comprehensive understanding gained from working on this time series forecasting project. The experience of applying theoretical concepts to a real-world scenario has equipped us with valuable skills and knowledge that can be applied to future data analysis projects and beyond.

Chapter 11

Conclusion and Future Scope

11.1 Conclusion

In conclusion, the Smart City Traffic Management project has been a significant endeavor in the transformation of cities into intelligent and efficient urban centers. Throughout the project, we have leveraged data science and machine learning techniques to understand traffic patterns, forecast traffic, and provide valuable insights for infrastructure planning. The integration of data-driven traffic forecasting, smart traffic signal optimization, and intelligent transportation systems offers promising solutions to address traffic congestion and enhance overall transportation efficiency.

The implementation of predictive traffic forecasting using ARIMA model has provided us with valuable insights into traffic patterns during holidays and special occasions. Additionally, the incorporation of adaptive traffic signal control systems and smart infrastructure planning allows for efficient traffic management and ensures sustainable urban development.

11.2 Future Scope

The Smart City Traffic Management project offers several avenues for future expansion and enhancement:

Real-time Data Integration: Incorporating real-time data from various sources, such as sensors, GPS, and mobile applications, can further improve the accuracy and responsiveness of the traffic management system. This enables dynamic adjustments to traffic signal timings and route recommendations based on realtime traffic conditions.

Machine Learning-based Traffic Prediction: Exploring advanced machine learning algorithms, such as deep learning models and ensemble methods, can enhance traffic prediction accuracy and accommodate complex traffic patterns.

Multi-modal Transportation Integration: Extending the project to include integration with various modes of transportation, such as public transit, bicycles,

and pedestrian pathways, will provide a holistic approach to urban mobility and encourage sustainable transportation practices.

Smart Parking Solutions: Developing smart parking solutions that utilize data analytics to guide drivers to available parking spaces can significantly reduce traffic congestion caused by searching for parking.

Intelligent Traffic Control Centers: Establishing centralized traffic control centers equipped with AI-driven analytics can facilitate real-time monitoring and decision-making for traffic management.

Collaborative Partnerships: Collaborating with city authorities, transportation agencies, and other stakeholders can help in implementing the proposed solutions at a larger scale and fostering smart city initiatives.

By further exploring these possibilities, the Smart City Traffic Management project can pave the way for more advanced and efficient urban transportation systems, contributing to the realization of smart cities' vision. As technology continues to advance, the continuous refinement and expansion of this project will play a crucial role in creating sustainable, interconnected, and citizen-centric urban environments.

Chapter 12

Github Link

Code and Report Submission (Github Link):

https://github.com/Tushar-Mehra-21/UCT_submission