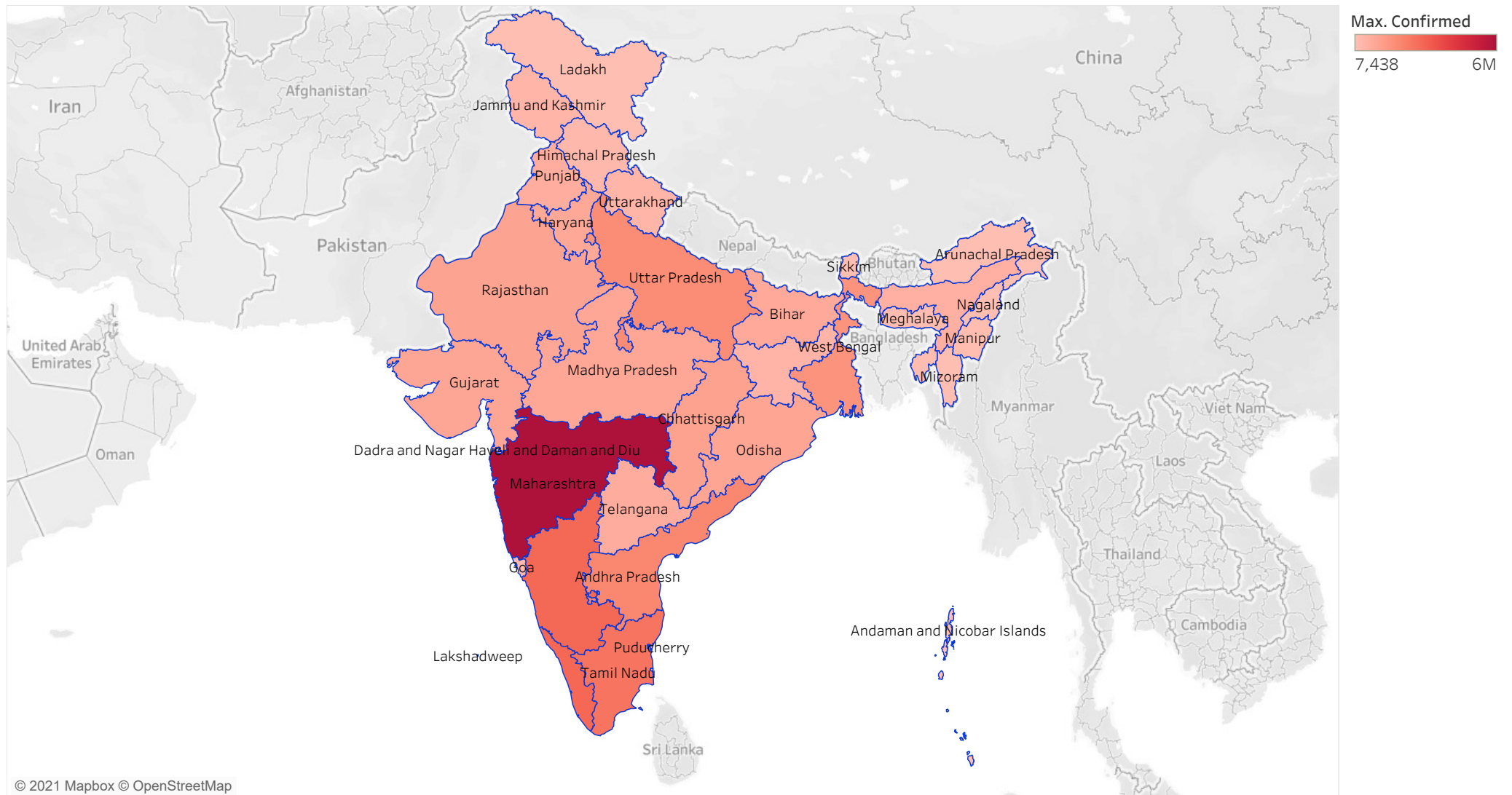


Corona-Case Distribution (State-Wise)



Map based on Longitude (generated) and Latitude (generated). Color shows maximum of Confirmed. The marks are labeled by State/UnionTerritory (Sheet1). The data is filtered on State/UnionTerritory, which has multiple members selected.

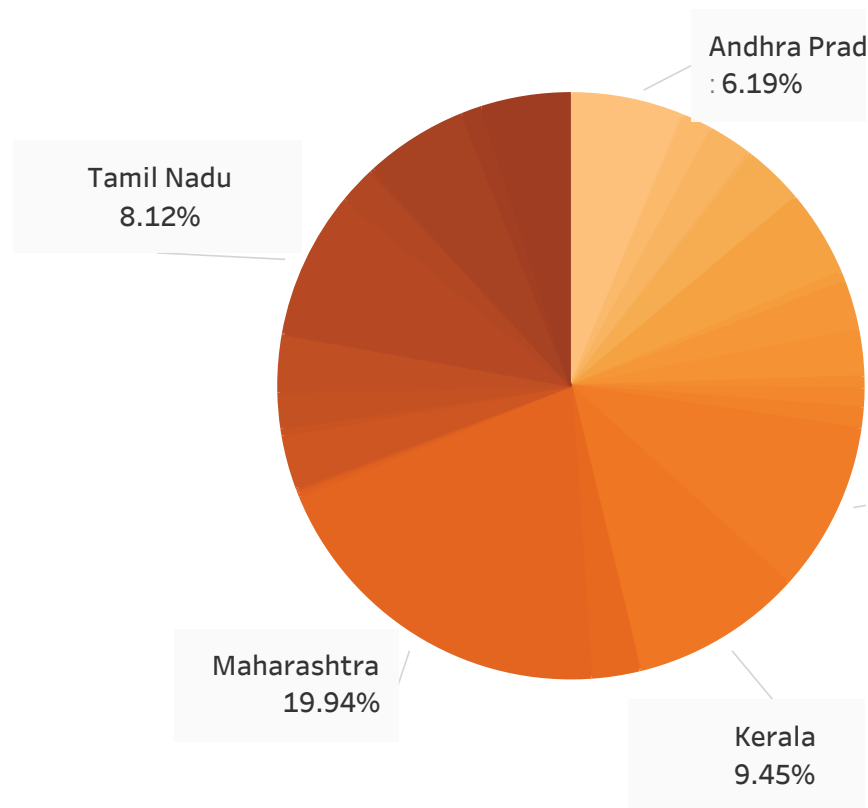
Pie-Chart & Top 5 States

Confirmed

3,00,82,778

State/UnionTerritory

- Andaman and Nicobar Islands
- Andhra Pradesh
- Arunachal Pradesh
- Assam
- Bihar
- Chandigarh
- Chhattisgarh
- Dadra and Nagar Haveli and Daman and Diu
- Delhi
- Goa
- Gujarat
- Haryana
- Himachal Pradesh
- Jammu and Kashmir
- Jharkhand
- Karnataka
- Kerala
- Ladakh
- Lakshadweep
- Madhya Pradesh
- Maharashtra
- Manipur
- Meghalaya
- Mizoram
- Nagaland
- Odisha
- Puducherry
- Punjab
- Rajasthan
- Sikkim
- Tamil Nadu
- Telangana
- Tripura
- Uttar Pradesh
- Uttarakhand
- West Bengal

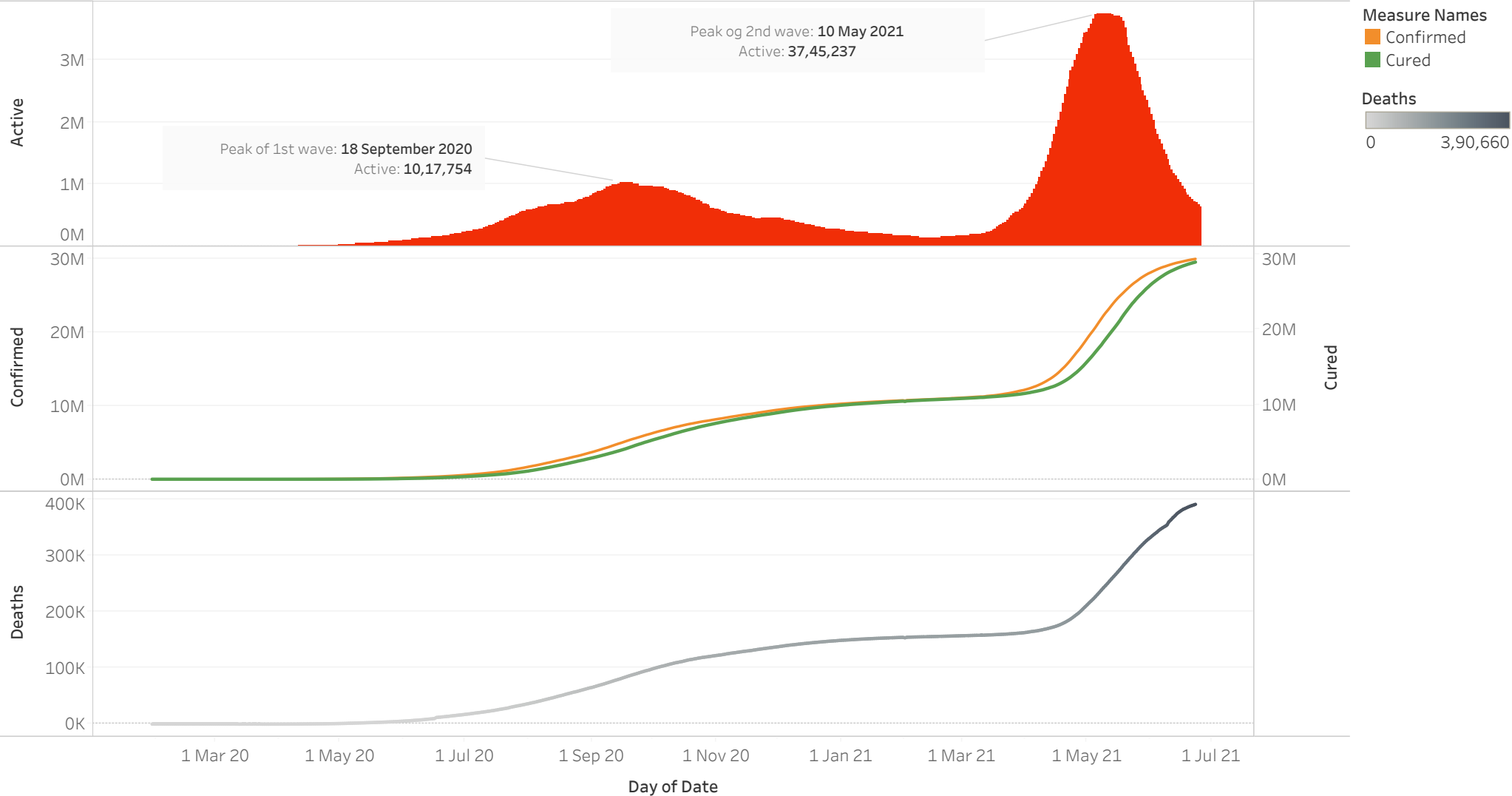


State/UnionTerritory (color) and sum of Confirmed (size). The data is filtered on Date, which keeps 6/24/2021. The view is filtered on State/UnionTerritory, which has multiple members selected.

Pie-Chart & Top 5 States



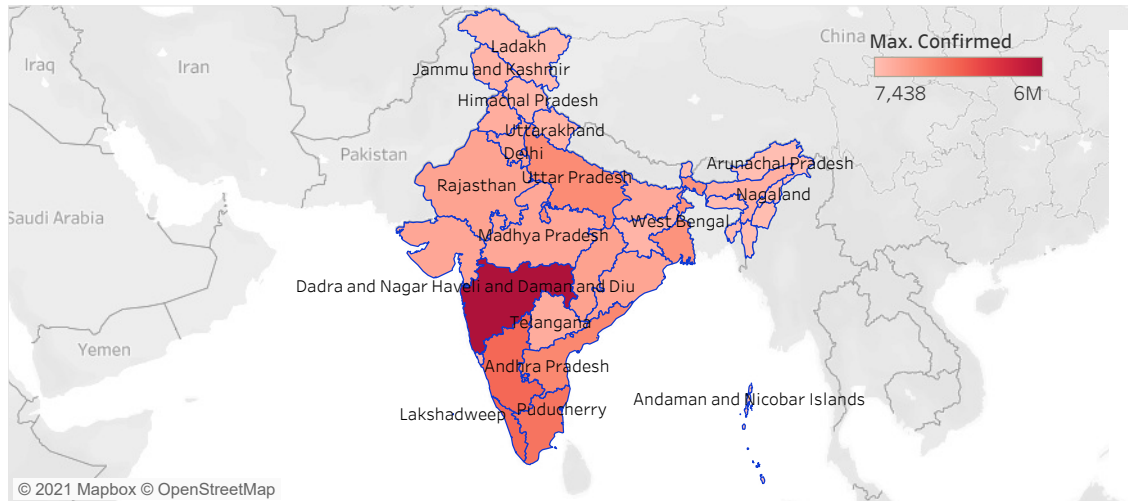
Chats and graphs



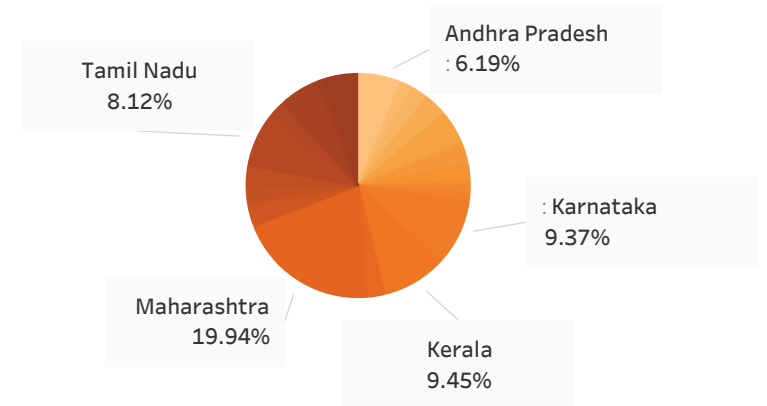
The trends of sum of Active, Confirmed, Cured and sum of Deaths for Date Day. For pane Sum of Confirmed: Color shows details about Confirmed and Cured. For pane Sum of Cured: Color shows details about Confirmed and Cured. For pane Sum of Deaths: Color shows sum of Deaths. The data is filtered on Date, which excludes 6 members.

COVID-19 INDIA ANALYSIS

Corona-Case Distribution (State-Wise)



Pie-Chart & Top 5 States



Charts and graphs

