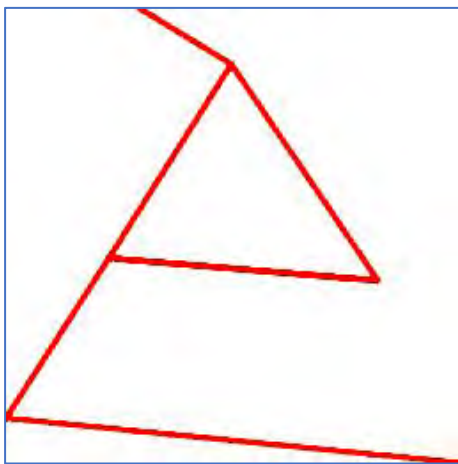






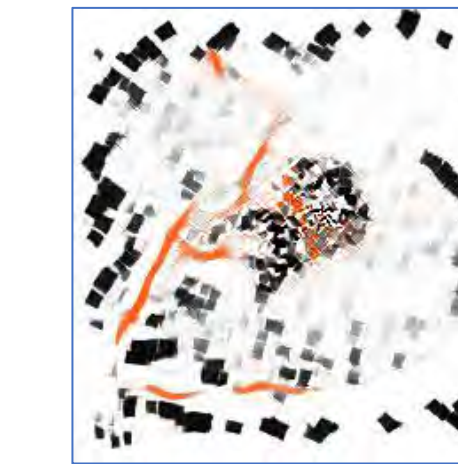
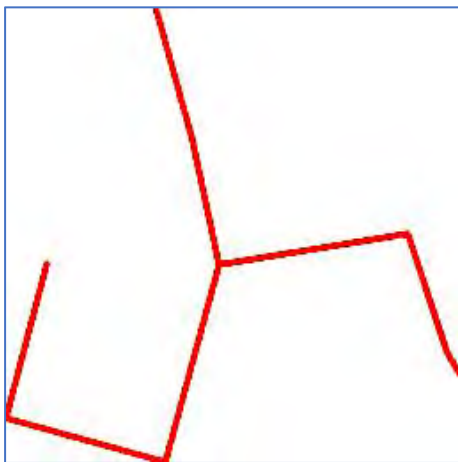
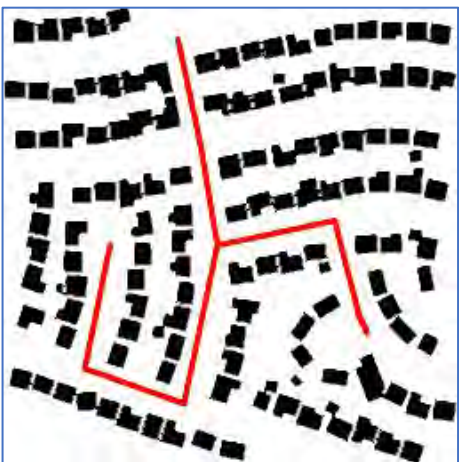






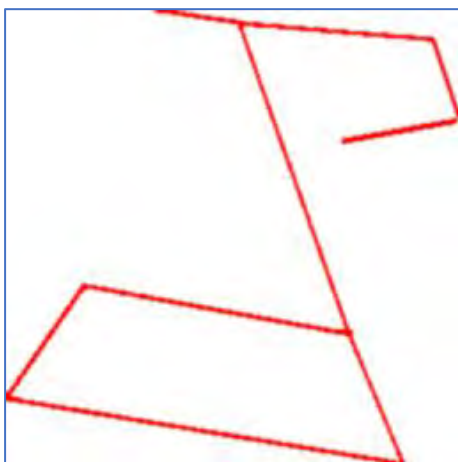
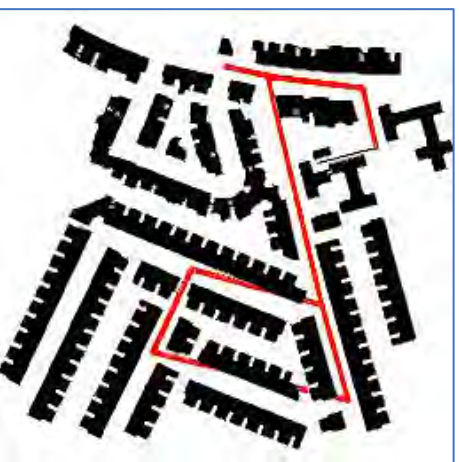














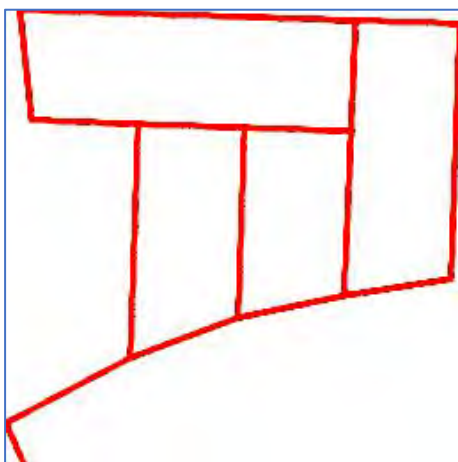









<p>Within 0.054 km<sup>2</sup>, this New York area features 114 residential buildings and over 2.38 km of roads.</p>								
<p>A compact Houston neighborhood: 136 homes, 5+ km of roads within 0.11 km<sup>2</sup>, plus local businesses.</p>								
<p>Centred around 51.44°N, 0.15°W, this London area packs 307 homes and over 4 km of roads into just 0.075 km<sup>2</sup>.</p>								
<p>A dense residential community in Miami: 215 buildings, 8.6 km of roads within 0.15 km<sup>2</sup>, typical urban facilities.</p>								
<p>This Chicago neighborhood, centered around 40.65°N, 73.73°W, has 286 homes and 6.4 km of roads within 0.138 km<sup>2</sup>.</p>								
Layout Descriptions	Road sketch	GT	Ours	SDXL	CycleGAN	GcGAN	GanMapper	InstanCITY