

SCALE: 1:250

### LAND USE ANALYSIS

Extent:-63131.01 sqm  
Acres=15 Guntas=24

SL NO	LAND USE	AREA IN sqm	%
1	RESIDENTIAL	34349.16	54.41
2	C. A	3175.93	05.03
3	PARKS	6319.38	10.01
4	ROADS	19286.54	30.55
<b>TOTAL</b>		<b>63131.01</b>	<b>100.00</b>

### SITE ANALYSIS

SL NO	SITE DIMENSION	NO
1	9.14X15.24	73
2	9.14X12.19	114
3	9.14XODD	14
4	ODD (O)	61
<b>TOTAL</b>		<b>262</b>

### CONVERSION ORDER NO.


SL NO	SY. NO	CONVERSION ORDER NO. & OWNER NAME	EXTENT (A-G)	AREA (A-B)	TOTAL EXTENT
1	12/2	APPLICATION NO. 402659 Dt: 14-10-2022 H.B. MANJUNATHI	01 - 29	--	01 - 29
2	12/3	APPLICATION NO. 14654 Dt: 26-06-2022 H.B. MANJUNATHI	01 - 32	--	01 - 32
3	12/4	APPLICATION NO. 14652 Dt: 28-06-2022 H.B. MANJUNATHI	00 - 36	--	00 - 36
4	13	APPLICATION NO. 14645 Dt: 26-06-2022 H.B. MANJUNATHI	01 - 21	--	01 - 21
5	15	APPLICATION NO. 14699 Dt: 26-06-2022 C.R. SATHISH & SUGUNA SATHISH IN KHARAB-DIG	05 - 17 (INCLUDING)	--	00-18 05 - 35
6	16/1	APPLICATION NO. 14649 Dt: 26-06-2022 H.B. MANJUNATHI	01 - 04	--	01 - 04
7	16/3	APPLICATION NO. 14650 Dt: 26-06-2022 H.B. MANJUNATHI	01 - 02	--	01 - 02
8	19/1	APPLICATION NO. 401863 Dt: 14-10-2022 H.B. MANJUNATHI	00 - 22.5	--	00 - 22.5
9	19/2	APPLICATION NO. 402662 Dt: 14-10-2022 H.B. MANJUNATHI	00 - 06	--	00 - 06
10	19/7	APPLICATION NO. 402663 Dt: 14-10-2022 H.B. MANJUNATHI	00 - 22.5	--	00-01 00 - 23.5
11	19/8	APPLICATION NO. 402667 Dt: 14-10-2022 H.B. MANJUNATHI	00 - 32	--	00 - 32
<b>TOTAL</b>			<b>15 - 24</b>	--	<b>00-19 16 - 03</b>

### DRAFT RESIDENTIAL LAYOUT PLAN IN SY. NO. 12/2, 12/3, 12/4, 13, 15, 16/1, 16/3, 19/1, 19/2, 19/7 & 19/8 AT MYLANAHALLI VILLAGE KASABA HOBLI, NELAMANGALA TALUK, BANGALORE RURAL DIST.


ALL DIMENSIONS ARE IN METERS SCALE 1:750

PARK AREA STATEMENT		C. A AREA STATEMENT	
PARK - 1	297.73 SQM	C. A - 1	966.89 SQM
PARK - 2	1464.02 SQM	C. A - 2	2209.04 SQM
PARK - 3	74.80 SQM	<b>TOTAL</b>	<b>3175.93 SQM</b>
PARK - 4	343.51 SQM		
PARK - 5	4139.32 SQM		
<b>TOTAL</b>	<b>6319.38 SQM</b>		


Owner's Signature



SRI. H. B. MANJUNATH




SRI. C. R. SATHISH



SMT. SUGUNA SATHISH


Engineer Signature




(M.S. KRISHNA REDDY)  
BCC/BL-3.6/E-213/2005-06

ಇದರಲ್ಲಿ 97.09. 2023 ರಂದು ಸಿದ್ಧ  
ಪ್ರಾಧಿಕಾರ ಸಹಿತವಾಗಿ 112-6-4 ರ  
ಬೇರೂರದಿದೆ.

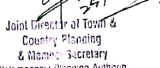
ಇದನ್ನು 97.09. 2023 ರಂದು ಸಿದ್ಧ  
ಪ್ರಾಧಿಕಾರ ಸಹಿತವಾಗಿ 112-6-4 ರ  
ಬೇರೂರದಿದೆ.



Assistant Director of Town & Country Planning  
Nelamangala Planning Authority  
Nelamangala.



Deputy Director of Town & Country Planning  
Nelamangala Planning Authority  
Nelamangala.



Joint Director of Town & Country Planning  
& Member Secretary  
Nelamangala Planning Authority  
Nelamangala.