

wind speed:

wind angle:

significantWaveHeight:

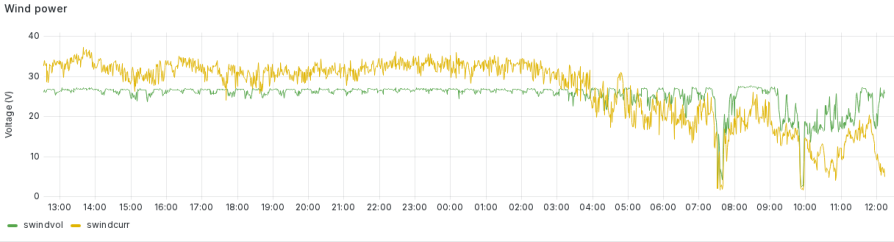
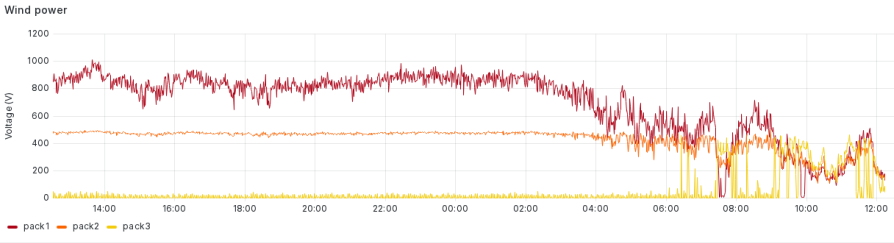
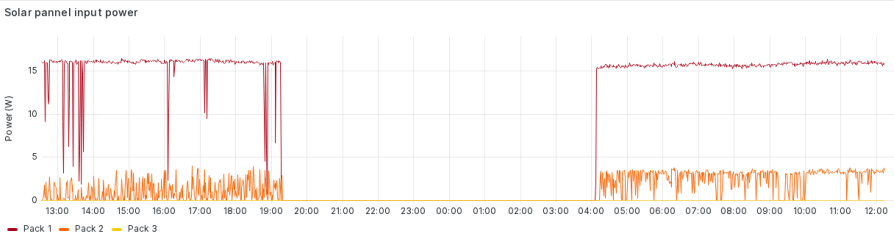
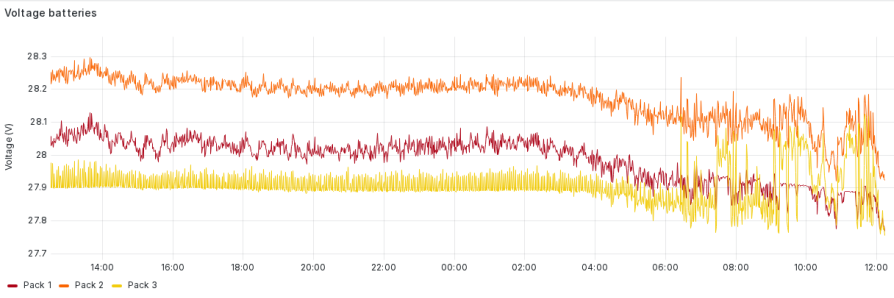
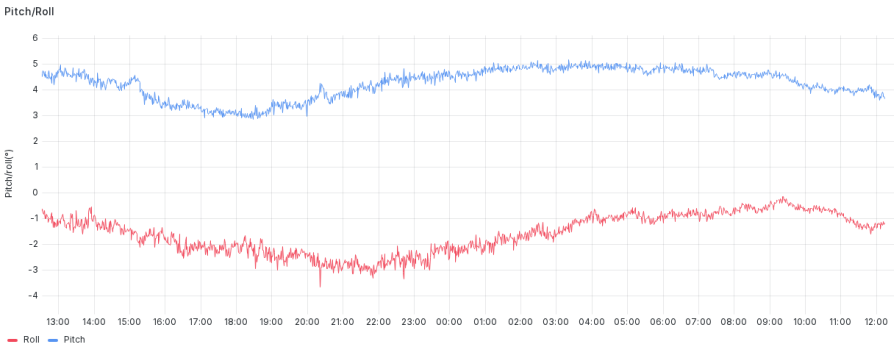
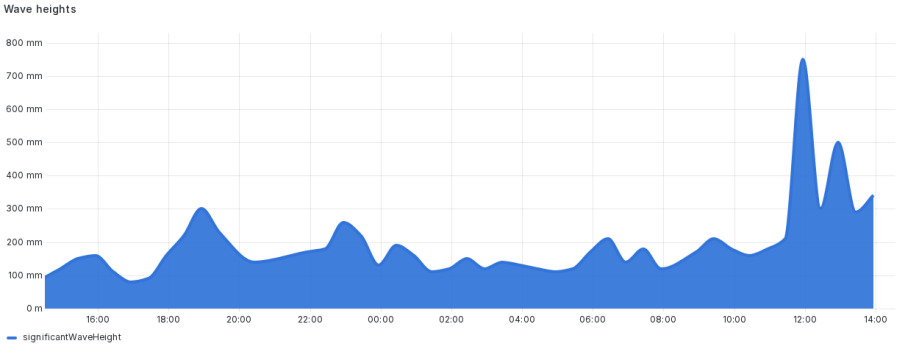
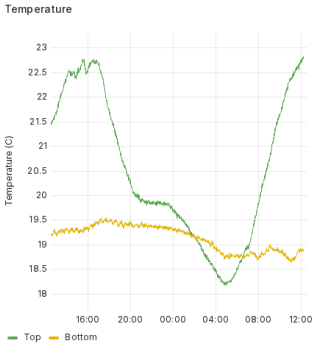
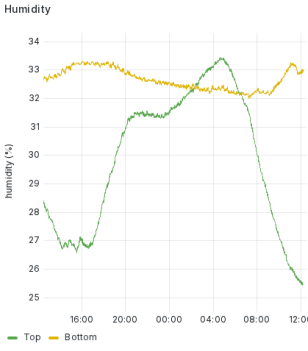
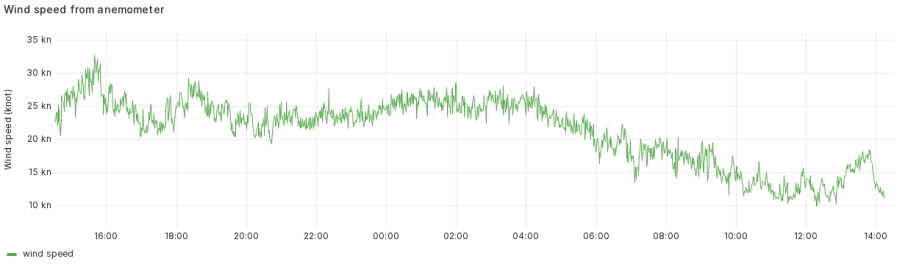
meanDirection:

18.3

152

0.217

111



GPS coordinates

GPS3

GPS2

Picture underwater and platform

Picture underwater and platform

Image platform