

## Generate Graph

### Load Data

Data

/Climate Change/clima

### Metadata

/Climate Change/clima

### Example Data

### Mapper Object

#### Filter Dimensions

#### Num Intervals

#### Percent Overlap

#### Num Bins

#### Distance Function

#### Filter Function

### Selected

### Load Data

Data

/Climate Change/clima

### Metadata

/Climate Change/clima

### Example Data

### Mapper Object

#### Filter Dimensions

#### Num Intervals

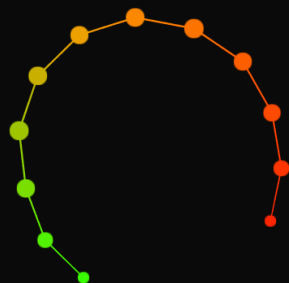
#### Percent Overlap

#### Num Bins

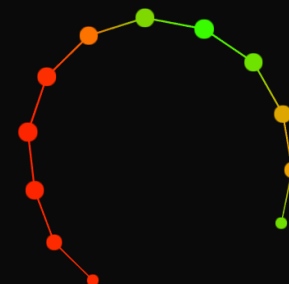
#### Distance Function

#### Filter Function

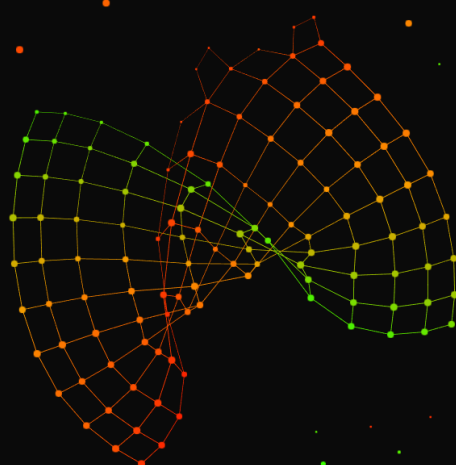
### Selected



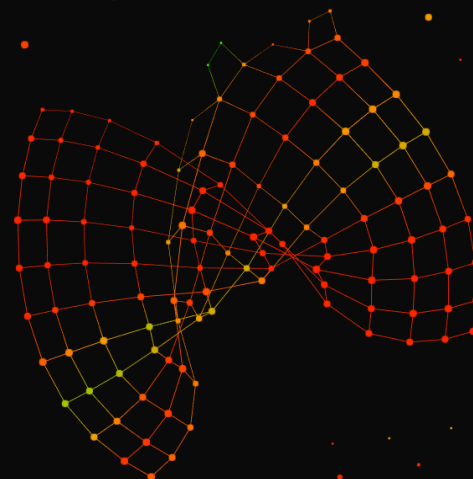
CO2  
344.45 383.95



Aerosols



CO2  
342.41 386.39



Aerosols  
0.00 0.09