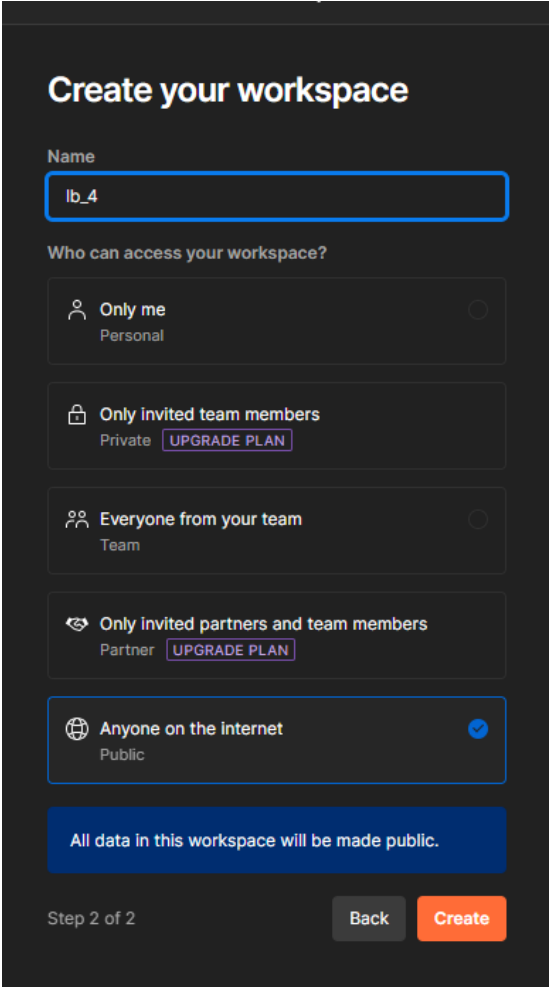
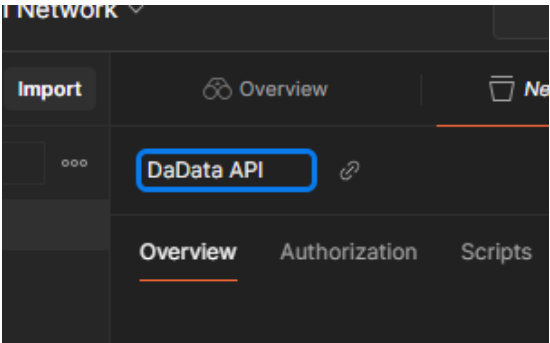
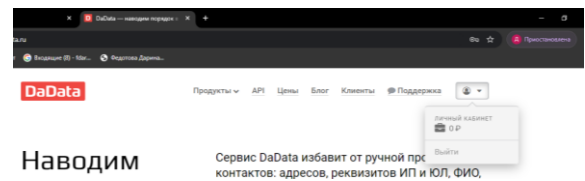


Тема лабораторной работы	lb_5
Выполняющий	Федотова Дарина
Помогающий	
Ход работы	<div>1. Создаю Workspace</div> <div></div> <div>//я создала 4 вместо 5... позже переименовала</div> <div>2. И в нём коллекцию</div> <div></div>

3. Зарегистрировалась на сайте




4. Подтвердила почту и получила ключи

Имя
Дарина

Электронная почта
da[REDACTED]gmail.com

Подписаться на рассылку

Раз в месяц пишем о новых возможностях, которые мои
Если надоест, всегда можно отписаться.

 Если в справочниках что-то сломается, например
данные по организациям в свежей выгрузке, соо

Ключи

API-ключ

4fb1e[REDACTED]cc1cc 

[обновить ключ](#)

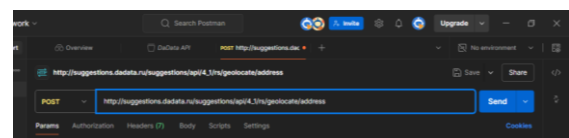
Секретный ключ

188e7[REDACTED]7ebc7 

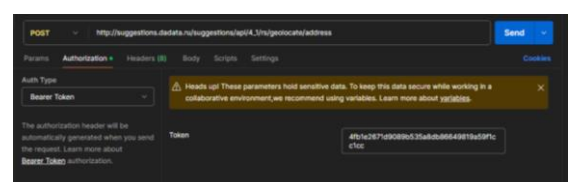
[обновить ключ](#)

//Хах, написали не сообщать их ни
кому, делаю всё по инструкции))

5. Создаю метод и вставляю данные из API-документации

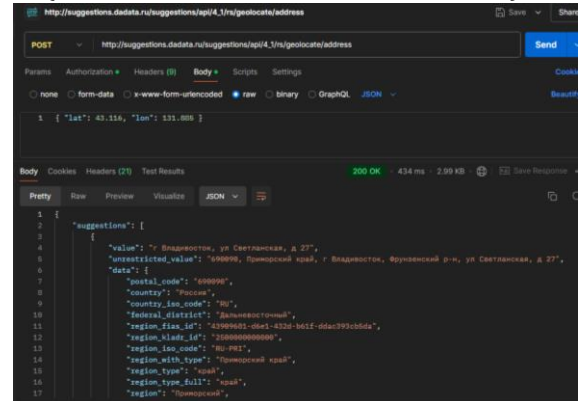


6. Захожу во вкладку Authorization и вставляю свой API-ключ

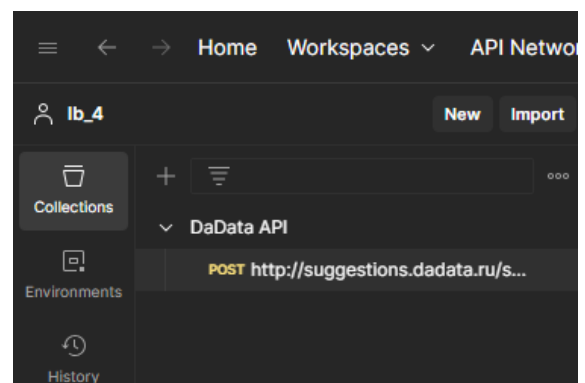


7. Копирую тело из примера,
вставляю в Body меняю
координаты на город
Владивосток

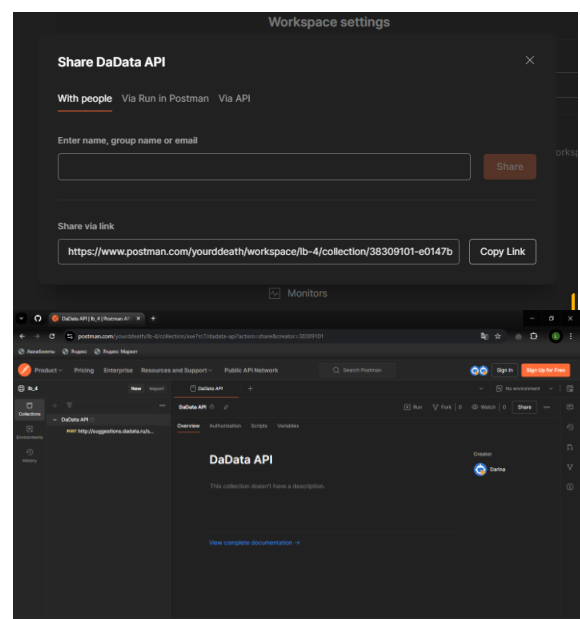
// { "lat": 43.116, "lon": 131.885 }



8. Сохраняю запрос в коллекцию



9. Копирую ссылку и перехожу по ней



	//Ссылка: https://www.postman.com/yourddeath/workspace/lb-5/collection/38309101-e0147ba0-be04-4cf1-ba1f-75c55008e5a5?action=share&creator=38309101
Результат	После проделанной лабораторной работы я: 1. Научилась, лишь с помощью координатов узнавать информацию о месте и городе
Оценка	При сдаче не забываем ставить пометку отправить в google

Githab-файлы pdf
Программный код-Readme

Критерий оценивания

Отлично	Четко, лаконично, по факту, гитхаб на ура
Хорошо	Небольшие корректировки
Удовлетворительно	С вопросами, и комментариями
Неудовлетворительно	Ничего непонятно

Листинг №1

```
{
  "suggestions": [
    {
      "value": "г Владивосток, ул Светланская, д 27",
      "unrestricted_value": "690090, Приморский край, г Владивосток, Фрунзенский р-н, ул Светланская, д 27",
      "data": {
        "postal_code": "690090",
        "country": "Россия",
        "country_iso_code": "RU",
        "federal_district": "Дальневосточный",
        "region_fias_id": "43909681-d6e1-432d-b61f-ddac393cb5da",

```

"region_kladr_id": "2500000000000",
"region_iso_code": "RU-PRI",
"region_with_type": "Приморский край",
"region_type": "край",
"region_type_full": "край",
"region": "Приморский",
"area_fias_id": null,
"area_kladr_id": null,
"area_with_type": null,
"area_type": null,
"area_type_full": null,
"area": null,
"city_fias_id": "7b6de6a5-86d0-4735-b11a-499081111af8",
"city_kladr_id": "2500000100000",
"city_with_type": "г Владивосток",
"city_type": "г",
"city_type_full": "город",
"city": "Владивосток",
"city_area": null,
"city_district_fias_id": null,
"city_district_kladr_id": null,
"city_district_with_type": null,
"city_district_type": null,
"city_district_type_full": null,
"city_district": null,
"settlement_fias_id": null,
"settlement_kladr_id": null,
"settlement_with_type": null,
"settlement_type": null,
"settlement_type_full": null,
"settlement": null,
"street_fias_id": "68b6062c-d906-4000-8d6a-01fd5bd7699b",
"street_kladr_id": "25000001000049200",

"street_with_type": "ул Светлана́ская",
"street_type": "ул",
"street_type_full": "улица",
"street": "Светла́нская",
"stead_fias_id": null,
"stead_cadnum": null,
"stead_type": null,
"stead_type_full": null,
"stead": null,
"house_fias_id": "7f87e4ce-a2c7-4bec-b55d-1c728128e1ac",
"house_kladr_id": "25000000100004920225",
"house_cadnum": null,
"house_flat_count": null,
"house_type": "ð",
"house_type_full": "дом",
"house": "27",
"block_type": null,
"block_type_full": null,
"block": null,
"entrance": null,
"floor": null,
"flat_fias_id": null,
"flat_cadnum": null,
"flat_type": null,
"flat_type_full": null,
"flat": null,
"flat_area": null,
"square_meter_price": null,
"flat_price": null,
"room_fias_id": null,
"room_cadnum": null,
"room_type": null,
"room_type_full": null,

```
"room": null,
"postal_box": null,
"fias_id": "7f87e4ce-a2c7-4bec-b55d-1c728128e1ac",
"fias_code": null,
"fias_level": "8",
"fias_actuality_state": "0",
"kladr_id": "25000000100004920225",
"geoname_id": "2013348",
"capital_marker": "2",
"okato": "05401376000",
"oktmo": "05701000001",
"tax_office": "2540",
"tax_office_legal": "2540",
"timezone": null,
"geo_lat": "43.116055",
"geo_lon": "131.88515",
"beltway_hit": null,
"beltway_distance": null,
"metro": null,
"divisions": null,
"qc_geo": "0",
"qc_complete": null,
"qc_house": null,
"history_values": null,
"unparsed_parts": null,
"source": null,
"qc": null
}
},
{
  "value": "г Владивосток, ул Светланская, д 21",
  "unrestricted_value": "690090, Приморский край, г Владивосток, Фрунзенский р-н, ул Светланская, д 21",
  "data": {
```

"postal_code": "690090",
"country": "Россия",
"country_iso_code": "RU",
"federal_district": "Дальневосточный",
"region_fias_id": "43909681-d6e1-432d-b61f-ddac393cb5da",
"region_kladr_id": "25000000000000",
"region_iso_code": "RU-PRI",
"region_with_type": "Приморский край",
"region_type": "край",
"region_type_full": "край",
"region": "Приморский",
"area_fias_id": null,
"area_kladr_id": null,
"area_with_type": null,
"area_type": null,
"area_type_full": null,
"area": null,
"city_fias_id": "7b6de6a5-86d0-4735-b11a-499081111af8",
"city_kladr_id": "2500000100000",
"city_with_type": "г Владивосток",
"city_type": "г",
"city_type_full": "город",
"city": "Владивосток",
"city_area": null,
"city_district_fias_id": null,
"city_district_kladr_id": null,
"city_district_with_type": null,
"city_district_type": null,
"city_district_type_full": null,
"city_district": null,
"settlement_fias_id": null,
"settlement_kladr_id": null,
"settlement_with_type": null,

"settlement_type": null,
"settlement_type_full": null,
"settlement": null,
"street_fias_id": "68b6062c-d906-4000-8d6a-01fd5bd7699b",
"street_kladr_id": "250000001000049200",
"street_with_type": "ул Светланская",
"street_type": "ул",
"street_type_full": "улица",
"street": "Светланская",
"stead_fias_id": null,
"stead_cadnum": null,
"stead_type": null,
"stead_type_full": null,
"stead": null,
"house_fias_id": "0c535d2b-0a68-4acc-b4d8-9c0d8e3e5ae8",
"house_kladr_id": "25000000100004920211",
"house_cadnum": null,
"house_flat_count": null,
"house_type": "ð",
"house_type_full": "ðом",
"house": "21",
"block_type": null,
"block_type_full": null,
"block": null,
"entrance": null,
"floor": null,
"flat_fias_id": null,
"flat_cadnum": null,
"flat_type": null,
"flat_type_full": null,
"flat": null,
"flat_area": null,
"square_meter_price": null,

"flat_price": null,
"room_fias_id": null,
"room_cadnum": null,
"room_type": null,
"room_type_full": null,
"room": null,
"postal_box": null,
"fias_id": "0c535d2b-0a68-4acc-b4d8-9c0d8e3e5ae8",
"fias_code": null,
"fias_level": "8",
"fias_actuality_state": "0",
"kladr_id": "25000000100004920211",
"geoname_id": "2013348",
"capital_marker": "2",
"okato": "05401376000",
"oktmo": "05701000001",
"tax_office": "2540",
"tax_office_legal": "2540",
"timezone": null,
"geo_lat": "43.116279",
"geo_lon": "131.88473",
"beltway_hit": null,
"beltway_distance": null,
"metro": null,
"divisions": null,
"qc_geo": "0",
"qc_complete": null,
"qc_house": null,
"history_values": null,
"unparsed_parts": null,
"source": null,
"qc": null

}

```
},  
{  
  "value": "г Владивосток, Океанский пр-кт, д 5",  
  "unrestricted_value": "690090, Приморский край, г Владивосток, Океанский пр-кт, д  
5",  
  "data": {  
    "postal_code": "690090",  
    "country": "Россия",  
    "country_iso_code": "RU",  
    "federal_district": "Дальневосточный",  
    "region_fias_id": "43909681-d6e1-432d-b61f-ddac393cb5da",  
    "region_kladr_id": "25000000000000",  
    "region_iso_code": "RU-PRI",  
    "region_with_type": "Приморский край",  
    "region_type": "край",  
    "region_type_full": "край",  
    "region": "Приморский",  
    "area_fias_id": null,  
    "area_kladr_id": null,  
    "area_with_type": null,  
    "area_type": null,  
    "area_type_full": null,  
    "area": null,  
    "city_fias_id": "7b6de6a5-86d0-4735-b11a-499081111af8",  
    "city_kladr_id": "2500000100000",  
    "city_with_type": "г Владивосток",  
    "city_type": "г",  
    "city_type_full": "город",  
    "city": "Владивосток",  
    "city_area": null,  
    "city_district_fias_id": null,  
    "city_district_kladr_id": null,  
    "city_district_with_type": null,  
    "city_district_type": null,
```

"city_district_type_full": null,
"city_district": null,
"settlement_fias_id": null,
"settlement_kladr_id": null,
"settlement_with_type": null,
"settlement_type": null,
"settlement_type_full": null,
"settlement": null,
"street_fias_id": "d759fede-e5dc-4cf7-9d95-53a851778847",
"street_kladr_id": "25000001000036600",
"street_with_type": "Океанский пр-кт",
"street_type": "пр-кт",
"street_type_full": "проспект",
"street": "Океанский",
"stead_fias_id": null,
"stead_cadnum": null,
"stead_type": null,
"stead_type_full": null,
"stead": null,
"house_fias_id": null,
"house_kladr_id": null,
"house_cadnum": null,
"house_flat_count": null,
"house_type": "ð",
"house_type_full": "ðом",
"house": "5",
"block_type": null,
"block_type_full": null,
"block": null,
"entrance": null,
"floor": null,
"flat_fias_id": null,
"flat_cadnum": null,

"flat_type": null,
"flat_type_full": null,
"flat": null,
"flat_area": null,
"square_meter_price": null,
"flat_price": null,
"room_fias_id": null,
"room_cadnum": null,
"room_type": null,
"room_type_full": null,
"room": null,
"postal_box": null,
"fias_id": "d759fede-e5dc-4cf7-9d95-53a851778847",
"fias_code": null,
"fias_level": "7",
"fias_actuality_state": "0",
"kladr_id": "250000001000036600",
"geoname_id": "2013348",
"capital_marker": "2",
"okato": "05401000000",
"oktmo": "05701000001",
"tax_office": "2500",
"tax_office_legal": "2500",
"timezone": null,
"geo_lat": "43.116352",
"geo_lon": "131.88553",
"beltway_hit": null,
"beltway_distance": null,
"metro": null,
"divisions": null,
"qc_geo": "0",
"qc_complete": null,
"qc_house": null,

```
"history_values": null,
"unparsed_parts": null,
"source": null,
"qc": null
}
},
{
  "value": "г Владивосток, ул Светланская, д 23",
  "unrestricted_value": "690090, Приморский край, г Владивосток, Фрунзенский р-н, ул Светланская, д 23",
  "data": {
    "postal_code": "690090",
    "country": "Россия",
    "country_iso_code": "RU",
    "federal_district": "Дальневосточный",
    "region_fias_id": "43909681-d6e1-432d-b61f-ddac393cb5da",
    "region_kladr_id": "25000000000000",
    "region_iso_code": "RU-PRI",
    "region_with_type": "Приморский край",
    "region_type": "край",
    "region_type_full": "край",
    "region": "Приморский",
    "area_fias_id": null,
    "area_kladr_id": null,
    "area_with_type": null,
    "area_type": null,
    "area_type_full": null,
    "area": null,
    "city_fias_id": "7b6de6a5-86d0-4735-b11a-499081111af8",
    "city_kladr_id": "2500000100000",
    "city_with_type": "г Владивосток",
    "city_type": "г",
    "city_type_full": "город",
    "city": "Владивосток",
```

"city_area": null,
"city_district_fias_id": null,
"city_district_kladr_id": null,
"city_district_with_type": null,
"city_district_type": null,
"city_district_type_full": null,
"city_district": null,
"settlement_fias_id": null,
"settlement_kladr_id": null,
"settlement_with_type": null,
"settlement_type": null,
"settlement_type_full": null,
"settlement": null,
"street_fias_id": "68b6062c-d906-4000-8d6a-01fd5bd7699b",
"street_kladr_id": "250000001000049200",
"street_with_type": "ул Светланская",
"street_type": "ул",
"street_type_full": "улица",
"street": "Светланская",
"stead_fias_id": null,
"stead_cadnum": null,
"stead_type": null,
"stead_type_full": null,
"stead": null,
"house_fias_id": "c88268fc-e3d1-475f-b987-861deaf954bb",
"house_kladr_id": "25000000100004920033",
"house_cadnum": null,
"house_flat_count": null,
"house_type": "ð",
"house_type_full": "ðом",
"house": "23",
"block_type": null,
"block_type_full": null,

"block": null,
"entrance": null,
"floor": null,
"flat_fias_id": null,
"flat_cadnum": null,
"flat_type": null,
"flat_type_full": null,
"flat": null,
"flat_area": null,
"square_meter_price": null,
"flat_price": null,
"room_fias_id": null,
"room_cadnum": null,
"room_type": null,
"room_type_full": null,
"room": null,
"postal_box": null,
"fias_id": "c88268fc-e3d1-475f-b987-861deaf954bb",
"fias_code": null,
"fias_level": "8",
"fias_actuality_state": "0",
"kladr_id": "2500000100004920033",
"geoname_id": "2013348",
"capital_marker": "2",
"okato": "05401376000",
"oktmo": "05701000001",
"tax_office": "2540",
"tax_office_legal": "2540",
"timezone": null,
"geo_lat": "43.116306",
"geo_lon": "131.884416",
"beltway_hit": null,
"beltway_distance": null,


```
"metro": null,
"divisions": null,
"qc_geo": "0",
"qc_complete": null,
"qc_house": null,
"history_values": null,
"unparsed_parts": null,
"source": null,
"qc": null
}
},
{
  "value": "г Владивосток, ул Светланская, д 23Б",
  "unrestricted_value": "690090, Приморский край, г Владивосток, ул Светланская, д
23Б",
  "data": {
    "postal_code": "690090",
    "country": "Россия",
    "country_iso_code": "RU",
    "federal_district": "Дальневосточный",
    "region_fias_id": "43909681-d6e1-432d-b61f-ddac393cb5da",
    "region_kladr_id": "25000000000000",
    "region_iso_code": "RU-PRI",
    "region_with_type": "Приморский край",
    "region_type": "край",
    "region_type_full": "край",
    "region": "Приморский",
    "area_fias_id": null,
    "area_kladr_id": null,
    "area_with_type": null,
    "area_type": null,
    "area_type_full": null,
    "area": null,
    "city_fias_id": "7b6de6a5-86d0-4735-b11a-499081111af8",
```

"city_kladr_id": "25000000100000",
"city_with_type": "г Владивосток",
"city_type": "г",
"city_type_full": "город",
"city": "Владивосток",
"city_area": null,
"city_district_fias_id": null,
"city_district_kladr_id": null,
"city_district_with_type": null,
"city_district_type": null,
"city_district_type_full": null,
"city_district": null,
"settlement_fias_id": null,
"settlement_kladr_id": null,
"settlement_with_type": null,
"settlement_type": null,
"settlement_type_full": null,
"settlement": null,
"street_fias_id": "68b6062c-d906-4000-8d6a-01fd5bd7699b",
"street_kladr_id": "250000001000049200",
"street_with_type": "ул Светланская",
"street_type": "ул",
"street_type_full": "улица",
"street": "Светланская",
"stead_fias_id": null,
"stead_cadnum": null,
"stead_type": null,
"stead_type_full": null,
"stead": null,
"house_fias_id": null,
"house_kladr_id": null,
"house_cadnum": null,
"house_flat_count": null,

"house_type": "ò",
"house_type_full": "òом",
"house": "23Б",
"block_type": null,
"block_type_full": null,
"block": null,
"entrance": null,
"floor": null,
"flat_fias_id": null,
"flat_cadnum": null,
"flat_type": null,
"flat_type_full": null,
"flat": null,
"flat_area": null,
"square_meter_price": null,
"flat_price": null,
"room_fias_id": null,
"room_cadnum": null,
"room_type": null,
"room_type_full": null,
"room": null,
"postal_box": null,
"fias_id": "68b6062c-d906-4000-8d6a-01fd5bd7699b",
"fias_code": null,
"fias_level": "7",
"fias_actuality_state": "0",
"kladr_id": "250000001000049200",
"geoname_id": "2013348",
"capital_marker": "2",
"okato": "05401000000",
"oktmo": "05701000001",
"tax_office": "2500",
"tax_office_legal": "2500",

```
"timezone": null,
"geo_lat": "43.11651",
"geo_lon": "131.8852",
"beltway_hit": null,
"beltway_distance": null,
"metro": null,
"divisions": null,
"qc_geo": "0",
"qc_complete": null,
"qc_house": null,
"history_values": null,
"unparsed_parts": null,
"source": null,
"qc": null
}
},
{
  "value": "г Владивосток, ул Светланская, д 23А",
  "unrestricted_value": "690090, Приморский край, г Владивосток, ул Светланская, д
23А",
  "data": {
    "postal_code": "690090",
    "country": "Россия",
    "country_iso_code": "RU",
    "federal_district": "Дальневосточный",
    "region_fias_id": "43909681-d6e1-432d-b61f-ddac393cb5da",
    "region_kladr_id": "25000000000000",
    "region_iso_code": "RU-PRI",
    "region_with_type": "Приморский край",
    "region_type": "край",
    "region_type_full": "край",
    "region": "Приморский",
    "area_fias_id": null,
    "area_kladr_id": null,
```

"area_with_type": null,
"area_type": null,
"area_type_full": null,
"area": null,
"city_fias_id": "7b6de6a5-86d0-4735-b11a-499081111af8",
"city_kladr_id": "25000000100000",
"city_with_type": "г Владивосток",
"city_type": "г",
"city_type_full": "город",
"city": "Владивосток",
"city_area": null,
"city_district_fias_id": null,
"city_district_kladr_id": null,
"city_district_with_type": null,
"city_district_type": null,
"city_district_type_full": null,
"city_district": null,
"settlement_fias_id": null,
"settlement_kladr_id": null,
"settlement_with_type": null,
"settlement_type": null,
"settlement_type_full": null,
"settlement": null,
"street_fias_id": "68b6062c-d906-4000-8d6a-01fd5bd7699b",
"street_kladr_id": "250000001000049200",
"street_with_type": "ул Светланская",
"street_type": "ул",
"street_type_full": "улица",
"street": "Светланская",
"stead_fias_id": null,
"stead_cadnum": null,
"stead_type": null,
"stead_type_full": null,

"stead": null,
"house_fias_id": null,
"house_kladr_id": null,
"house_cadnum": null,
"house_flat_count": null,
"house_type": "ð",
"house_type_full": "ðом",
"house": "23А",
"block_type": null,
"block_type_full": null,
"block": null,
"entrance": null,
"floor": null,
"flat_fias_id": null,
"flat_cadnum": null,
"flat_type": null,
"flat_type_full": null,
"flat": null,
"flat_area": null,
"square_meter_price": null,
"flat_price": null,
"room_fias_id": null,
"room_cadnum": null,
"room_type": null,
"room_type_full": null,
"room": null,
"postal_box": null,
"fias_id": "68b6062c-d906-4000-8d6a-01fd5bd7699b",
"fias_code": null,
"fias_level": "7",
"fias_actuality_state": "0",
"kladr_id": "250000001000049200",
"geoname_id": "2013348",

```
"capital_marker": "2",
"okato": "05401000000",
"oktmo": "05701000001",
"tax_office": "2500",
"tax_office_legal": "2500",
"timezone": null,
"geo_lat": "43.116413",
"geo_lon": "131.88454",
"beltway_hit": null,
"beltway_distance": null,
"metro": null,
"divisions": null,
"qc_geo": "0",
"qc_complete": null,
"qc_house": null,
"history_values": null,
"unparsed_parts": null,
"source": null,
"qc": null
}
},
{
  "value": "г Владивосток, ул Светланская, д 29",
  "unrestricted_value": "690091, Приморский край, г Владивосток, Ленинский р-н, ул Светланская, д 29",
  "data": {
    "postal_code": "690091",
    "country": "Россия",
    "country_iso_code": "RU",
    "federal_district": "Дальневосточный",
    "region_fias_id": "43909681-d6e1-432d-b61f-ddac393cb5da",
    "region_kladr_id": "25000000000000",
    "region_iso_code": "RU-PRI",
    "region_with_type": "Приморский край",
```

"region_type": "край",
"region_type_full": "край",
"region": "Приморский",
"area_fias_id": null,
"area_kladr_id": null,
"area_with_type": null,
"area_type": null,
"area_type_full": null,
"area": null,
"city_fias_id": "7b6de6a5-86d0-4735-b11a-499081111af8",
"city_kladr_id": "25000000100000",
"city_with_type": "г Владивосток",
"city_type": "г",
"city_type_full": "город",
"city": "Владивосток",
"city_area": null,
"city_district_fias_id": null,
"city_district_kladr_id": null,
"city_district_with_type": null,
"city_district_type": null,
"city_district_type_full": null,
"city_district": null,
"settlement_fias_id": null,
"settlement_kladr_id": null,
"settlement_with_type": null,
"settlement_type": null,
"settlement_type_full": null,
"settlement": null,
"street_fias_id": "68b6062c-d906-4000-8d6a-01fd5bd7699b",
"street_kladr_id": "250000001000049200",
"street_with_type": "ул Светланская",
"street_type": "ул",
"street_type_full": "улица",

"street": "Светланская",
"stead_fias_id": null,
"stead_cadnum": null,
"stead_type": null,
"stead_type_full": null,
"stead": null,
"house_fias_id": "0446086f-a433-42cc-88dd-72d98e2b687f",
"house_kladr_id": "25000000100004920114",
"house_cadnum": null,
"house_flat_count": null,
"house_type": "ð",
"house_type_full": "ðом",
"house": "29",
"block_type": null,
"block_type_full": null,
"block": null,
"entrance": null,
"floor": null,
"flat_fias_id": null,
"flat_cadnum": null,
"flat_type": null,
"flat_type_full": null,
"flat": null,
"flat_area": null,
"square_meter_price": null,
"flat_price": null,
"room_fias_id": null,
"room_cadnum": null,
"room_type": null,
"room_type_full": null,
"room": null,
"postal_box": null,
"fias_id": "0446086f-a433-42cc-88dd-72d98e2b687f",

```
"fias_code": null,
"fias_level": "8",
"fias_actuality_state": "0",
"kladr_id": "25000000100004920114",
"geoname_id": "2013348",
"capital_marker": "2",
"okato": "05401364000",
"oktmo": "05701000001",
"tax_office": "2536",
"tax_office_legal": "2536",
"timezone": null,
"geo_lat": "43.11597",
"geo_lon": "131.88606",
"beltway_hit": null,
"beltway_distance": null,
"metro": null,
"divisions": null,
"qc_geo": "0",
"qc_complete": null,
"qc_house": null,
"history_values": null,
"unparsed_parts": null,
"source": null,
"qc": null
}
},
{
  "value": "г Владивосток, Океанский пр-кт, д 7",
  "unrestricted_value": "690090, Приморский край, г Владивосток, Фрунзенский р-н, Океанский пр-кт, д 7",
  "data": {
    "postal_code": "690090",
    "country": "Россия",
    "country_iso_code": "RU",
```

"federal_district": "Дальневосточный",
"region_fias_id": "43909681-d6e1-432d-b61f-ddac393cb5da",
"region_kladr_id": "25000000000000",
"region_iso_code": "RU-PRI",
"region_with_type": "Приморский край",
"region_type": "край",
"region_type_full": "край",
"region": "Приморский",
"area_fias_id": null,
"area_kladr_id": null,
"area_with_type": null,
"area_type": null,
"area_type_full": null,
"area": null,
"city_fias_id": "7b6de6a5-86d0-4735-b11a-499081111af8",
"city_kladr_id": "25000000100000",
"city_with_type": "г. Владивосток",
"city_type": "г",
"city_type_full": "город",
"city": "Владивосток",
"city_area": null,
"city_district_fias_id": null,
"city_district_kladr_id": null,
"city_district_with_type": null,
"city_district_type": null,
"city_district_type_full": null,
"city_district": null,
"settlement_fias_id": null,
"settlement_kladr_id": null,
"settlement_with_type": null,
"settlement_type": null,
"settlement_type_full": null,
"settlement": null,

"street_fias_id": "d759fede-e5dc-4cf7-9d95-53a851778847",
"street_kladr_id": "250000001000036600",
"street_with_type": "Океанский пр-кт",
"street_type": "пр-кт",
"street_type_full": "проспект",
"street": "Океанский",
"stead_fias_id": null,
"stead_cadnum": null,
"stead_type": null,
"stead_type_full": null,
"stead": null,
"house_fias_id": "25add23a-b84f-4b5e-9667-a2c878da7312",
"house_kladr_id": "25000000100003660013",
"house_cadnum": null,
"house_flat_count": null,
"house_type": "д",
"house_type_full": "дом",
"house": "7",
"block_type": null,
"block_type_full": null,
"block": null,
"entrance": null,
"floor": null,
"flat_fias_id": null,
"flat_cadnum": null,
"flat_type": null,
"flat_type_full": null,
"flat": null,
"flat_area": null,
"square_meter_price": null,
"flat_price": null,
"room_fias_id": null,
"room_cadnum": null,

```
"room_type": null,
"room_type_full": null,
"room": null,
"postal_box": null,
"fias_id": "25add23a-b84f-4b5e-9667-a2c878da7312",
"fias_code": null,
"fias_level": "8",
"fias_actuality_state": "0",
"kladr_id": "25000000100003660013",
"geoname_id": "2013348",
"capital_marker": "2",
"okato": "05401376000",
"oktmo": "05701000001",
"tax_office": "2540",
"tax_office_legal": "2540",
"timezone": null,
"geo_lat": "43.116673",
"geo_lon": "131.88553",
"beltway_hit": null,
"beltway_distance": null,
"metro": null,
"divisions": null,
"qc_geo": "0",
"qc_complete": null,
"qc_house": null,
"history_values": null,
"unparsed_parts": null,
"source": null,
"qc": null
}
},
{
  "value": "г Владивосток, ул Адмирала Фокина, д 20",
```

"unrestricted_value": "690090, Приморский край, г Владивосток, ул Адмирала Фокина, д 20",

"data": {
 "postal_code": "690090",
 "country": "Россия",
 "country_iso_code": "RU",
 "federal_district": "Дальневосточный",
 "region_fias_id": "43909681-d6e1-432d-b61f-ddac393cb5da",
 "region_kladr_id": "2500000000000",
 "region_iso_code": "RU-PRI",
 "region_with_type": "Приморский край",
 "region_type": "край",
 "region_type_full": "край",
 "region": "Приморский",
 "area_fias_id": null,
 "area_kladr_id": null,
 "area_with_type": null,
 "area_type": null,
 "area_type_full": null,
 "area": null,
 "city_fias_id": "7b6de6a5-86d0-4735-b11a-499081111af8",
 "city_kladr_id": "25000000100000",
 "city_with_type": "г Владивосток",
 "city_type": "г",
 "city_type_full": "город",
 "city": "Владивосток",
 "city_area": null,
 "city_district_fias_id": null,
 "city_district_kladr_id": null,
 "city_district_with_type": null,
 "city_district_type": null,
 "city_district_type_full": null,
 "city_district": null,
 "settlement_fias_id": null,

"settlement_kladr_id": null,
"settlement_with_type": null,
"settlement_type": null,
"settlement_type_full": null,
"settlement": null,
"street_fias_id": "cb52aa8c-46dd-4535-a02b-2079cd10aa57",
"street_kladr_id": "250000001000058900",
"street_with_type": "ул Адмирала Фокина",
"street_type": "ул",
"street_type_full": "улица",
"street": "Адмирала Фокина",
"stead_fias_id": null,
"stead_cadnum": null,
"stead_type": null,
"stead_type_full": null,
"stead": null,
"house_fias_id": "19c8973e-82ff-4271-bd2a-250e70ec646c",
"house_kladr_id": "25000000100005890020",
"house_cadnum": null,
"house_flat_count": null,
"house_type": "д",
"house_type_full": "дом",
"house": "20",
"block_type": null,
"block_type_full": null,
"block": null,
"entrance": null,
"floor": null,
"flat_fias_id": null,
"flat_cadnum": null,
"flat_type": null,
"flat_type_full": null,
"flat": null,

"flat_area": null,
"square_meter_price": null,
"flat_price": null,
"room_fias_id": null,
"room_cadnum": null,
"room_type": null,
"room_type_full": null,
"room": null,
"postal_box": null,
"fias_id": "19c8973e-82ff-4271-bd2a-250e70ec646c",
"fias_code": null,
"fias_level": "8",
"fias_actuality_state": "0",
"kladr_id": "2500000100005890020",
"geoname_id": "2013348",
"capital_marker": "2",
"okato": "05401360000",
"oktmo": "05701000001",
"tax_office": "2540",
"tax_office_legal": "2540",
"timezone": null,
"geo_lat": "43.11686",
"geo_lon": "131.88521",
"beltway_hit": null,
"beltway_distance": null,
"metro": null,
"divisions": null,
"qc_geo": "0",
"qc_complete": null,
"qc_house": null,
"history_values": [
 "ул Фокина"
],


```
"unparsed_parts": null,
"source": null,
"qc": null
}
},
{
  "value": "г Владивосток, ул Адмирала Фокина, д 16а",
  "unrestricted_value": "690090, Приморский край, г Владивосток, ул Адмирала
Фокина, д 16а",
  "data": {
    "postal_code": "690090",
    "country": "Россия",
    "country_iso_code": "RU",
    "federal_district": "Дальневосточный",
    "region_fias_id": "43909681-d6e1-432d-b61f-ddac393cb5da",
    "region_kladr_id": "25000000000000",
    "region_iso_code": "RU-PRI",
    "region_with_type": "Приморский край",
    "region_type": "край",
    "region_type_full": "край",
    "region": "Приморский",
    "area_fias_id": null,
    "area_kladr_id": null,
    "area_with_type": null,
    "area_type": null,
    "area_type_full": null,
    "area": null,
    "city_fias_id": "7b6de6a5-86d0-4735-b11a-499081111af8",
    "city_kladr_id": "25000000100000",
    "city_with_type": "г Владивосток",
    "city_type": "г",
    "city_type_full": "город",
    "city": "Владивосток",
    "city_area": null,
```

"city_district_fias_id": null,
"city_district_kladr_id": null,
"city_district_with_type": null,
"city_district_type": null,
"city_district_type_full": null,
"city_district": null,
"settlement_fias_id": null,
"settlement_kladr_id": null,
"settlement_with_type": null,
"settlement_type": null,
"settlement_type_full": null,
"settlement": null,
"street_fias_id": "cb52aa8c-46dd-4535-a02b-2079cd10aa57",
"street_kladr_id": "250000001000058900",
"street_with_type": "ул Адмирала Фокина",
"street_type": "ул",
"street_type_full": "улица",
"street": "Адмирала Фокина",
"stead_fias_id": null,
"stead_cadnum": null,
"stead_type": null,
"stead_type_full": null,
"stead": null,
"house_fias_id": "fee4d512-1677-44b3-b298-6b570472fc43",
"house_kladr_id": "25000000100005890054",
"house_cadnum": null,
"house_flat_count": null,
"house_type": "ð",
"house_type_full": "ðом",
"house": "16а",
"block_type": null,
"block_type_full": null,
"block": null,

"entrance": null,
"floor": null,
"flat_fias_id": null,
"flat_cadnum": null,
"flat_type": null,
"flat_type_full": null,
"flat": null,
"flat_area": null,
"square_meter_price": null,
"flat_price": null,
"room_fias_id": null,
"room_cadnum": null,
"room_type": null,
"room_type_full": null,
"room": null,
"postal_box": null,
"fias_id": "fee4d512-1677-44b3-b298-6b570472fc43",
"fias_code": null,
"fias_level": "8",
"fias_actuality_state": "0",
"kladr_id": "25000000100005890054",
"geoname_id": "2013348",
"capital_marker": "2",
"okato": "05401360000",
"oktmo": "05701000001",
"tax_office": "2540",
"tax_office_legal": "2540",
"timezone": null,
"geo_lat": "43.116833",
"geo_lon": "131.88463",
"beltway_hit": null,
"beltway_distance": null,
"metro": null,

```
    "divisions": null,
    "qc_geo": "0",
    "qc_complete": null,
    "qc_house": null,
    "history_values": [
        "ул Фокина"
    ],
    "unparsed_parts": null,
    "source": null,
    "qc": null
}
}
]
}
```