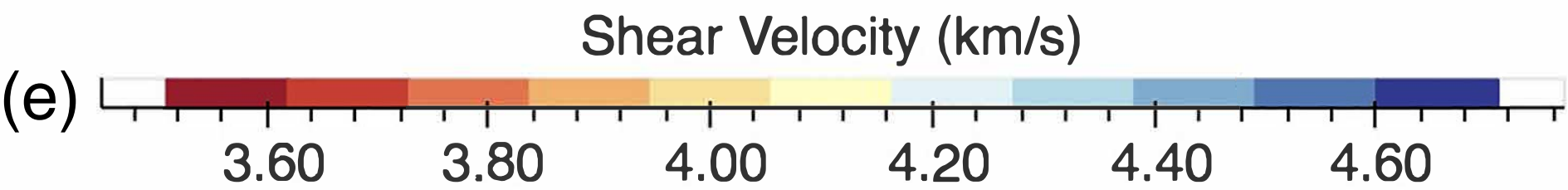
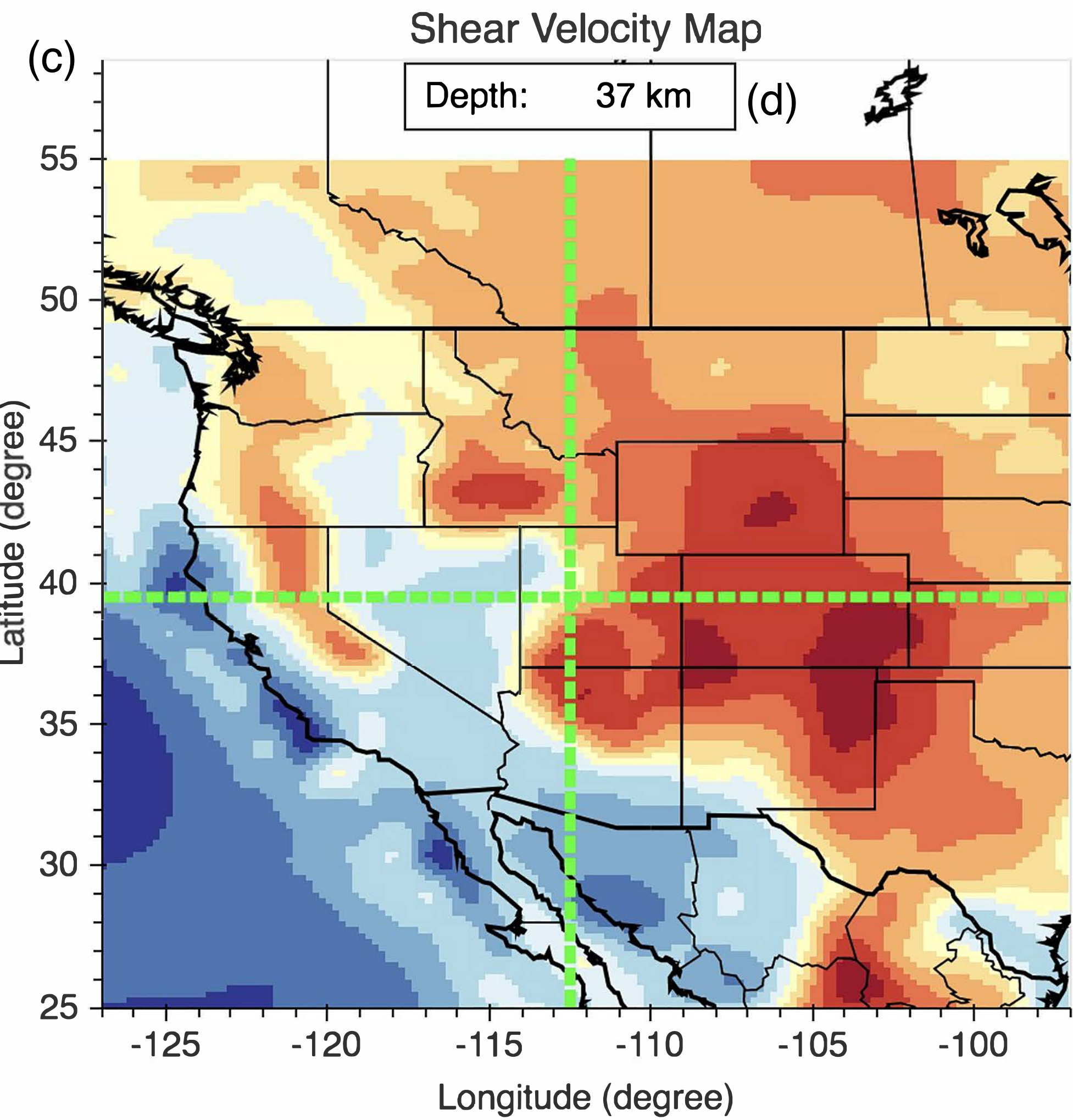


Depth Index (drag to change depth): 15



(a)

(b)



References:

Chai et al. ([GRL](#), 2015, [Website](#))

Tips:

Drag a slider to change the depth or the cross-section location.

The dashed lines show cross-section locations on the Shear Velocity Map.

Note the color scale is different.

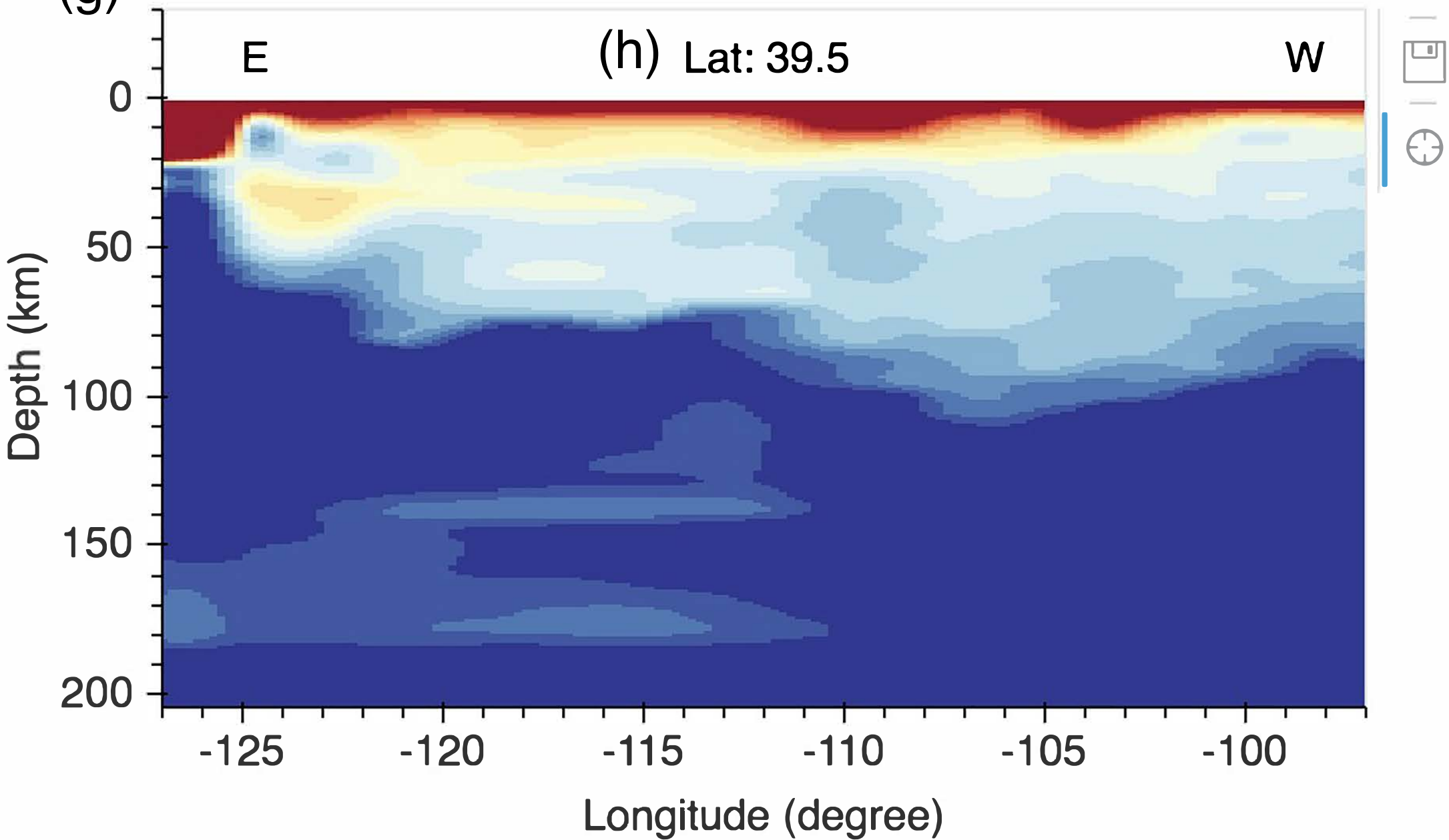
Latitude Index (drag to change latitude): 14

(f)



(g)

Cross-sections Along Latitude



(i)

Longitude Index (drag to change longitude): 14



Cross-sections Along Longitude

