

 <div>City of Ekurhuleni</div>		<b>User Department:</b> <b>Facilities Management and Real Estate</b>	
<b>Project Name</b>	Ekuruleni Project	<b>Project Number</b>	Ekuruleni Project
<b>Venus Number</b>	C030160000552000000000000000		
<b>Asset Card</b>			


Asset Identification			
<b>ERF NO:</b>		<b>Location/Address</b>	5520 ORANGE 5520 BENONI X16
<b>Region</b>	B		
<b>Province</b>	Gauteng		
<b>Local Municipality</b>	City Of Ekurhuleni	<b>Ward</b>	B
<b>Title Deed No.</b>	T32702/2010	<b>Zoning</b>	Public services
<b>Owner</b>	EKURHULENI MM	<b>Extent</b>	0
<b>User</b>		<b>Contact</b>	

		Sketch
		

BASE INFORMATION		VERIFICATION FINDINGS	
<b>GPS Co-Ordinates</b>	Latitude: Longitude:	<b>GPS Co-Ordinates</b>	Latitude: -26.16874441 Longitude: 28.29804439
<b>Usage</b>		<b>Usage</b>	FORMAL - Formal
<b>No. Improvements</b>		<b>No. Improvements</b>	1

<b>Improvements Size (M2)</b>		<b>Improvements Size (M2)</b>	28
<b>Occupation Status (Capacity)</b>		<b>Occupation Status (Capacity)</b>	50
<b>Boundary Polygon 1</b>	N/A	<b>Boundary Polygon 1</b>	N/A
<b>Boundary Polygon 2</b>	N/A	<b>Boundary Polygon 2</b>	N/A
<b>Boundary Polygon 3</b>	N/A	<b>Boundary Polygon 3</b>	N/A
<b>Boundary Polygon 4</b>	N/A	<b>Boundary Polygon 4</b>	N/A
<b>Boundary Polygon 5</b>	N/A	<b>Boundary Polygon 5</b>	N/A
Comments			

#### Improvement/Building Schedule

No	Id	Name	Size(m2)	Photo	Sketch	Heritage
1	15637022008719	001	28			No