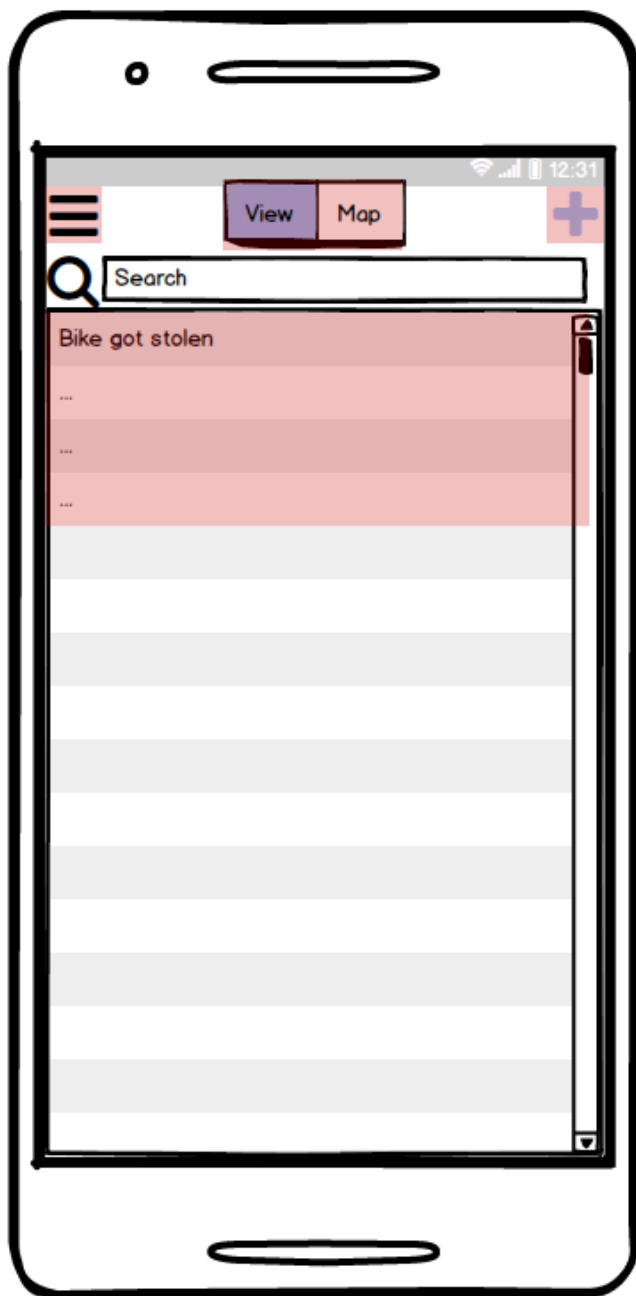


Users will be able to search all the incidents has been reported by key words. This list will will be sorted by timeline.



Search incidents by key words, once you pick the report, the corresponding marker should enlarge and the map should zoom in.



Police Report Form




Select Incident Type below :

☐ Collision

☐ Theft

☐ Crime

Please describe the incident....

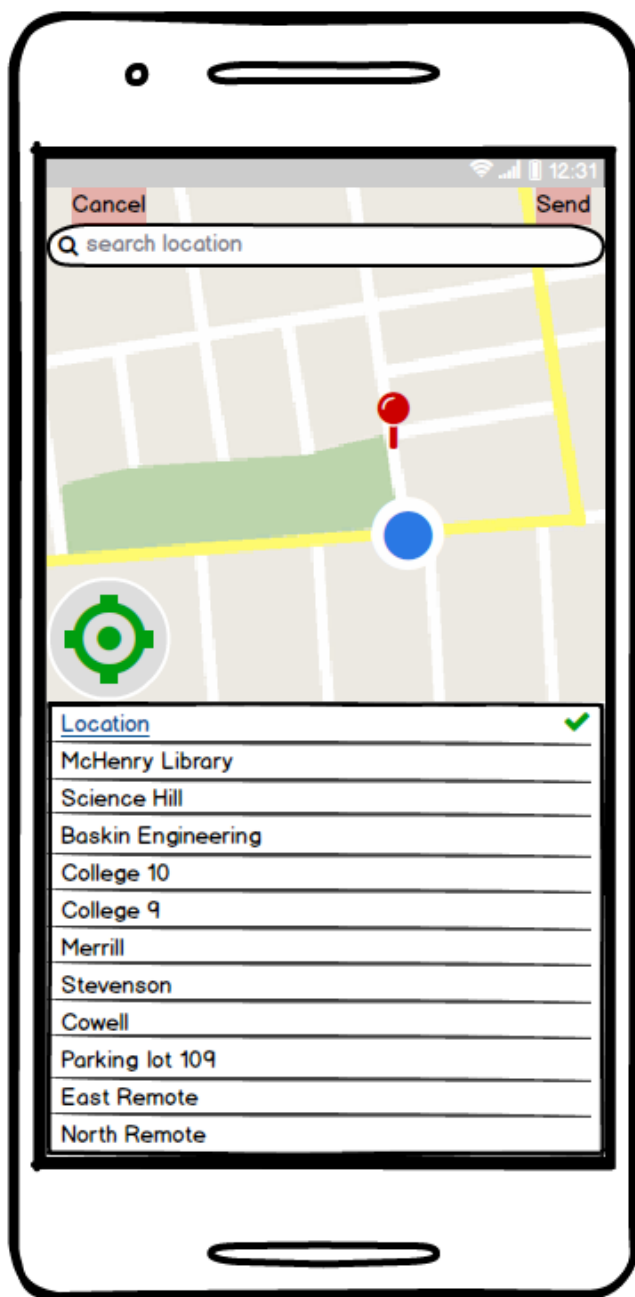
☐ Private ☐ Public

Q W E R T Y U I O P
A S D F G H J K L
↑ Z X C V B N M ↵
123 ⌨️ 🎤 space return

☐ I certify that my report is based on true facts,
which I presented exactly how I witnessed them.

Submit

User will be able to add location manually through the map, and optional for uploading picture from library or take a photo right now using the camera.



The blue dot is the current GPS location, if it is not accurate, user can set the red pin manually for an accurate location report. the green target marker is used to refresh the gps. Also user can just search and pick location.

12:31

Police Report Form

Select Incident Type below :

☐ Collision

☐ Theft

☐ Crime

Please describe the incident....



A Photo

☐ Private ☐ Public

Q W E R T Y U I O P

A S D F G H J K L


↑ Z X C V B N M ↵

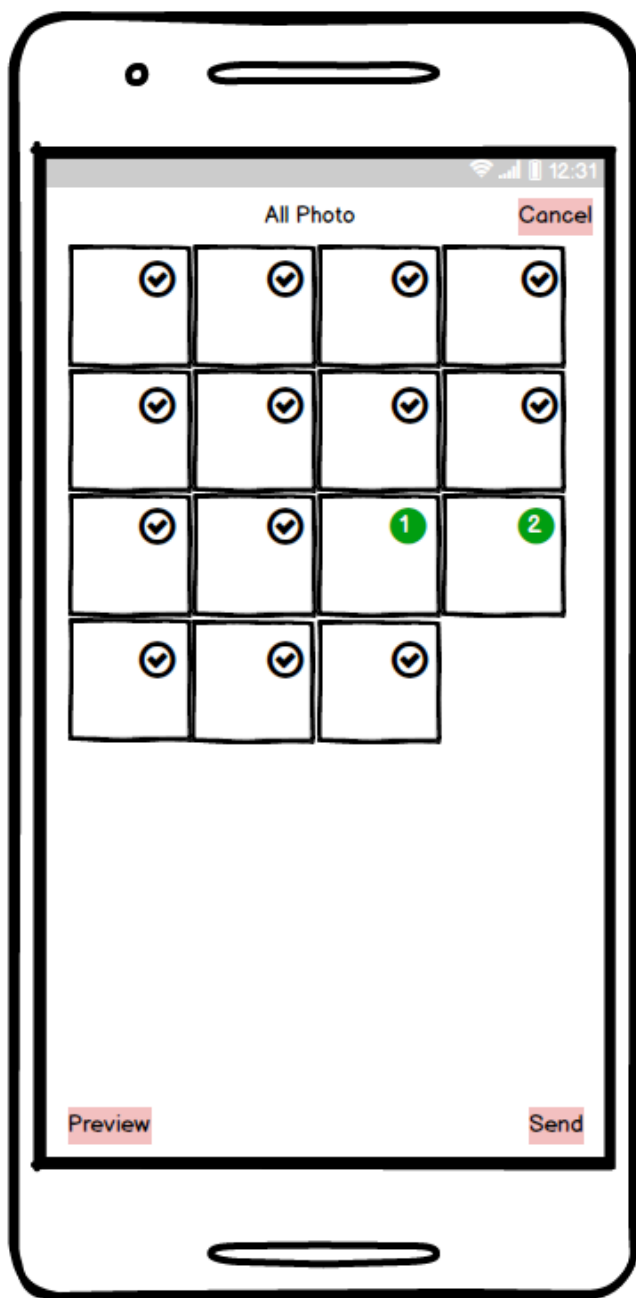
123 ↻ 🔊 space return


☐ I certify that my report is based on true facts, which I presented exactly how I witnessed them.

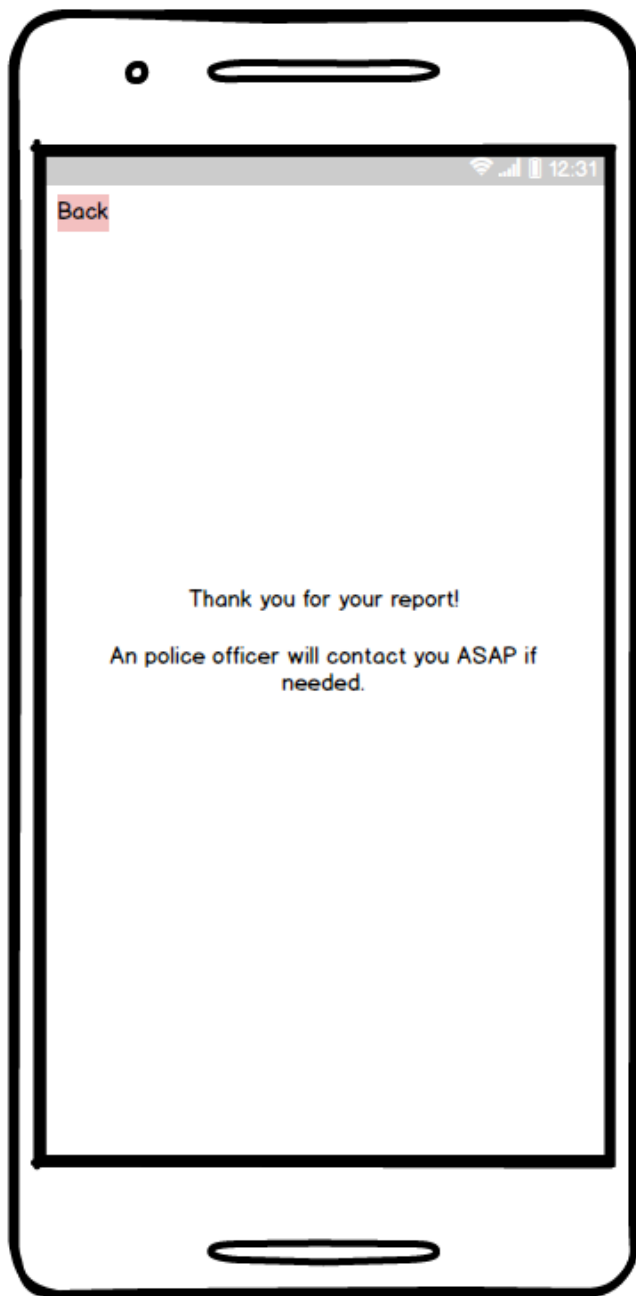
Submit




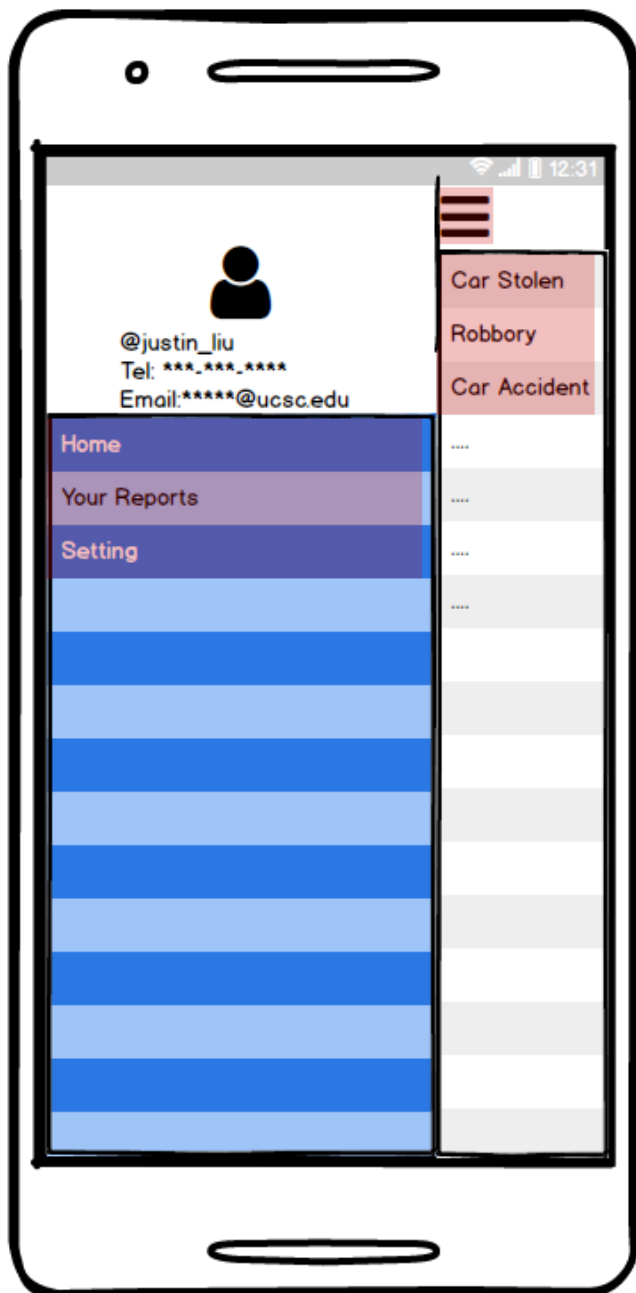




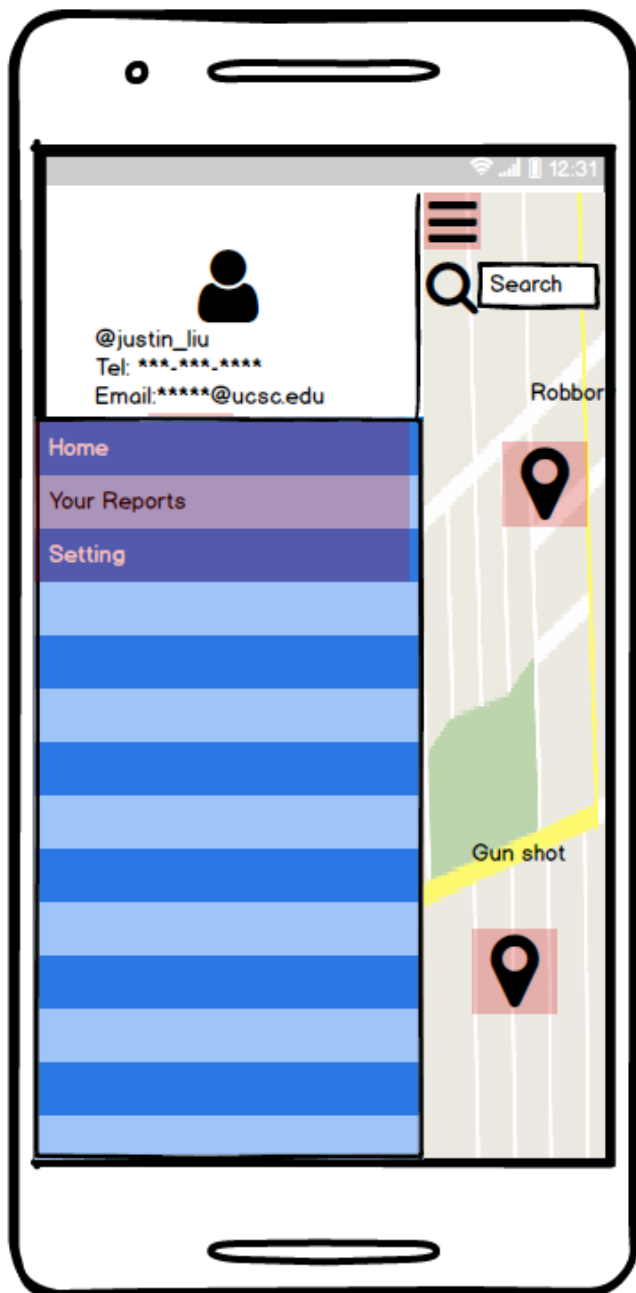








Users will be able to search all the incidents has been reported by key words. This list will be sorted by timeline.



Search incidents by key words, once you pick the report, the corresponding marker should enlarge and the map should zoom in.

