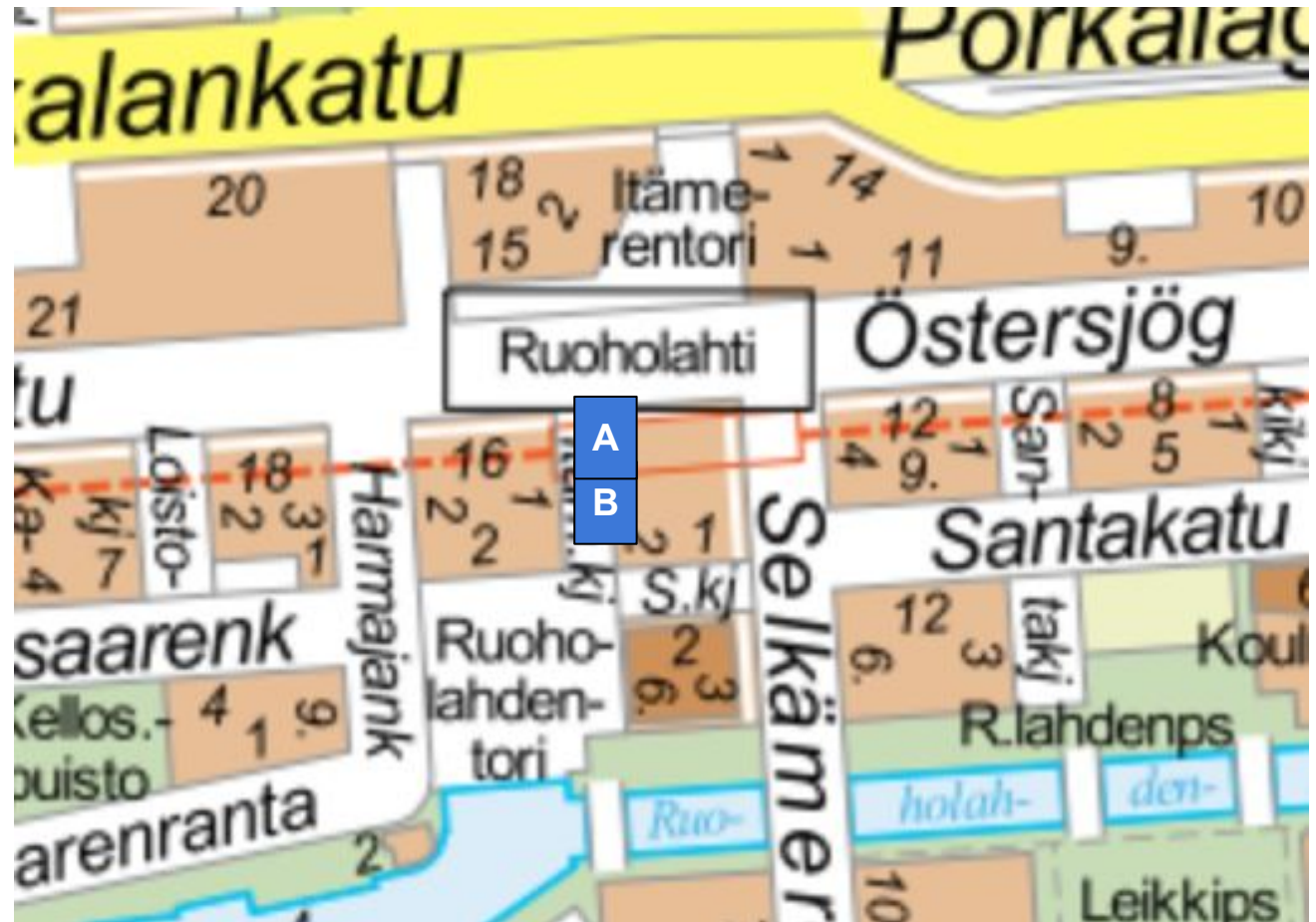


# Helsinki Subway Station Entrances

Map data from the city of Helsinki, whose author is "[Helsinki, kiinteistöviraston kaupunkimittausosasto](#))" has been licensed under [Creative Commons By 4.0 International](#) (14.1.2015).

(C) Sito Aineistot (C) Helsingin kaupunki

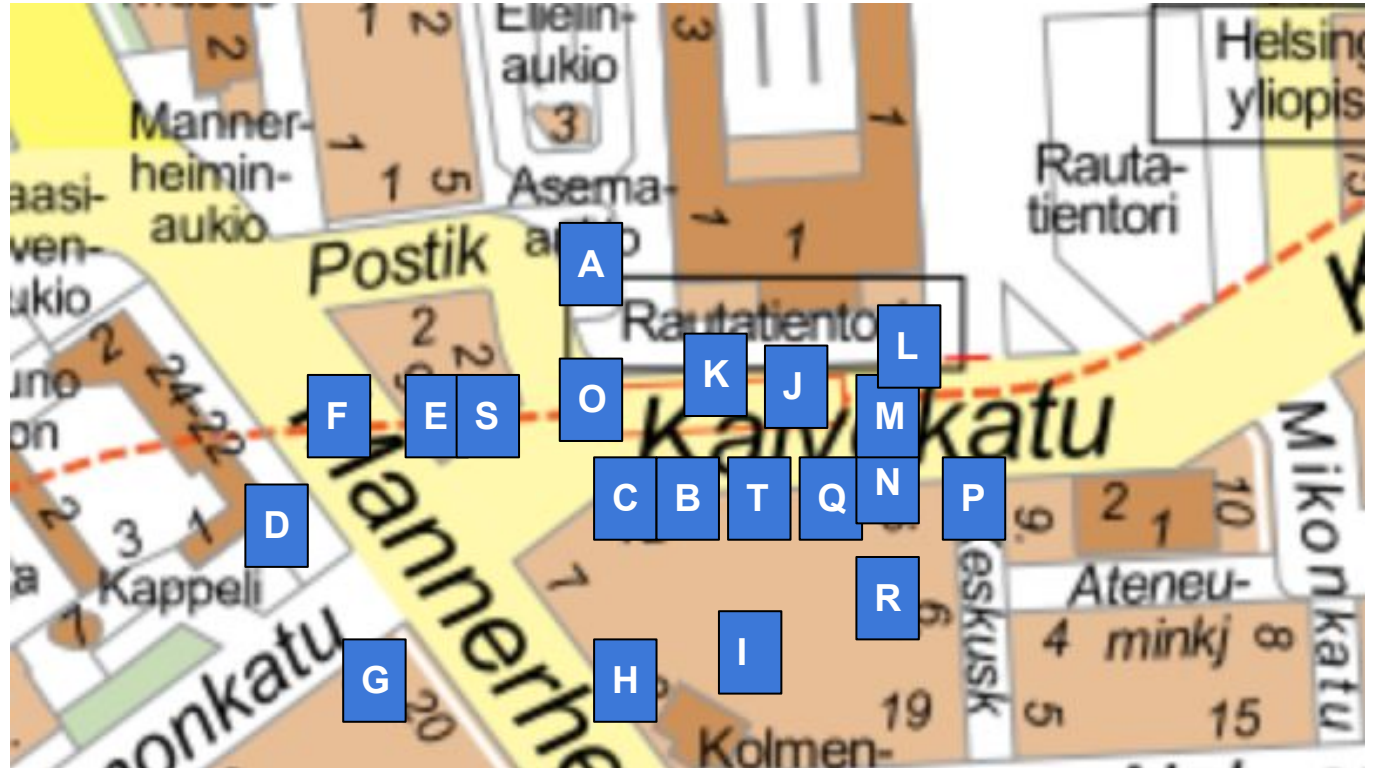
# Ruoholahti



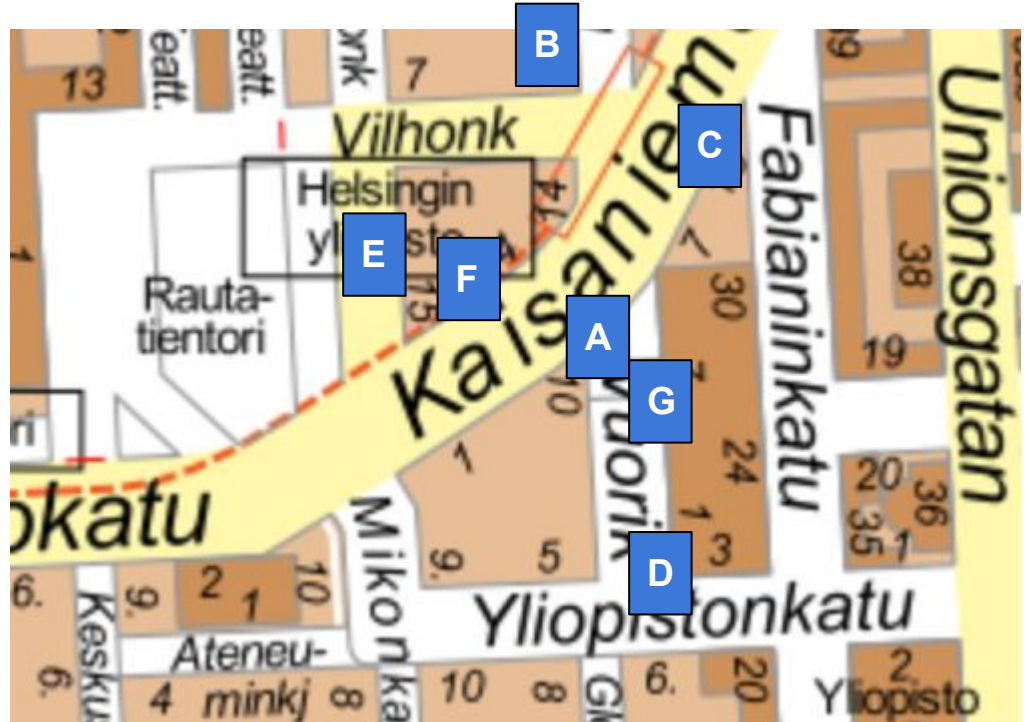
# Kamppi



# Rautatientori



# Helsingin yliopisto (formerly "Kaisaniemi")

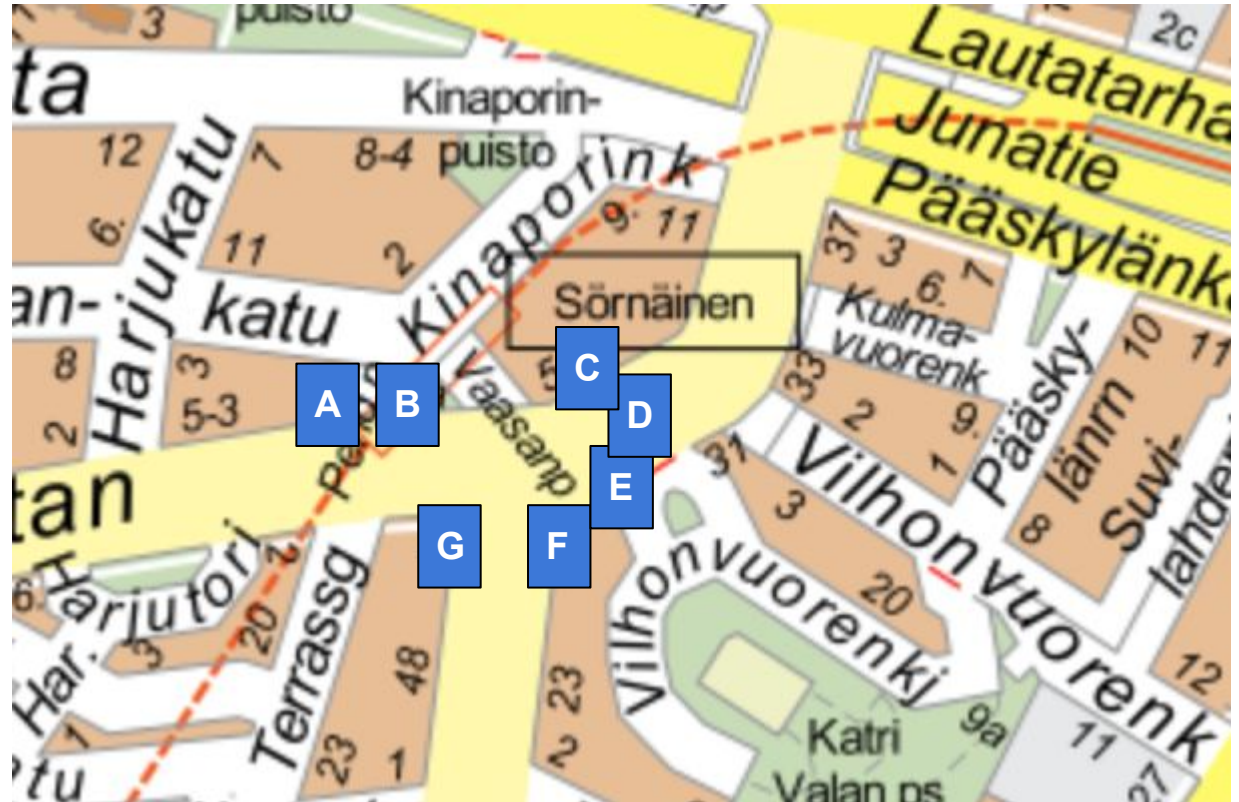




# Hakaniemi



# Sörnäinen



# Kalasadatama

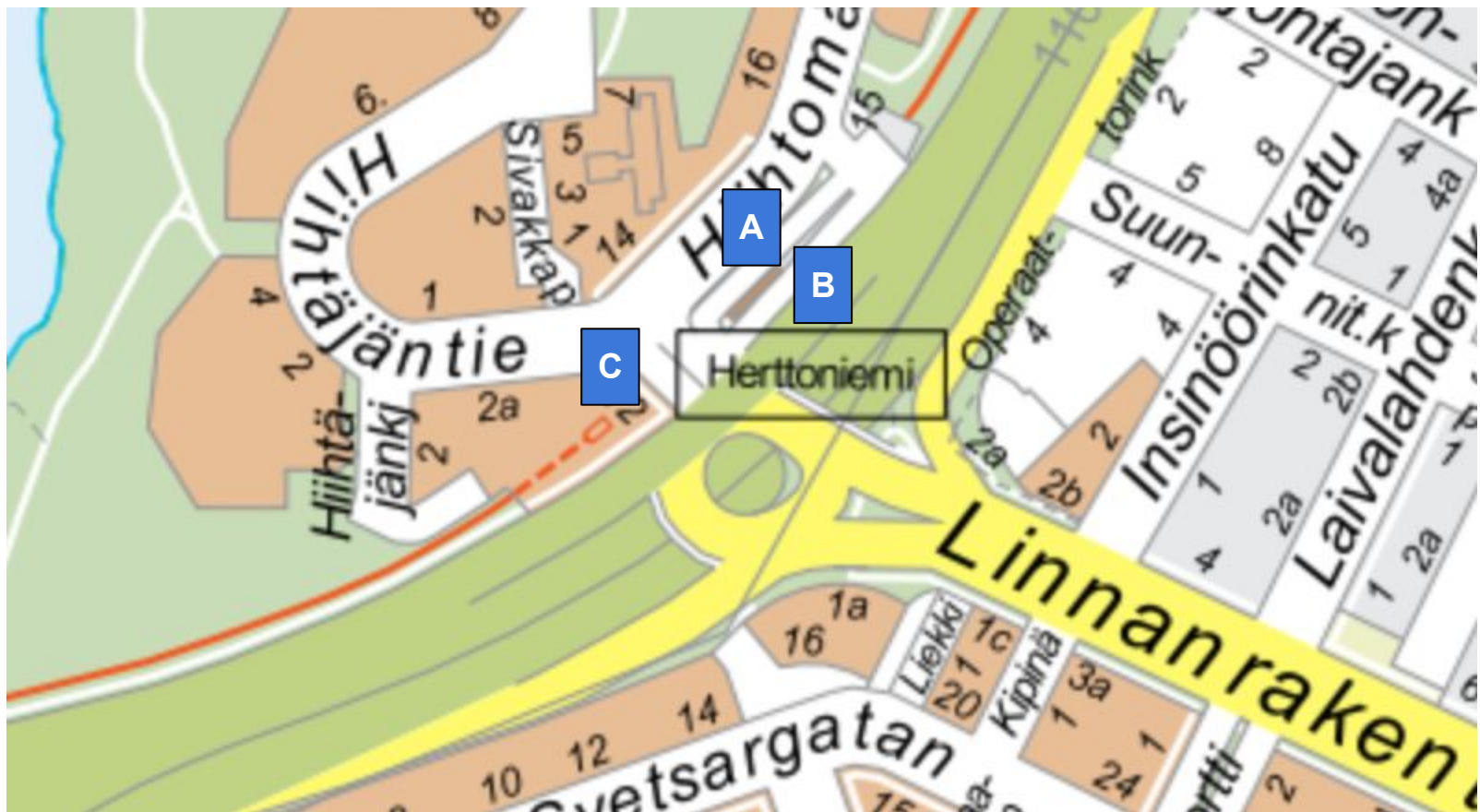




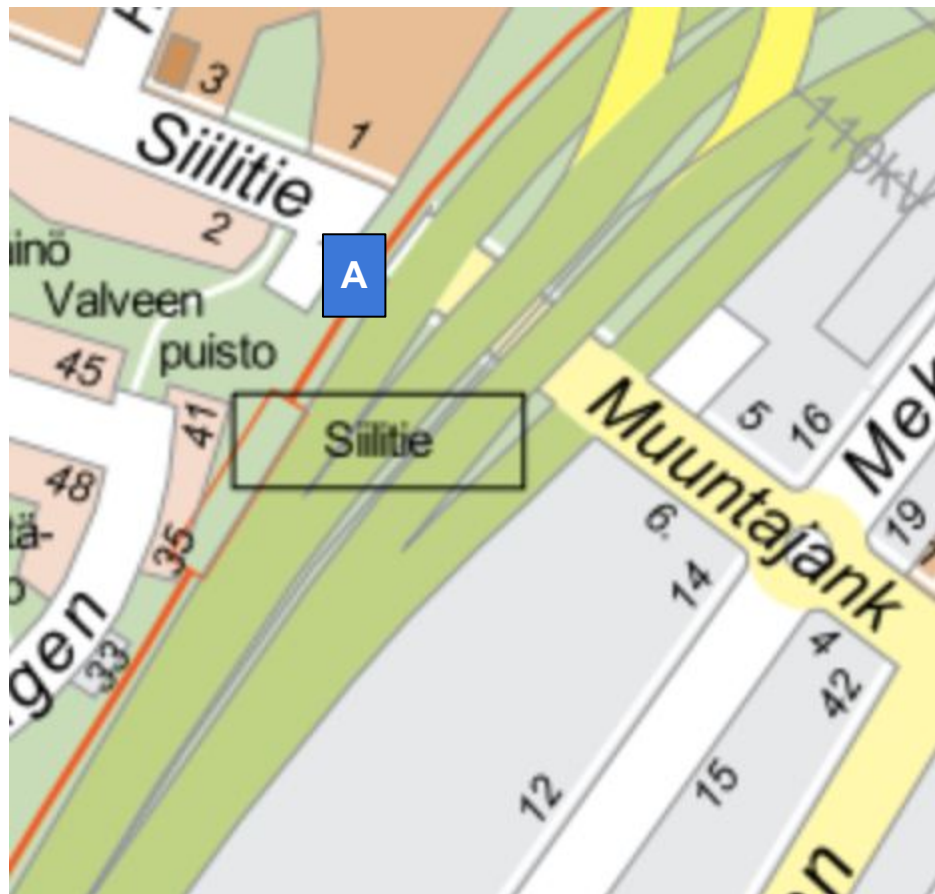
# Kulosaari



# Herttoniemi

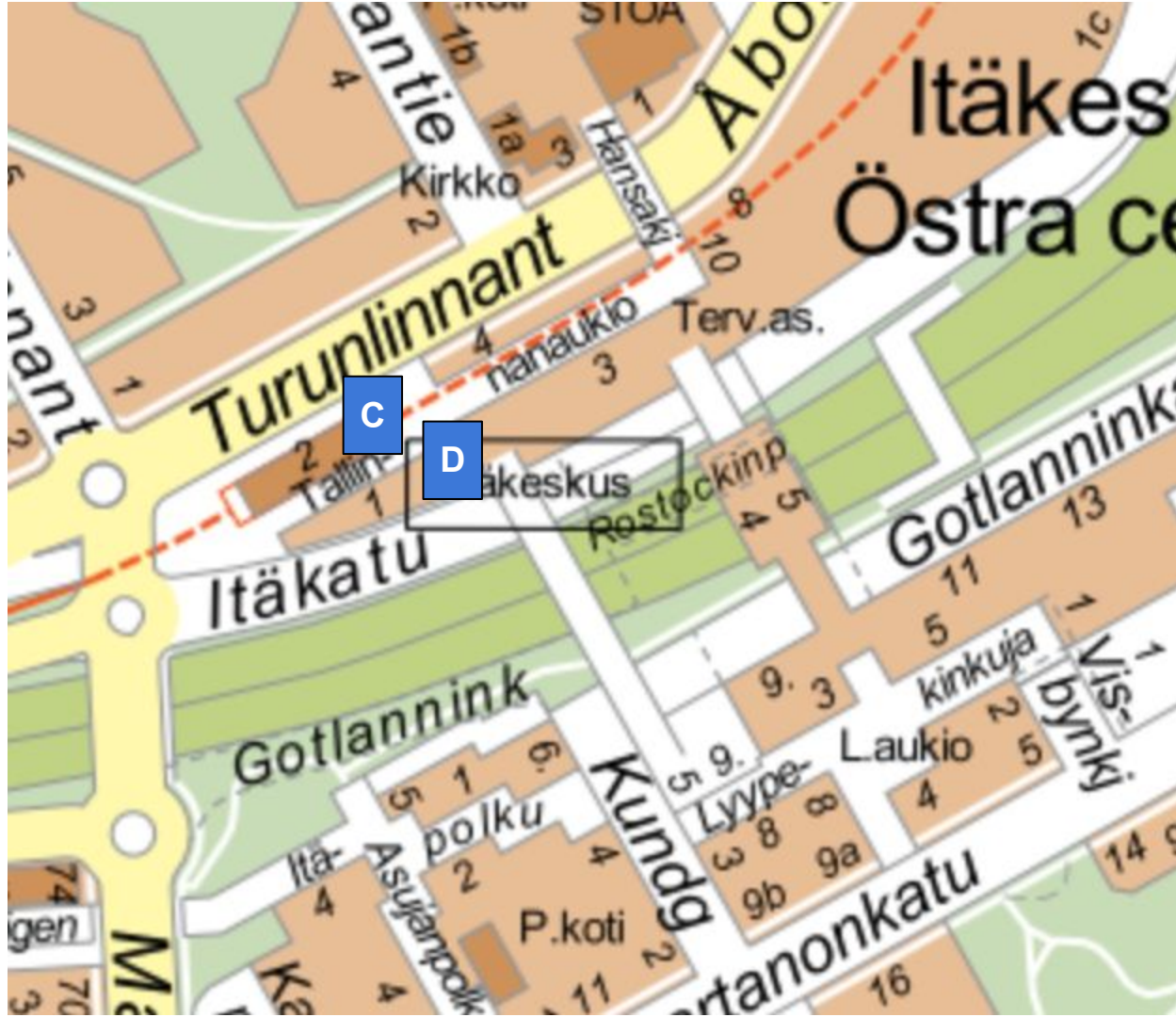


# Siilitie





Itäkeskus

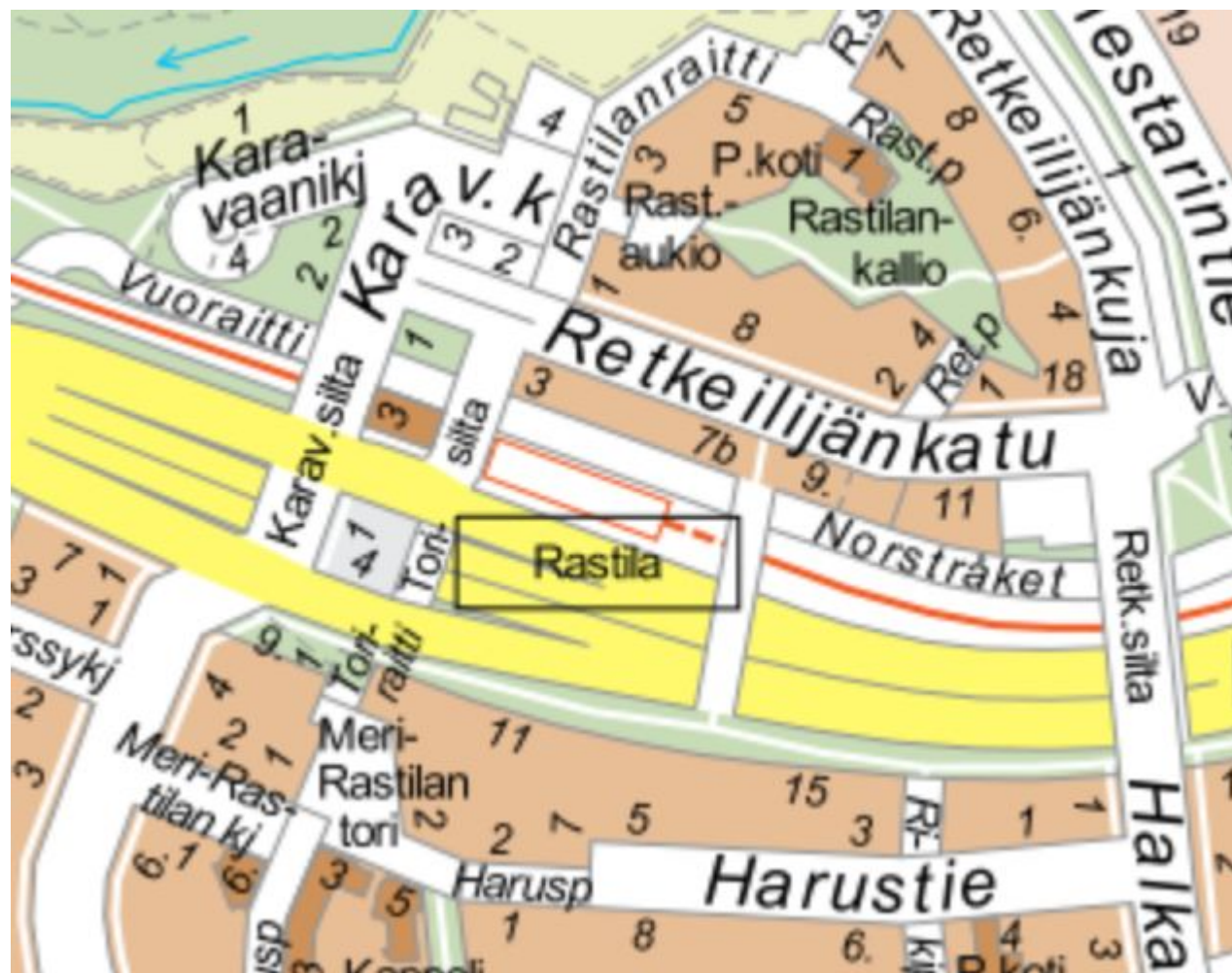




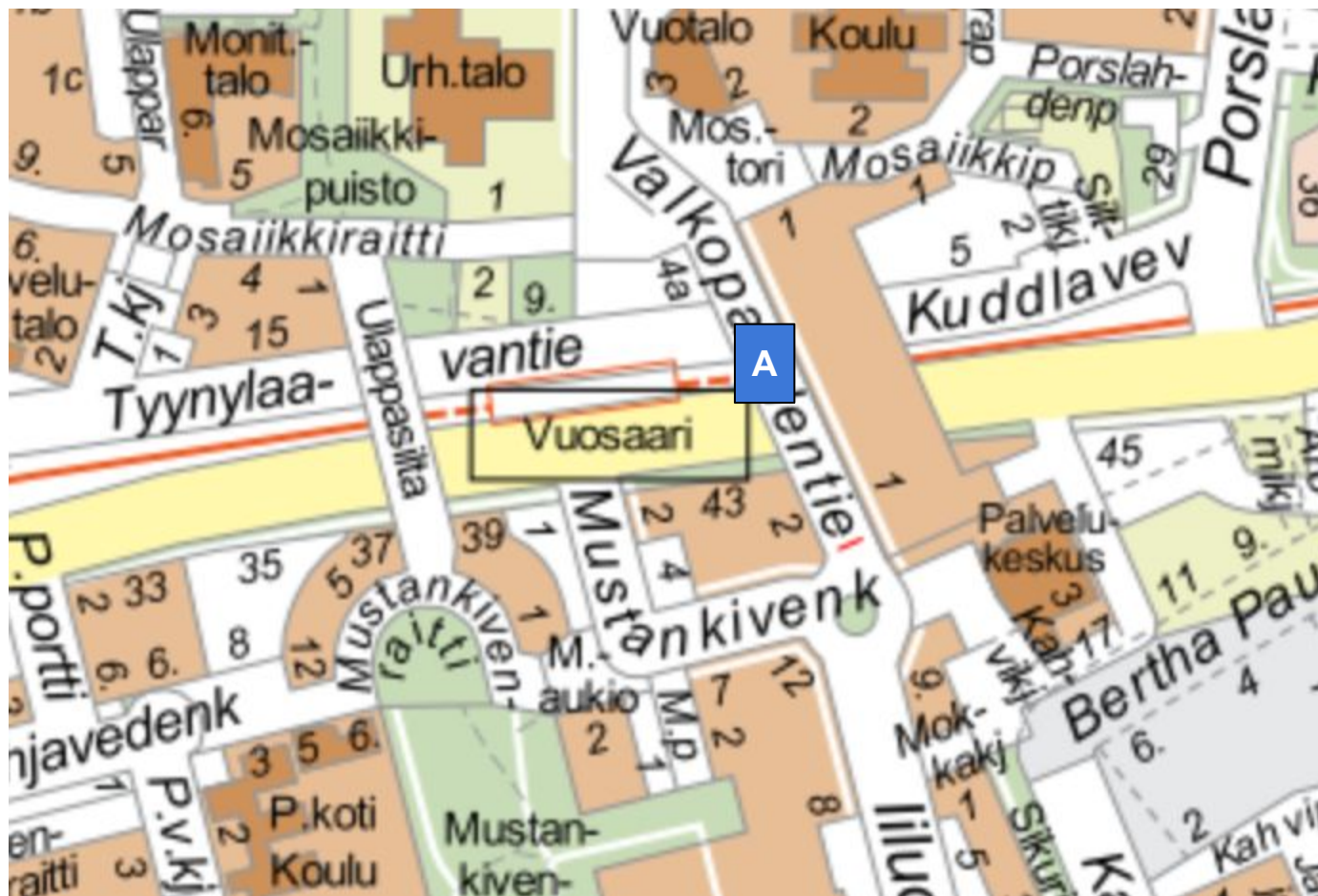
# Puotila



# Rastila



# Vuosaari





# Myllypuro





# Kontula



# Mellunmäki

