

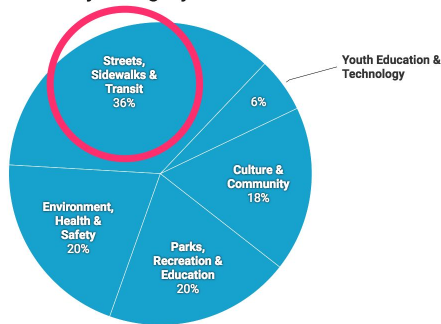
A look at Street Safety in Cambridge, Massachusetts

Why should we
care?

Why should we care?

- It's what residents care about
- Meet City's Goals (Vision Zero)
- Growing # of Challenges

PB Ideas by Category

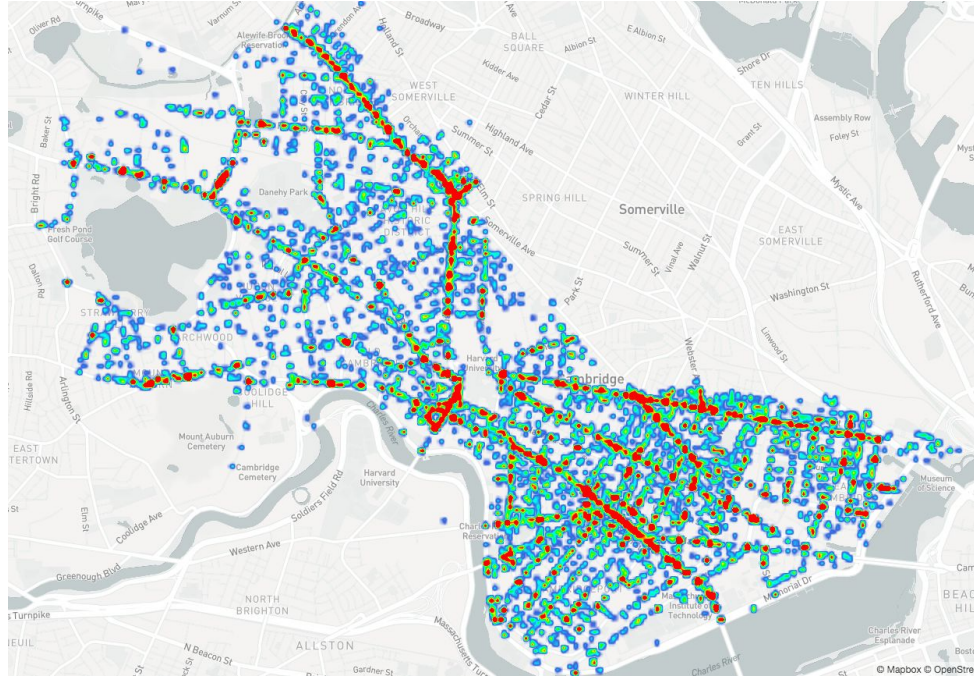


Source: The City of Cambridge • Get the data • Created with Datawrapper



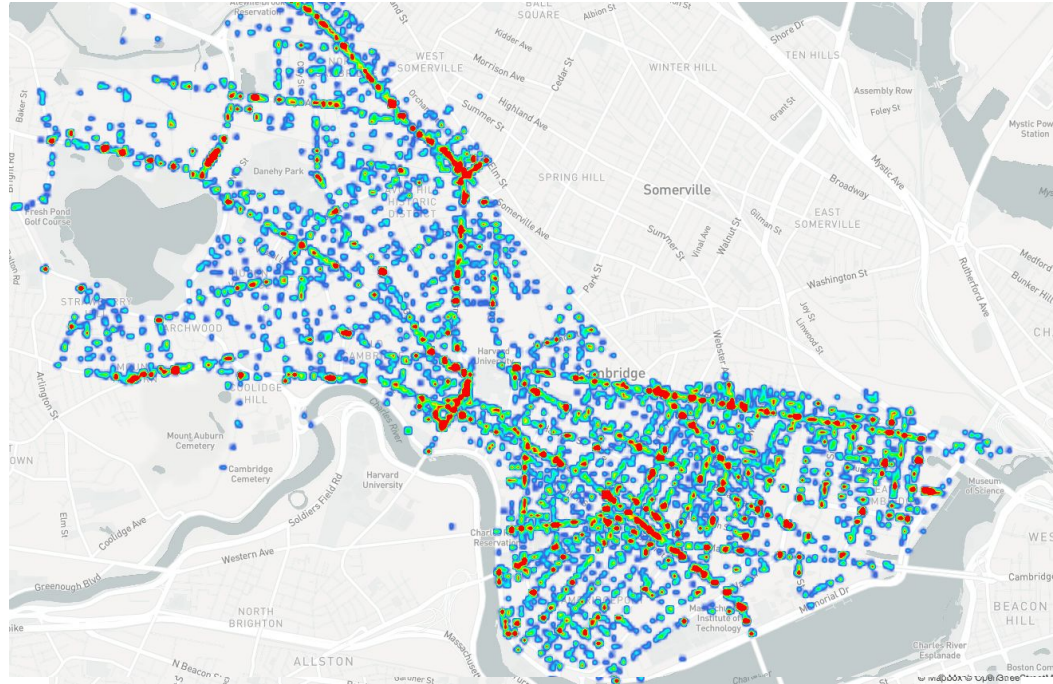
What does it look
like today?

What does it look like today?



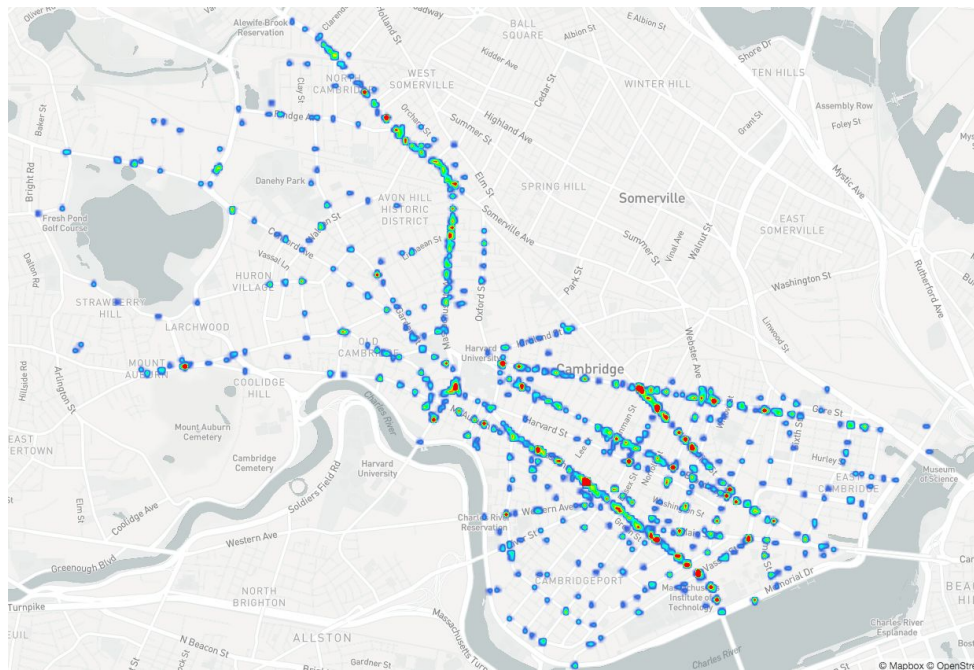
All accidents (2010 - 2017)

What does it look like today?



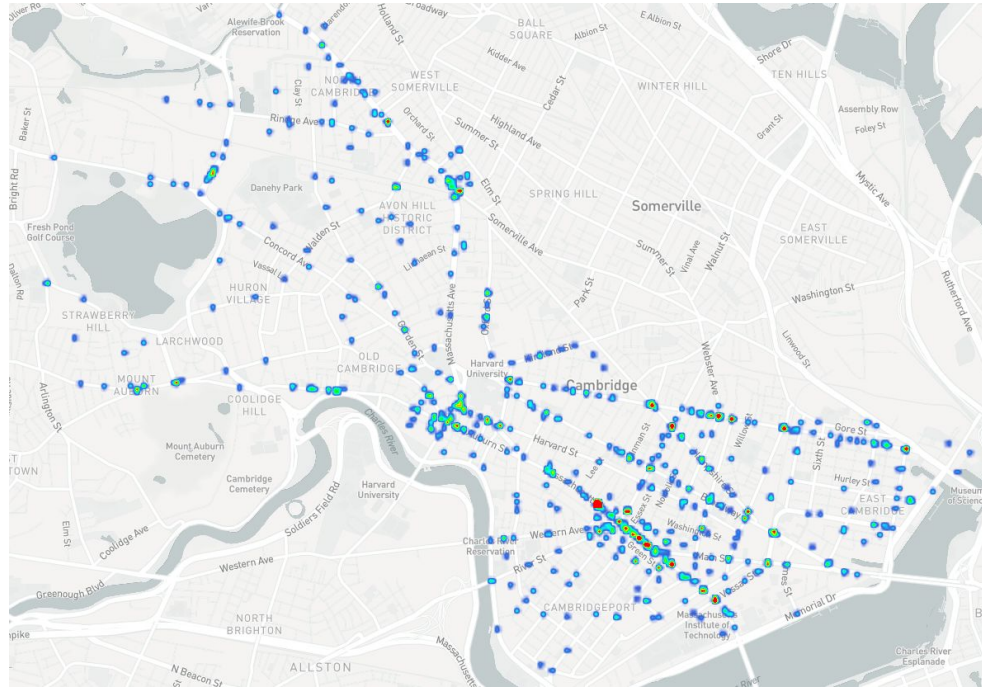
Auto related accidents (2010 - 2017)

What does it look like today?



Bike related accidents (2010 - 2017)

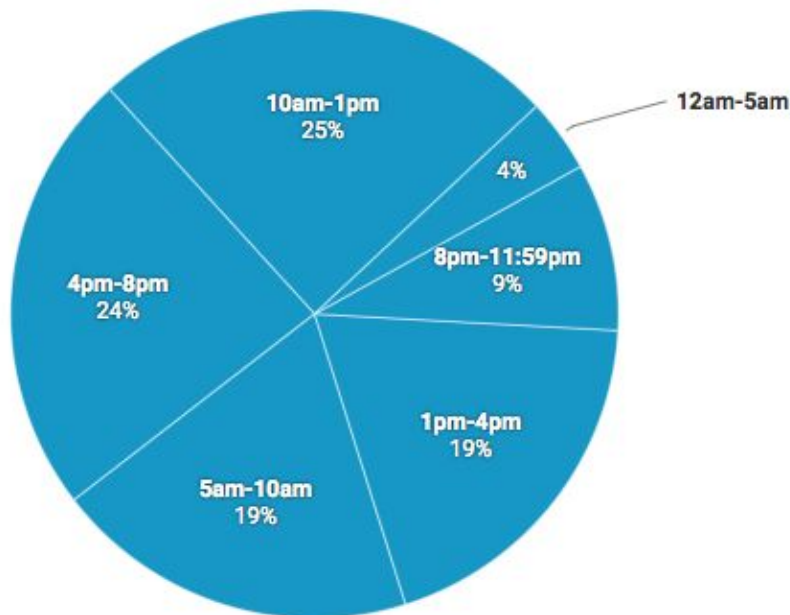
What does it look like today?



Pedestrian related accidents (2010 - 2017)

What does it look like today?

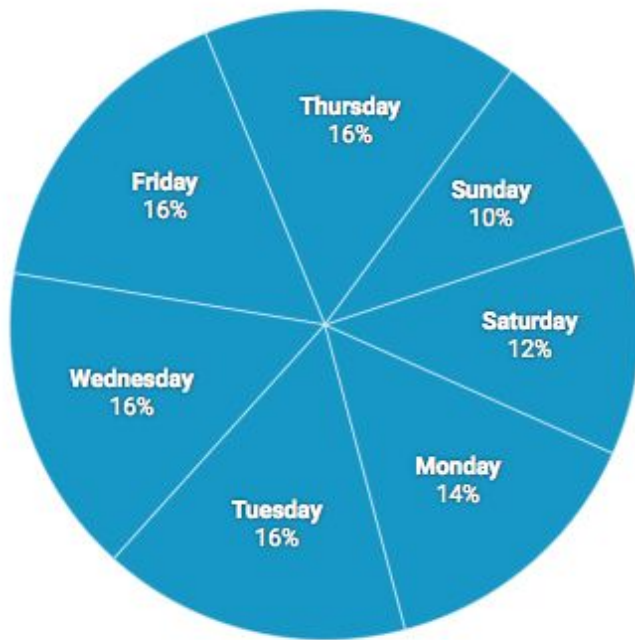
Accidents by Time of Day



Source: City of Cambridge • Get the data • Created with Datawrapper

What does it look like today?

Accidents by Day of Week

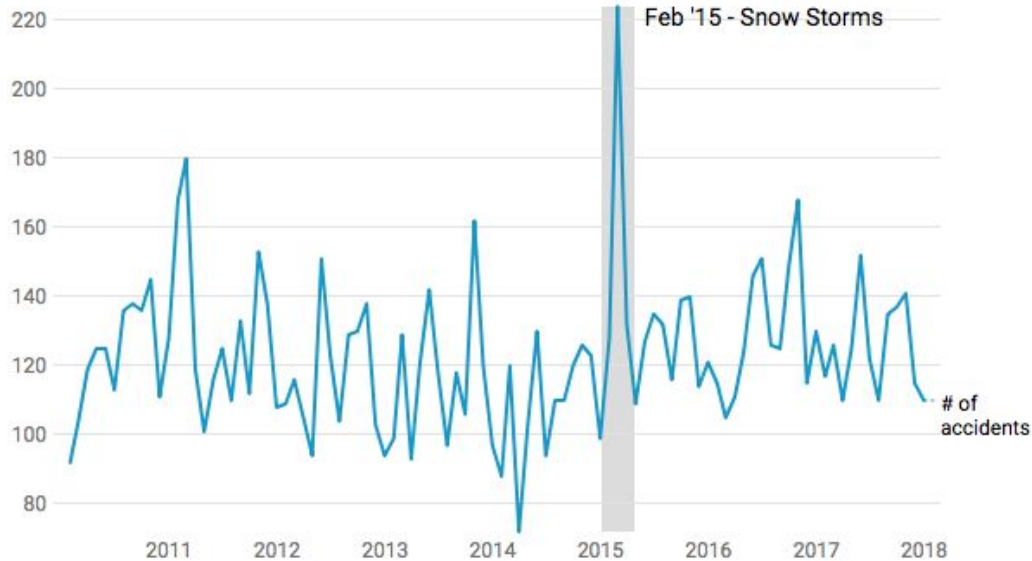


Source: City of Cambridge • Get the data • Created with Datawrapper

Is it getting better?

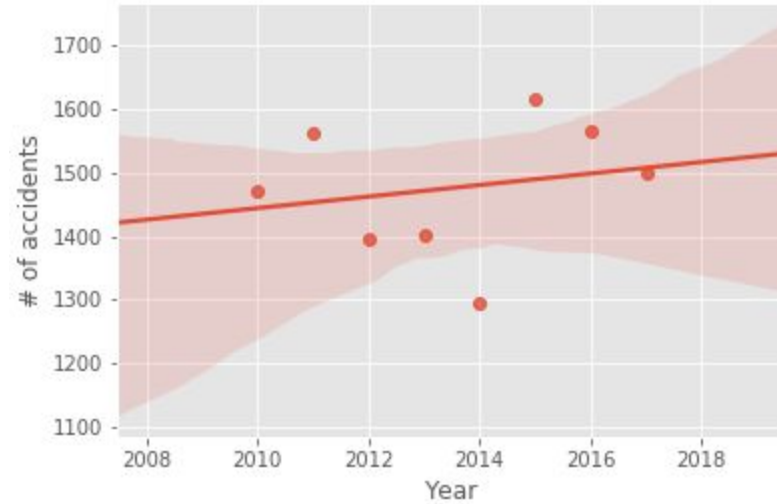
Is it getting better?

of Accidents over time by month



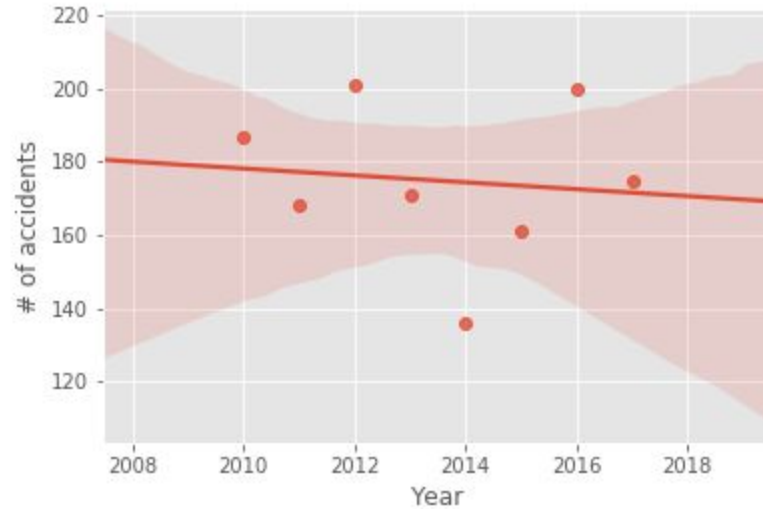
Source: City of Cambridge • Get the data • Created with Datawrapper

Is it getting better?



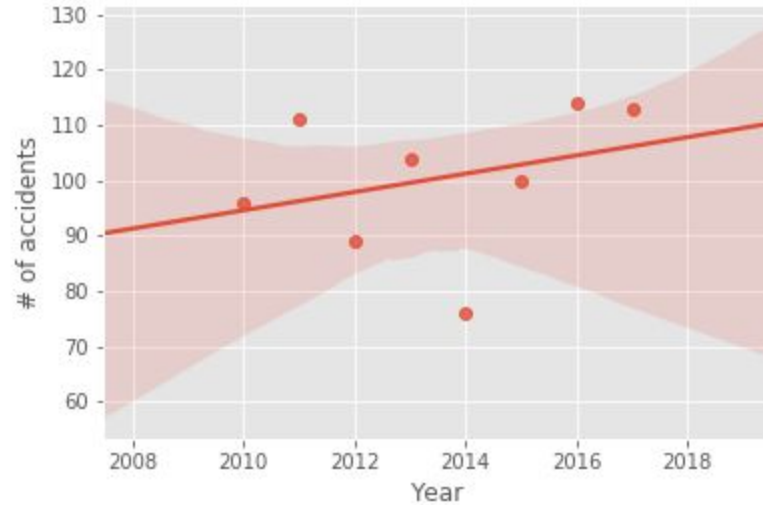
Trend line for all accidents

Is it getting better?



Trend line for all bicycle related accidents

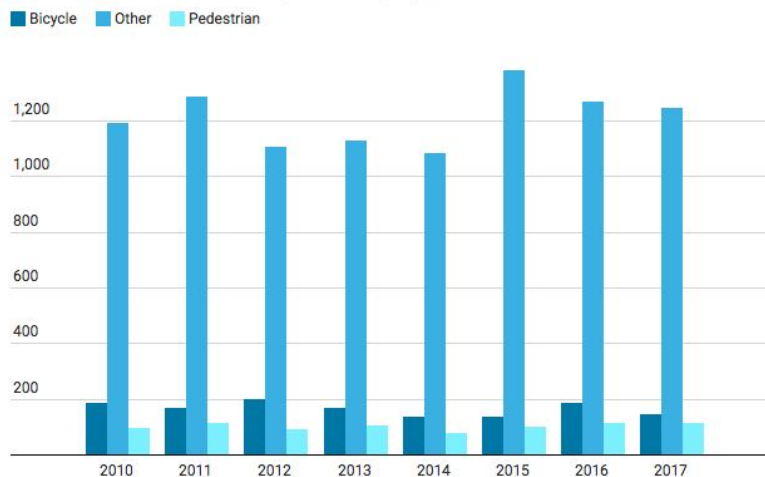
Is it getting better?



Trend line for all pedestrian related accidents

Is it getting better?

Total # of Accidents by Year by Type



Source: City of Cambridge • Get the data • Created with Datawrapper

Total # of accidents each year by type

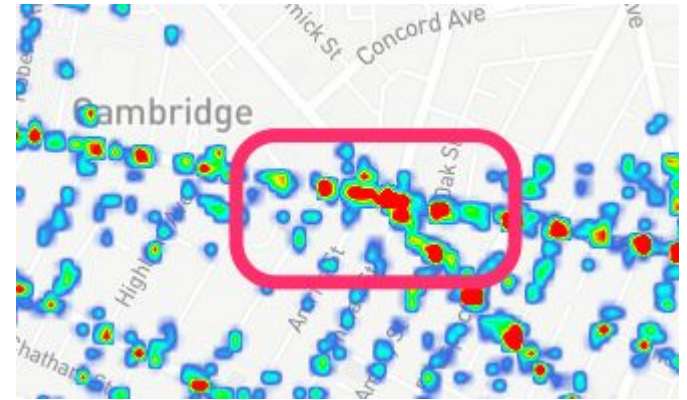
What can we do
about it?

What can we do about it?

- Fix known problems areas
- Build infrastructure
- Use the Data!!
- New Ideas

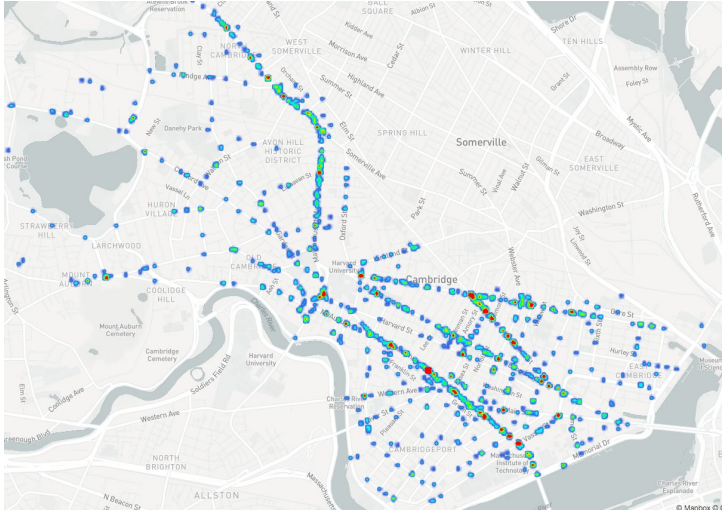
Fix known problem
areas

Fix known problem areas

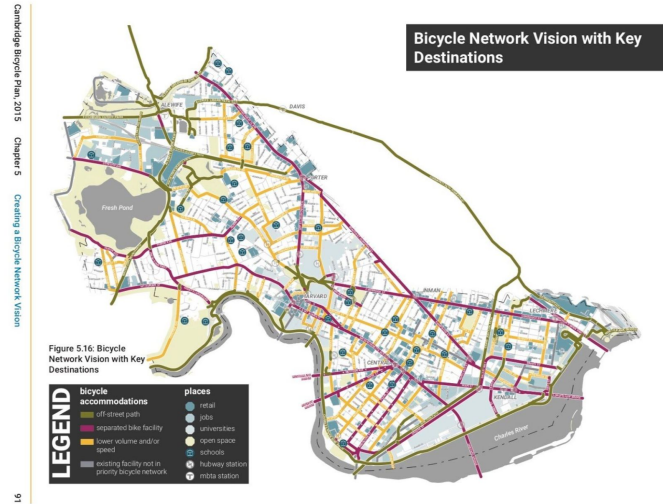


Build infrastructure

Build infrastructure



All bicycle accidents (2010-2017)

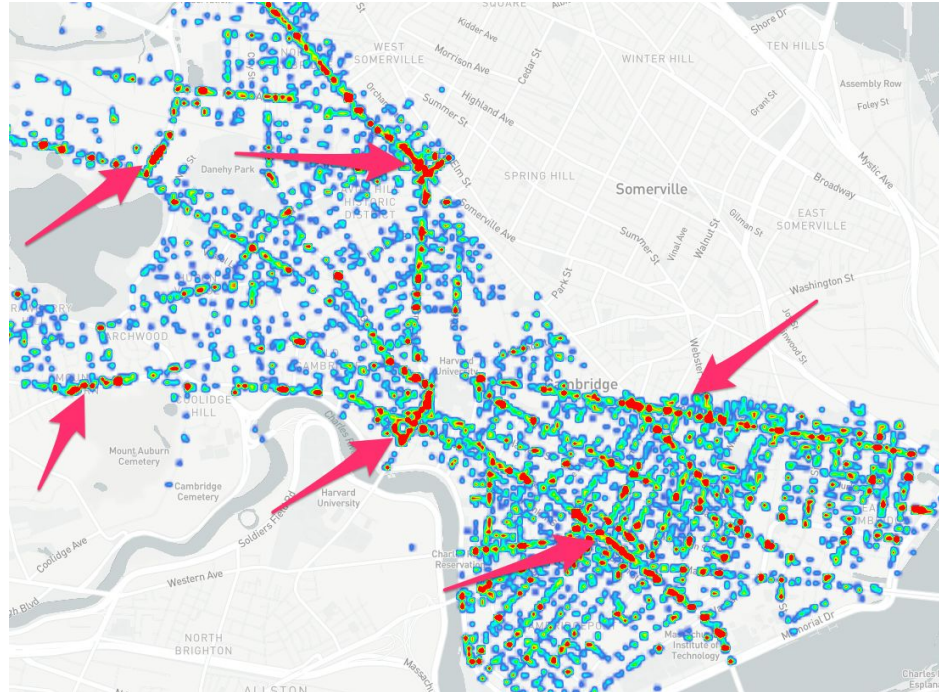


Bicycle Network Vision Plan

Use the Data!!

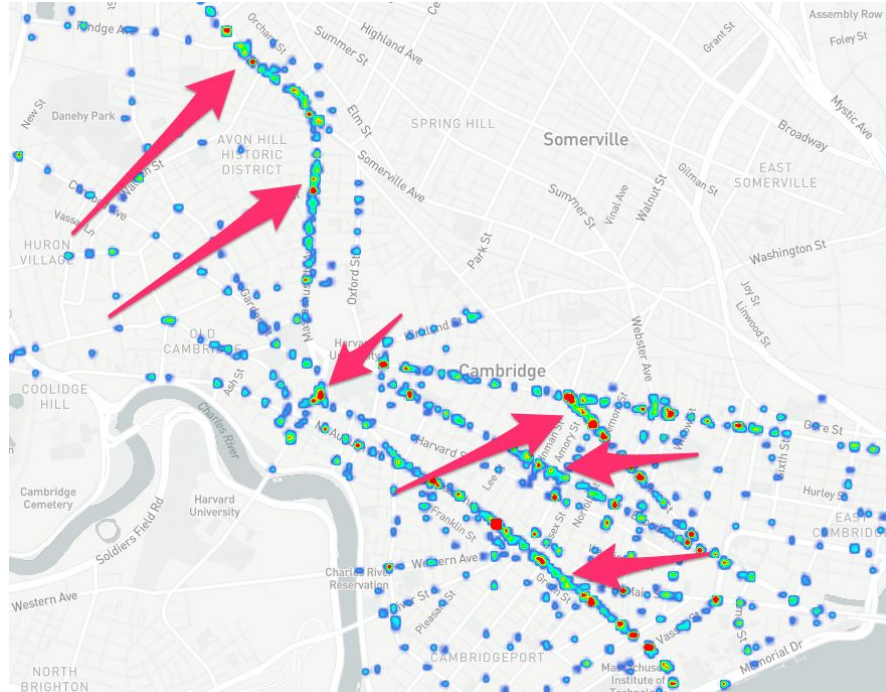
Use the Data!!

Auto Related Accident Hot Spots



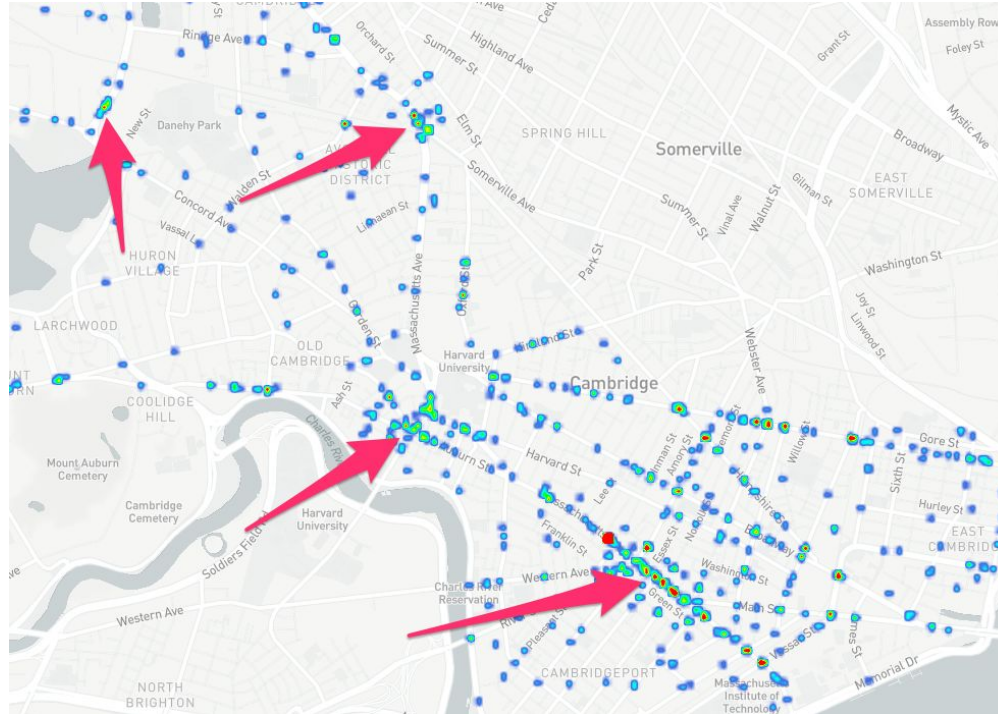
Use the Data!!

Bicycle Related Accident Hot Spots



Use the Data!!

Pedestrian Related Accident Hot Spots



New Ideas

New Ideas

Make Harvard Sq more pedestrian friendly



Alex Meyer started this petition to Cambridge MA and 6 others

Cities all over the world are starting to give their streets back to the people by making them more friendly to pedestrians. This has been a huge success and has increased the happiness of residents and visitors of cities throughout the world.

16 have signed. Let's get to 100!



Cambridge MA: Make Harvard Sq pedestrian and bike only

[Send a Facebook message](#)

[Send an email to friends](#)

[Tweet to your followers](#)

[Copy link](#)

[Embed](#)

Show this petition to more potential supporters

Promote this petition

Thanks!

All data and code used in this presentation can be found here: <https://github.com/acmeyer/cambridge-street-safety>