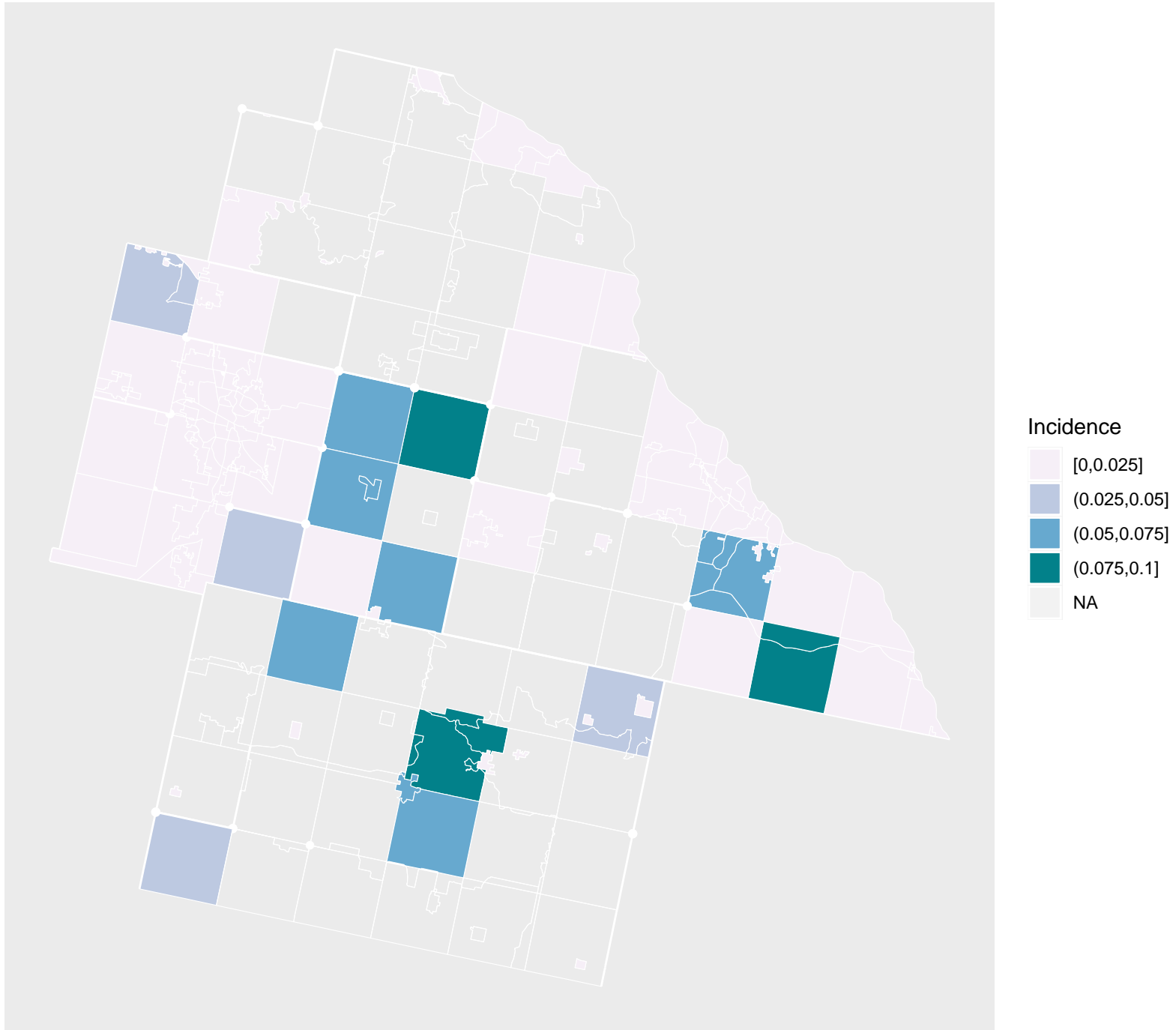


1. Nitrate levels

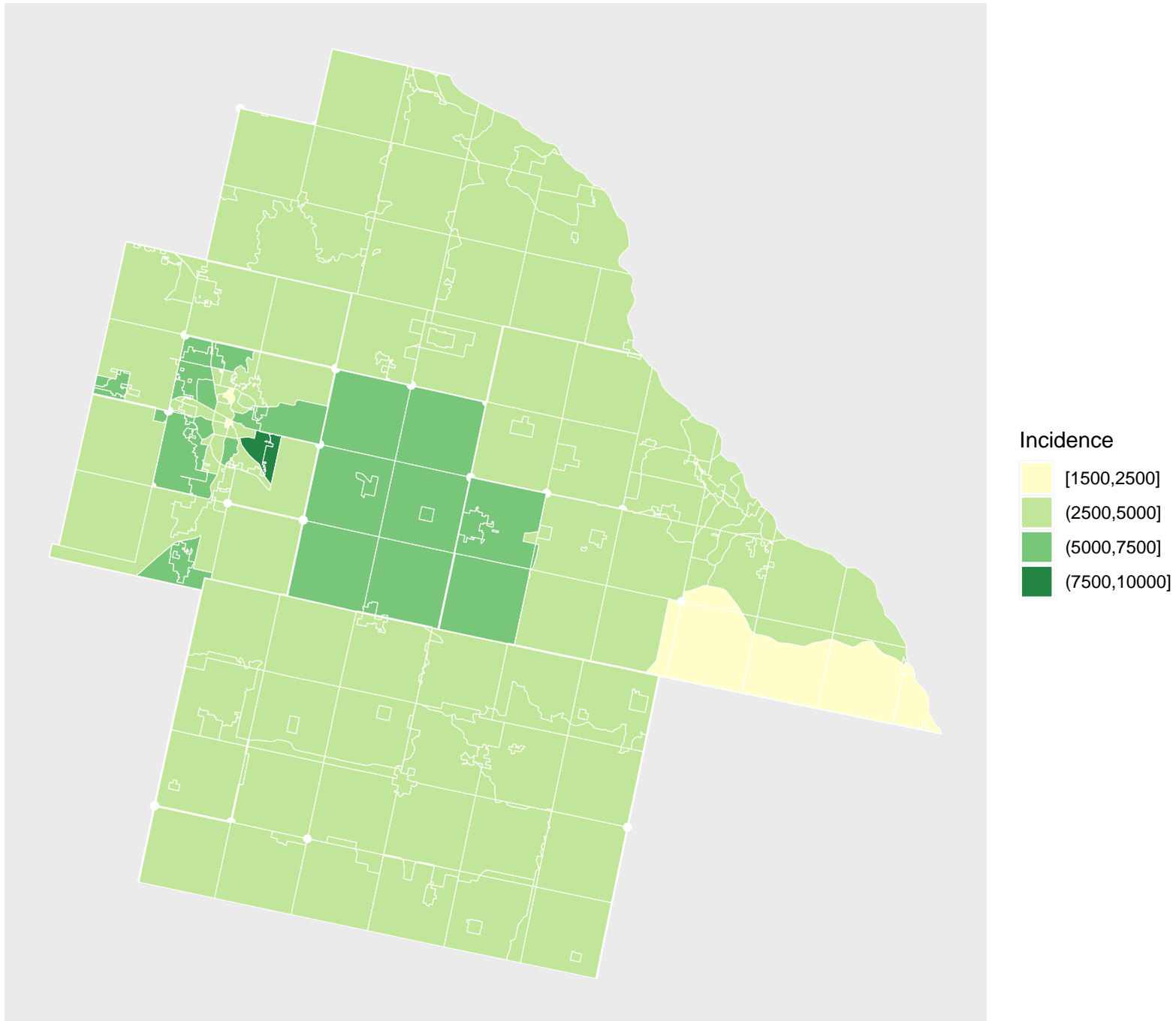
Nitrate level in: Winona Wabasha Olmsted Fillmore County by Township



Data source: American Community Survey.
Website: <https://gisdata.mn.gov/dataset/us-mn-state-metc-society-census-ac>

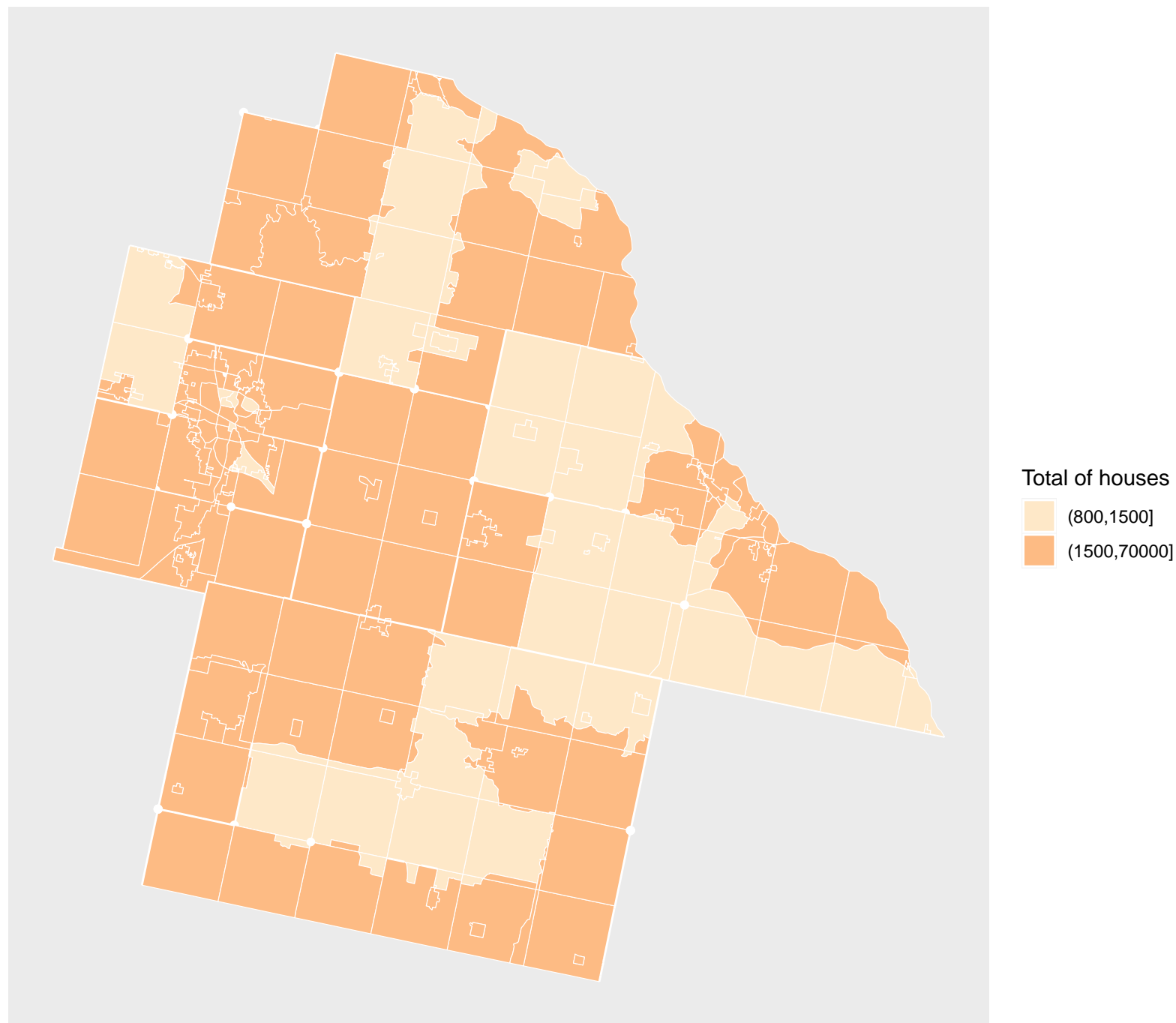
2. Population indicators

Total population in: Winona Wabasha Olmsted Fillmore County by Township



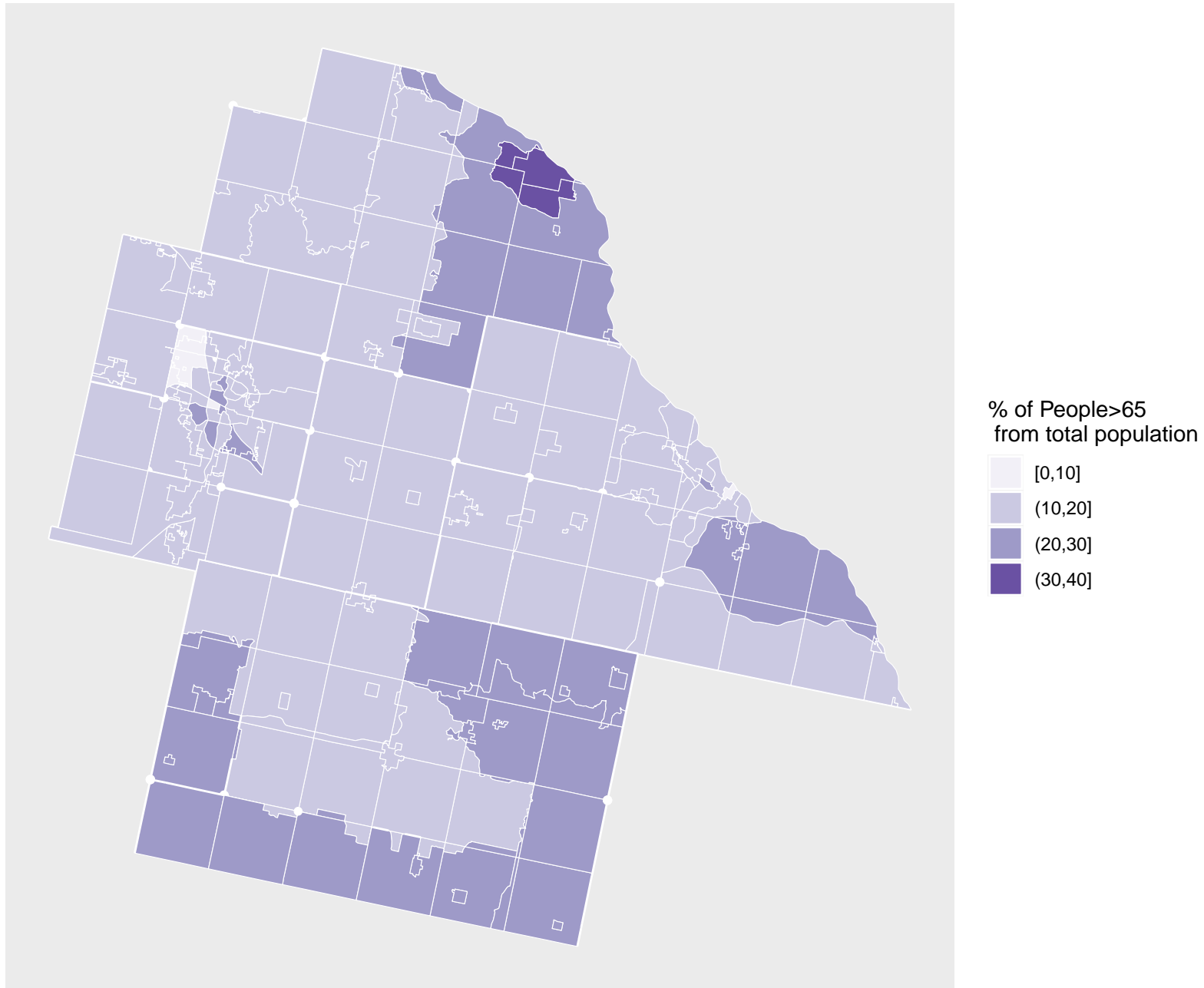
Data source: American Community Survey.
Website: <https://gisdata.mn.gov/dataset/us-mn-state-metc-society-census-ac>

Number of total houses in: Winona Wabasha Olmsted Fillmore County by Township



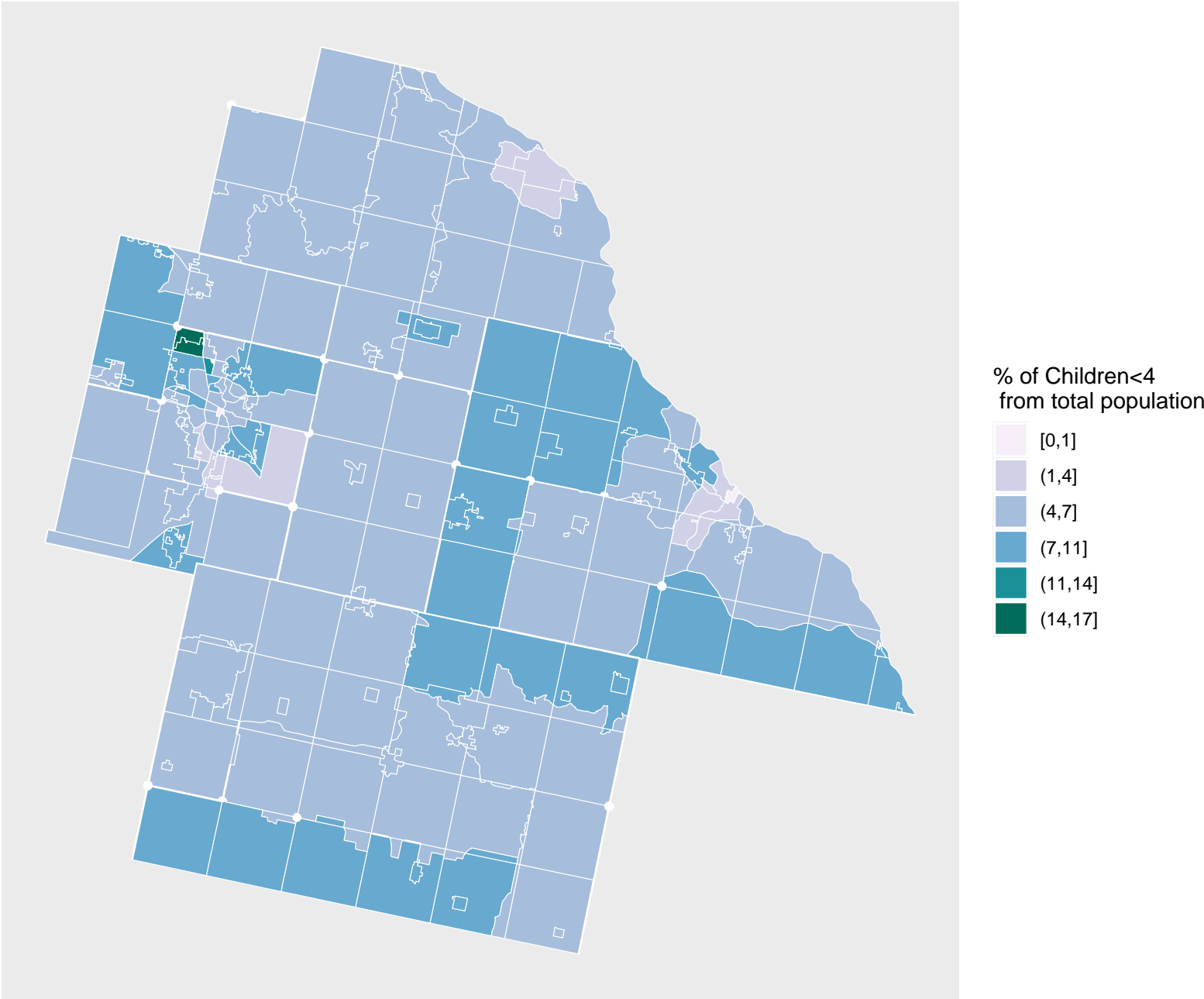
Data source: American Community Survey.
Website: <https://gisdata.mn.gov/dataset/us-mn-state-metc-society-census-ac>

People over 65 in: Winona Wabasha Olmsted Fillmore County by Township



Data source: American Community Survey.
Website: <https://gisdata.mn.gov/dataset/us-mn-state-metc-society-census-acss>

% child under 5 in: Winona Wabasha Olmsted Fillmore County by Township

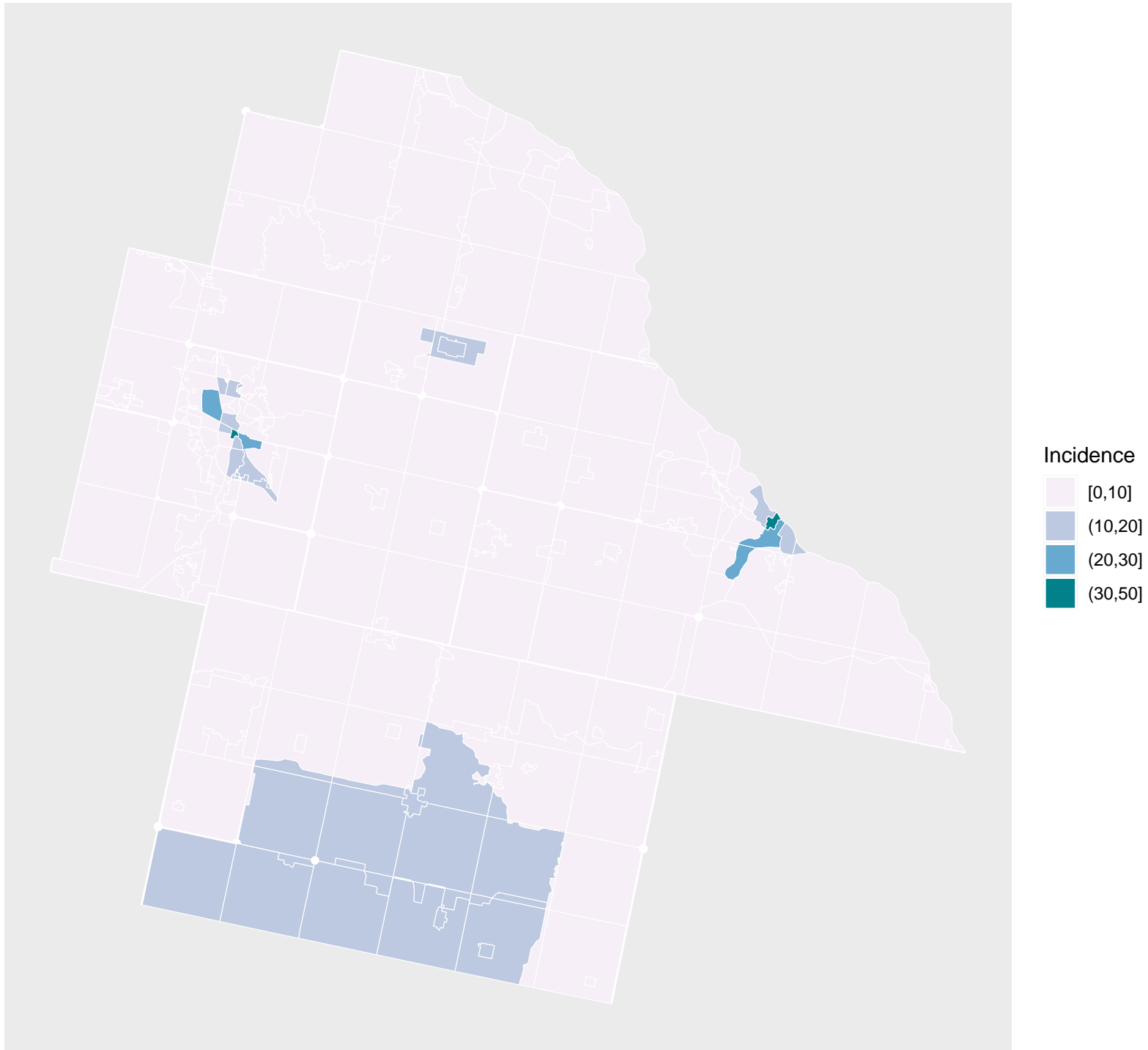


Data source: American Community Survey.
Website: <https://gisdata.mn.gov/dataset/us-mn-state-metc-society-census-ac>

	nitrate_new	ACS_HOU_total
1	[0,0.025]	1839.205
2	(0.025,0.05]	1699.650
3	(0.05,0.075]	1910.533
4	(0.075,0.1]	1659.000
5	NA	1686.963

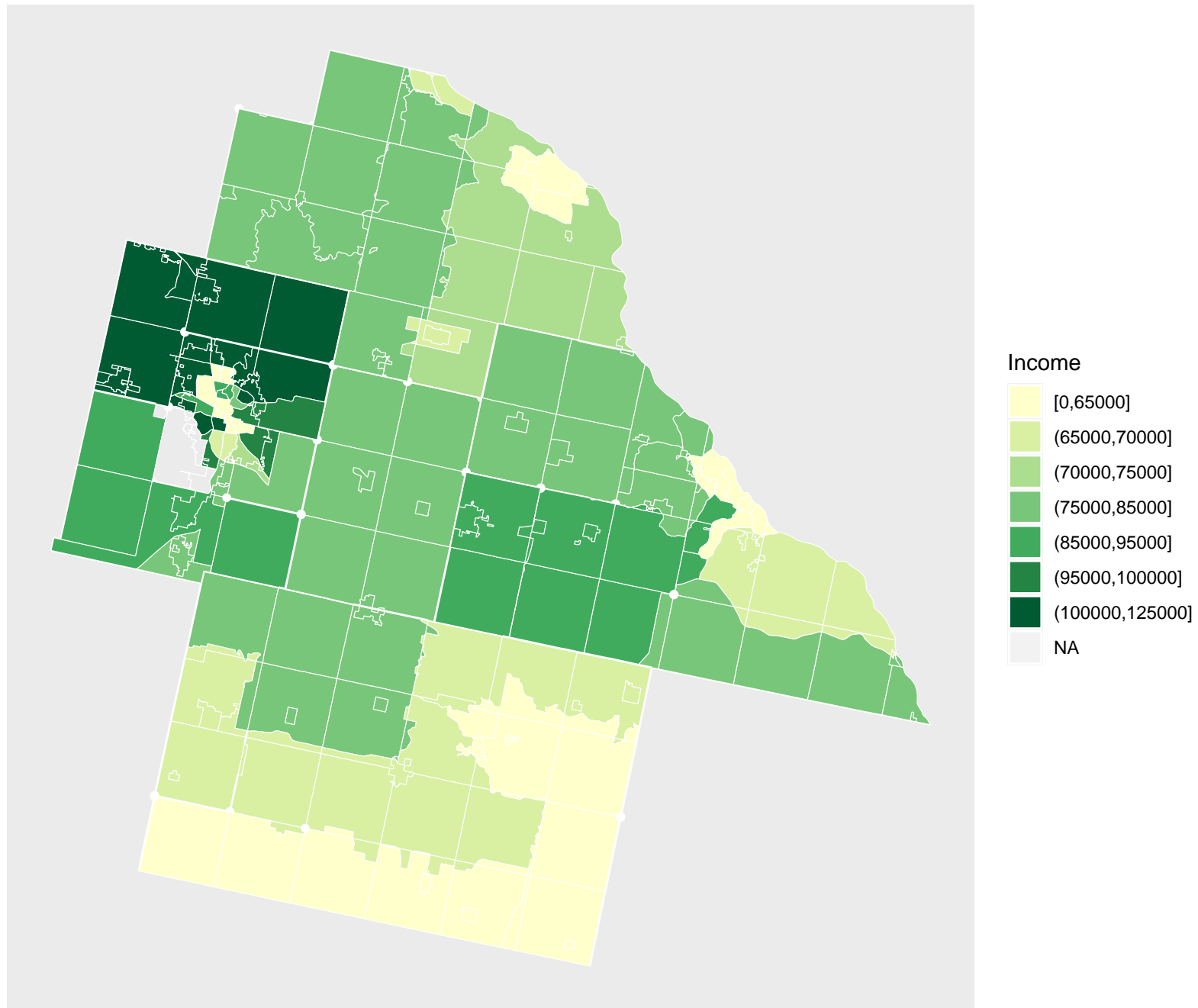
3. Poverty indicators

Poverty level in: Winona Wabasha Olmsted Fillmore County by Township



Data source: American Community Survey.
Website: <https://gisdata.mn.gov/dataset/us-mn-state-metc-society-census-ac>

Median income in: Winona Wabasha Olmsted Fillmore County by Township

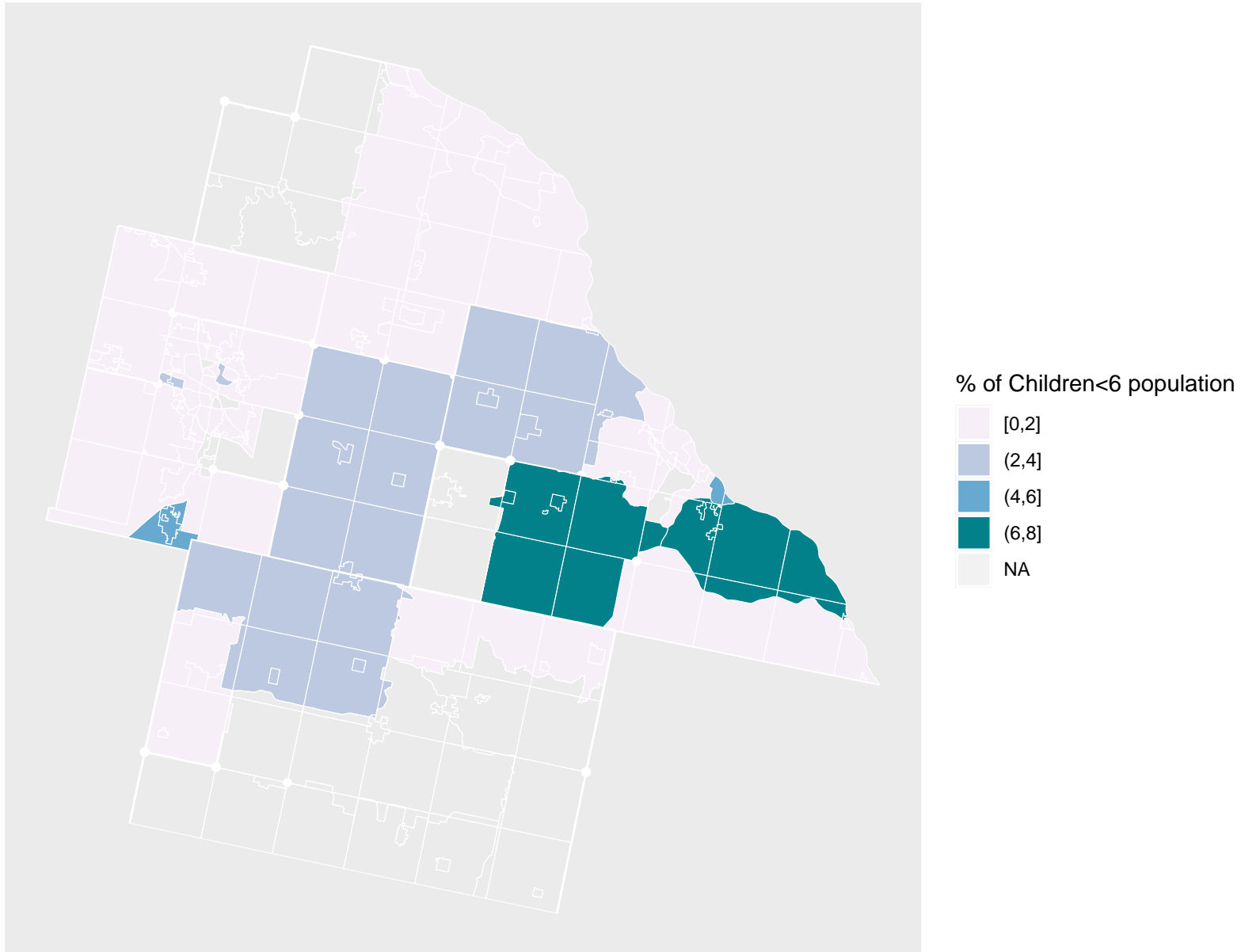


Data source: American Community Survey.
Website: <https://gisdata.mn.gov/dataset/us-mn-state-metc-society-census-ac>

	nitrate_new	ACS_median_income
1	[0,0.025]	87967.24
2	(0.025,0.05]	82046.85
3	(0.05,0.075]	80775.87
4	(0.075,0.1]	74028.38
5	NA	76360.75

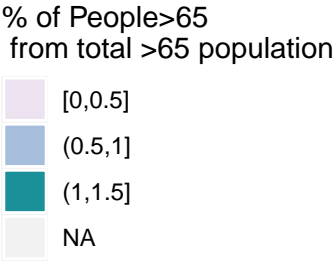
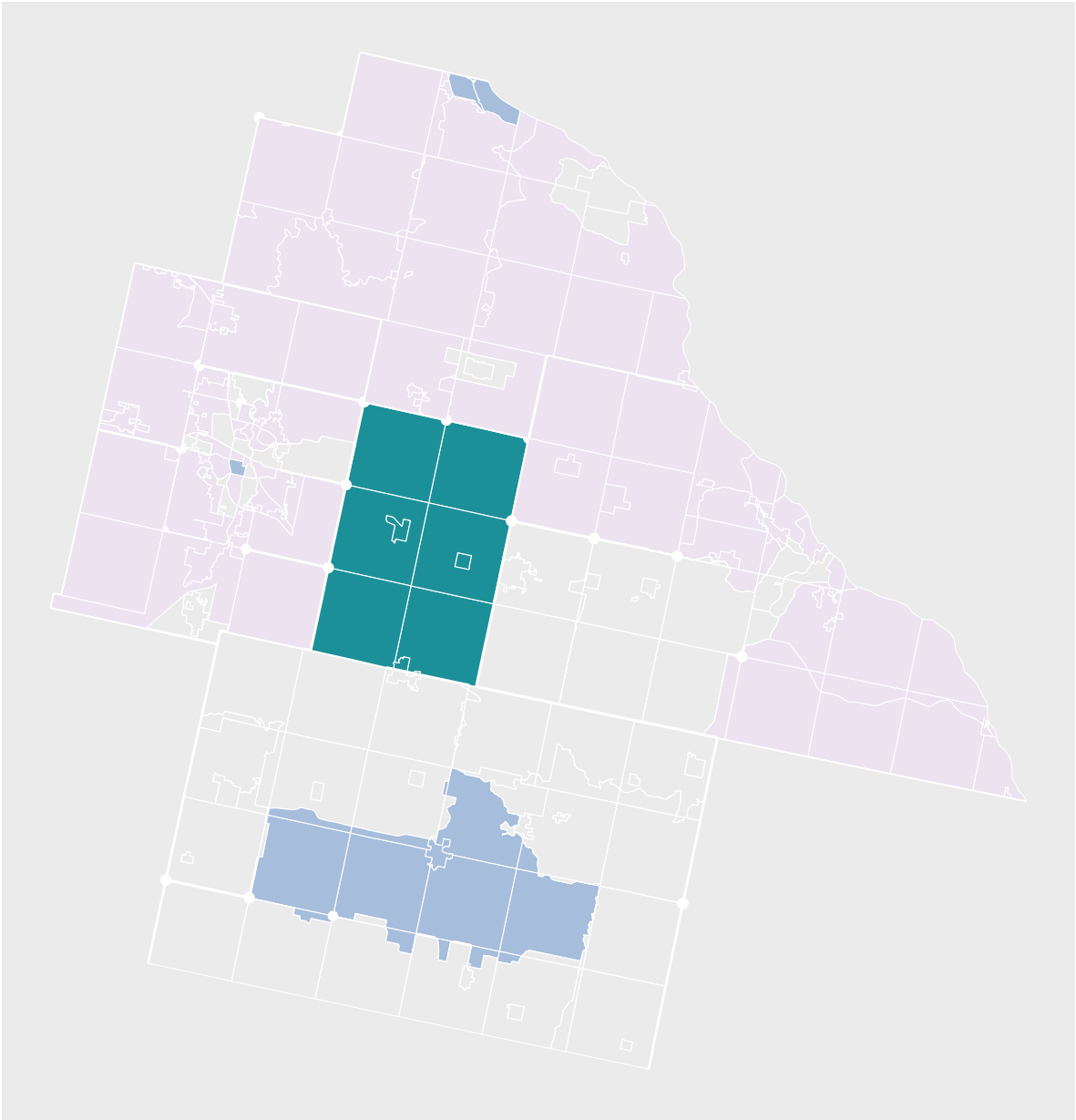
5. Health insurance coverage

Children under 6 with no Health Insurance in: Winona Wabasha Olmsted Fillmore County by Township



Data source: American Community Survey.
Website: <https://gisdata.mn.gov/dataset/us-mn-state-metc-society-census-ac>

People over 65 with no Heath Insurance in: Winona Wabasha Olmsted Fillmore County by Township

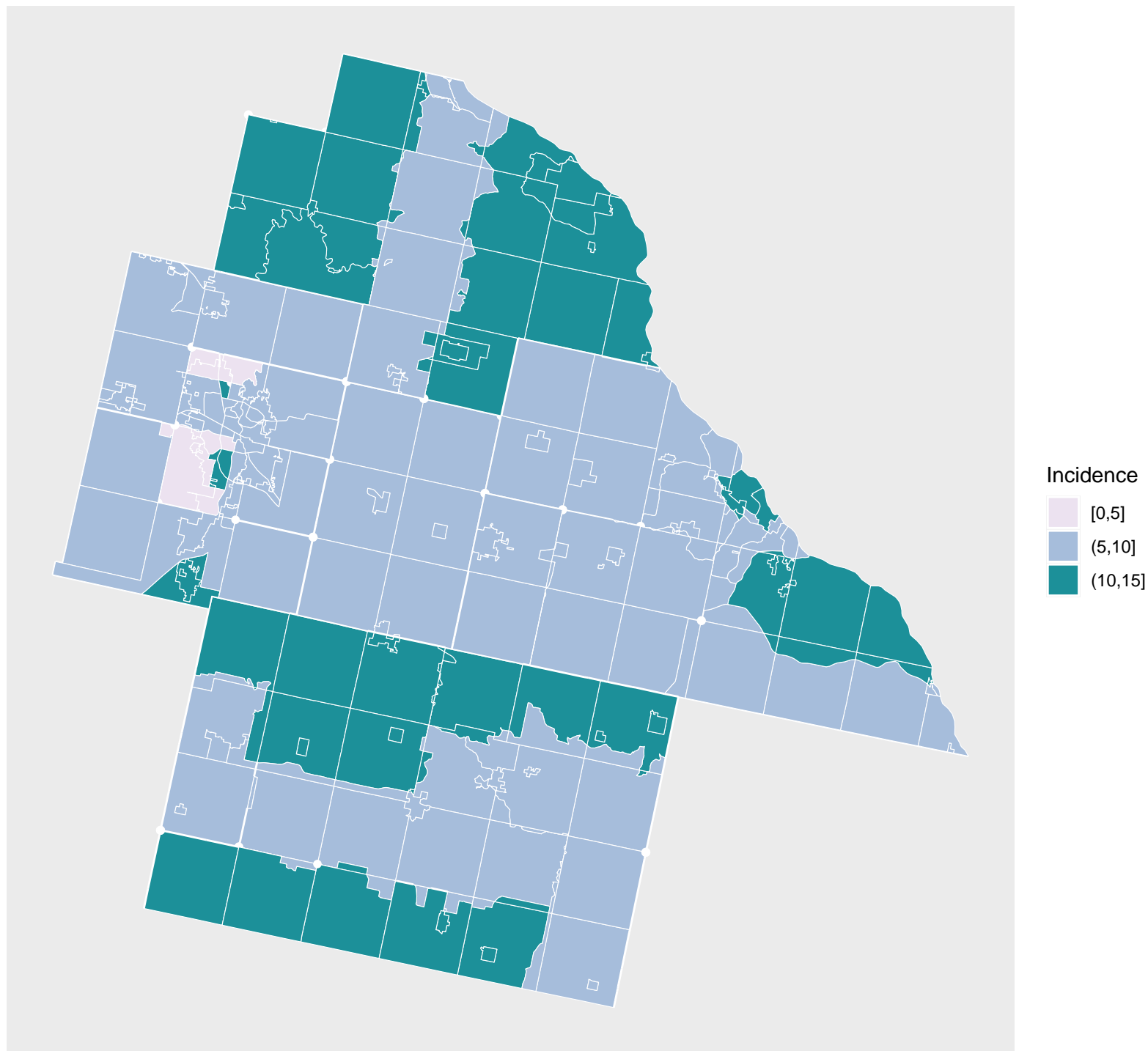


Data source: American Community Survey.
Website: <https://gisdata.mn.gov/dataset/us-mn-state-metc-society-census-ac>

	nitrate_new	child_6_PHIC
1	[0,0.025]	3.136537
2	(0.025,0.05]	5.440000
3	(0.05,0.075]	6.025667
4	(0.075,0.1]	6.346923
5	NA	7.322407

6. Education

% of people with college>1 year in: Winona Wabasha Olmsted Fillmore County by Township

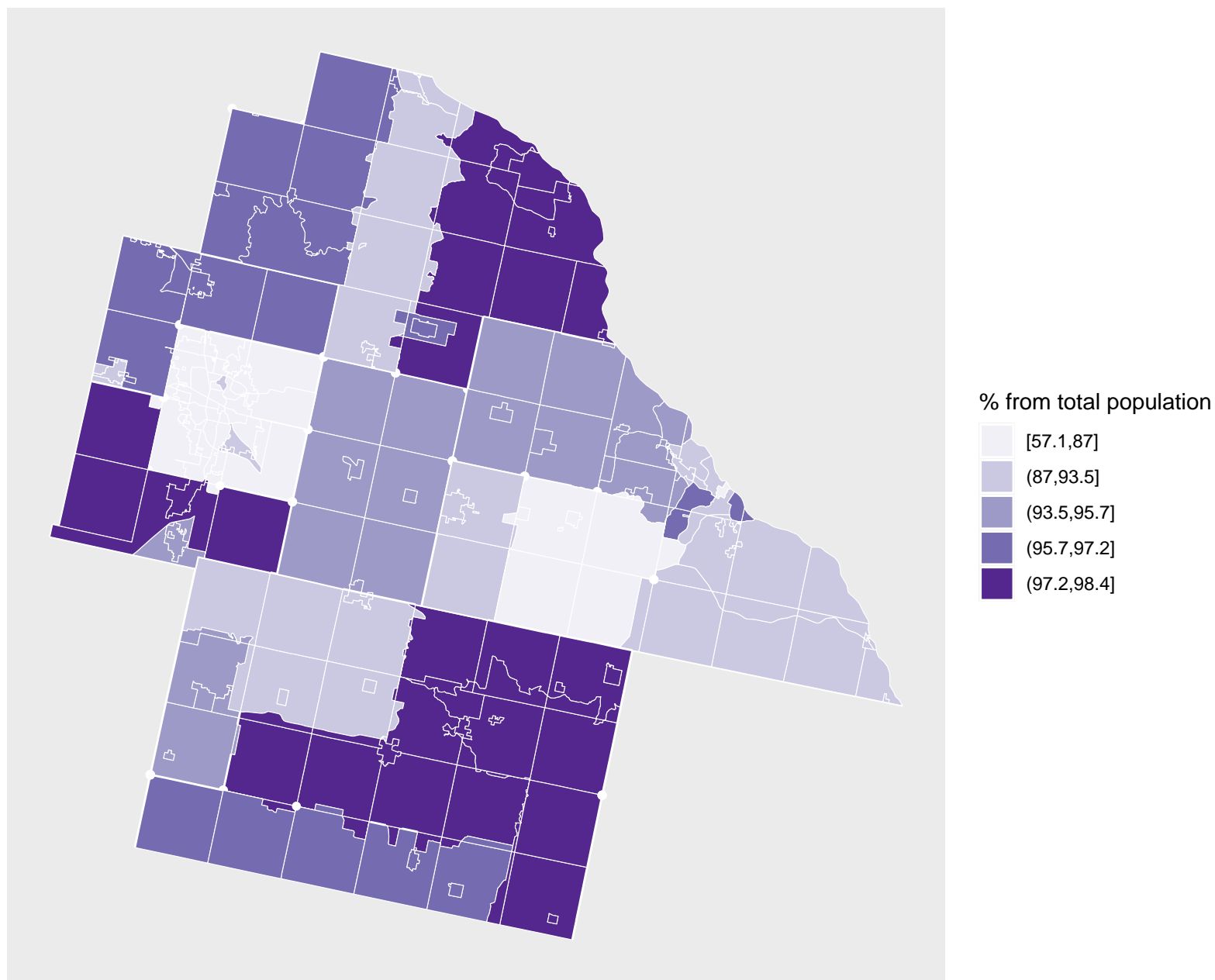


Data source: American Community Survey.
Website: <https://gisdata.mn.gov/dataset/us-mn-state-metc-society-census-ac>

	nitrate_new	educ_perc
1	[0,0.025]	8.295356
2	(0.025,0.05]	8.984450
3	(0.05,0.075]	8.952600
4	(0.075,0.1]	9.398385
5	NA	9.214667

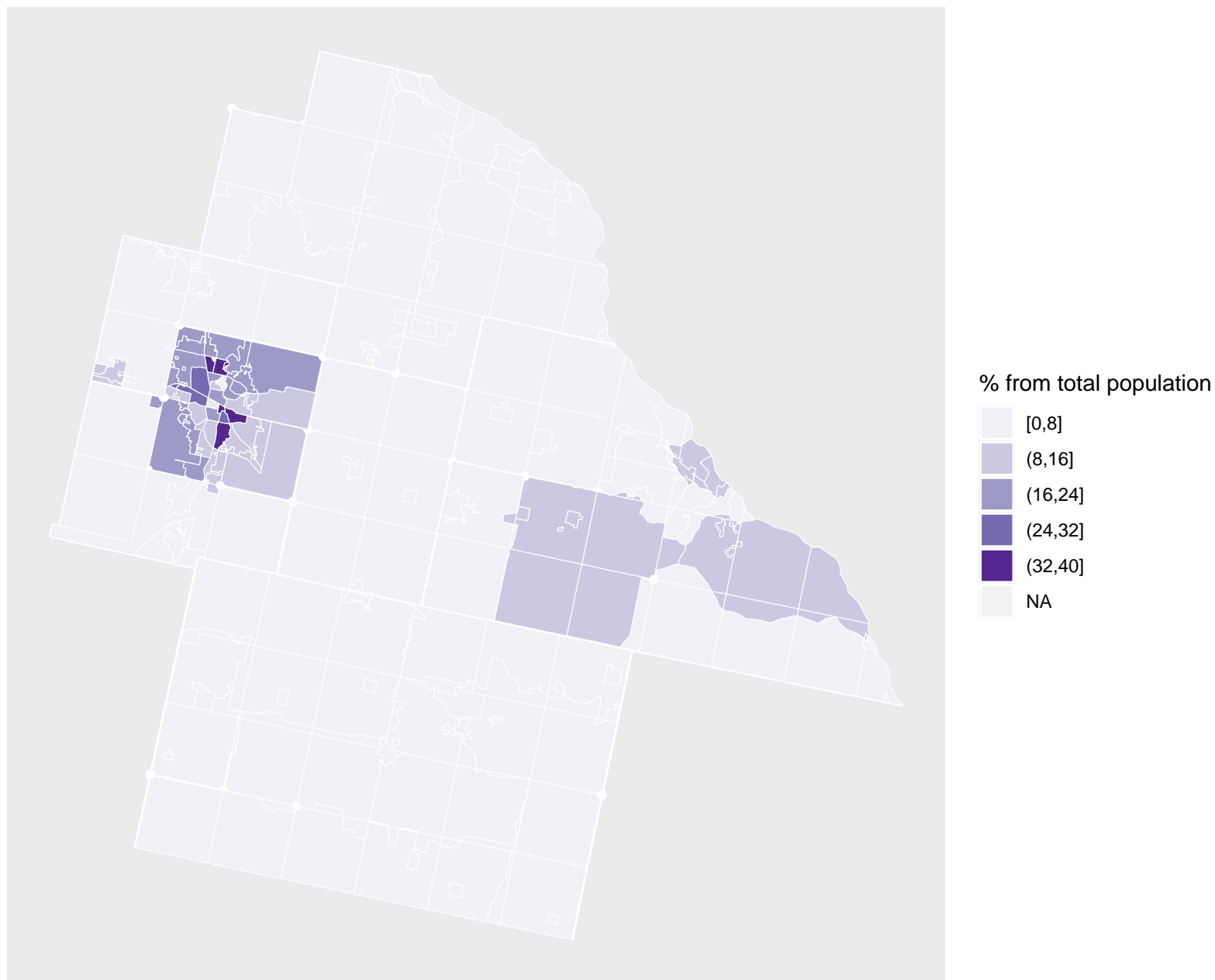
7. Race indicators

Proportion of white people in: Winona Wabasha Olmsted Fillmore County by Township



Data source: American Community Survey.
Website: <https://gisdata.mn.gov/dataset/us-mn-state-metc-society-census-ac>

Proportion of non-white people in: Winona Wabasha Olmsted Fillmore County by Township



Data source: American Community Survey.
Website: <https://gisdata.mn.gov/dataset/us-mn-state-metc-society-census-ac>