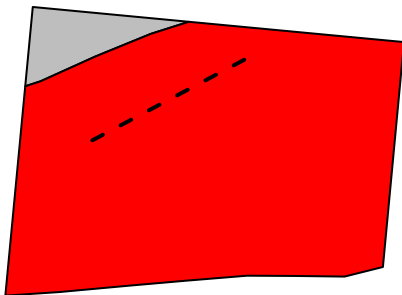
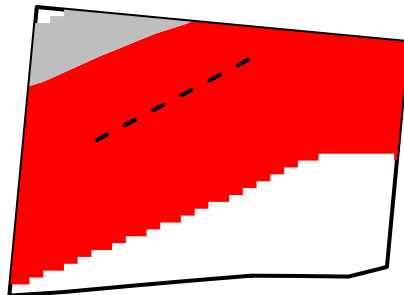


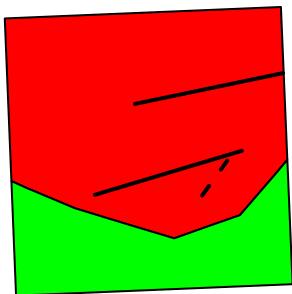
Historical Design: 118-46



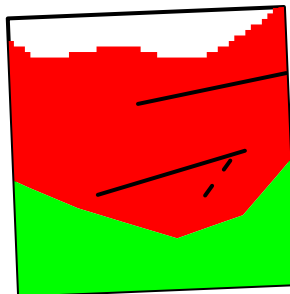
Grid ID: 118-46, Station ID: 24572



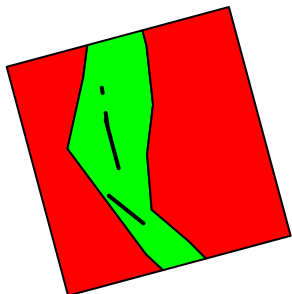
Historical Design: 227-113



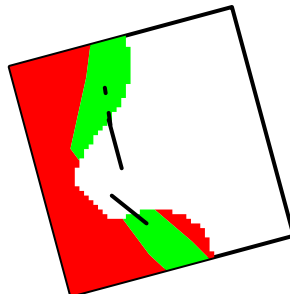
Grid ID: 227-113, Station ID: 35135



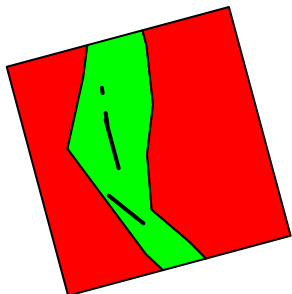
Historical Design: 405-123



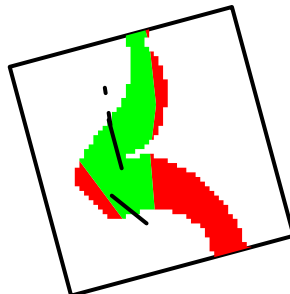
Grid ID: 405-123, Station ID: 43543



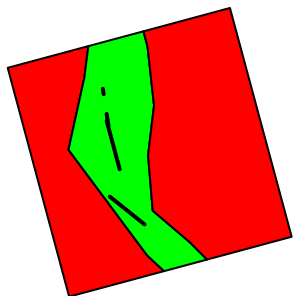
Historical Design: 405-123



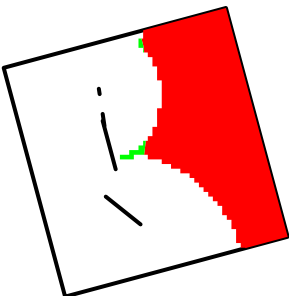
Grid ID: 405-123, Station ID: 43544



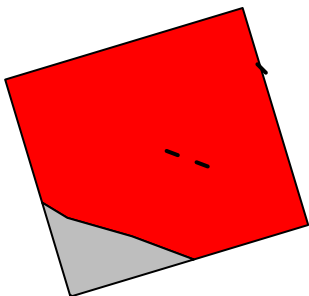
Historical Design: 405-123



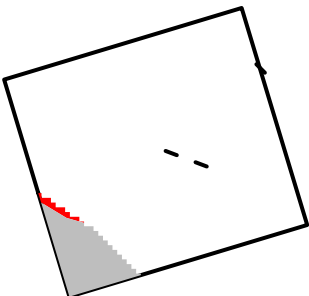
Grid ID: 405-123, Station ID: 43545



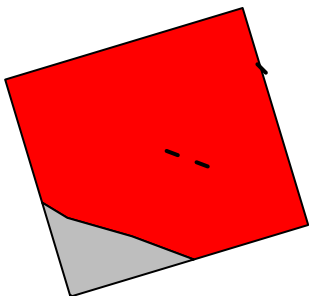
Historical Design: 429-71



Grid ID: 429-71, Station ID: 44679



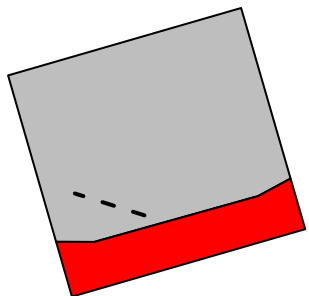
Historical Design: 429-71



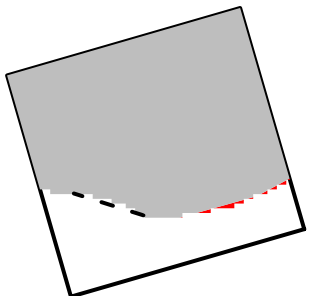
Grid ID: 429-71, Station ID: 44680



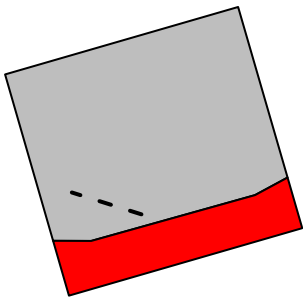
Historical Design: 420-88



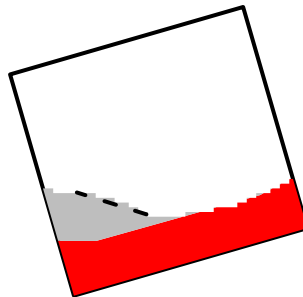
Grid ID: 420-88, Station ID: 44231



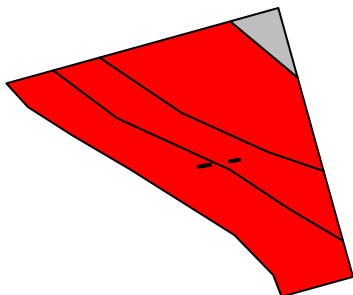
Historical Design: 420–88



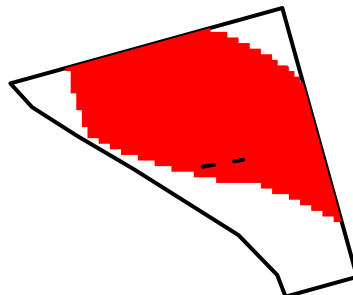
Grid ID: 420–88, Station ID: 44232



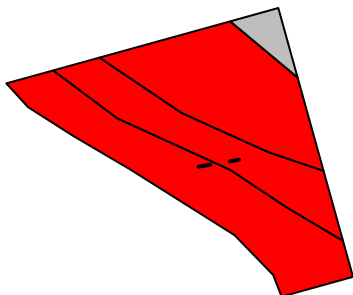
Historical Design: 411–106



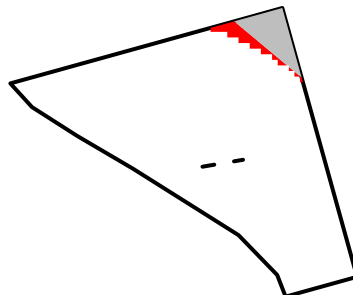
Grid ID: 411–106, Station ID: 43756



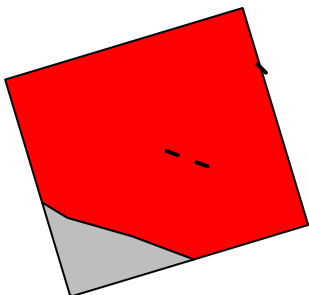
Historical Design: 411–106



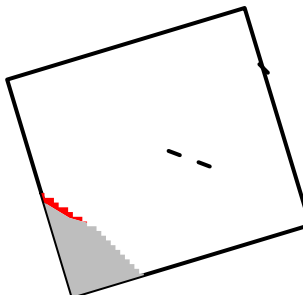
Grid ID: 411–106, Station ID: 43757



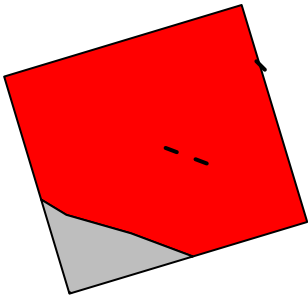
Historical Design: 429–71



Grid ID: 429–71, Station ID: 44679



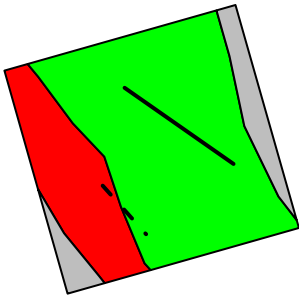
Historical Design: 429-71



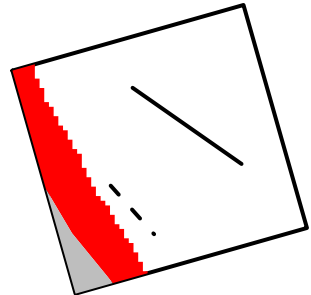
Grid ID: 429-71, Station ID: 44680



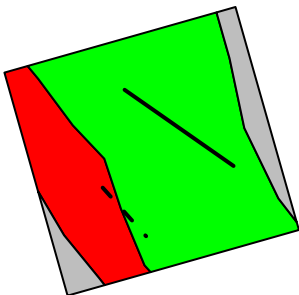
Historical Design: 416-97



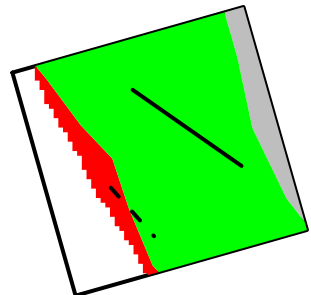
Grid ID: 416-97, Station ID: 43990



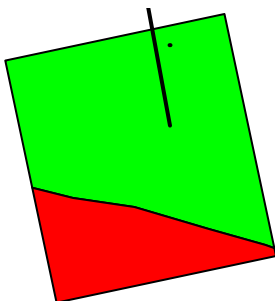
Historical Design: 416-97



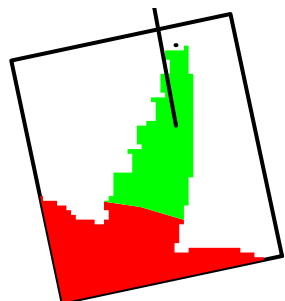
Grid ID: 416-97, Station ID: 43991



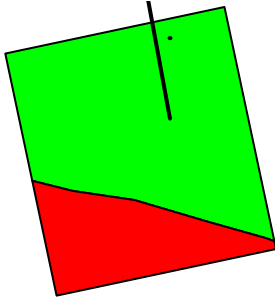
Historical Design: 362-147



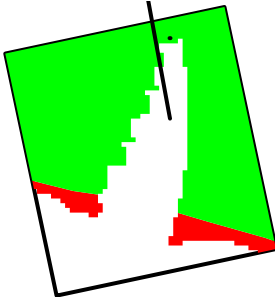
Grid ID: 362-147, Station ID: 41918



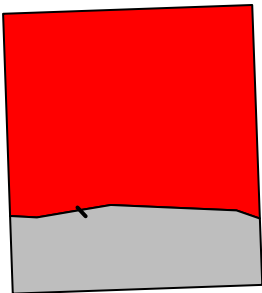
Historical Design: 362-147



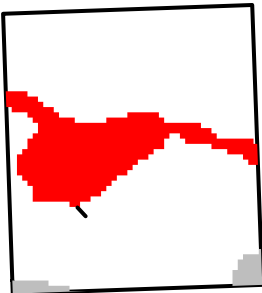
Grid ID: 362-147, Station ID: 41919



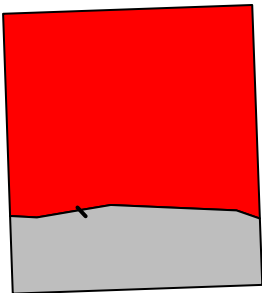
Historical Design: 222-155



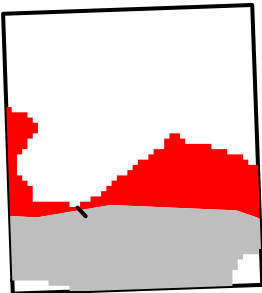
Grid ID: 222-155, Station ID: 34610




Historical Design: 222-155




Grid ID: 222-155, Station ID: 34614



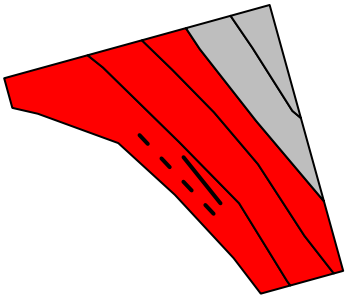
Historical Design: 382-150



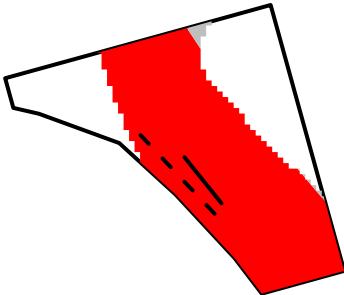
Grid ID: 382-150, Station ID: 42846



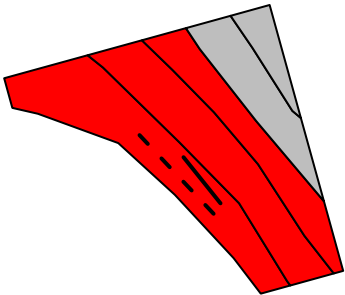
Historical Design: 410–110



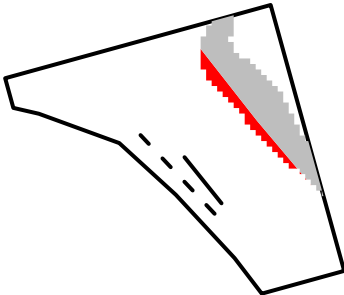
Grid ID: 410–110, Station ID: 43721



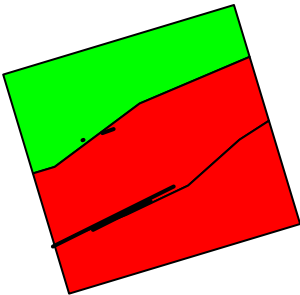
Historical Design: 410–110



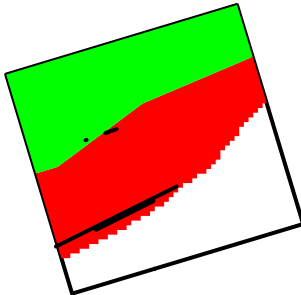
Grid ID: 410–110, Station ID: 43722



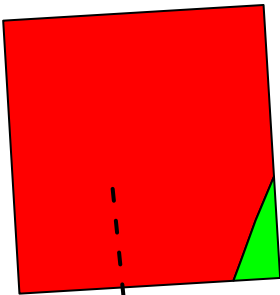
Historical Design: 429–88



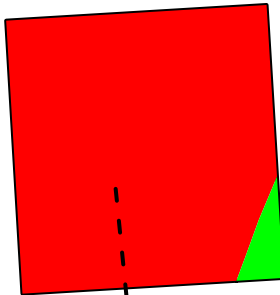
Grid ID: 429–88, Station ID: 44709



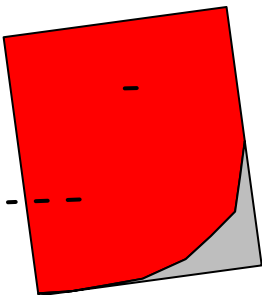
Historical Design: 242–128



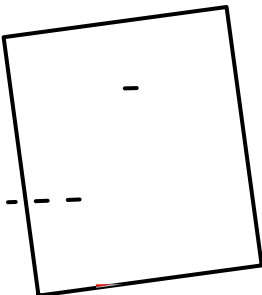
Grid ID: 242–128, Station ID: 36643



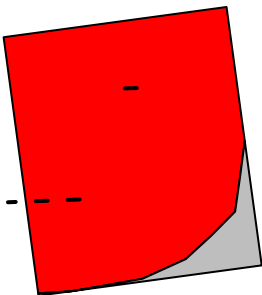
Historical Design: 302-164



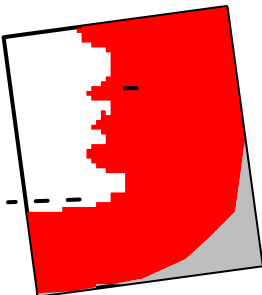
Grid ID: 302-164, Station ID: 40023



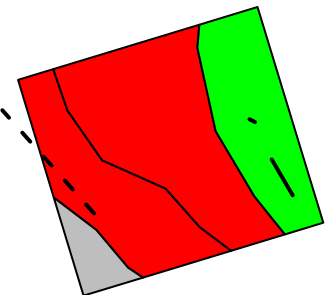
Historical Design: 302-164



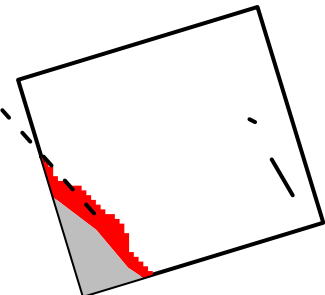
Grid ID: 302-164, Station ID: 40024



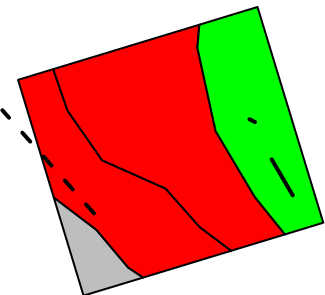
Historical Design: 431-65



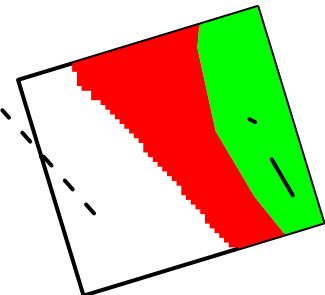
Grid ID: 431-65, Station ID: 44798



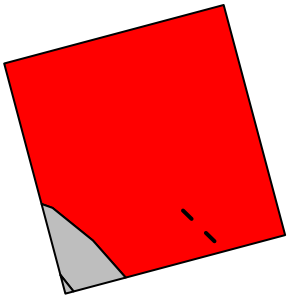
Historical Design: 431-65



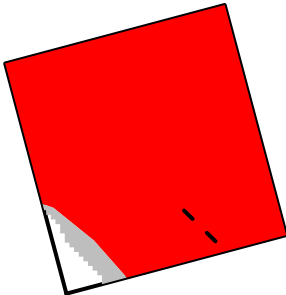
Grid ID: 431-65, Station ID: 44800



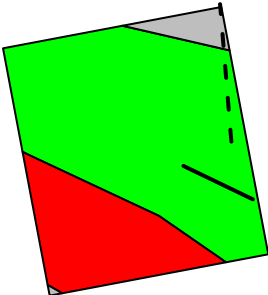
Historical Design: 403-128



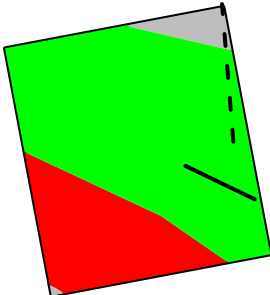
Grid ID: 403-128, Station ID: 43475



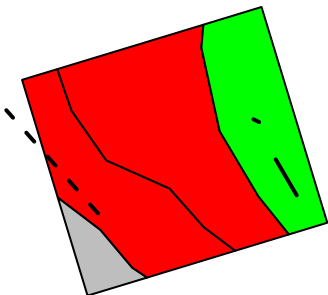
Historical Design: 344-156



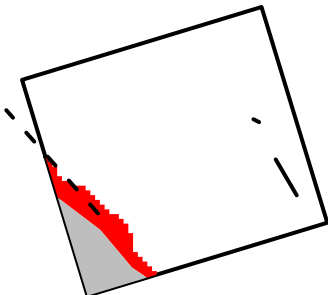
Grid ID: 344-156, Station ID: 41242



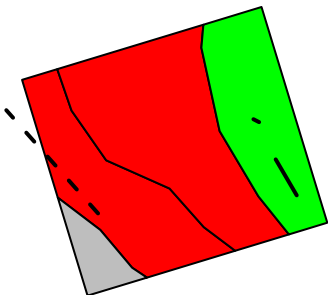
Historical Design: 431-65



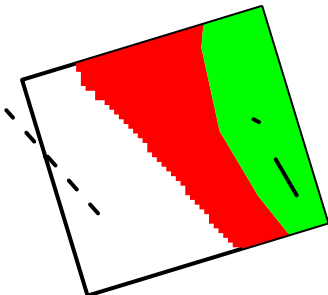
Grid ID: 431-65, Station ID: 44798



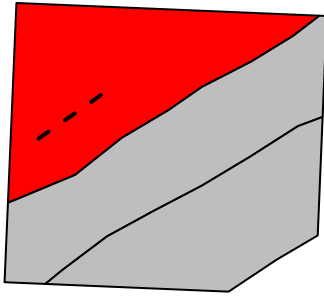
Historical Design: 431-65



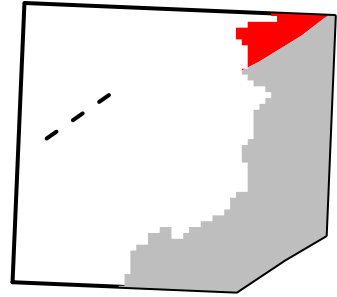
Grid ID: 431-65, Station ID: 44800



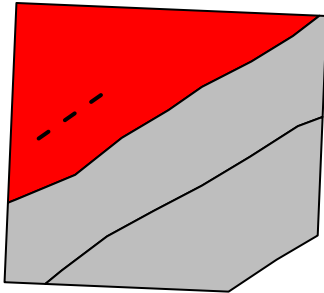
Historical Design: 160–67



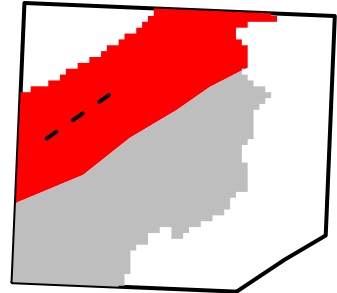
Grid ID: 160–67, Station ID: 27397



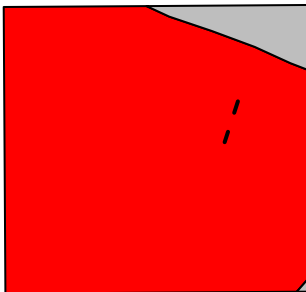
Historical Design: 160–67



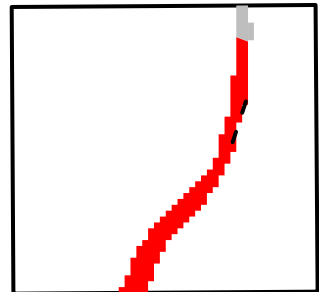
Grid ID: 160–67, Station ID: 27398



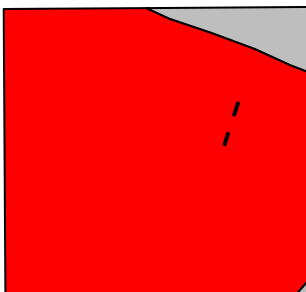
Historical Design: 199–88



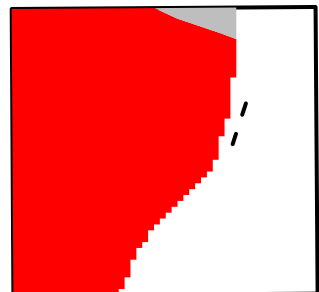
Grid ID: 199–88, Station ID: 31061



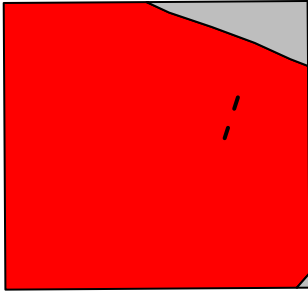
Historical Design: 199–88



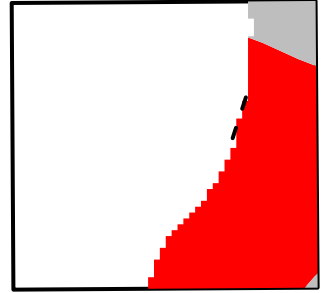
Grid ID: 199–88, Station ID: 31062



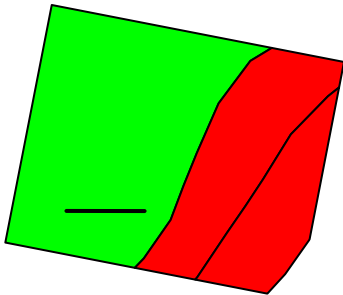
Historical Design: 199–88



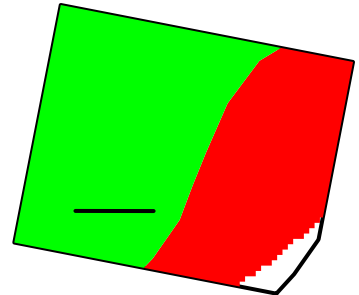
Grid ID: 199–88, Station ID: 31063



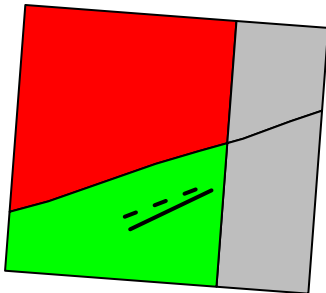
Historical Design: 39–20



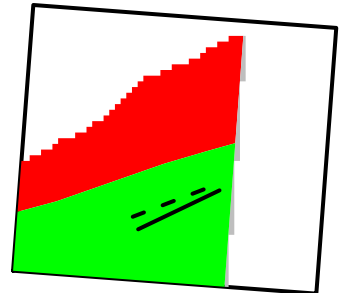
Grid ID: 39–20, Station ID: 43059



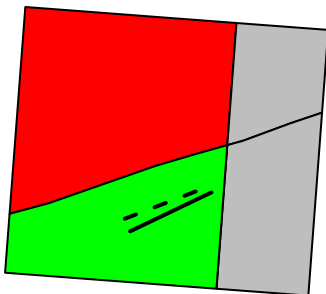
Historical Design: 133–53



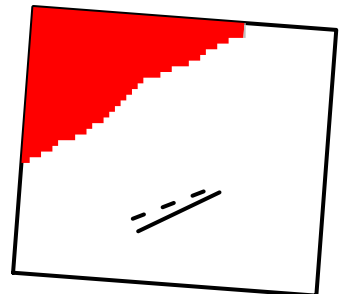
Grid ID: 133–53, Station ID: 25516



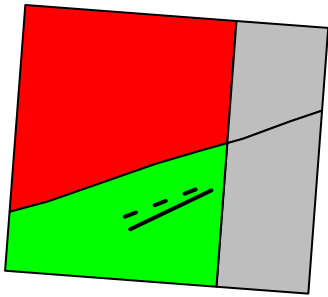
Historical Design: 133–53



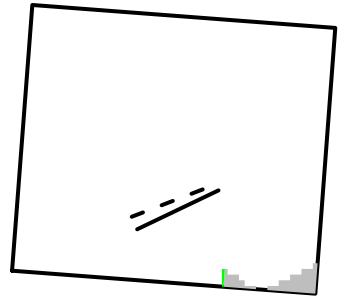
Grid ID: 133–53, Station ID: 25517



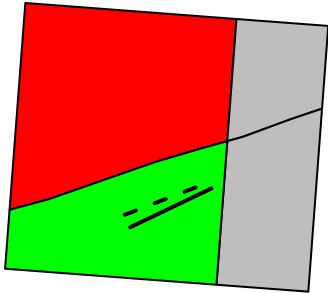
Historical Design: 133-53



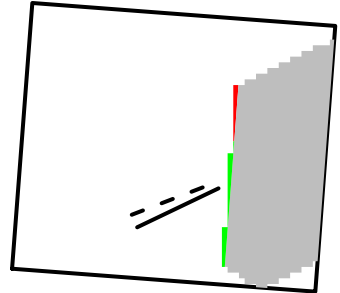
Grid ID: 133-53, Station ID: 25518



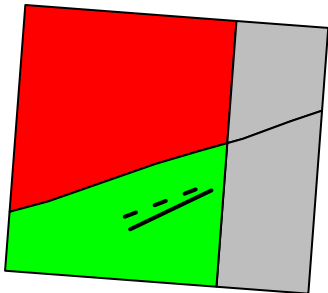
Historical Design: 133-53



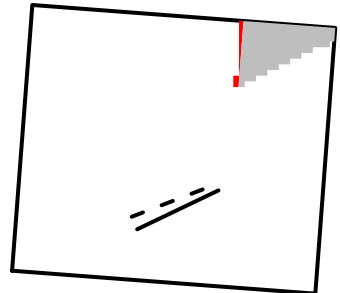
Grid ID: 133-53, Station ID: 25519



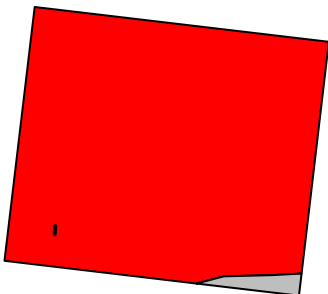
Historical Design: 133-53



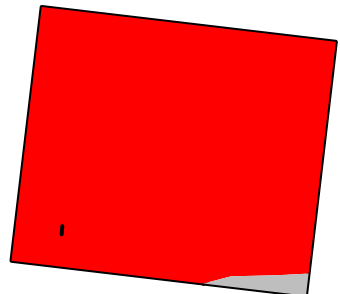
Grid ID: 133-53, Station ID: 25520



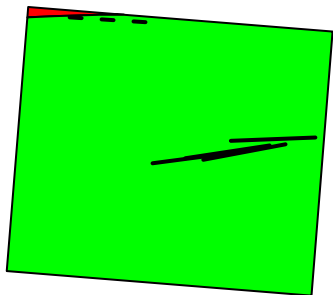
Historical Design: 99-45



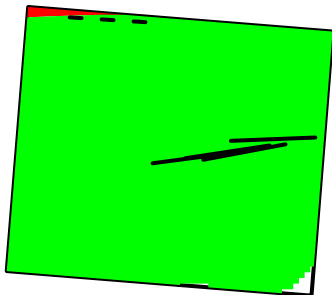
Grid ID: 99-45, Station ID: 47826



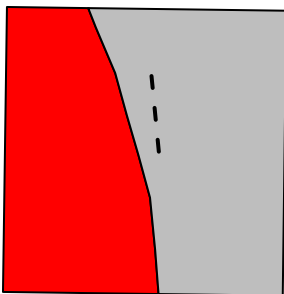
Historical Design: 129-51



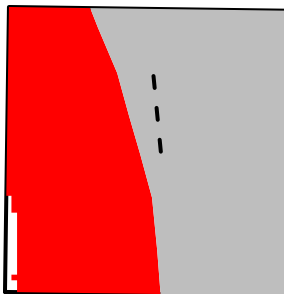
Grid ID: 129-51, Station ID: 25288



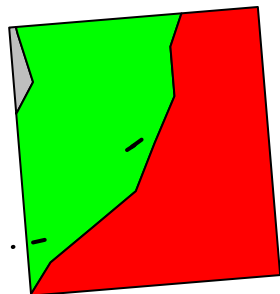
Historical Design: 183-117



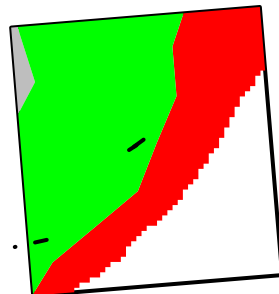
Grid ID: 183-117, Station ID: 29359



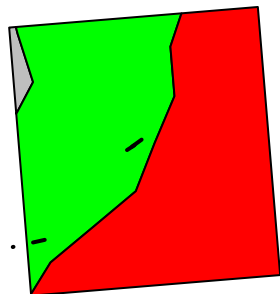
Historical Design: 260-138



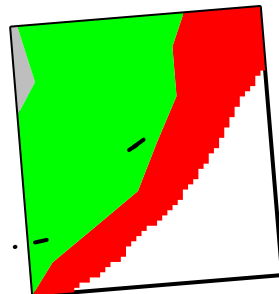
Grid ID: 260-138, Station ID: 38159



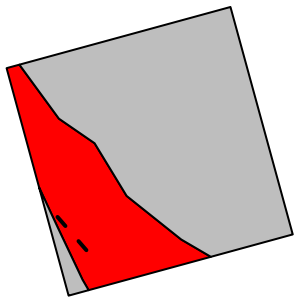
Historical Design: 260-138



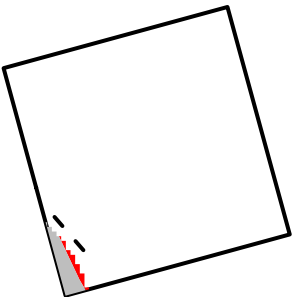
Grid ID: 260-138, Station ID: 38159



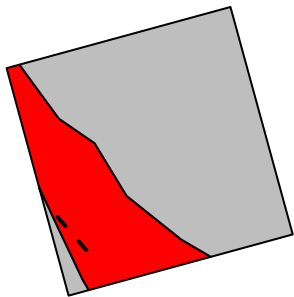
Historical Design: 408-118



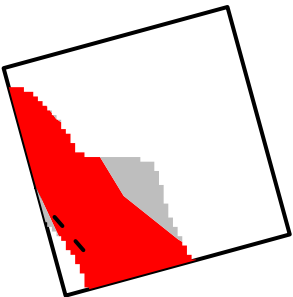
Grid ID: 408-118, Station ID: 43636



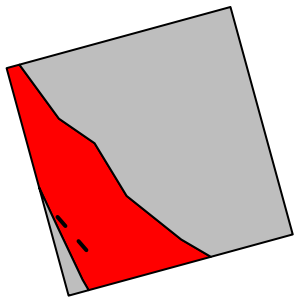
Historical Design: 408-118



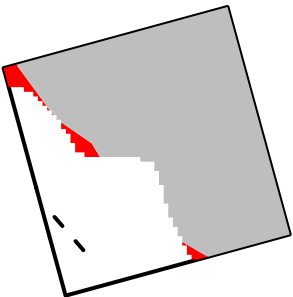
Grid ID: 408-118, Station ID: 43637



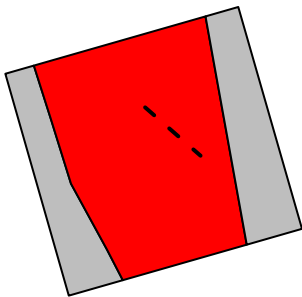
Historical Design: 408-118



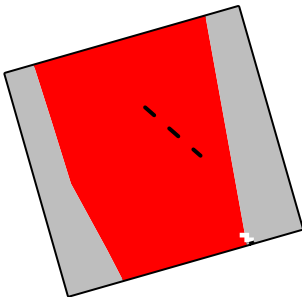
Grid ID: 408-118, Station ID: 43638



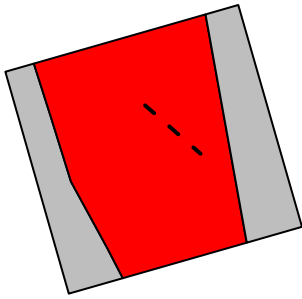
Historical Design: 418-89



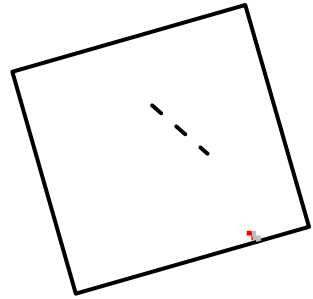
Grid ID: 418-89, Station ID: 44087



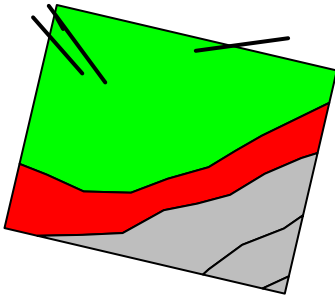
Historical Design: 418-89




Grid ID: 418-89, Station ID: 44088



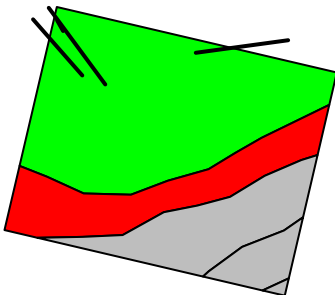
Historical Design: 9-7



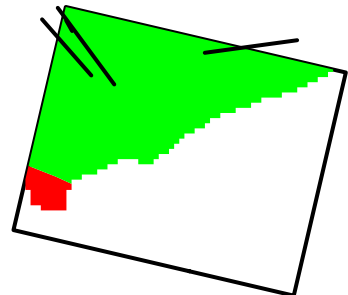
Grid ID: 9-7, Station ID: 47441



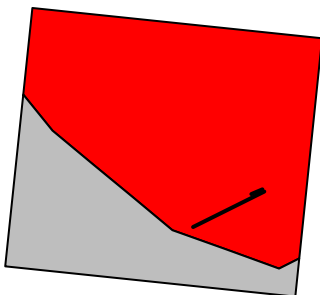
Historical Design: 9-7




Grid ID: 9-7, Station ID: 47442



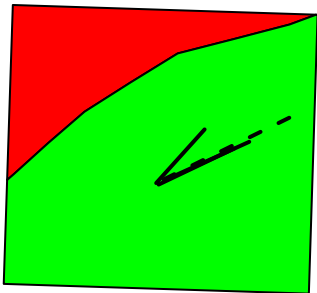
Historical Design: 110-60



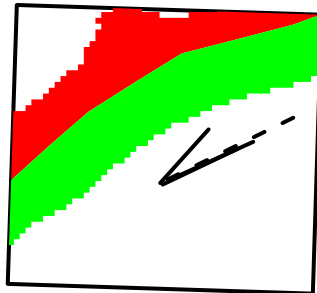
Grid ID: 110-60, Station ID: 24174



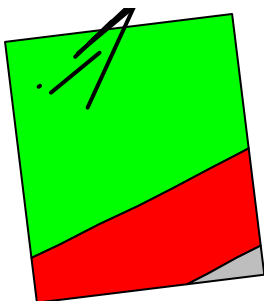
Historical Design: 168-72



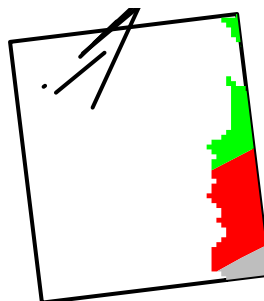
Grid ID: 168-72, Station ID: 28066



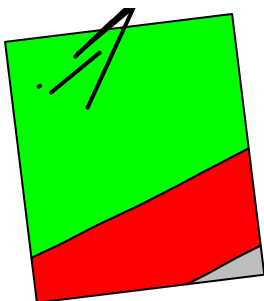
Historical Design: 292-163



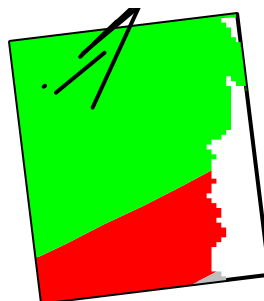
Grid ID: 292-163, Station ID: 39634



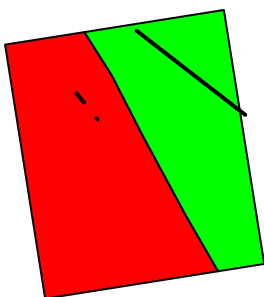
Historical Design: 292-163



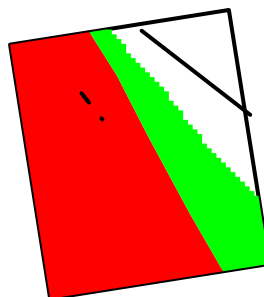
Grid ID: 292-163, Station ID: 39635



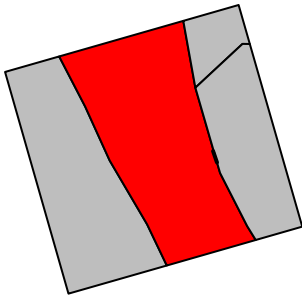
Historical Design: 320-167



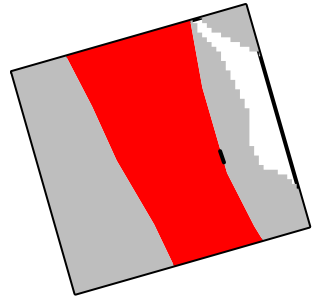
Grid ID: 320-167, Station ID: 40573




Historical Design: 418–88




Grid ID: 418–88, Station ID: 44085




Historical Design: 240–136



Grid ID: 240–136, Station ID: 36486



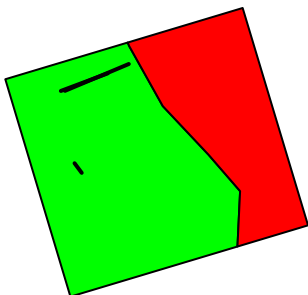
Historical Design: 240–136



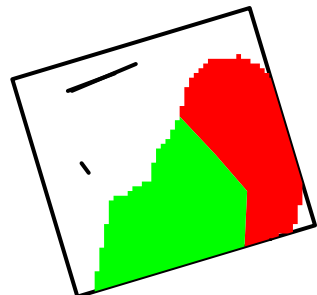
Grid ID: 240–136, Station ID: 36487



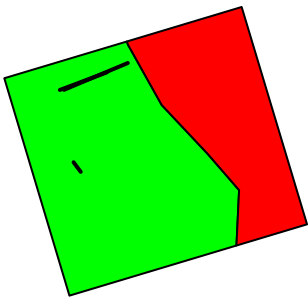
Historical Design: 428–75



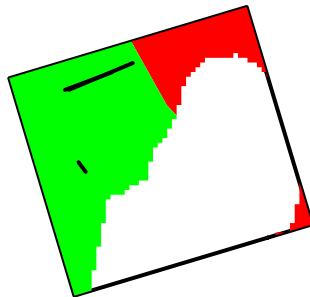
Grid ID: 428–75, Station ID: 44634



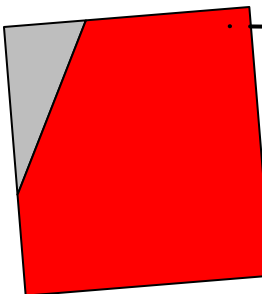
Historical Design: 428-75




Grid ID: 428-75, Station ID: 44635



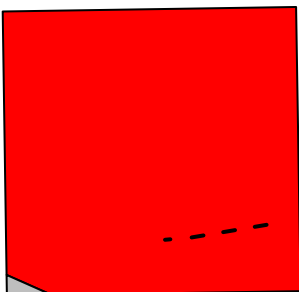
Historical Design: 259-144



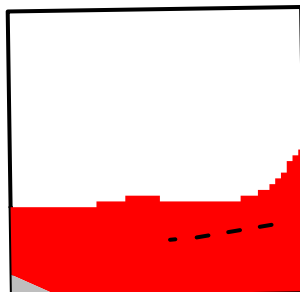
Grid ID: 259-144, Station ID: 38075



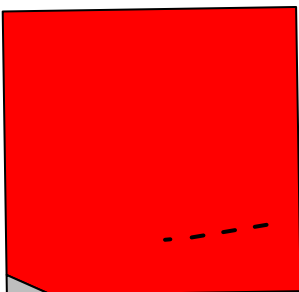
Historical Design: 206-96



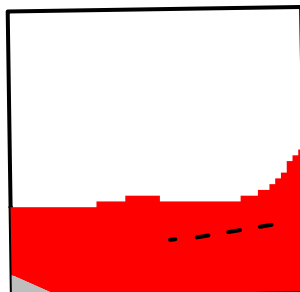
Grid ID: 206-96, Station ID: 32114



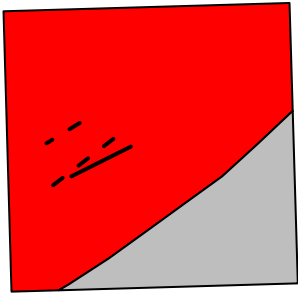
Historical Design: 206-96



Grid ID: 206-96, Station ID: 32114



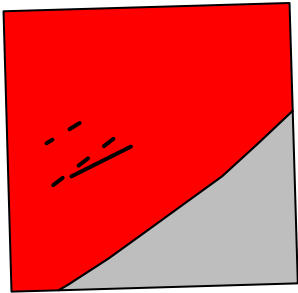
Historical Design: 217-101




Grid ID: 217-101, Station ID: 33690



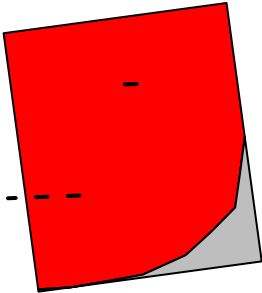
Historical Design: 217-101



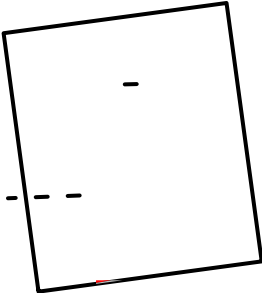
Grid ID: 217-101, Station ID: 33691



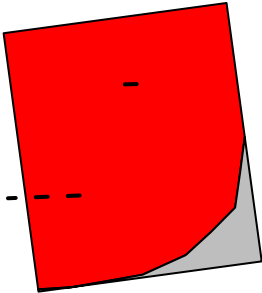
Historical Design: 302-164



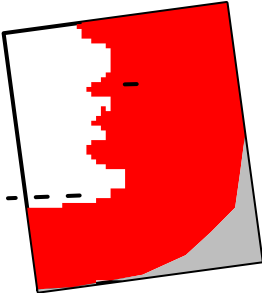
Grid ID: 302-164, Station ID: 40023



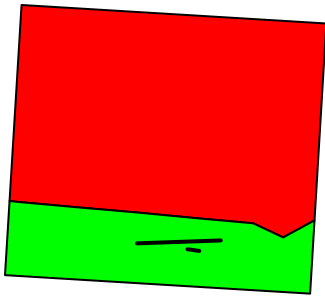
Historical Design: 302-164



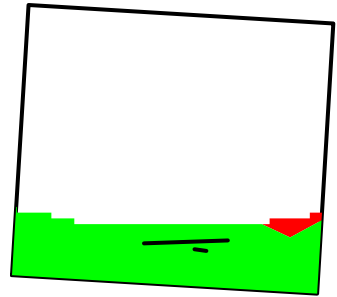
Grid ID: 302-164, Station ID: 40024



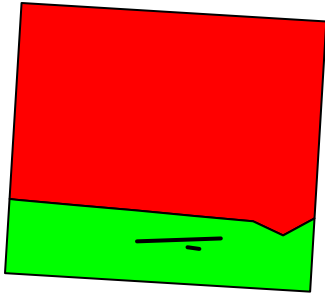
Historical Design: 145-58



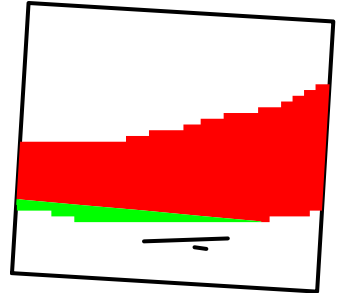
Grid ID: 145-58, Station ID: 26311



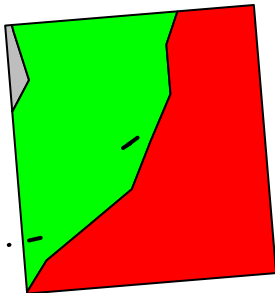
Historical Design: 145-58



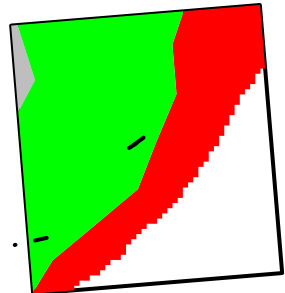
Grid ID: 145-58, Station ID: 26312



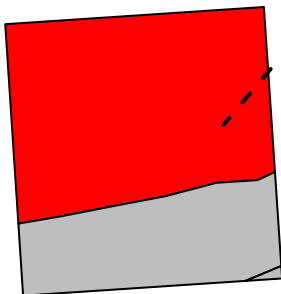
Historical Design: 260-138



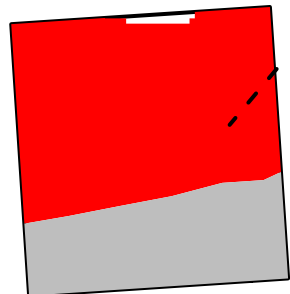
Grid ID: 260-138, Station ID: 38159



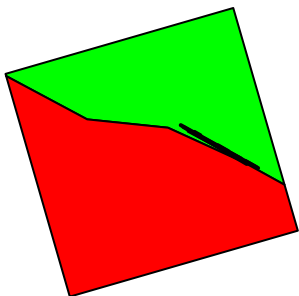
Historical Design: 247-130



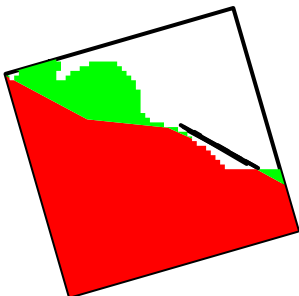
Grid ID: 247-130, Station ID: 37068



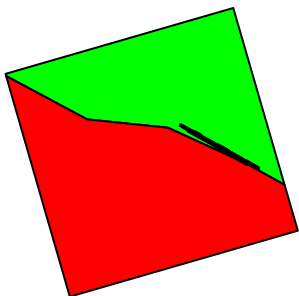
Historical Design: 420-100



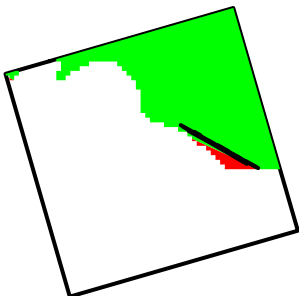
Grid ID: 420-100, Station ID: 44193



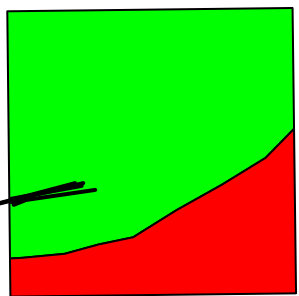
Historical Design: 420-100



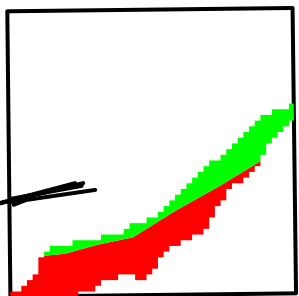
Grid ID: 420-100, Station ID: 44194



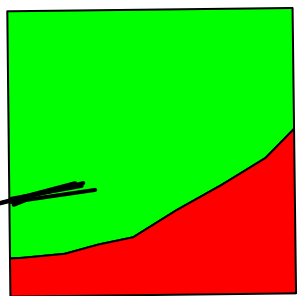
Historical Design: 203-109



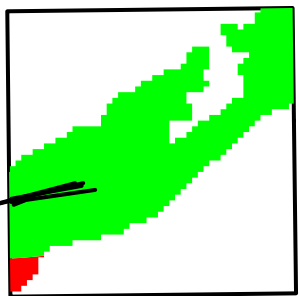
Grid ID: 203-109, Station ID: 31600



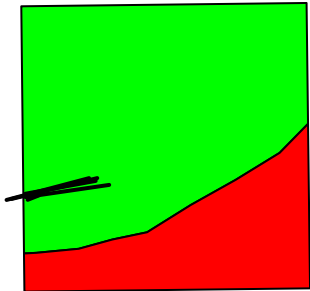
Historical Design: 203-109



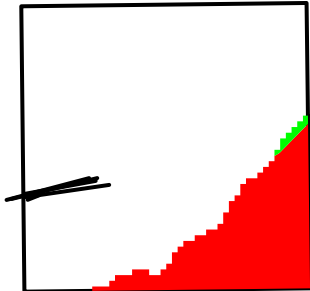
Grid ID: 203-109, Station ID: 31601



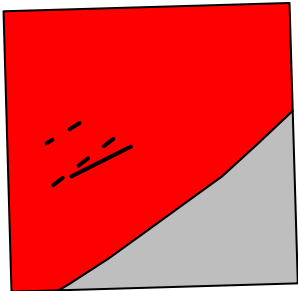
Historical Design: 203-109



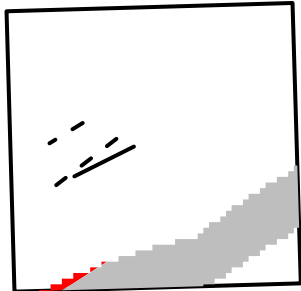
Grid ID: 203-109, Station ID: 31604



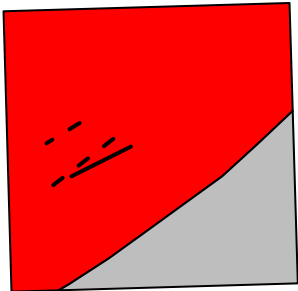
Historical Design: 217-101




Grid ID: 217-101, Station ID: 33690



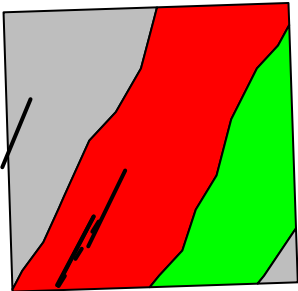
Historical Design: 217-101



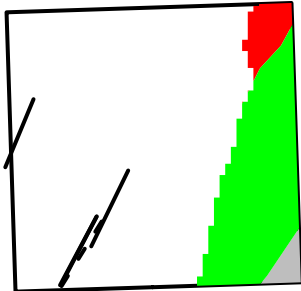
Grid ID: 217-101, Station ID: 33691



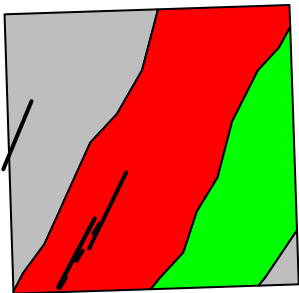
Historical Design: 220-101



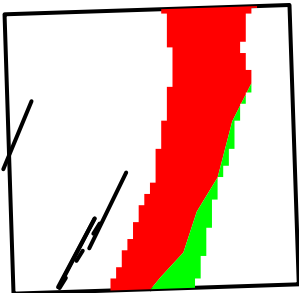
Grid ID: 220-101, Station ID: 34221



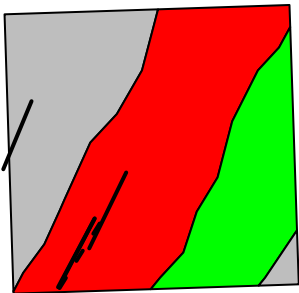
Historical Design: 220-101



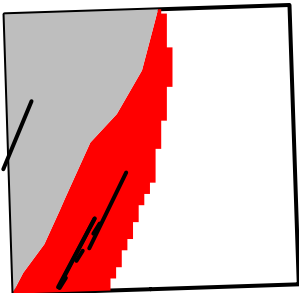
Grid ID: 220-101, Station ID: 34222



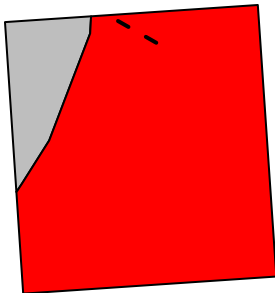
Historical Design: 220-101



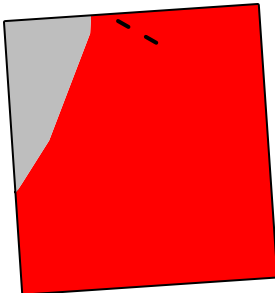
Grid ID: 220-101, Station ID: 34223



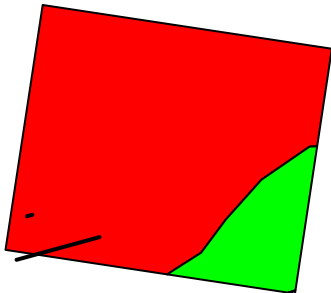
Historical Design: 248-137




Grid ID: 248-137, Station ID: 37169



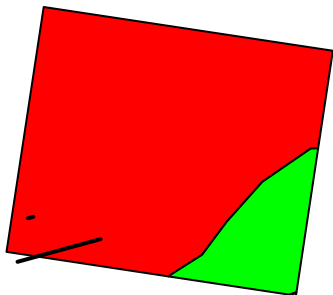
Historical Design: 73-37



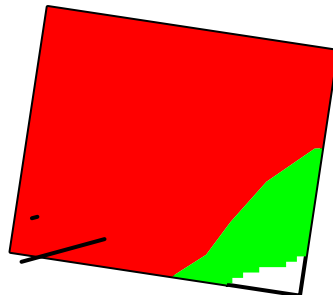
Grid ID: 73-37, Station ID: 46792



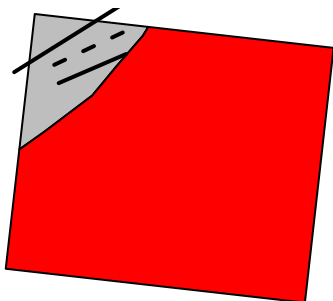
Historical Design: 73-37



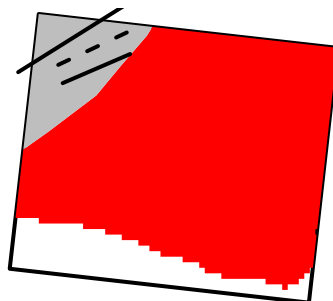
Grid ID: 73-37, Station ID: 46793



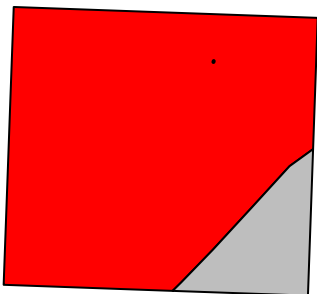
Historical Design: 103-43



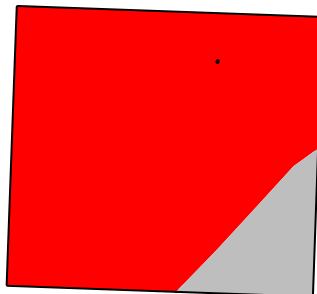
Grid ID: 103-43, Station ID: 23779



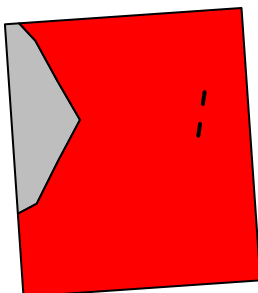
Historical Design: 165-71



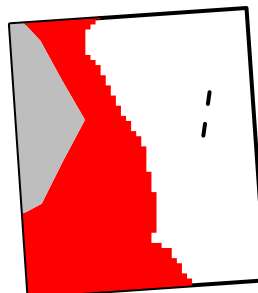
Grid ID: 165-71, Station ID: 27809



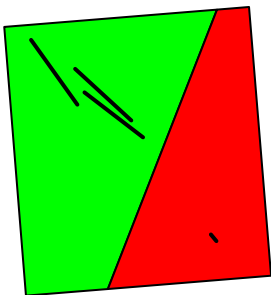
Historical Design: 249-162



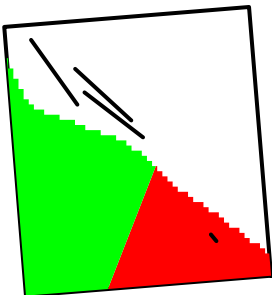
Grid ID: 249-162, Station ID: 37295



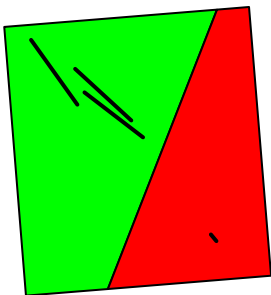
Historical Design: 259-145



Grid ID: 259-145, Station ID: 38077



Historical Design: 259-145



Grid ID: 259-145, Station ID: 38078

