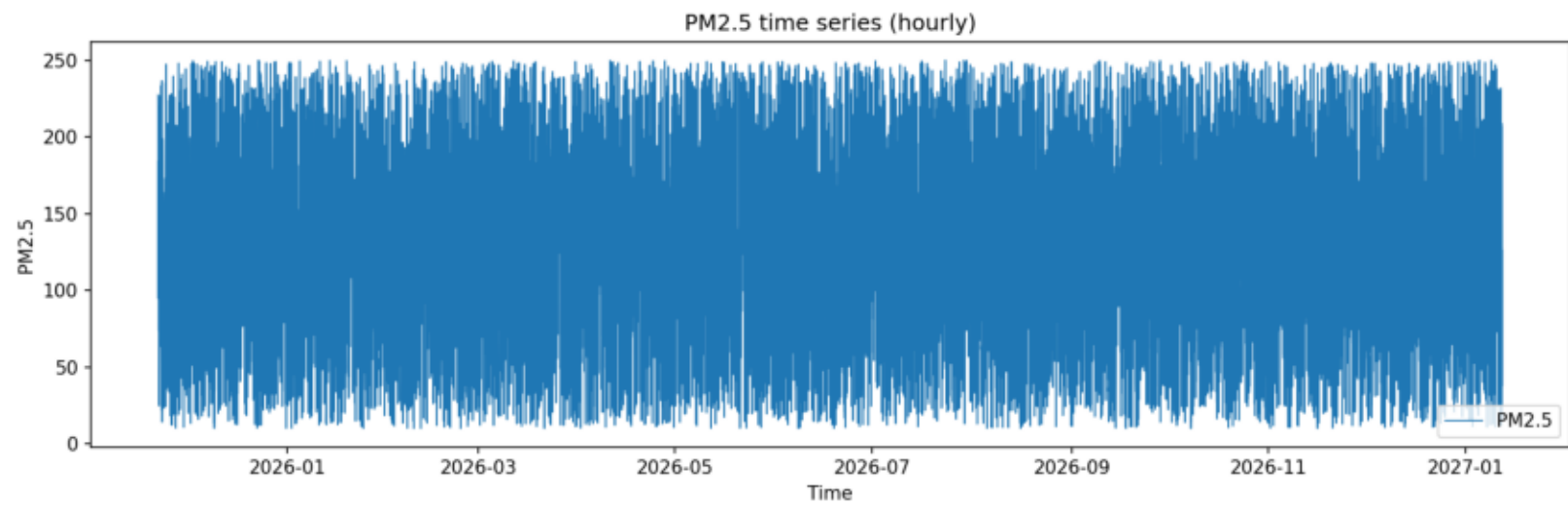
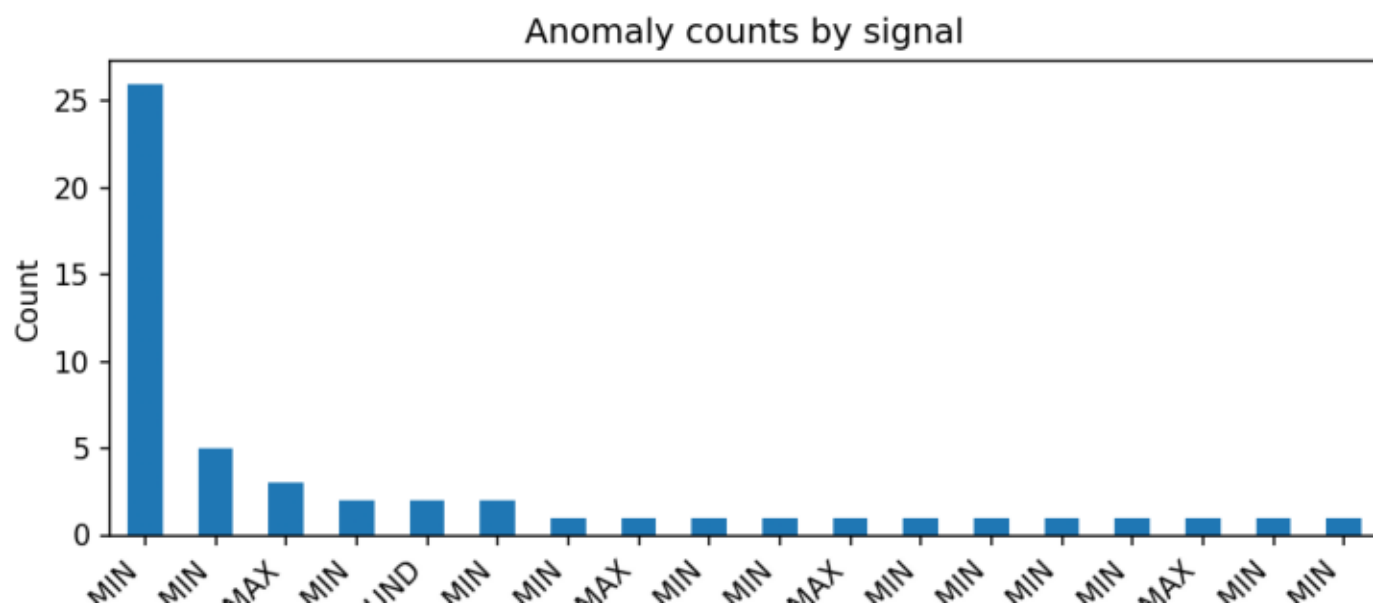
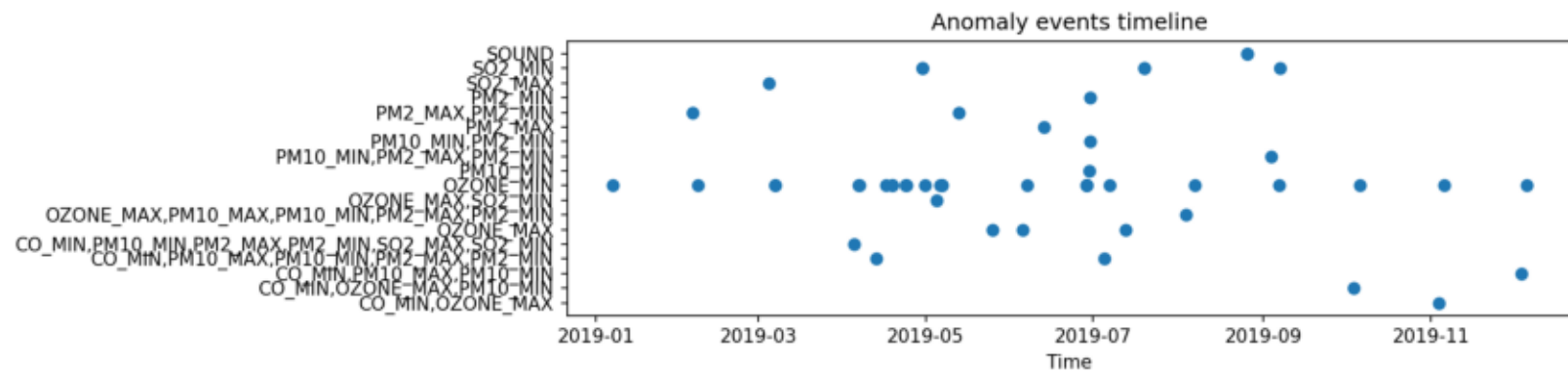


Gyatah — Urban Anomaly Report

Generated: 2025-11-21 20:24:18







Top Anomaly Events (first 100 rows):

event time	signals	max_value	max_z	max_rel_change
2019-01-07 01:00:00	OZONE_MIN	5.395402	4.235852	1.133636
2019-02-05 00:00:00	PM2_MAX,PM2_MIN	13.389859	4.694855	0.890650
2019-02-07 01:00:00	OZONE_MIN	6.193548	4.181281	1.000000
2019-03-05 00:00:00	SO2_MAX	6.460593	4.694855	0.806348
2019-03-07 01:00:00	OZONE_MIN	1.428571	4.447779	2.000000
2019-03-07 02:00:00	OZONE_MIN	3.546851	4.315623	1.482796
2019-04-05 00:00:00	CO_MIN,PM10_MIN,PM2_MAX,PM2_MIN,SO2_MAX,SO2_MIN	30.198116	4.694855	1.486409
2019-04-06 16:00:00	OZONE_MIN	0.868056	4.409722	1.777778
2019-04-07 01:00:00	OZONE_MIN	5.916667	4.036291	1.000000
2019-04-13 00:00:00	CO_MIN,PM10_MAX,PM10_MIN,PM2_MAX,PM2_MIN	43.207211	4.694855	2.022666
2019-04-16 14:00:00	OZONE_MIN	0.055556	4.551980	3.000000
2019-04-18 19:00:00	OZONE_MIN	0.020518	4.194834	1.031250
2019-04-18 20:00:00	OZONE_MIN	0.041351	4.095360	1.015385
2019-04-23 20:00:00	OZONE_MIN	0.030025	4.428622	1.882353
2019-04-23 21:00:00	OZONE_MIN	0.056691	4.079158	0.888163
2019-04-29 23:00:00	SO2_MIN	0.109206	4.645514	5.880000
2019-04-30 00:00:00	SO2_MIN	0.224591	4.199532	1.056574
2019-04-30 21:00:00	OZONE_MIN	0.063889	4.427353	1.875000
2019-05-05 00:00:00	OZONE_MAX,SO2_MIN	19.394098	4.694855	1.714364
2019-05-06 07:00:00	OZONE_MIN	0.113290	4.429742	1.888889
2019-05-07 00:00:00	OZONE_MIN	2.853276	4.677982	26.197284
2019-05-07 01:00:00	OZONE_MIN	5.814815	4.208812	1.037943
2019-05-13 00:00:00	PM2_MAX,PM2_MIN	9.444941	4.694855	1.103207
2019-05-25 08:00:00	OZONE_MAX	9.261679	4.103943	1.357654
2019-06-05 06:00:00	OZONE_MAX	13.447321	4.694855	0.860825
2019-06-07 01:00:00	OZONE_MIN	5.846774	4.132432	0.896251
2019-06-13 00:00:00	PM2_MAX	8.630471	4.694855	0.745043
2019-06-28 13:00:00	OZONE_MIN	0.106209	4.539001	2.823529
2019-06-28 14:00:00	OZONE_MIN	0.338093	4.463134	2.183278
2019-06-28 15:00:00	OZONE_MIN	0.846547	4.324851	1.503887
2019-06-28 16:00:00	OZONE_MIN	1.910973	4.227964	1.257373
2019-06-29 15:00:00	PM10_MIN	0.069124	4.477846	2.214286
2019-06-29 21:00:00	PM2_MIN	0.353640	4.616262	1.960706
2019-06-29 22:00:00	PM10_MIN,PM2_MIN	0.767529	4.421187	1.170368
2019-07-05 00:00:00	CO_MIN,PM10_MAX,PM10_MIN,PM2_MAX,PM2_MIN	35.130126	4.694855	1.760917
2019-07-07 01:00:00	OZONE_MIN	5.793103	4.303127	1.333333
2019-07-13 00:00:00	OZONE_MAX	17.819015	4.694855	1.648281
2019-07-19 18:00:00	SO2_MIN	7.004579	4.683899	1.652219
2019-07-19 19:00:00	SO2_MIN	14.322527	4.391918	1.044738
2019-08-04 00:00:00	OZONE_MAX,PM10_MAX,PM10_MIN,PM2_MAX,PM2_MIN	17.827816	4.694855	1.830593
2019-08-07 01:00:00	OZONE_MIN	6.000000	4.114825	0.862069
2019-08-26 07:00:00	SOUND	56395.040035	4.694855	769.696937
2019-08-26 08:00:00	SOUND	98635.807600	4.051596	0.749016
2019-09-04 00:00:00	PM10_MIN,PM2_MAX,PM2_MIN	19.237665	4.694855	1.313789
2019-09-06 18:00:00	OZONE_MIN	1.571121	4.395563	1.705820
2019-09-07 01:00:00	SO2_MIN	2.032574	4.154112	0.846547
2019-10-04 00:00:00	CO_MIN,OZONE_MAX,PM10_MIN	34.667230	4.694855	1.045833
2019-10-06 03:00:00	OZONE_MIN	0.427976	4.559186	3.108571
2019-11-04 00:00:00	CO_MIN,OZONE_MAX	37.751619	4.694855	1.087504
2019-11-06 01:00:00	OZONE_MIN	2.846176	4.213109	1.075337
2019-12-04 00:00:00	CO_MIN,PM10_MAX,PM10_MIN	44.115854	4.694855	0.964631
2019-12-06 01:00:00	OZONE_MIN	4.762963	4.329726	1.426415