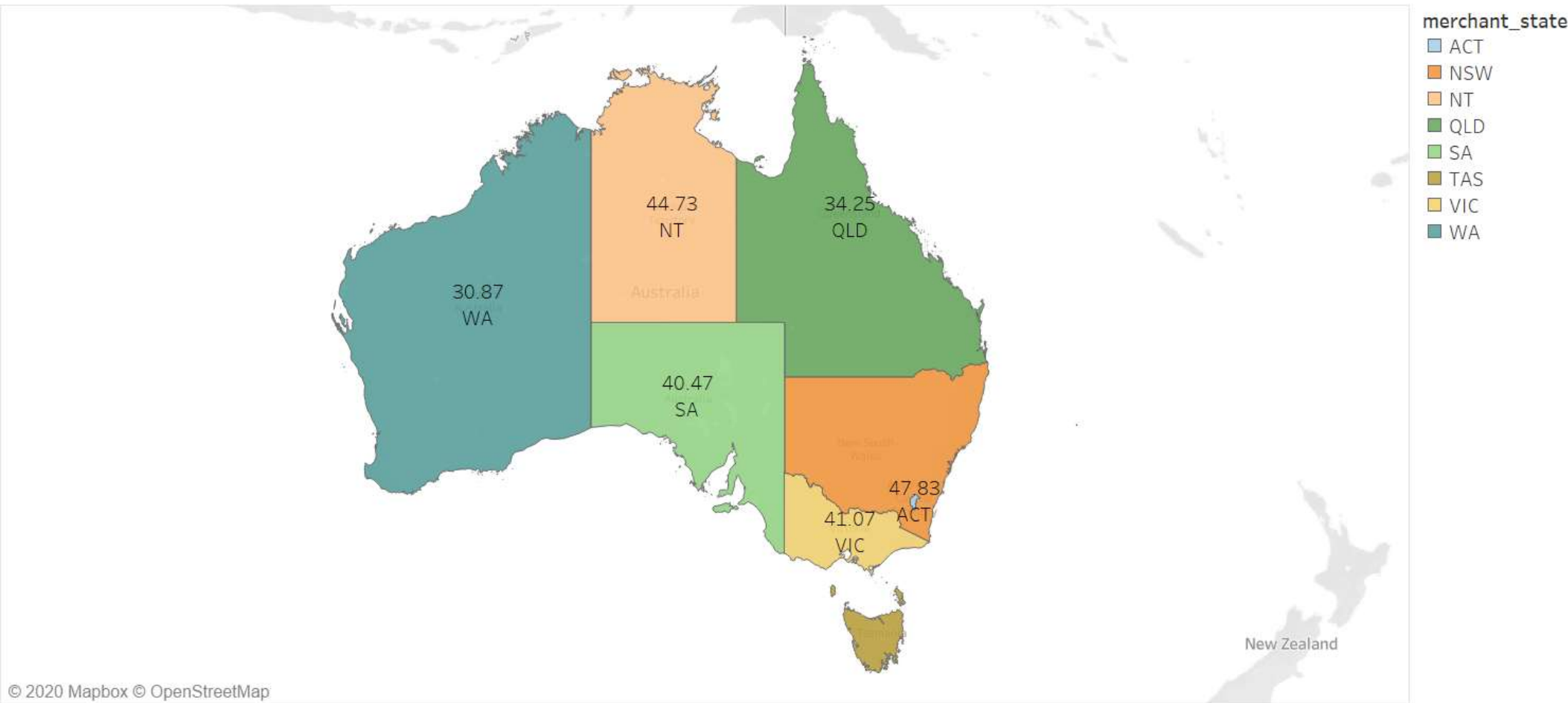


## Average Transaction



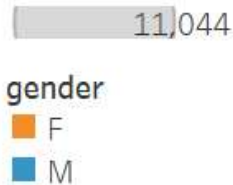
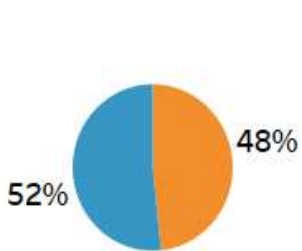
Map based on Longitude (generated) and Latitude (generated). Color shows details about merchant\_state. The marks are labeled by average of amount and merchant\_state. Details are shown for country. The data is filtered on date Month, which keeps August, September and October. The view is filtered on Latitude (generated) and Longitude (generated). The Latitude (generated) filter keeps non-Null values only. The Longitude (generated) filter keeps non-Null values only.

## Transaction Description

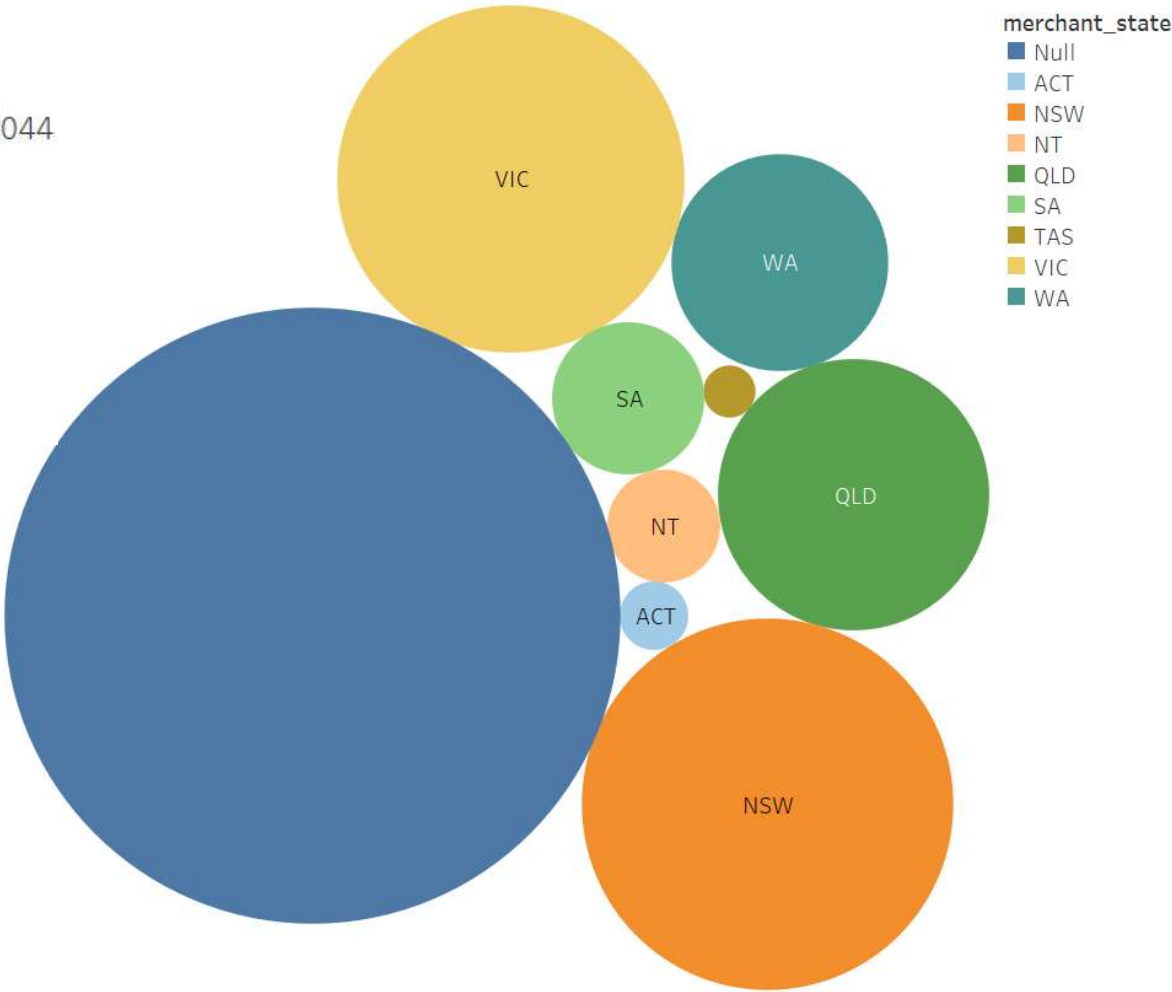


Count of txn\_description for each date Week. Color shows details about txn\_description. Details are shown for date Day. The data is filtered on Action (country,merchant\_state), which keeps 9 members.

Male to Female Ratio



Transaction made by customer based on state



Merchant\_state. Color shows details about merchant\_state. Size shows sum of amount. The marks are labeled by merchant\_state. The data is filtered on date Month and Action (country,merchant\_state). The date Month filter keeps August, September and October. The Action (country,merchant\_state) filter keeps 9 members.