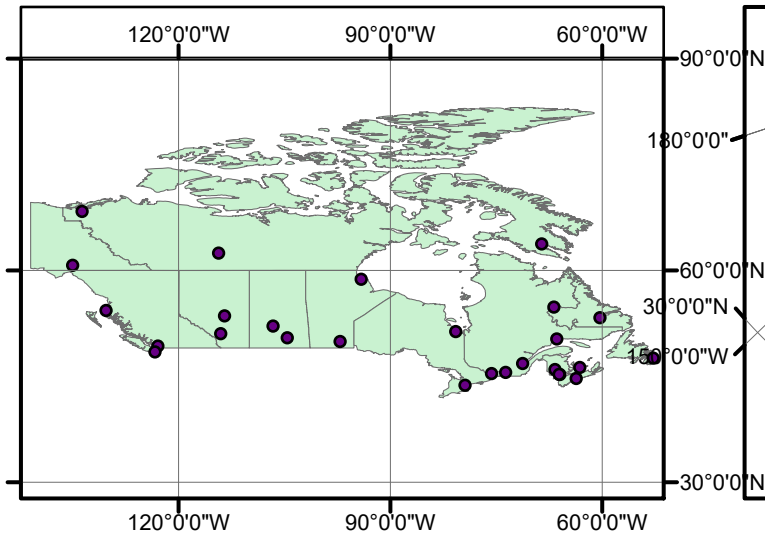
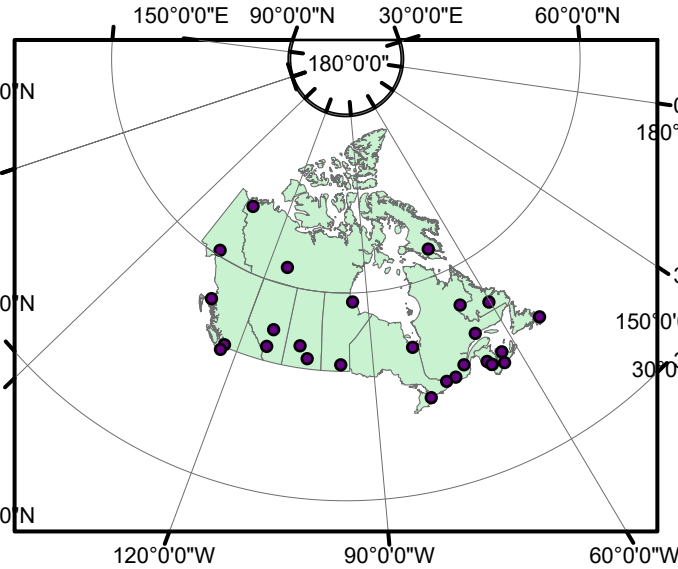


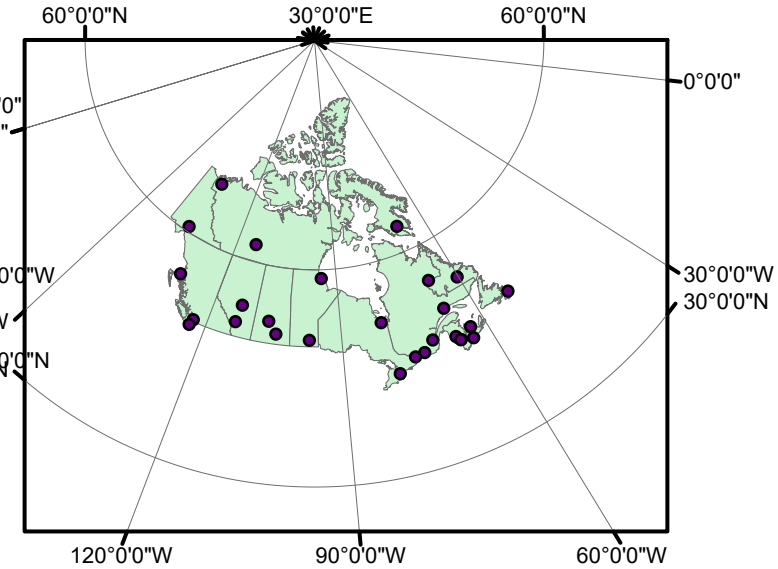
Effekten av ulike kartprojeksjoner på Canada



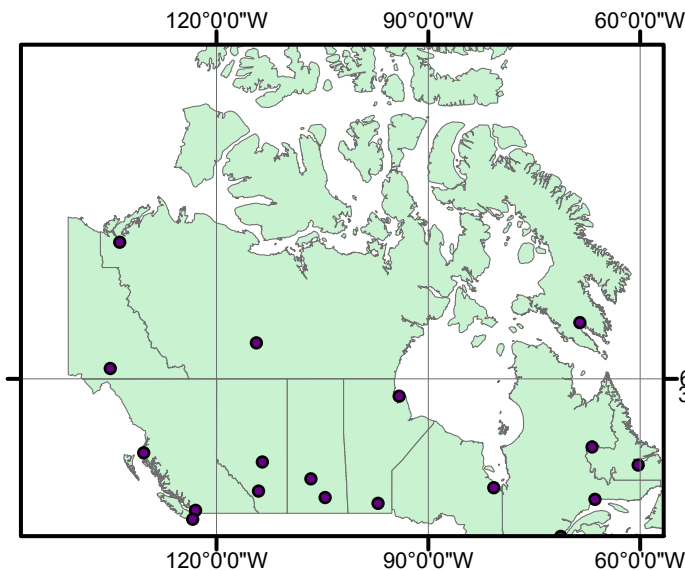
GCS ("Plate carree")



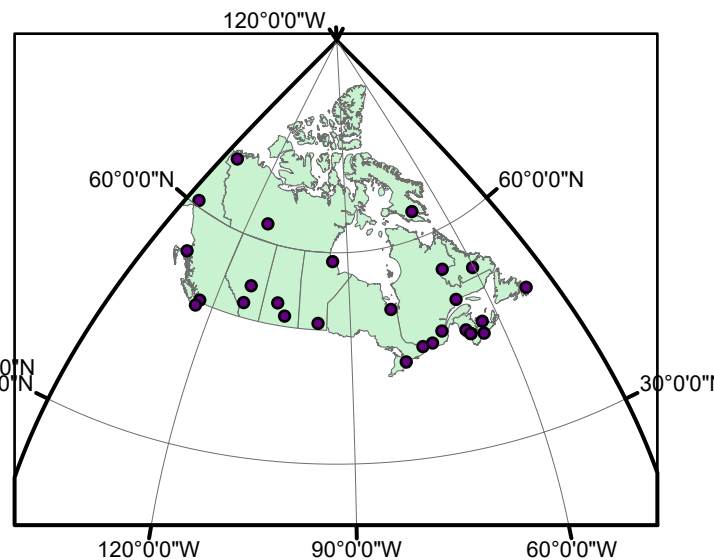
Albers Equal-Area Conic



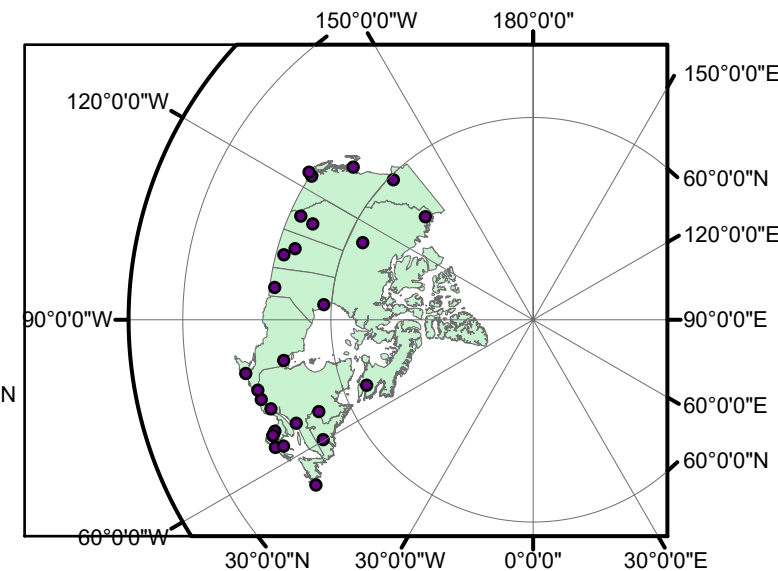
Lambert Conformal Conic



Mercator



UTM



North pole orthographic