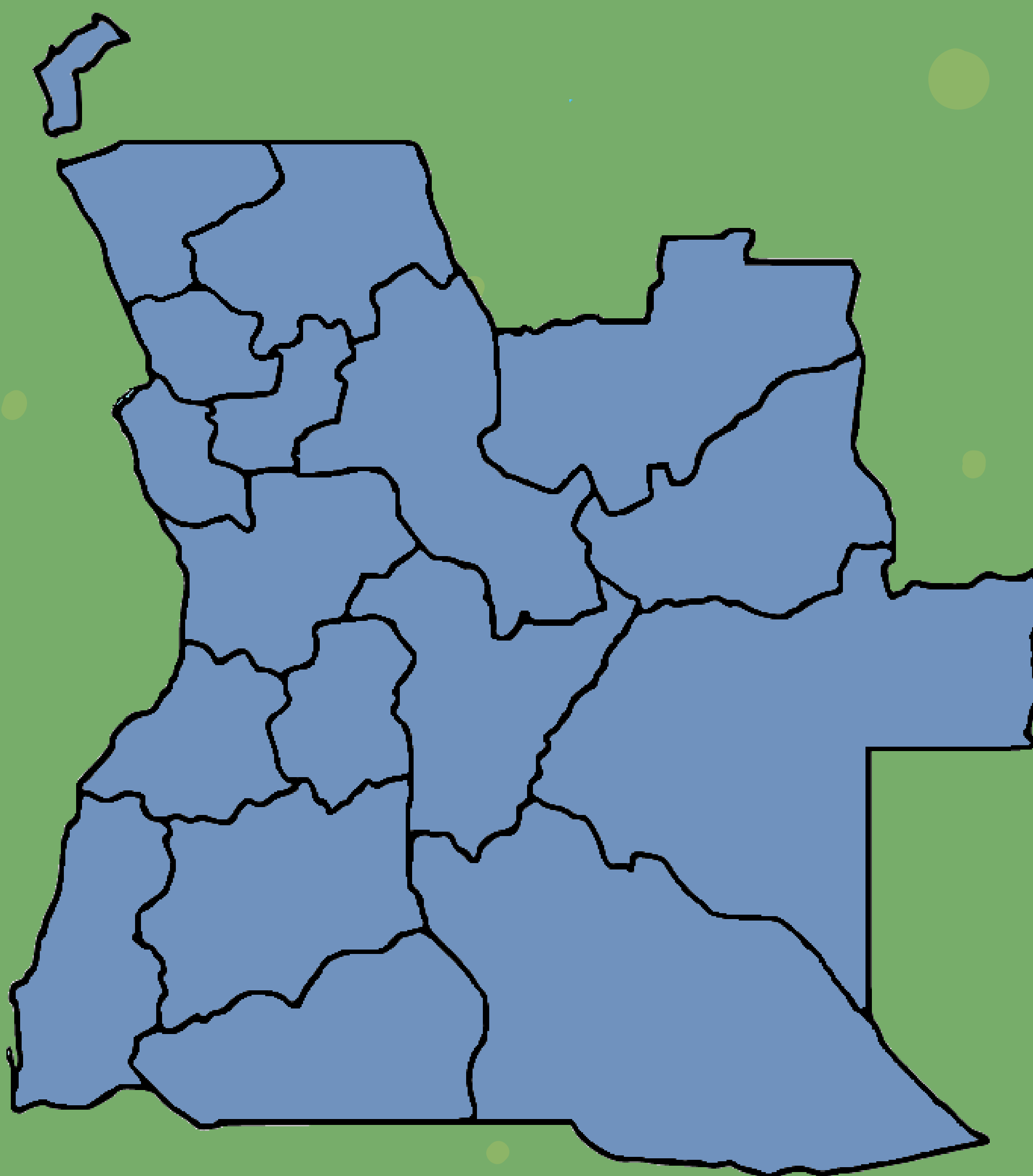


ANGOLA

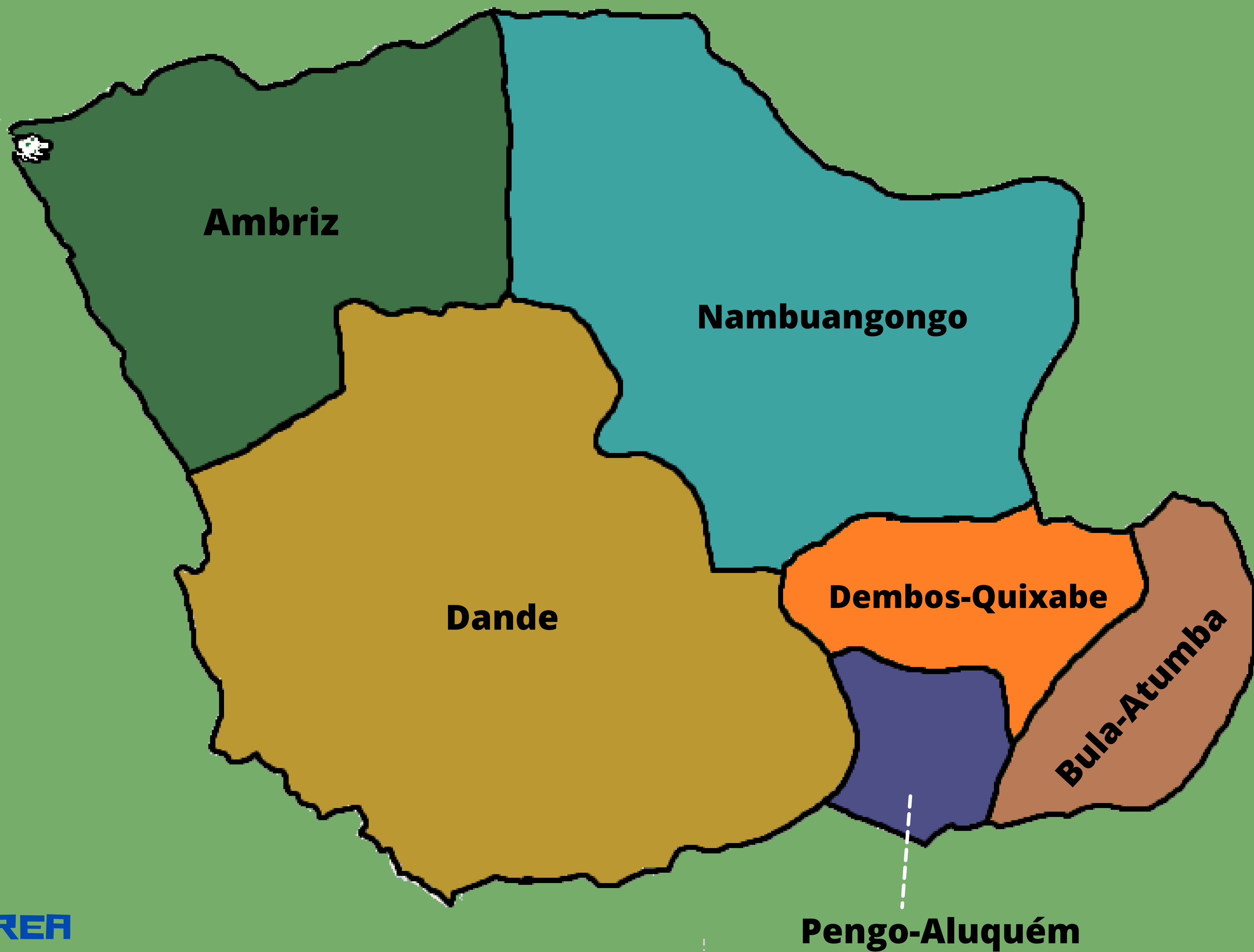
Províncias & Municípios



Illustrated by Oluali

AY

BENGO



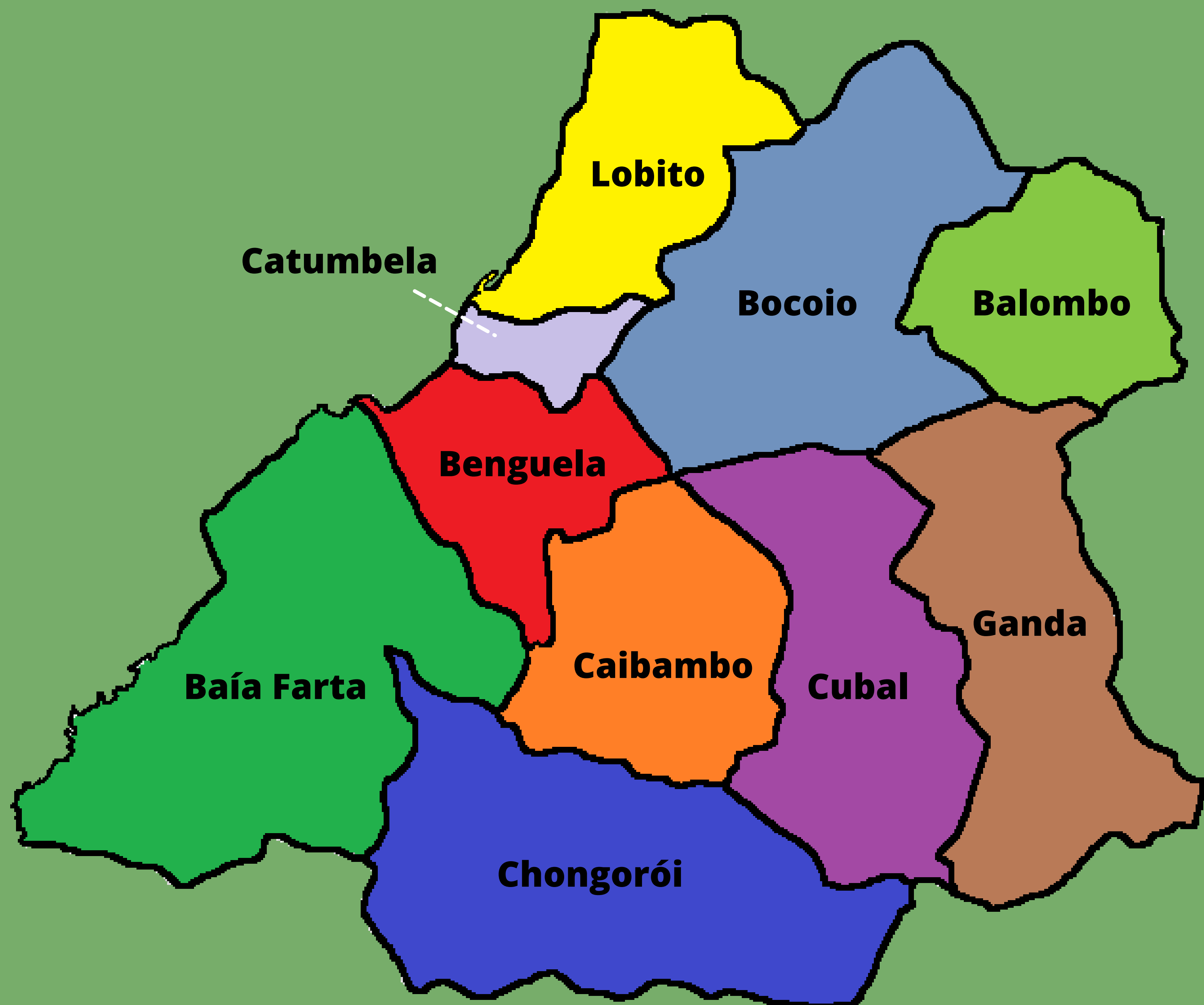
ÁREA

20.300 km²

CAPITAL

Caxito

BENGUELA



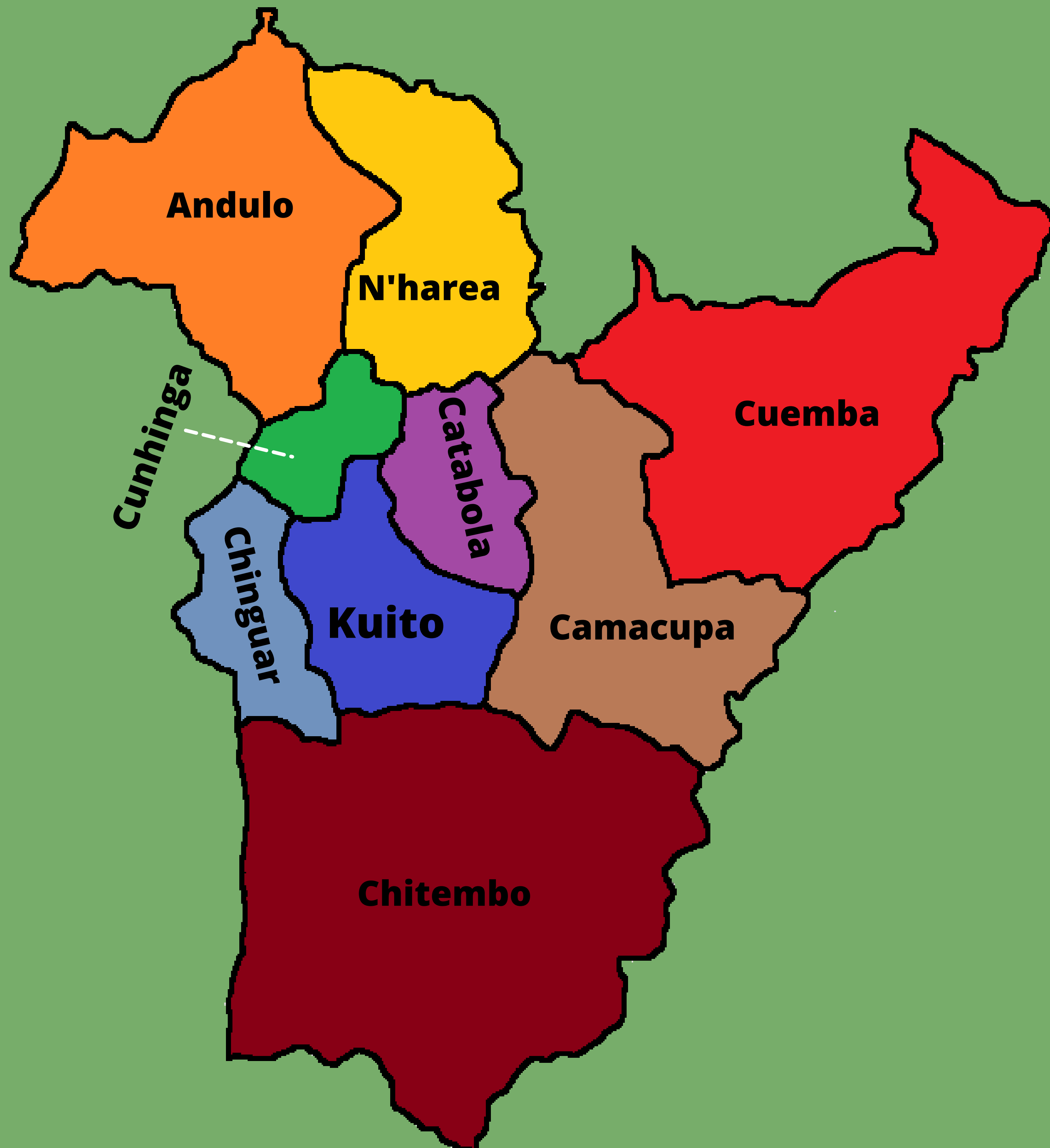
ÁREA

39.250 km²

CAPITAL

Benguela

BIÉ



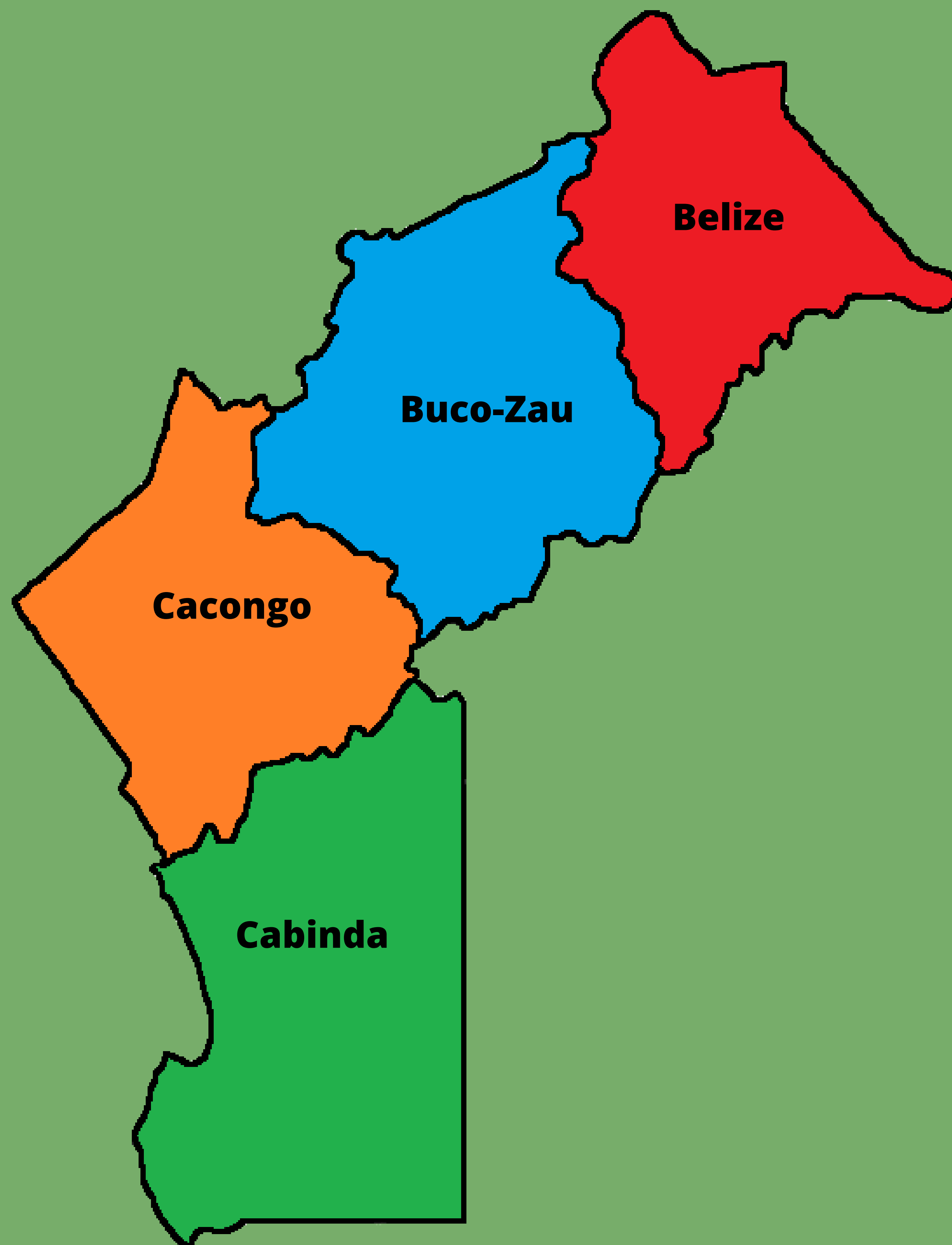
ÁREA

70.800 km²

CAPITAL

Kuito

CABINDA



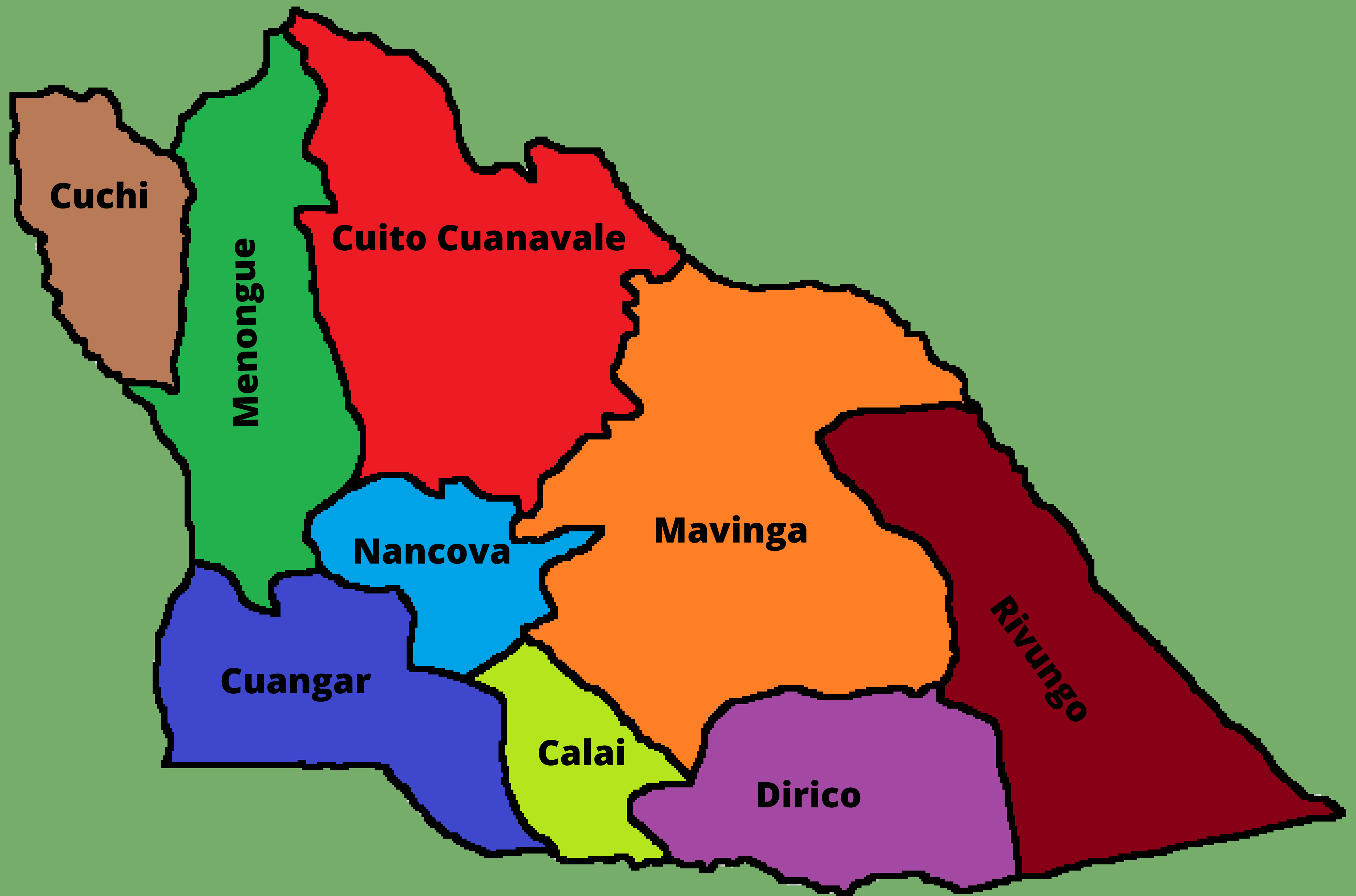
ÁREA

7.290 km²

CAPITAL

Cabinda

CUANDO CUBANGO



ÁREA

204,000 km²

CAPITAL

Menongue

CUANZA NORTE



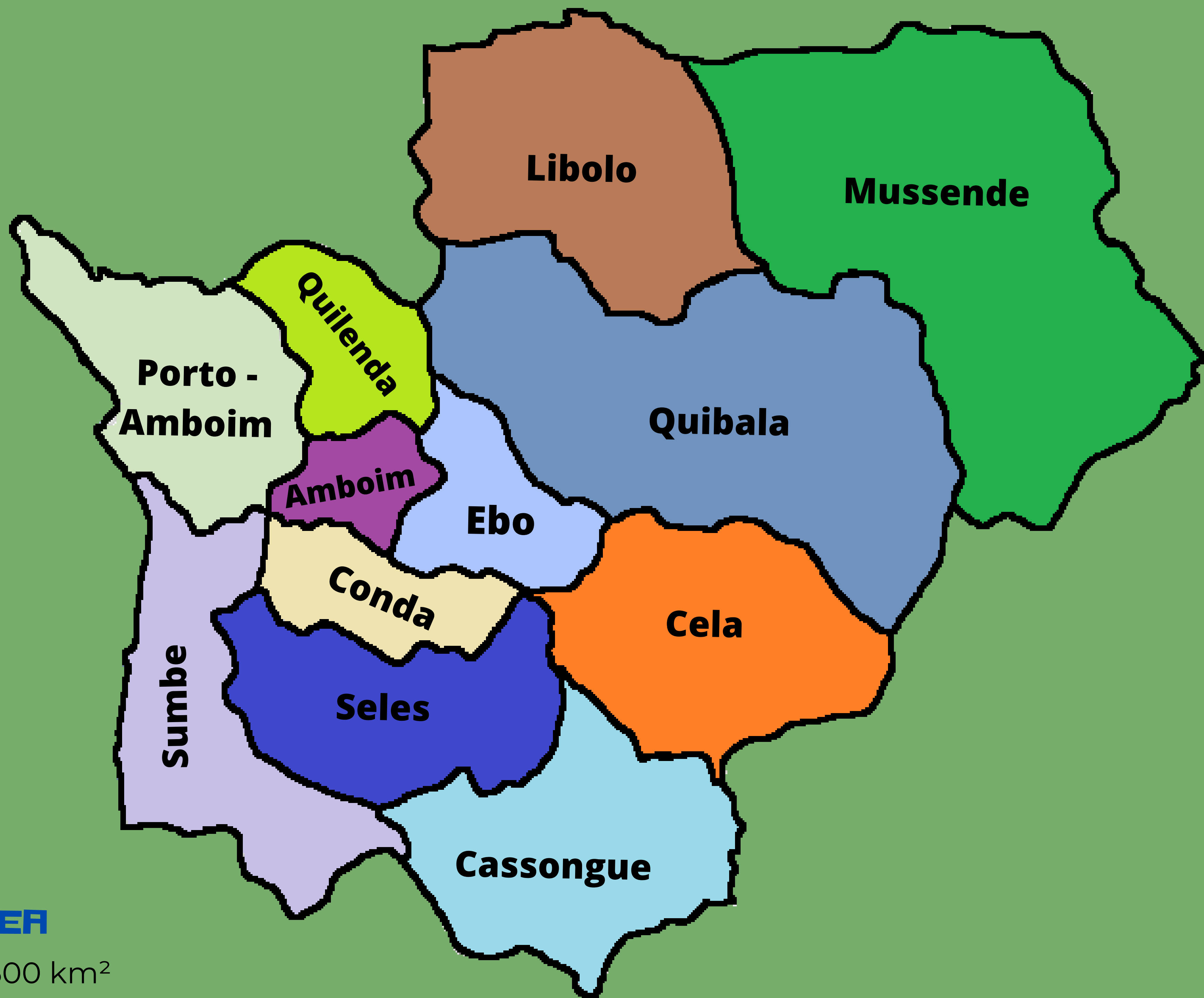
ÁREA

20,500 km²

CAPITAL

N'dalatando

CUANZA SUL



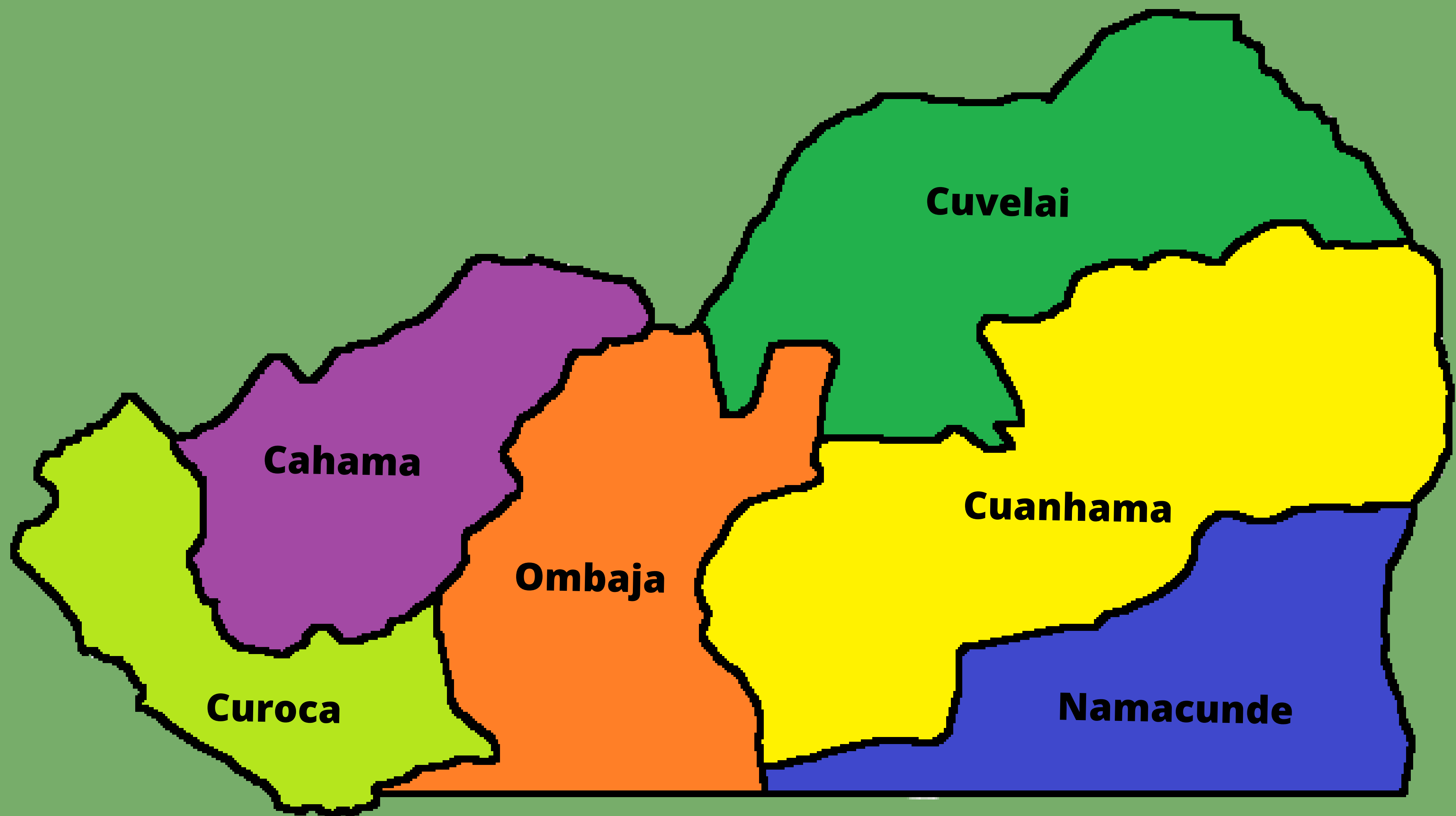
ÁREA

55,500 km²

CAPITAL

Sumbe

CUNENE



ÁREA

77.000 km²

CAPITAL

Ondjiva

HUAMBO



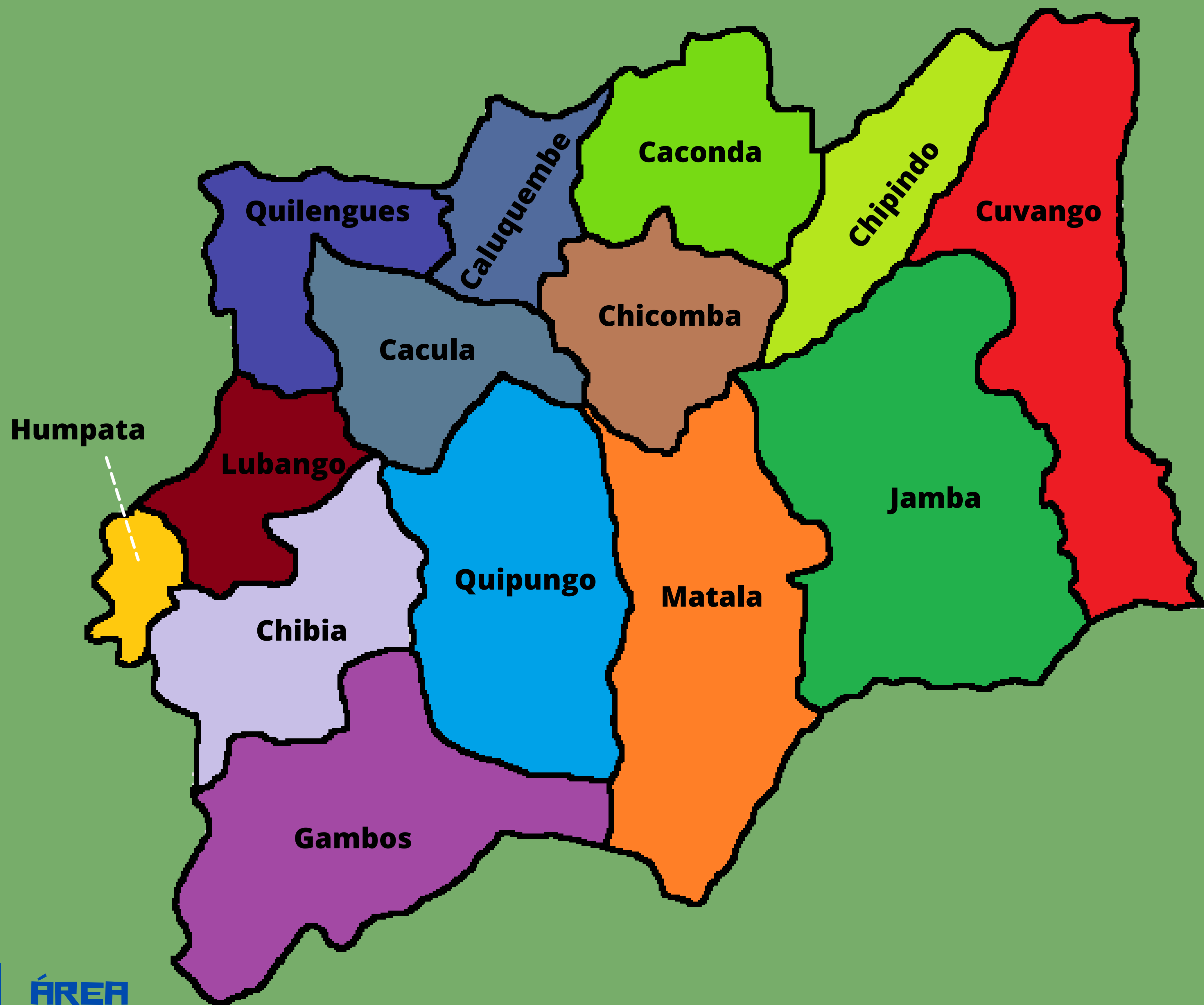
ÁREA

33.300 km²

CAPITAL

Huambo

HUÍLA



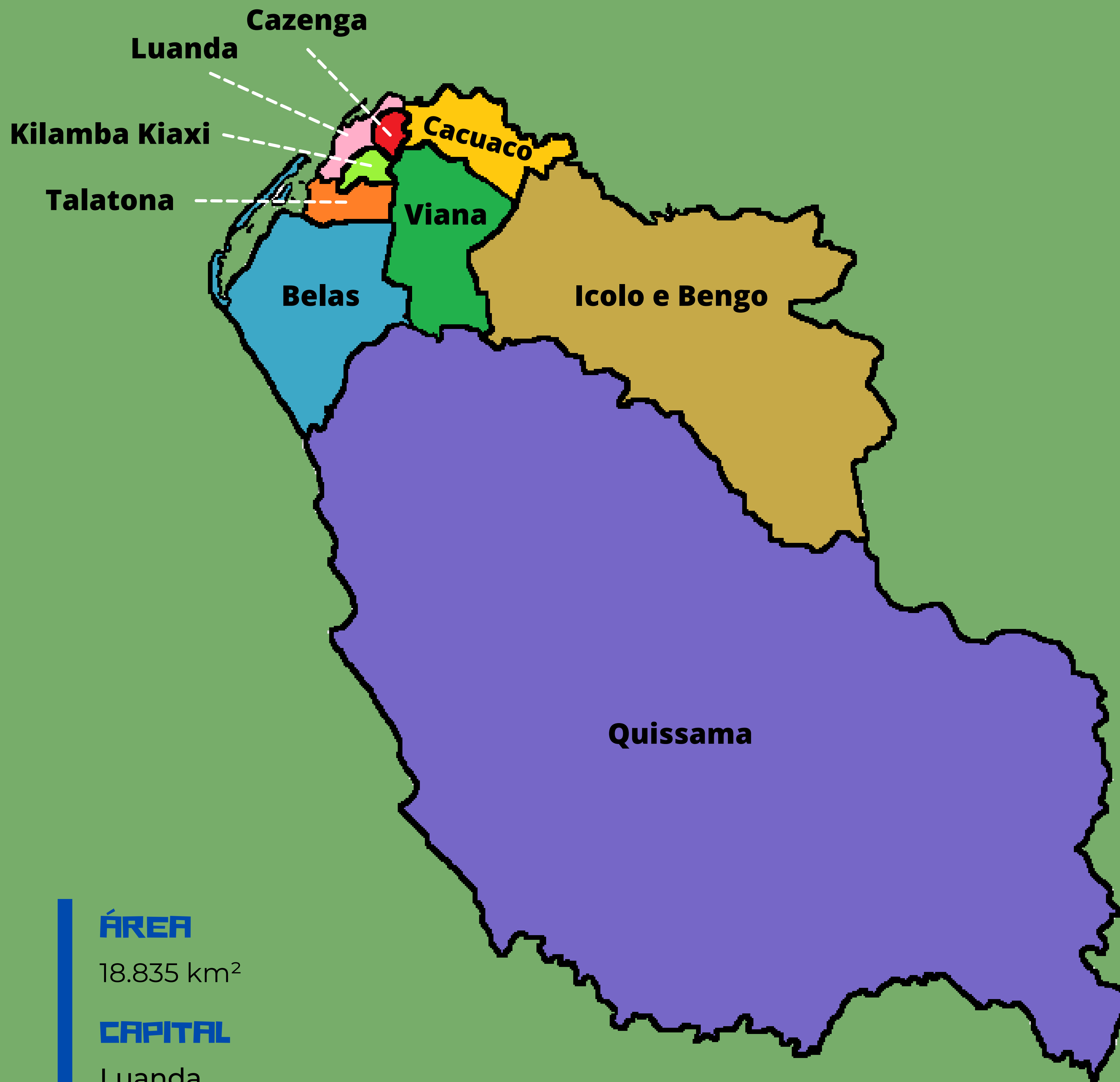
ÁREA

78.700 km²

CAPITAL

Lubango

LUANDA



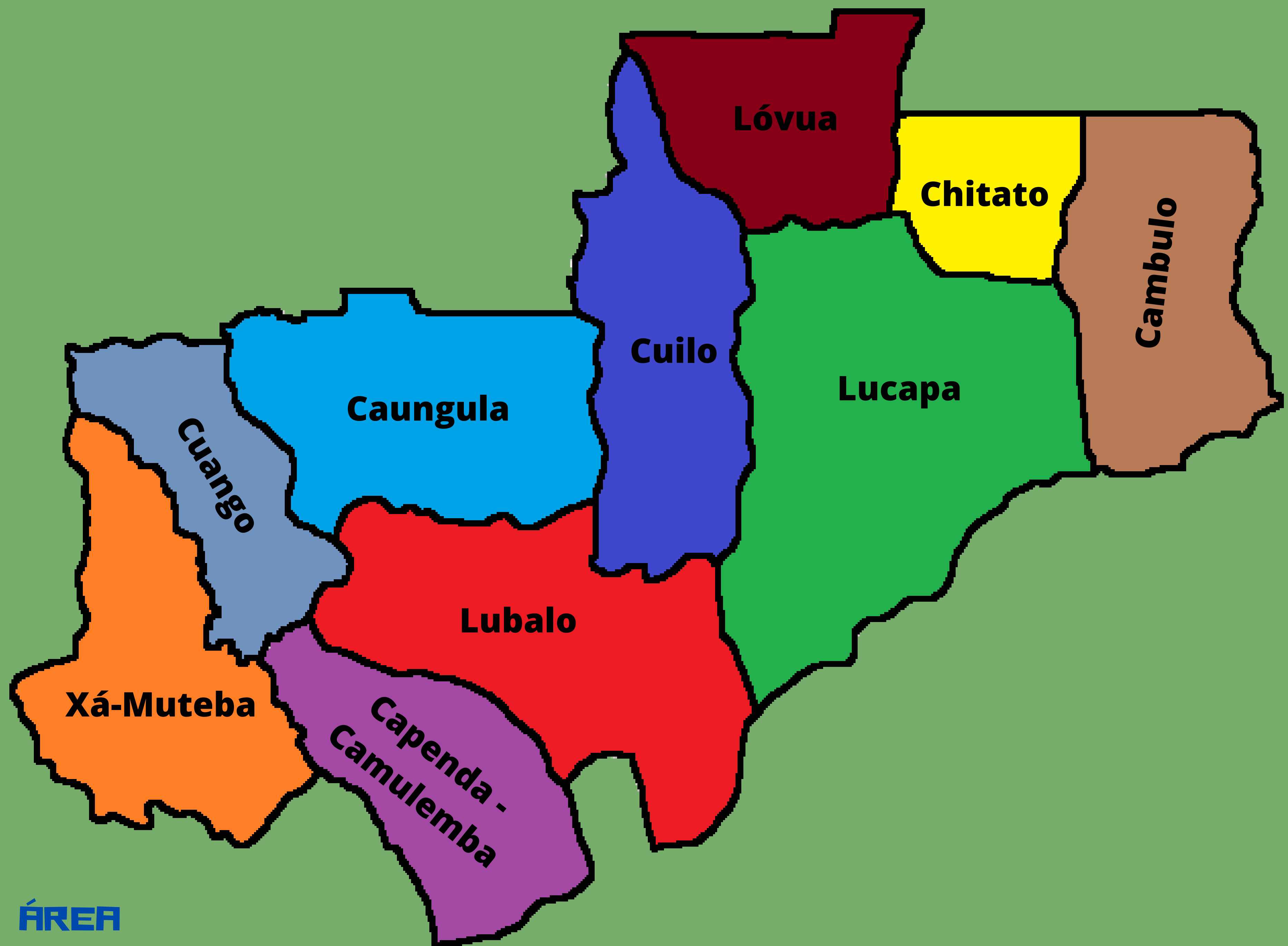
ÁREA

18.835 km²

CAPITAL

Luanda

LUNDA NORTE



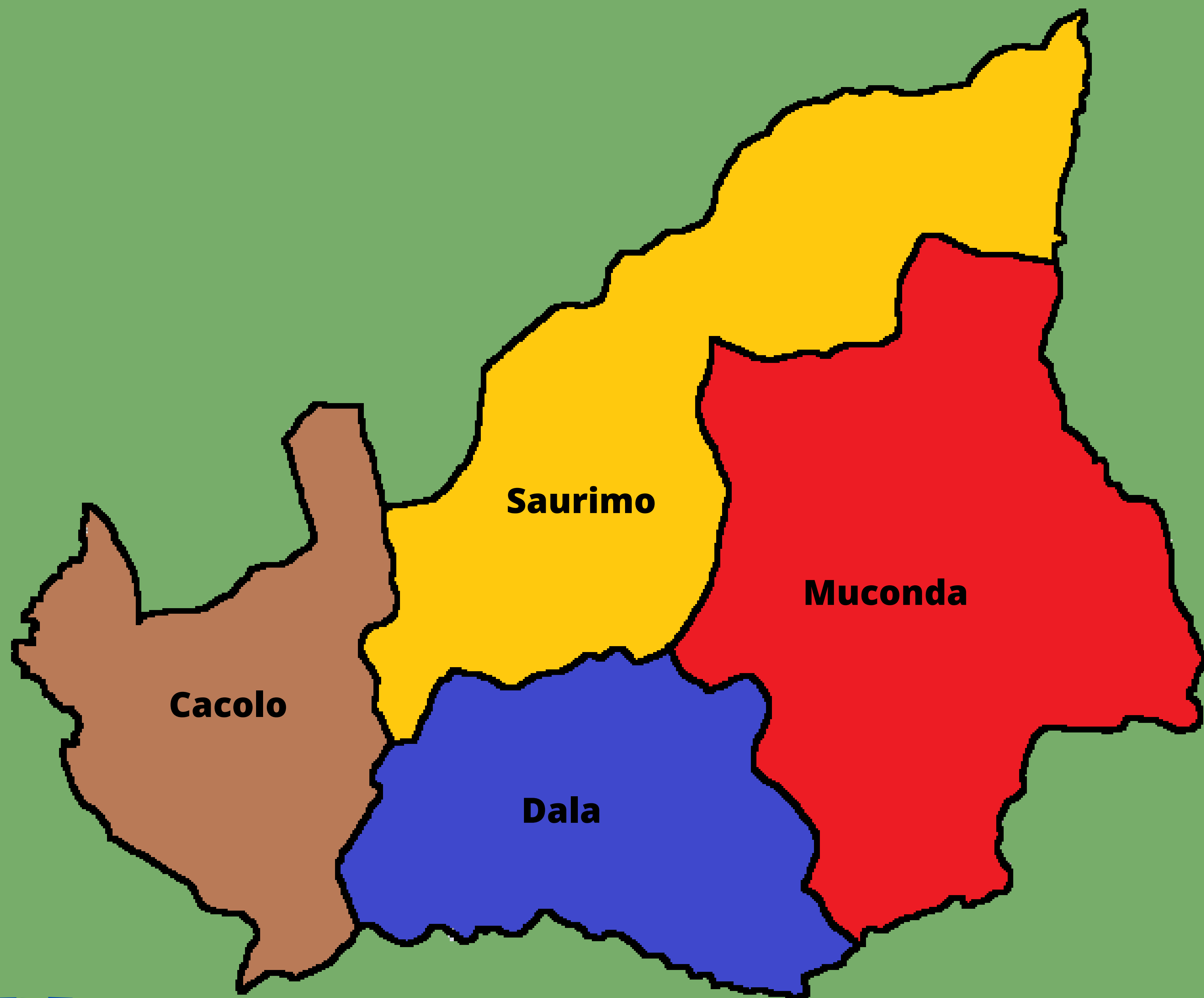
ÁREA

99,000 km²

CAPITAL

Dundo

LUNDA SUL



ÁREA

83.000 km²

CAPITAL

Saurimo

MALANJE



ÁREA

86.500 km²

CAPITAL

Malanje

MOXICO



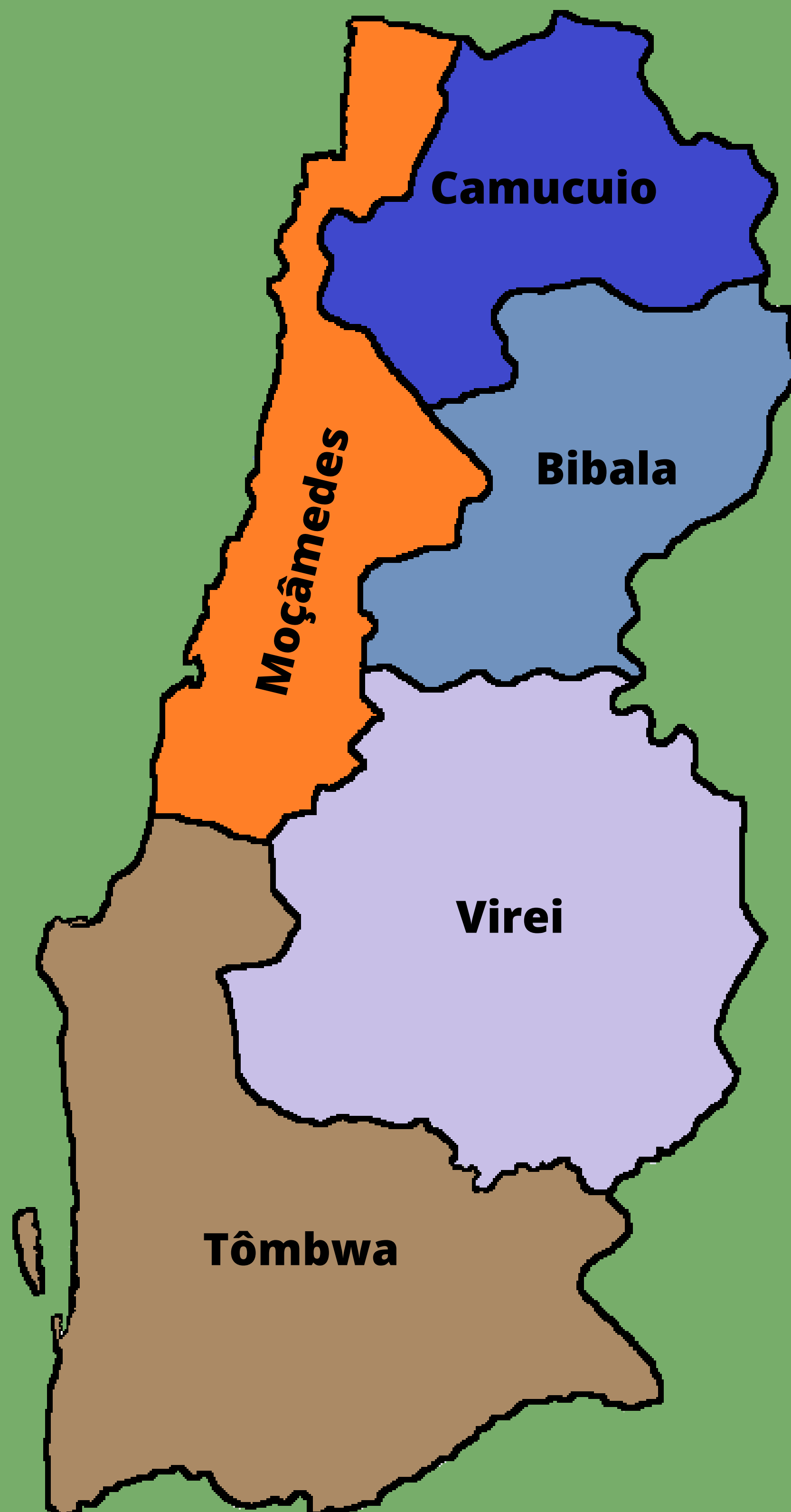
ÁREA

201.000 km²

CAPITAL

Luena

NAMIBE



ÁREA

57.500 km²

CAPITAL

Namibe

UÍGE



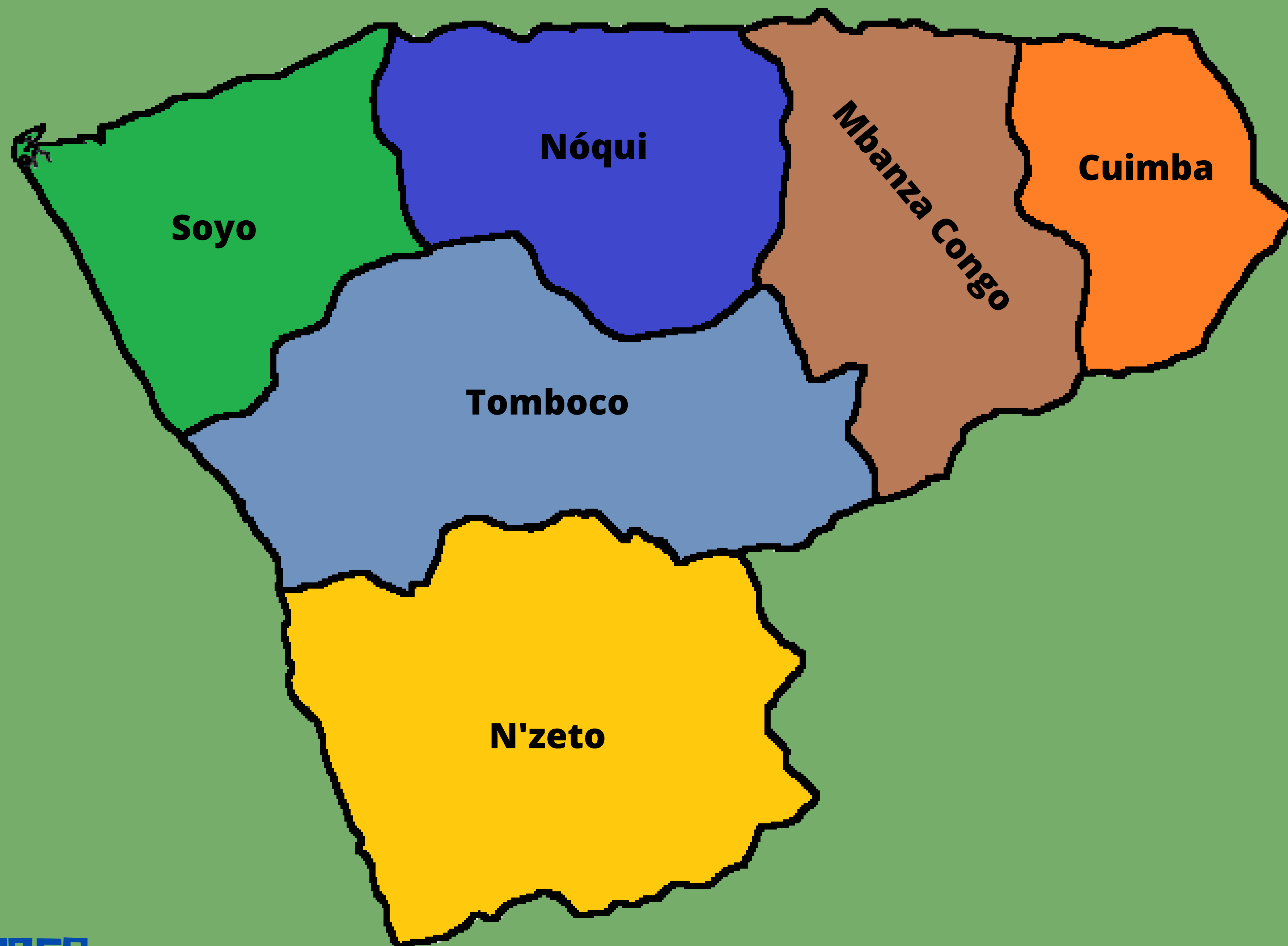
ÁREA

62.500 km²

CAPITAL

Uíge

ZAIRE



ÁREA

37.300 km²

CAPITAL

M'Banza Congo

REFERÊNCIAS

- Decreto Lei nº 18/16 de 17 de Outubro. Diário da República nº 173 - Série I. Órgão Oficial da República de Angola.
- <https://www.citypopulation.de/en/angola/>
- www.mat.gov.ao
- <https://governo.gov.ao/ao/angola/sobre-angola/>