

EMERGENCY WALKING ROUTE

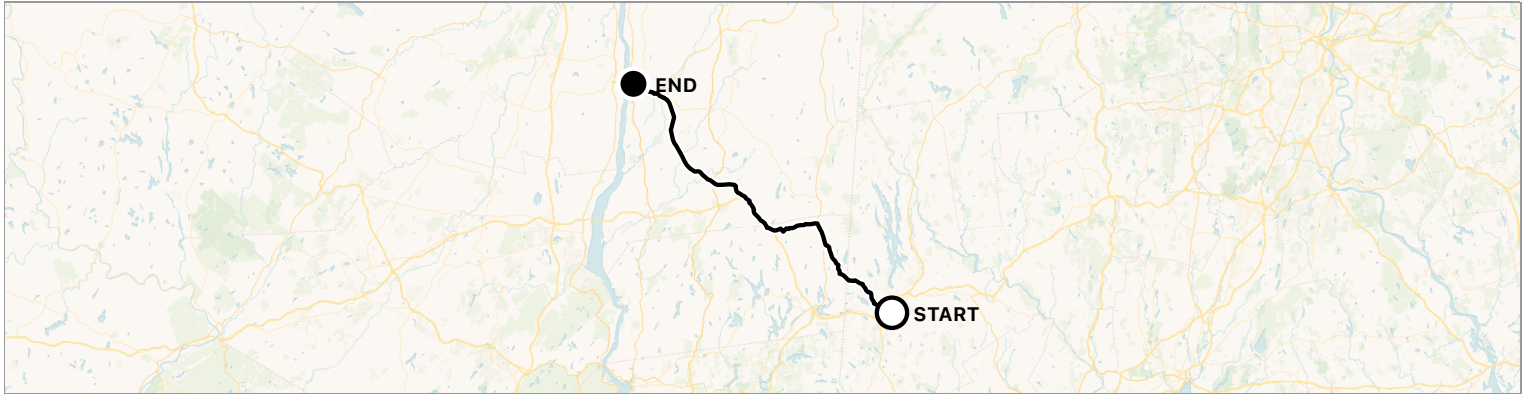
FROM
Danbury City Hall
155 Deer Hill Avenue, Danbury, CT

TO
→ **Poughkeepsie City Hall**
62 Civic Center Plaza, Poughkeepsie, NY

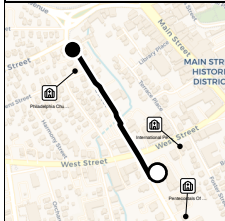
40.1 mi
~13 hours walking
Plan 2+ days

⚠ **EMERGENCY USE:** Walk facing traffic. Carry water. Rest when needed. At night, stay visible or shelter in place.

FULL ROUTE OVERVIEW

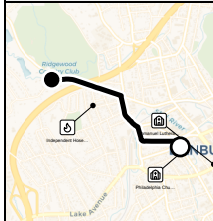


1 Main Street Historic District → Main Street Historic District 0.3 mi • ~5m



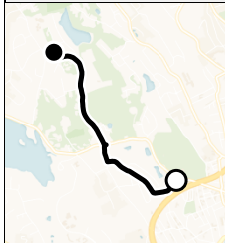
- Start 0.0 mi
- Turn RIGHT onto **Deer Hill Avenue** 0.1 mi
- Turn RIGHT 0.0 mi
- ← Turn LEFT 0.2 mi
- ← Turn LEFT 0.0 mi

2 Main Street Historic District → Danbury 1.1 mi • ~22m



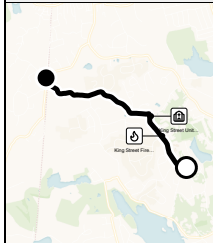
- Turn RIGHT onto **New Street** 0.0 mi
- ← Turn LEFT onto **Elm Street** 0.3 mi
- ↗ Turn SLIGHT RIGHT onto **Beaver Street** 0.1 mi
- ← Bear LEFT on **Rose Hill Avenue** 0.2 mi
- ← Turn LEFT onto **Franklin Street** 0.5 mi

3 Danbury → King Street 2.3 mi • ~46m



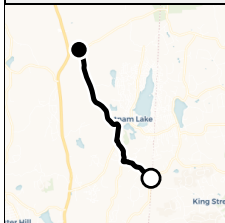
- ← Turn LEFT onto **Gregory Street** 0.4 mi
- ↘ At the fork, take a SLIGHT RIGHT onto **Topfield Road** 0.5 mi
- At the end of the road, take a RIGHT onto **Filmore Avenue** 0.2 mi
- Turn RIGHT onto **Franklin Street** 0.0 mi
- ↶ Turn SHARP LEFT onto **South King Street** 1.2 mi

4 King Street → Deforest Corners 2.9 mi • ~57m



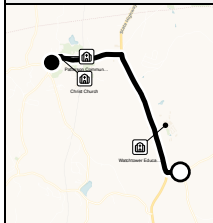
- ↩ Continue on **South King Street** 0.1 mi
- ↗ Continue on **South King Street** 0.9 mi
- ← At the end of the road, take a LEFT onto **King Street** 0.3 mi
- ↘ At the fork, take a SLIGHT RIGHT onto **King Street** 1.5 mi
- At the end of the road, take a RIGHT onto **Milltown Road (CR 54)** 0.1 mi

5 Deforest Corners → Town of Patterson 4.0 mi • ~1h 19m



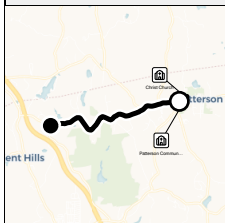
- ← Turn LEFT onto **Sherwood Hill Road** 0.8 mi
- Turn RIGHT onto **Gage Road (CR 61)** 0.6 mi
- At the end of the road, take a RIGHT onto **Doansburg Road (CR 65)** 0.1 mi
- ↑ Continue on **Doansburg Road (CR 65)** 0.3 mi
- ← Turn LEFT onto **East Branch Road (CR 65)** 2.2 mi

6 Town of Patterson → Town of Patterson 3.8 mi • ~1h 16m



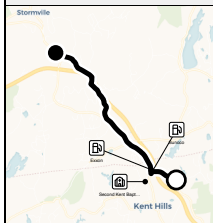
- ← At the end of the road, take a LEFT onto **Haviland Hollow Road (CR 68)** 0.2 mi
- Turn RIGHT 0.1 mi
- At the end of the road, take a RIGHT onto **State Highway 22 (NY 22)** 2.2 mi
- ← Turn LEFT onto **State Highway 311 (NY 311)** 0.6 mi
- ↩ Turn SLIGHT LEFT 0.7 mi

7 Town of Patterson → Kent Hills 3.3 mi • ~1h 7m

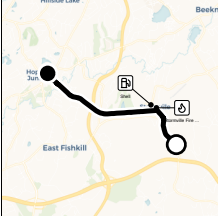
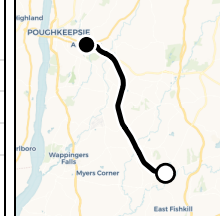
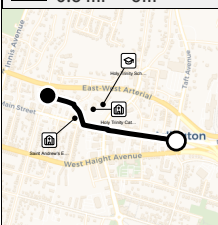
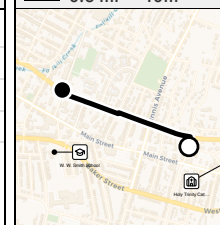
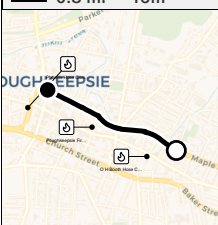
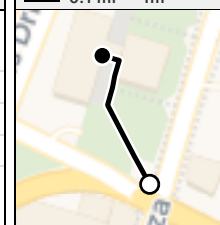


- Turn RIGHT 0.0 mi
- ← Turn LEFT onto **State Highway 311 (NY 311)** 0.1 mi
- Turn RIGHT onto **State Highway 292 (NY 292)** 0.8 mi
- ↑ Continue onto **Mooney Hill Road** 1.0 mi
- ↩ Continue on **Mooney Hill Road** 1.5 mi

8 Kent Hills → Town of East Fishkill 5.3 mi • ~1h 47m



- At the end of the road, take a RIGHT onto **Ludingtonville Road (CR 43)** 0.8 mi
- At the end of the road, take a RIGHT onto **State Route 52 (NY 52)** 1.9 mi
- Turn RIGHT onto **Stormville Mountain Road** 1.2 mi
- Turn RIGHT onto **Mountain Top Road** 0.1 mi
- ← Turn LEFT onto **Stormville Mountain Road** 1.4 mi

<div><div>9</div><div>Town of East Fishkill → Town of East Fishkill</div><div>4.8 mi · ~1h 35m</div><div></div><div><div>→ At the end of the road, take a RIGHT onto State Route 52 (NY 52) 0.7 mi</div><div>↗ Turn SLIGHT RIGHT onto Old State Road 0.1 mi</div><div>↑ Continue on Old Route 52 0.4 mi</div><div>← Turn LEFT onto Maybrook Trailway 3.5 mi</div><div>← Turn LEFT onto Dutchess Rail Trail 0.1 mi</div></div></div>	<div><div>10</div><div>Town of East Fishkill → Arlington</div><div>10.3 mi · ~3h 26m</div><div></div><div><div>← Continue on Dutchess Rail Trail 9.5 mi</div><div>← Turn LEFT onto Overocker Road 0.3 mi</div><div>← Turn LEFT 0.3 mi</div><div>← At the end of the road, take a LEFT onto East-West Arterial (US 44) 0.1 mi</div><div>→ Turn RIGHT 0.0 mi</div></div></div>	
<div><div>11</div><div>Arlington → City of Poughkeepsie</div><div>0.5 mi · ~9m</div><div></div><div><div>← Turn LEFT 0.0 mi</div><div>↑ Continue 0.2 mi</div><div>← Turn LEFT onto Main Street (CR 114) 0.1 mi</div><div>→ Turn RIGHT onto Jones Street 0.1 mi</div><div>← Turn LEFT onto Springside Avenue 0.1 mi</div></div></div>	<div><div>12</div><div>City of Poughkeepsie → City of Poughkeepsie</div><div>0.5 mi · ~10m</div><div></div><div><div>→ At the end of the road, take a RIGHT onto North Grand Avenue 0.0 mi</div><div>← Turn LEFT onto Maple Street (US 44; NY 55) 0.3 mi</div><div>← Turn LEFT 0.2 mi</div><div>→ At the end of the road, take a RIGHT 0.0 mi</div><div>← Turn LEFT 0.0 mi</div></div></div>	
<div><div>13</div><div>City of Poughkeepsie → City of Poughkeepsie</div><div>0.8 mi · ~16m</div><div></div><div><div>← Turn LEFT onto East-West Arterial (US 44; NY 55) 0.2 mi</div><div>→ Turn RIGHT 0.2 mi</div><div>↗ Turn SLIGHT RIGHT 0.5 mi</div><div>↘ At the fork, take a SLIGHT LEFT 0.0 mi</div><div>← At the end of the road, take a LEFT 0.0 mi</div></div></div>	<div><div>14</div><div>City of Poughkeepsie → City of Poughkeepsie</div><div>0.1 mi · ~1m</div><div></div><div><div>→ Turn RIGHT 0.0 mi</div><div>→ Turn RIGHT 0.0 mi</div><div>⦿ Arrive</div></div></div>	
<div><div>WATER</div><div>Gas stations, fast food, fire stations</div></div> <div><div>FOOD</div><div>Convenience stores, supermarkets</div></div> <div><div>SHELTER</div><div>Churches, fire stations, 24hr stores</div></div> <div><div>EMERGENCY</div><div>Call 911, flag vehicles, seek lit areas</div></div>		
<div>EMERGENCY</div> <div>911</div>	<div>CT STATE POLICE</div> <div>(860) 685-8190</div>	<div>NY STATE POLICE</div> <div>(518) 457-6811</div>