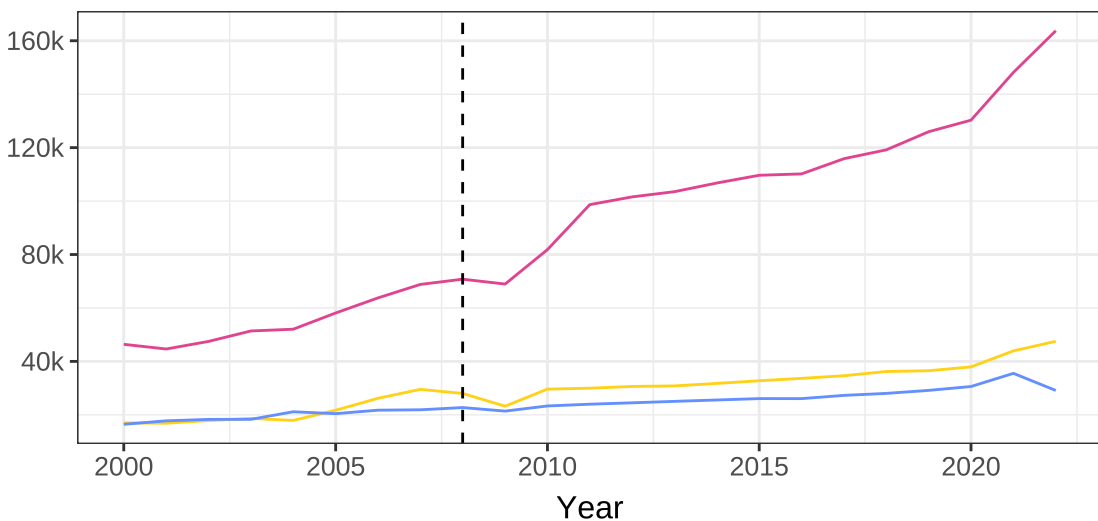
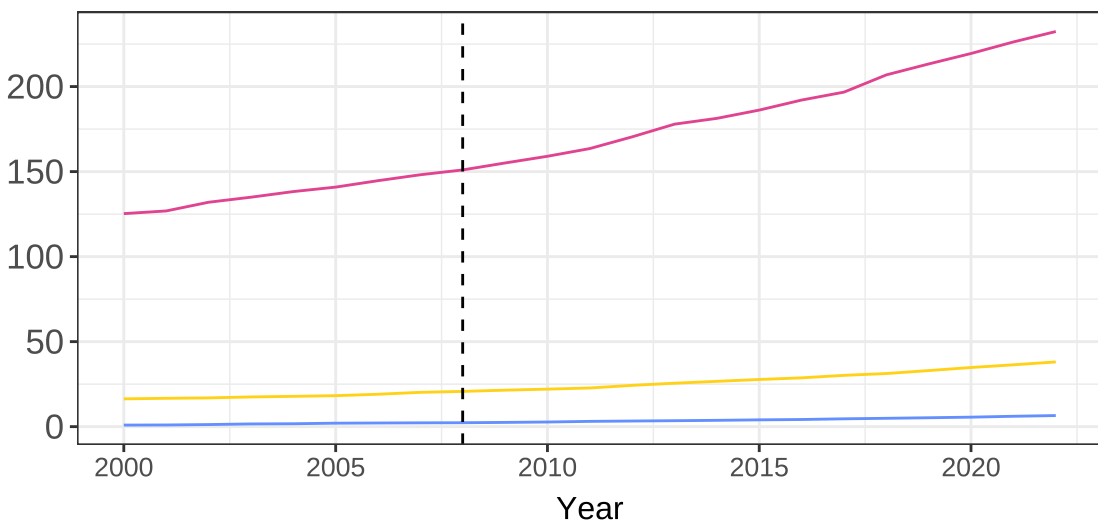


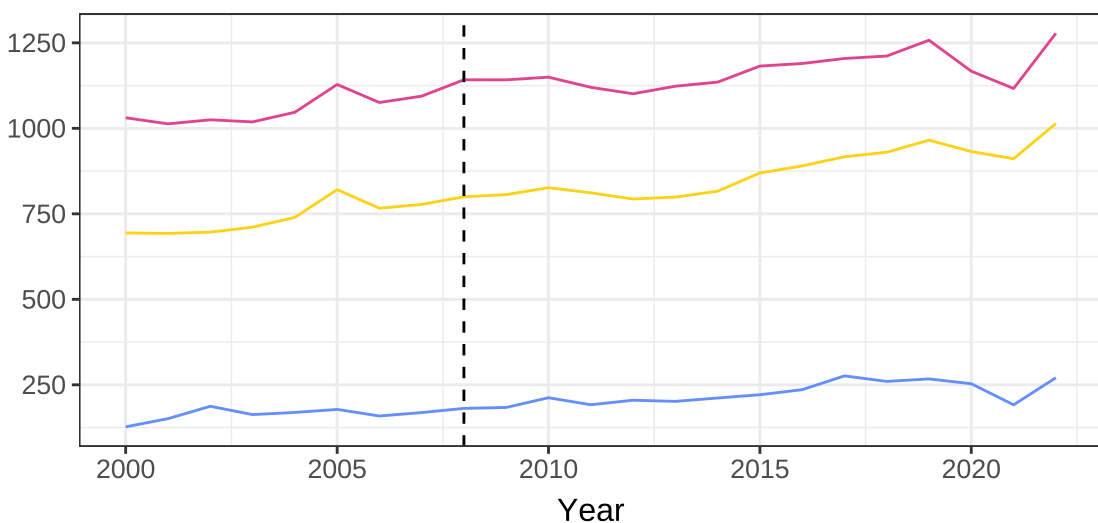
A) Population



B) Urban Area (m²)



C) Agricultural Area (m²)



Exposed (<5km) Unexposed (>10km)
Exposed wo PM (<5km)