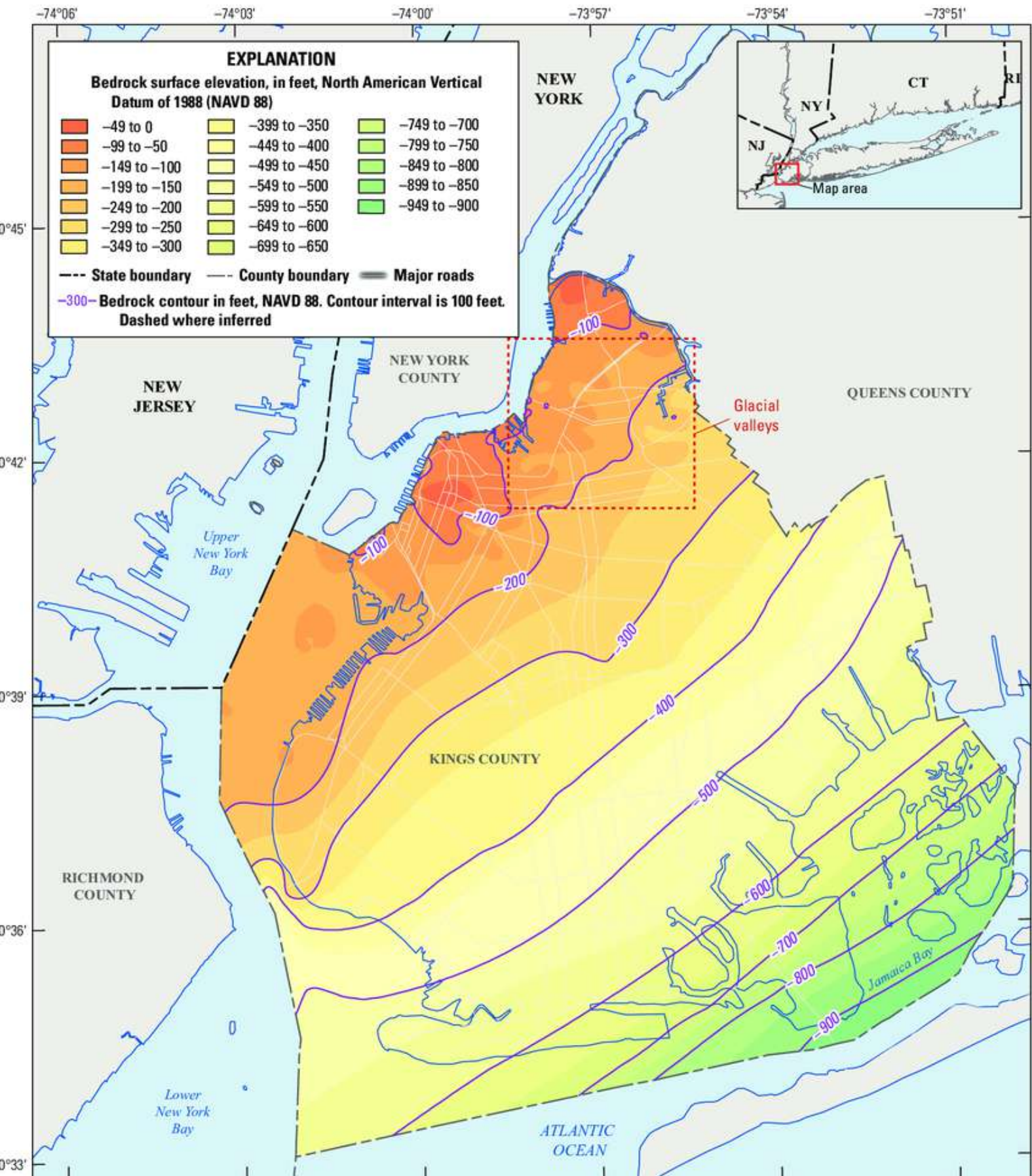


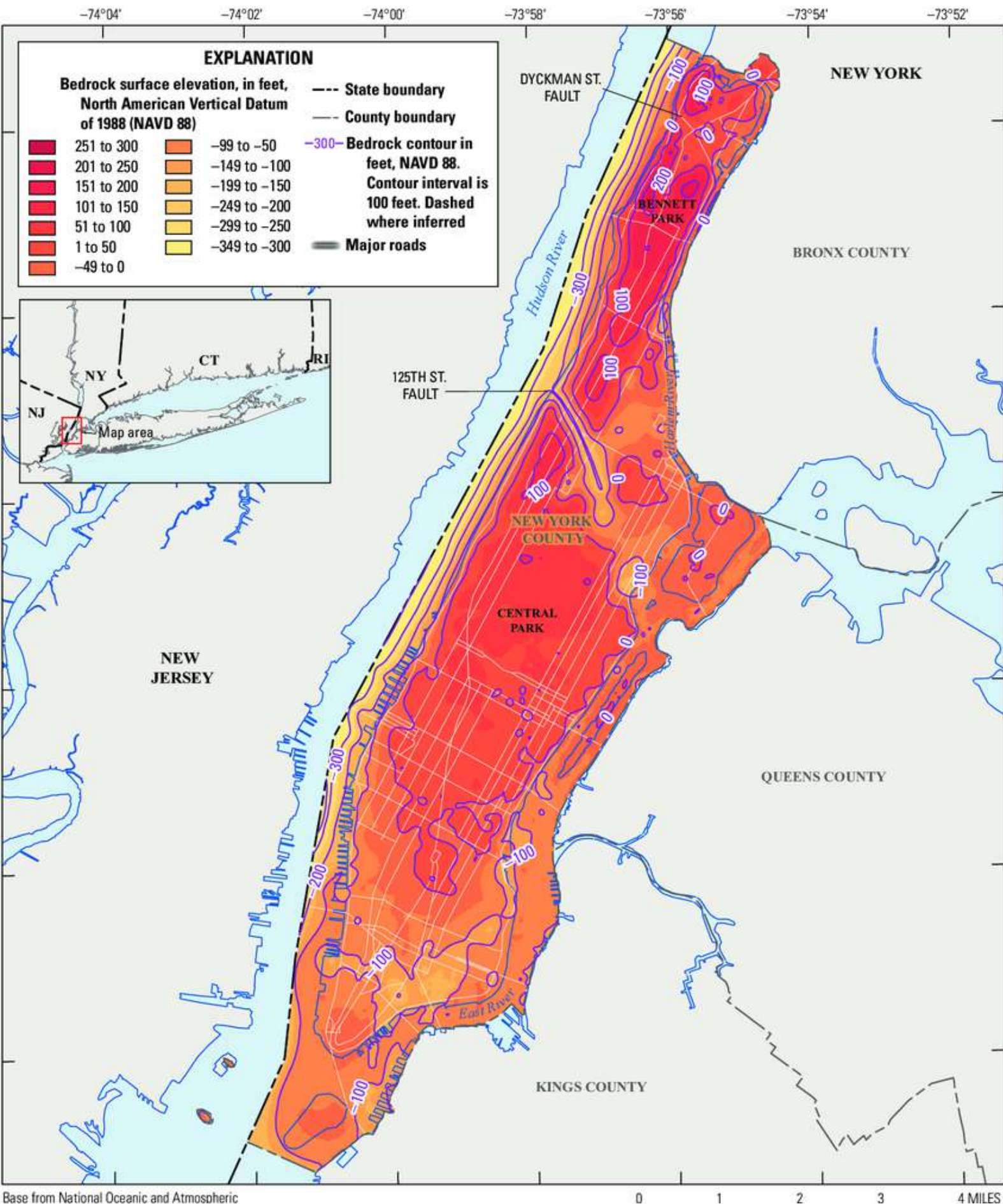
Base from National Oceanic and Atmospheric  
 Administration 1:70,000-scale digital data  
 Universal Transverse Mercator, zone 18N  
 North American Datum of 1983

0 1 2 MILES  
 0 1 2 KILOMETERS

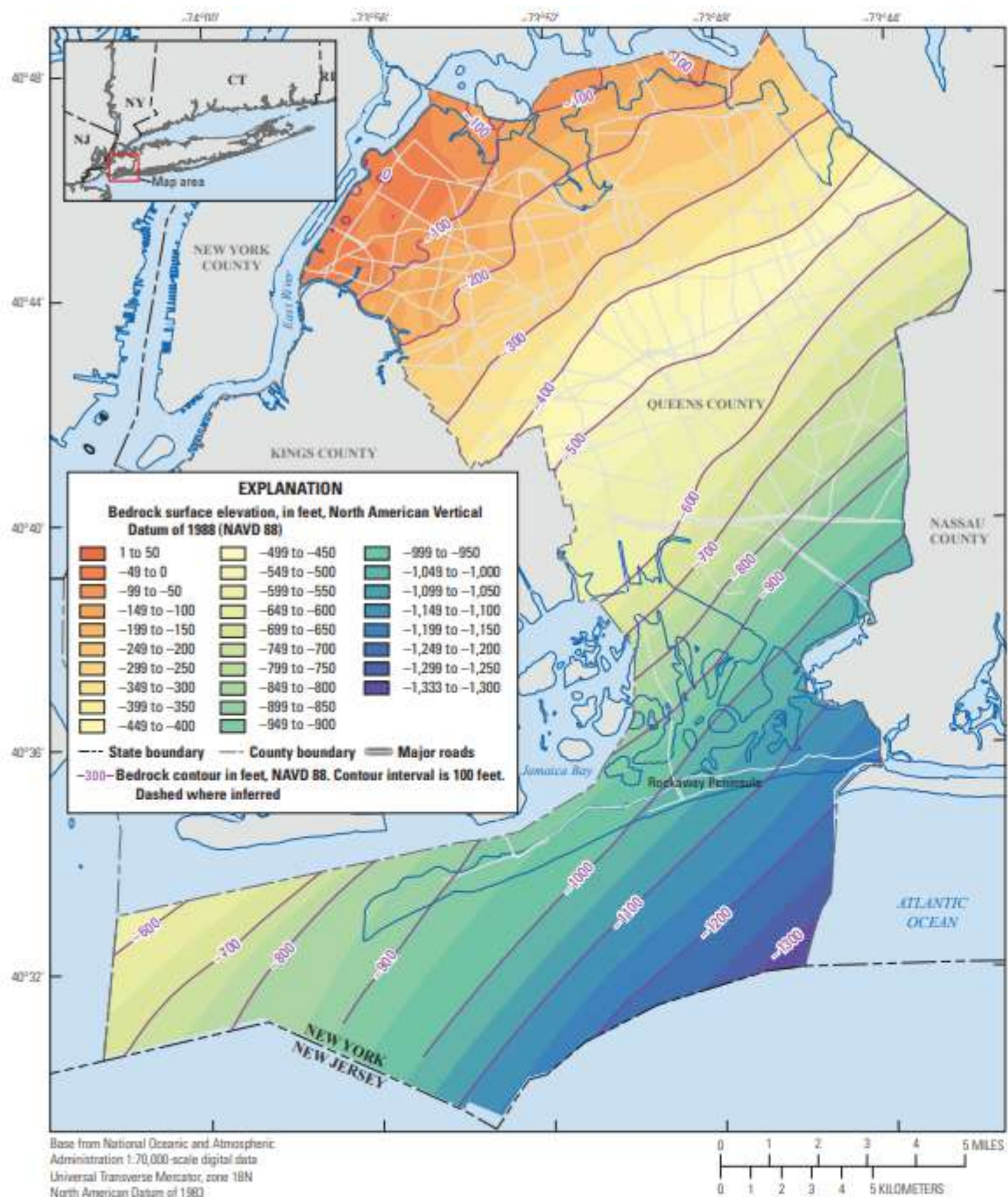




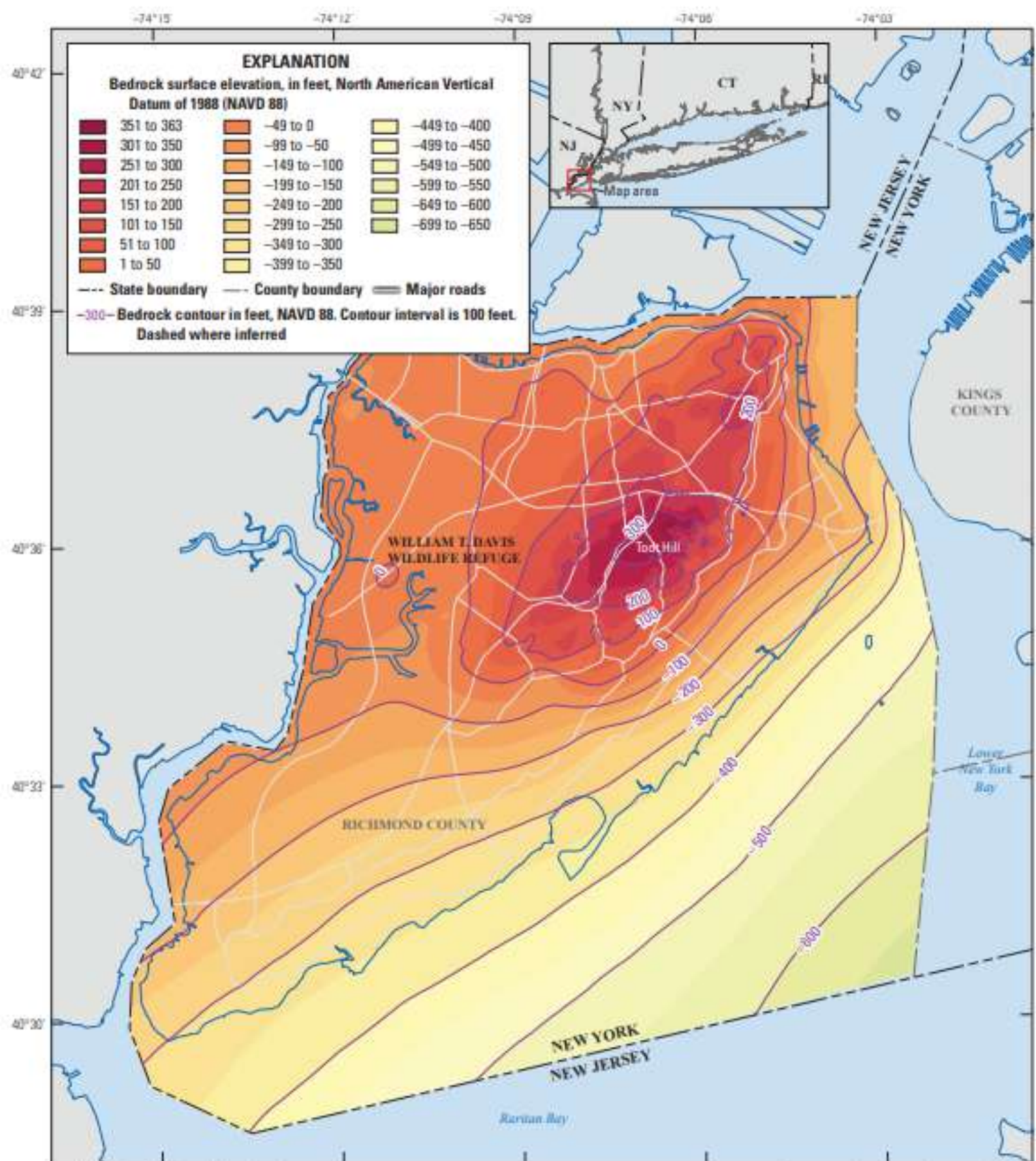












Base from National Oceanic and Atmospheric Administration 1:70,000-scale digital data  
 Universal Transverse Mercator, zone 18N  
 North American Datum of 1983

0 1 2 3 MILES  
 0 1 2 3 KILOMETERS