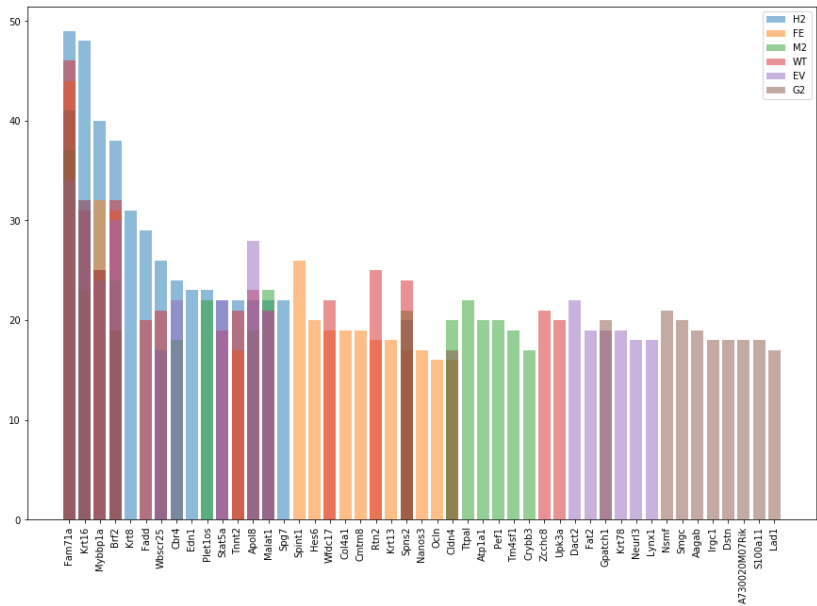
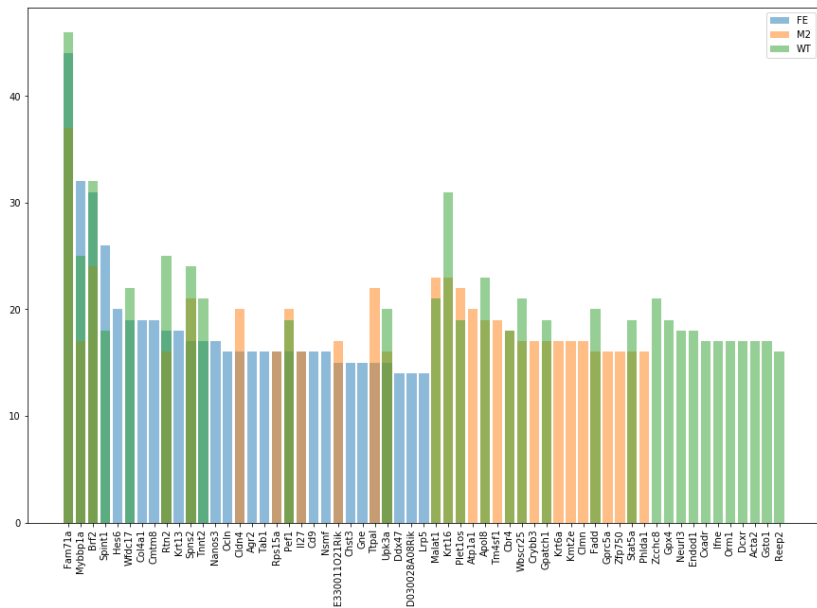


FOXA1 Mutant Chromatin Potential

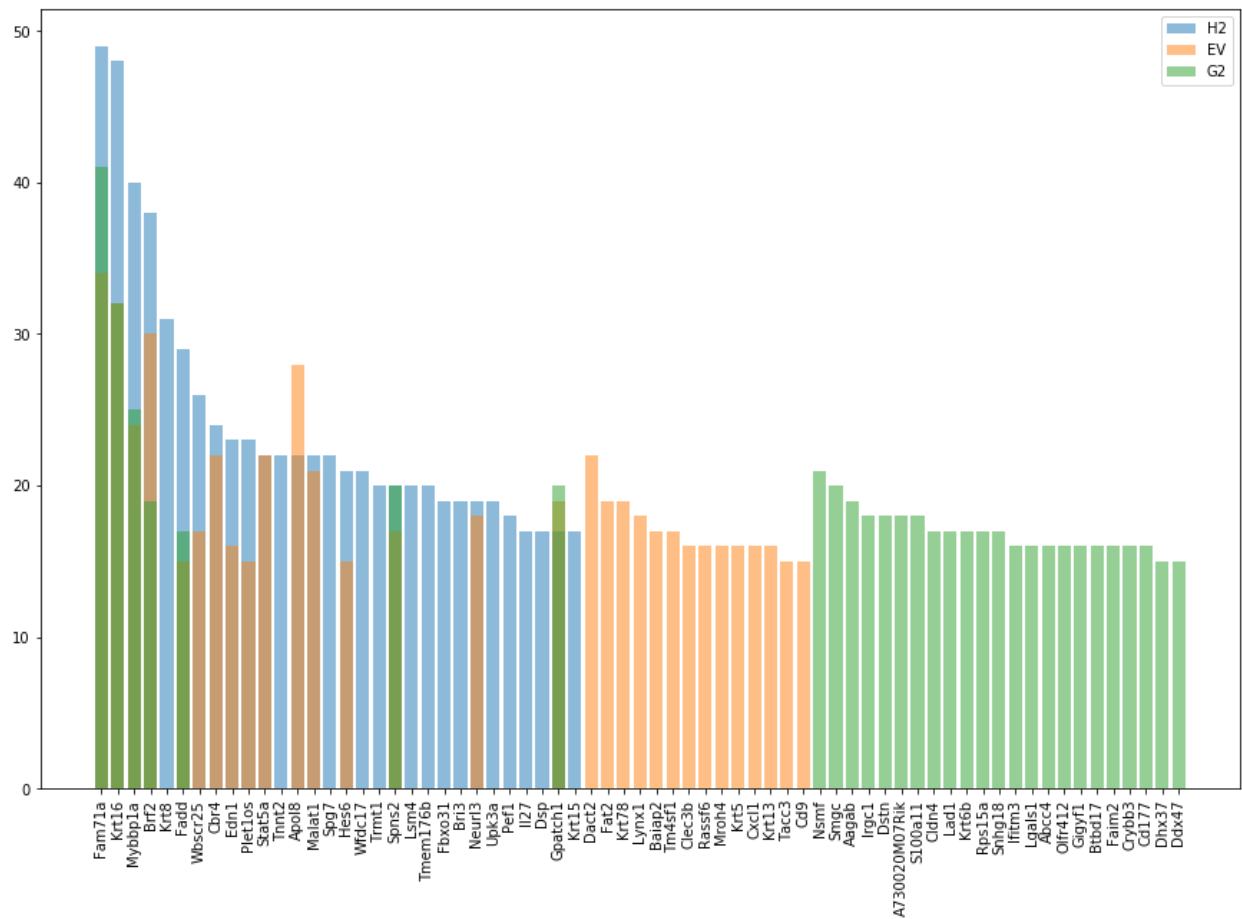
Top DORCs peak counts among each mutant:



Top DORCs peak counts among each mutant with luminal to basal chromatin potential:


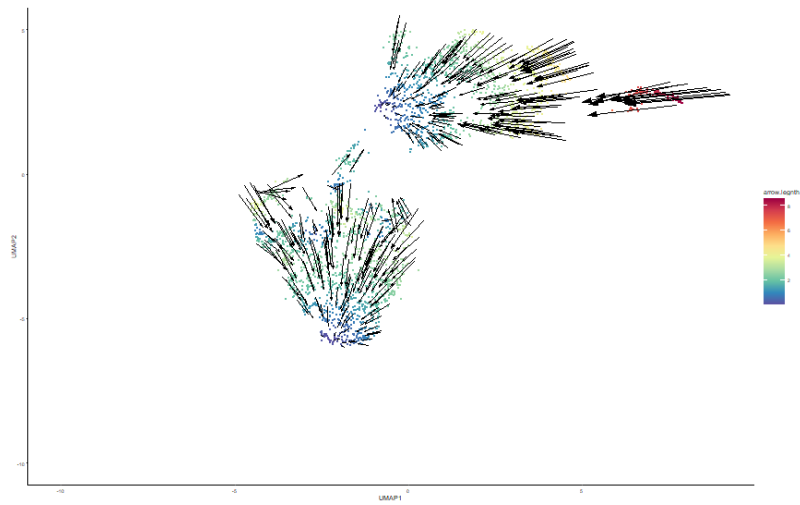
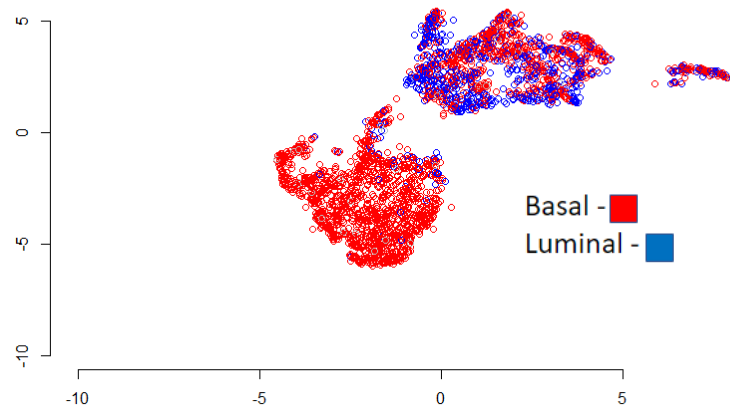


Top DORCs peak counts among each mutant with basal to luminal or no obvious path:

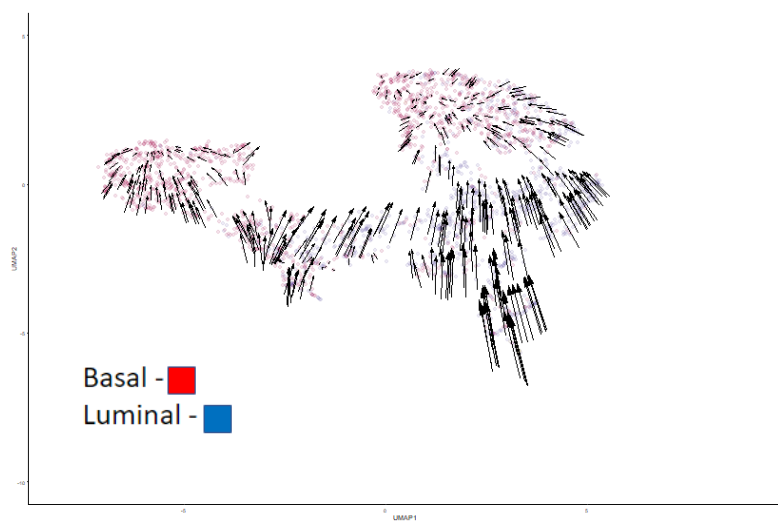

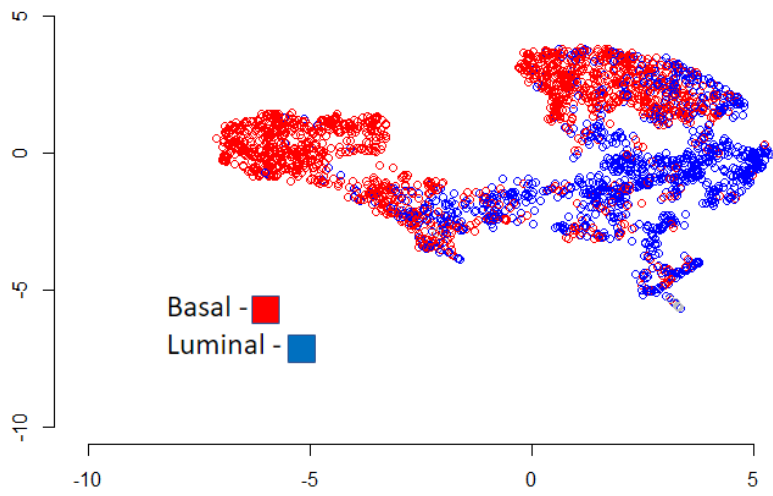


Most variable DORCs between the two groups listed in Differing Dorcs file.


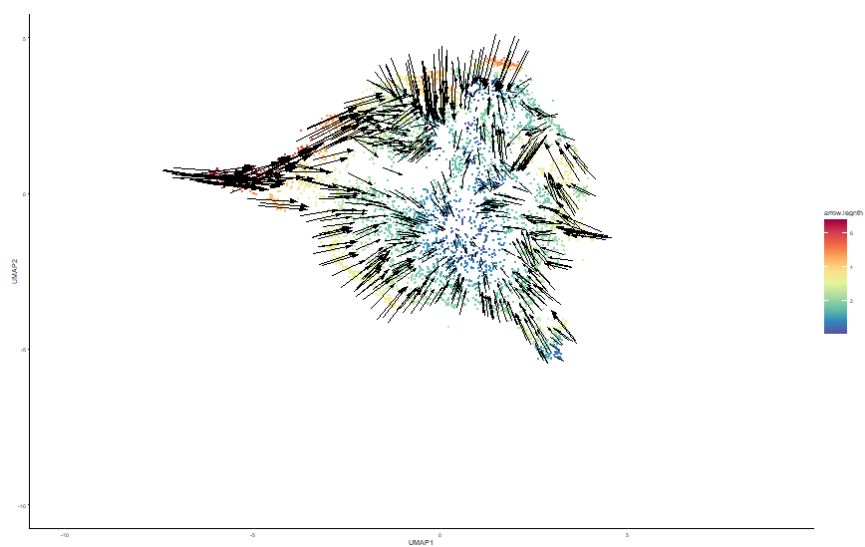
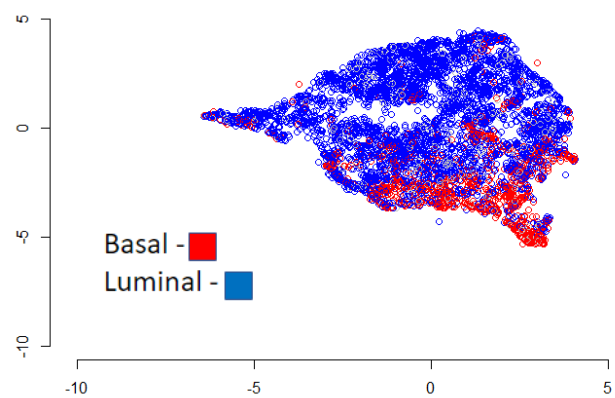
Empty Vector:



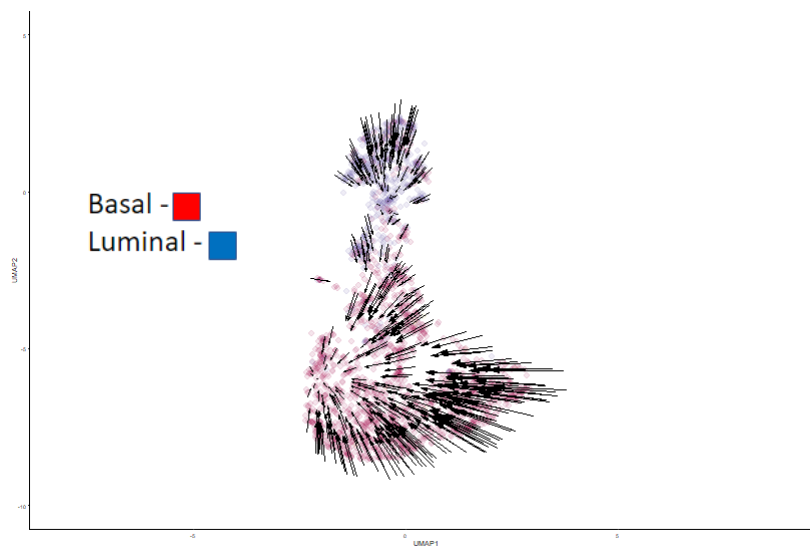
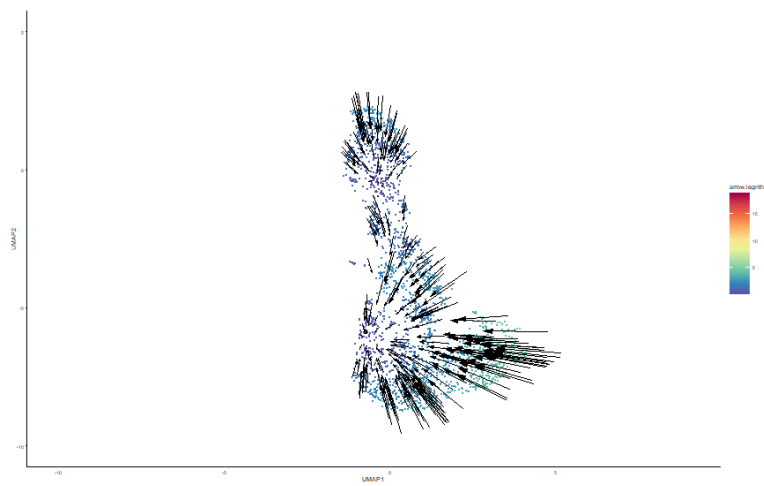
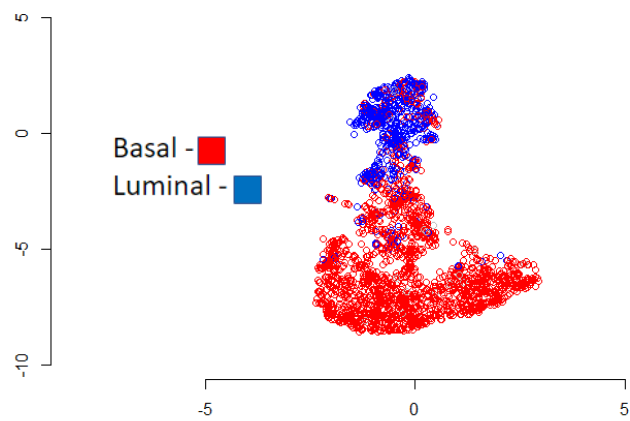
Wild Type:





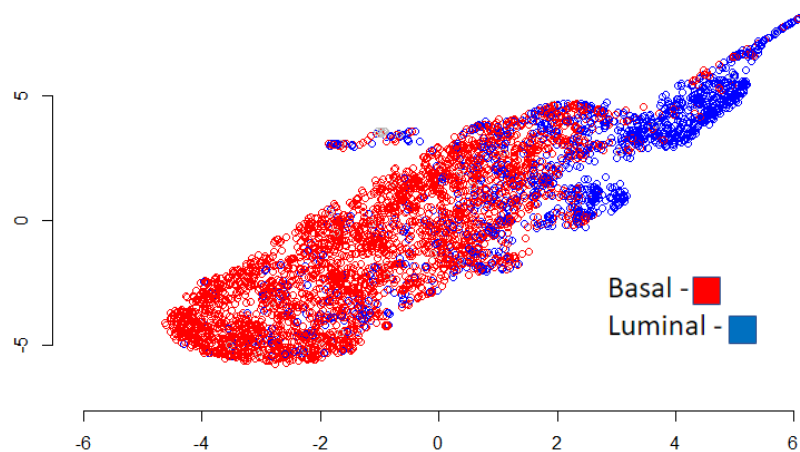
G2:



M2:



FE:



H2 Mutant:

