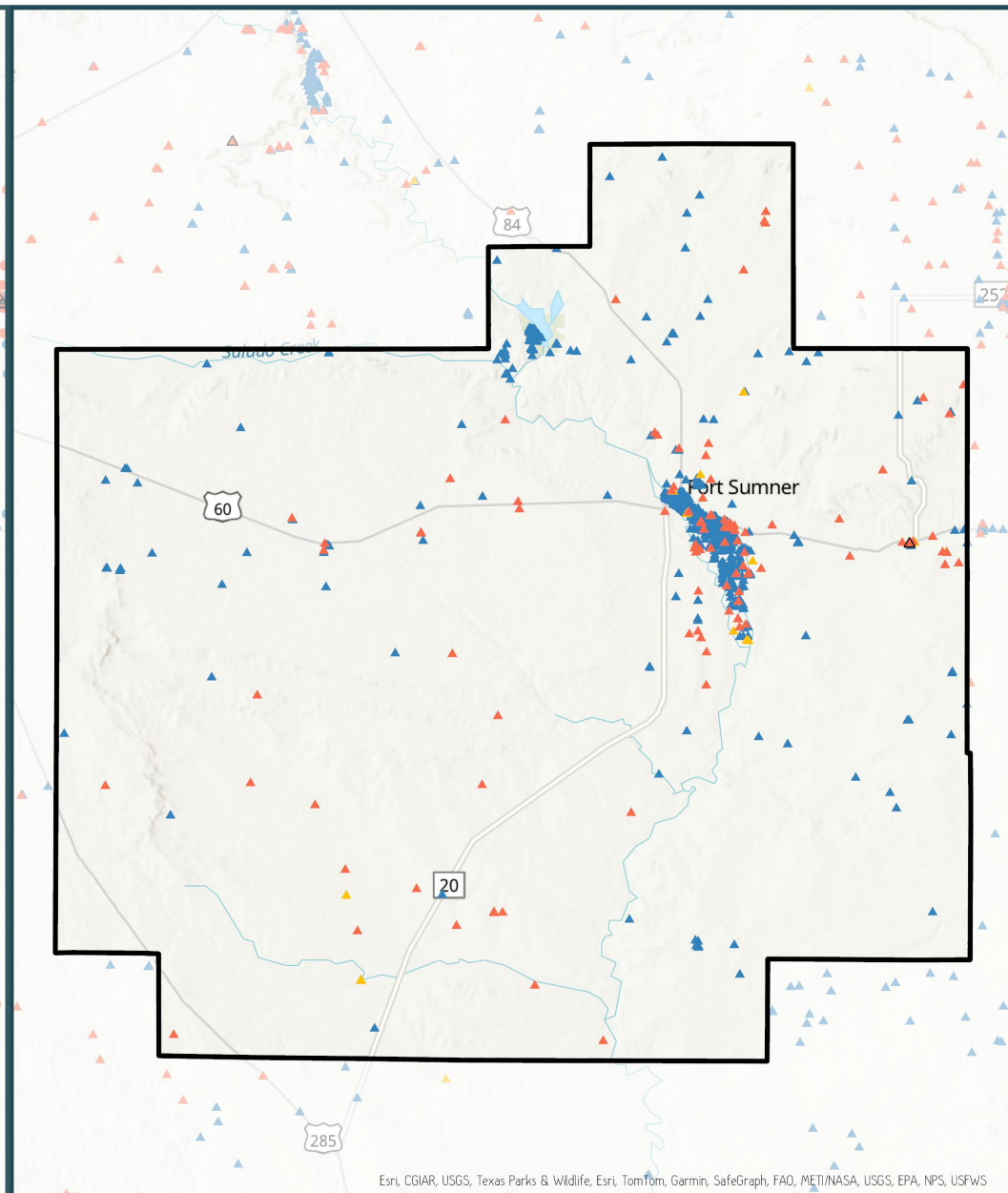
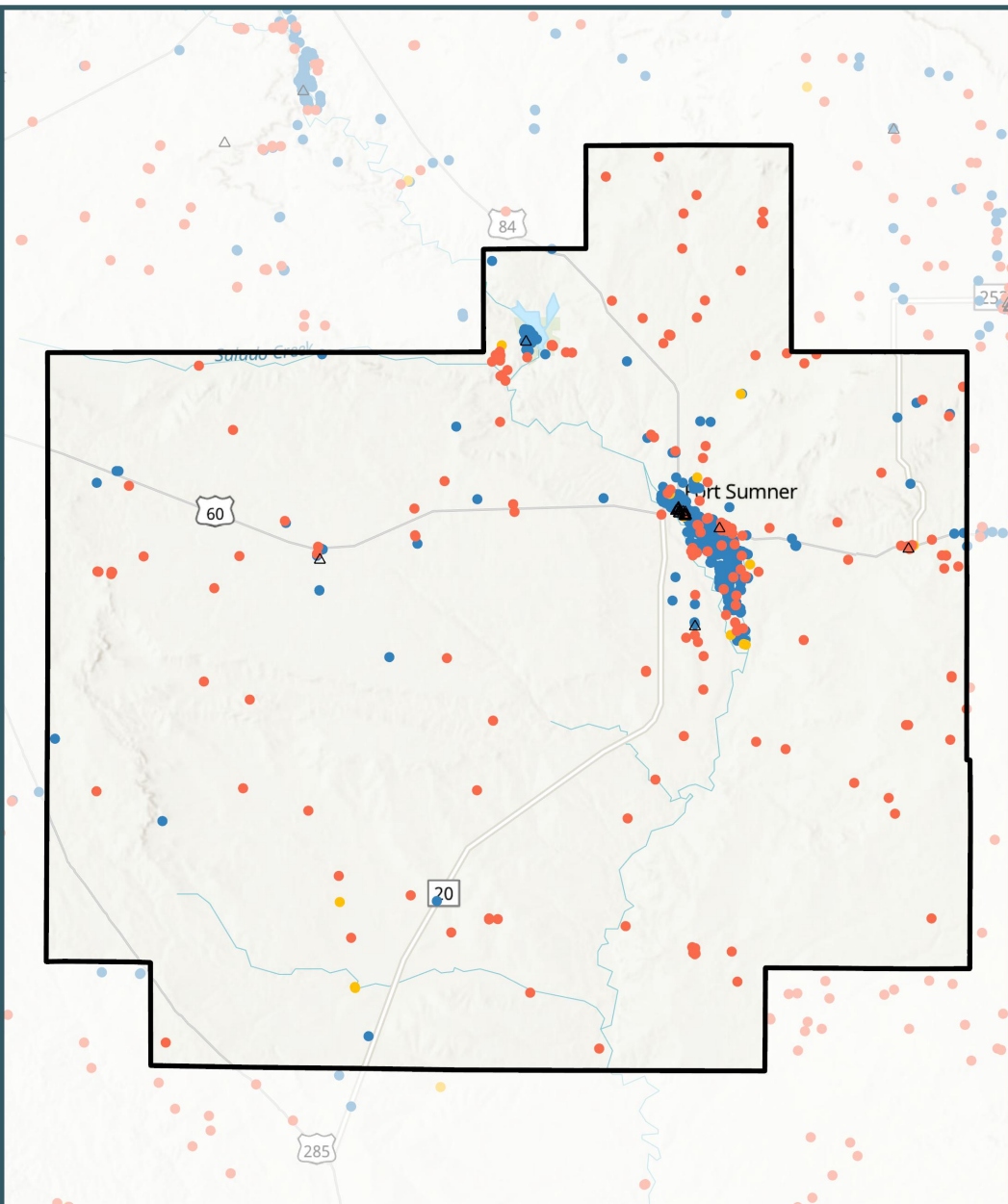




Service Status of BEAD Eligible Locations - De Baca County



Esri, CGIAR, USGS, Texas Parks & Wildlife, Esri, TomTom, Garmin, SafeGraph, FAO, METI/NASA, USGS, EPA, NPS, USFWS

Current Status: FCC BSL (v3.2, as of June 2023, update 11/14/2023)



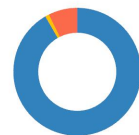
■ Served 86.5% (1,245)

■ Underserved 1.0% (15)

■ Unserved 12.4% (179)

△ Community Anchor Institution (CAI) (24)

BEAD Eligible: Pre-Challenge (FCC Deduplicated 2/27/2024)



■ Served 91.7% (1,319)

■ Underserved 1.0% (14)

■ Unserved 7.4% (106)

△ BEAD Eligible CAIs (1)

A static map, representing the live data which are found here: <https://arcg.is/1jrDnQ>. The map focus is on broadband service availability in New Mexico by county. The left frame shows broadband service availability according to the latest publicly shared data from the Federal Communications Commission (FCC), for service as of June 30, 2023 and as challenged (11/14/2023). The frame on the right shows broadband service availability as it should be once all federal and state grant awards are built. This "deduplication of enforceable commitments" was calculated using the grant data as of 2/7/2024 (federal) and 2/27/2024 (state). Disclaimer: The data in this map is believed to be accurate and current. The map is provided "as-is" without warranties of any kind, either expressed or implied. Connect New Mexico assumes no legal liability or responsibility for the map's accuracy, completeness, or usefulness or for consequential and indirect damages arising from its use.