













- |  |                          |   |         |
|--|--------------------------|---|---------|
|  | Provincial Highway       |  | Highest |
|  | Arterial                 |  | High    |
|  | Collector                |  | Medium  |
|  | Local                    |  | Low     |
|  | Municipal Boundary       |  | Lowest  |
|  | Neighbourhood Boundaries |   |         |
|  | Frequent Transit Routes  |   |         |