

Home Page

NODAL

Features

Pricing

More

Documentation

Help and Support


Log In



Safety evolves. So do our routes.




Traffic, weather, patterns changes all the time and so does a route's safety. Cyclists in cities not only want access to routes that are safe but want to be seen and heard by vehicles. Nodal's platform is precisely designed for that.



Safety-Driven Features



Simple Pricing



Web & Mobile Libraries

Call to action here

Features & Framework

NODAL

Features

Pricing


More

Documentation


Help and Support

Log In


Features & Framework




Designed for Developers




Powerful Toolkit



Perfectly Scalable



Bulletproof Security



Designed for Developers

Clean, ready to use APIs to use in your product.

Scenic Beauty

Route 1

5.72km

15mins

Route 2

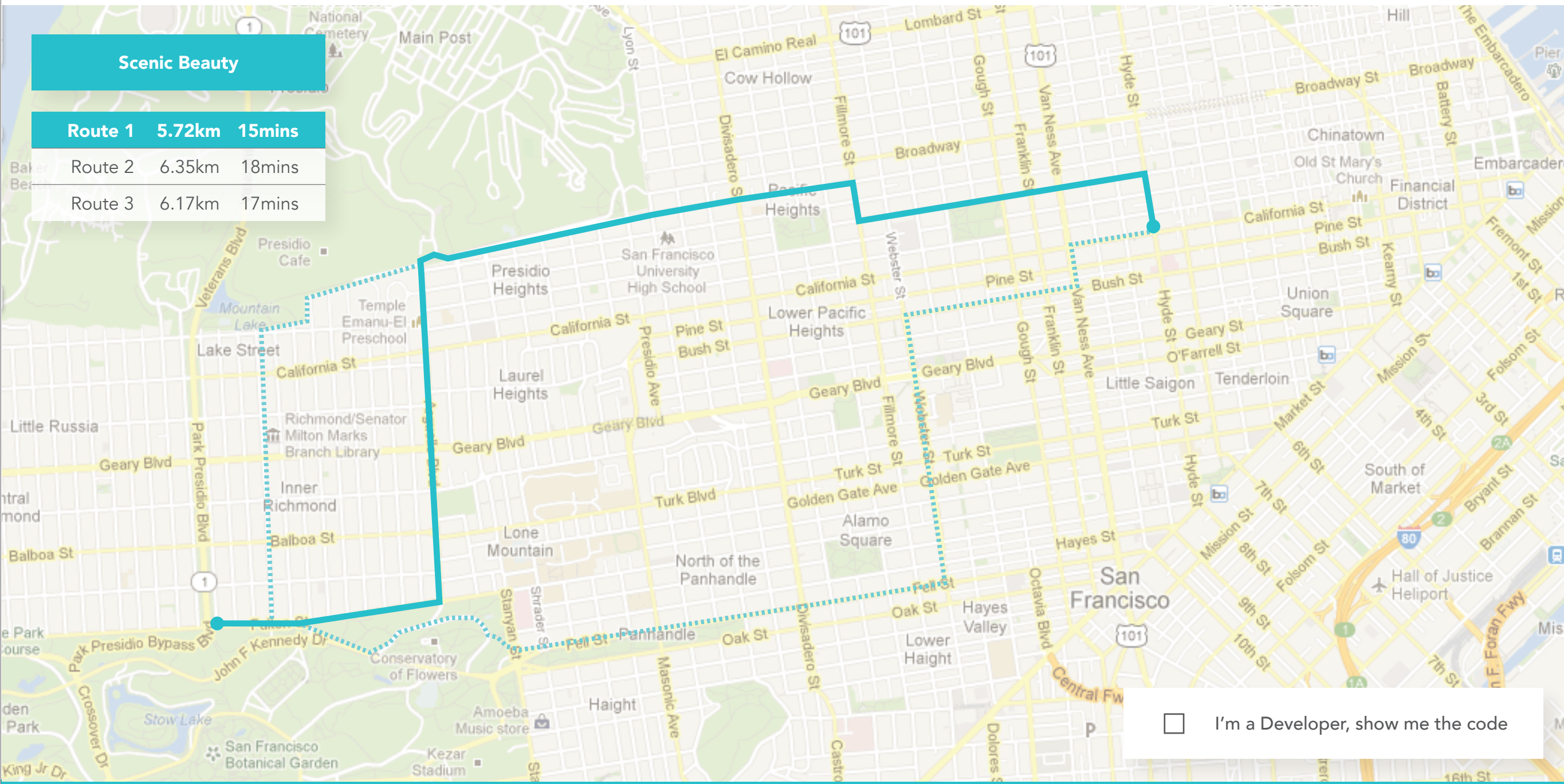
6.35km


18mins

Route 3


6.17km


17mins








Powerful Toolkit












We analyze over forty different environmental attributes that are part of different categories, such as weather, traffic, events, scene, satellite imagery, historical patterns and user preferences.



Perfectly Scalable


The architecture uses two phase analytics:

Streaming Analytics

Analyzes streams of information in real time.

Batch Analytics

Analyzes chunks of structured and unstructured data periodically.



Bulletproof Security & Complete Privacy

All our APIs encrypted and require two step authentication.
We do not store any personal information without explicit consent from the user.

NODAL

About

Jobs

Contact

Privacy & Terms

Copyright Nodal 2015

Colours

- #00B3C2
- #26BFCC
- #72CCD7
- #A3DBE2
- #58595B

Font

- Titles

Avenir Medium

Subtitles

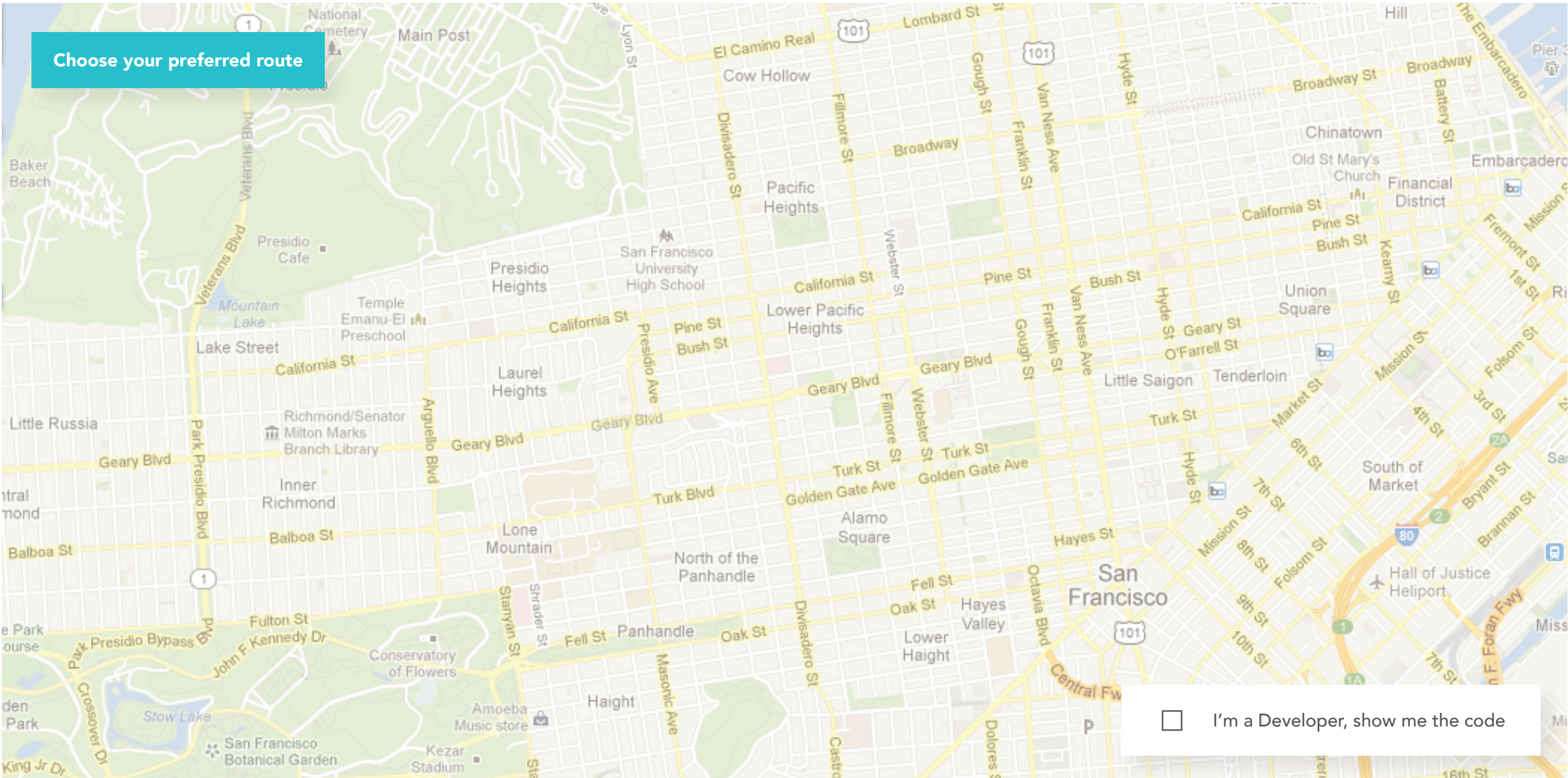
Avenir Medium

Body

Avenir Book

Map Widget

Choose your preferred route



☐ I'm a Developer, show me the code

Choose your preferred route

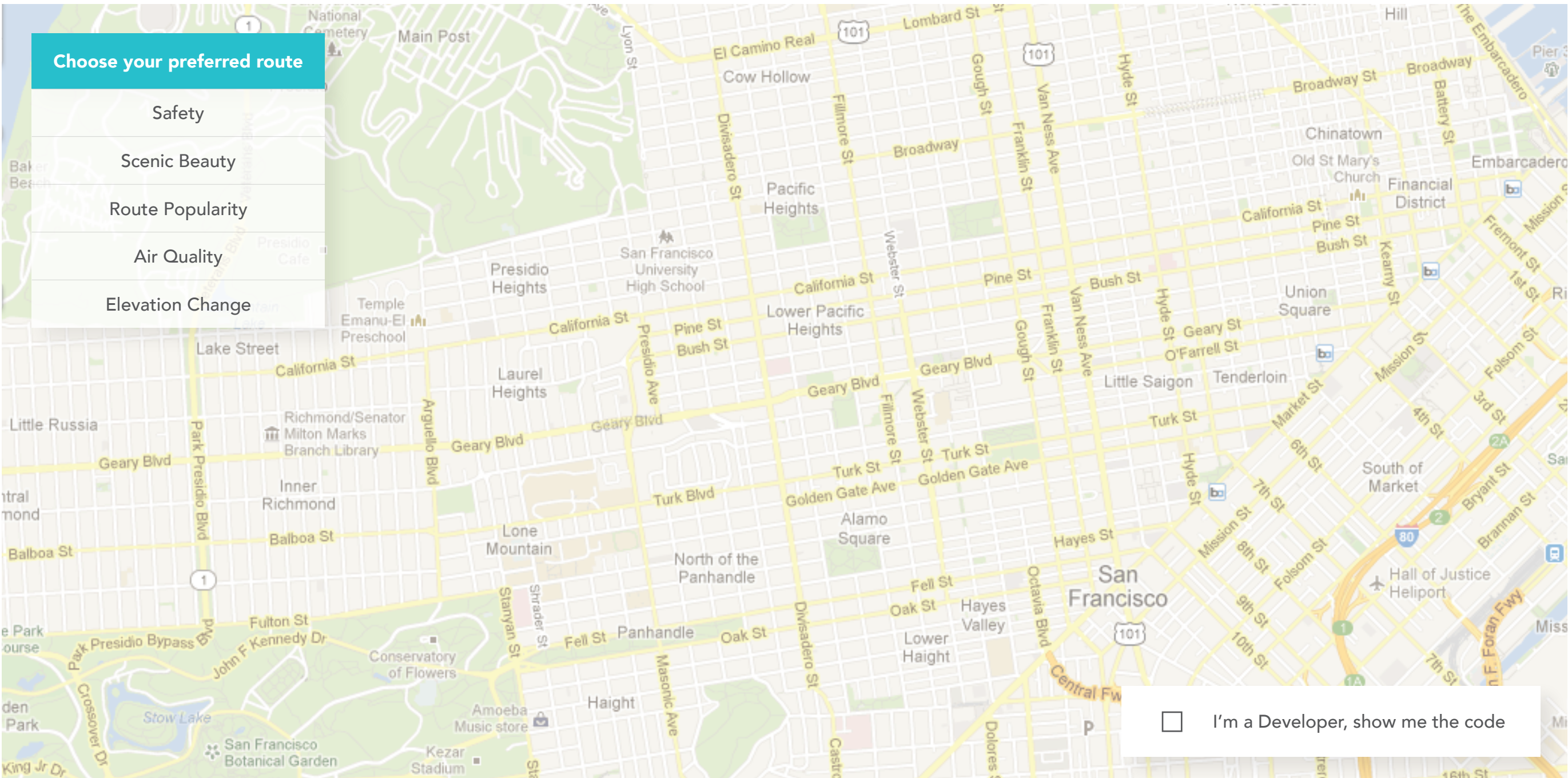
Safety

Scenic Beauty

Route Popularity

Air Quality

Elevation Change



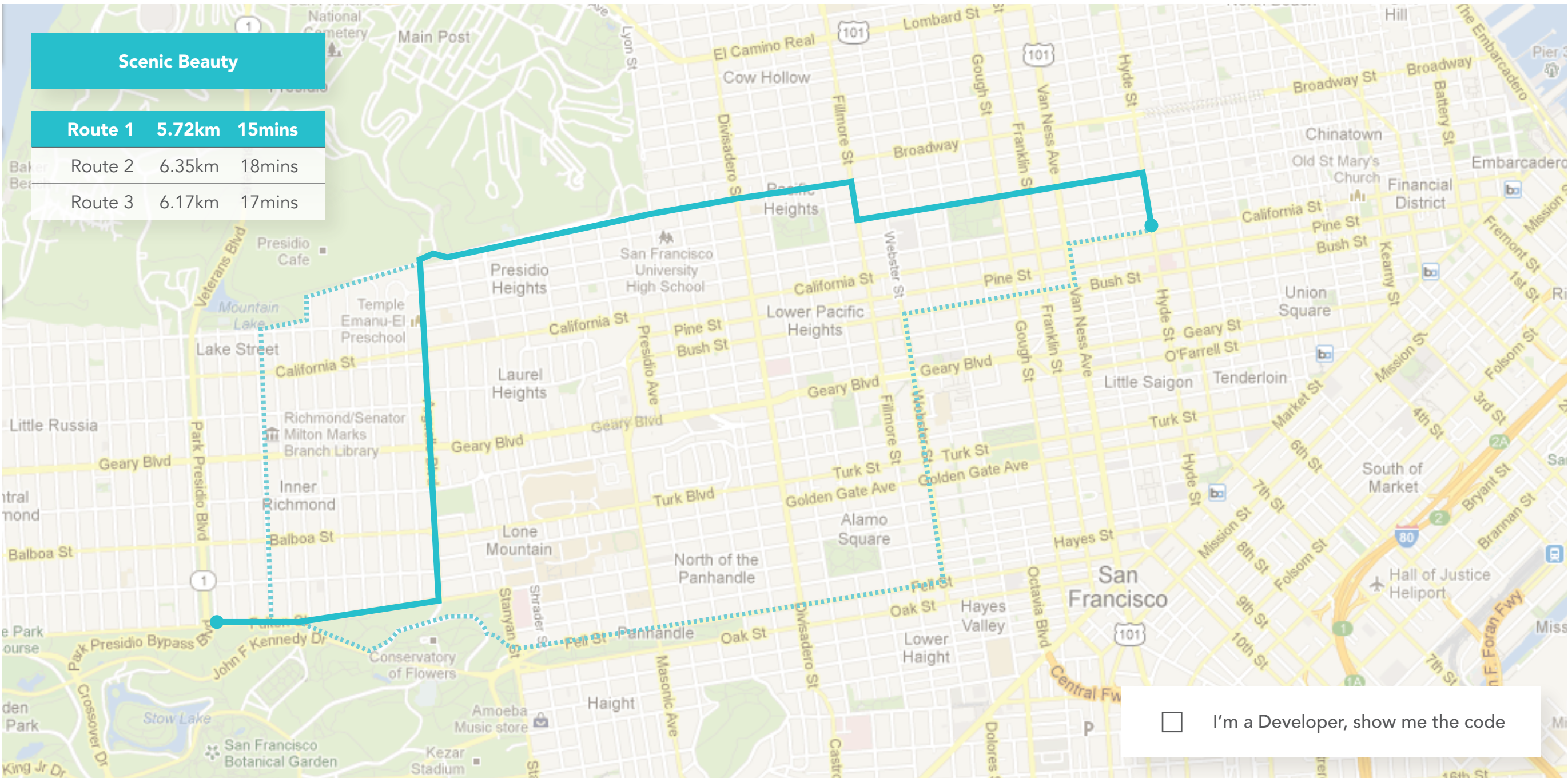
☐ I'm a Developer, show me the code

Scenic Beauty

Route 15.72km15mins

Route 26.35km18mins

Route 36.17km17mins



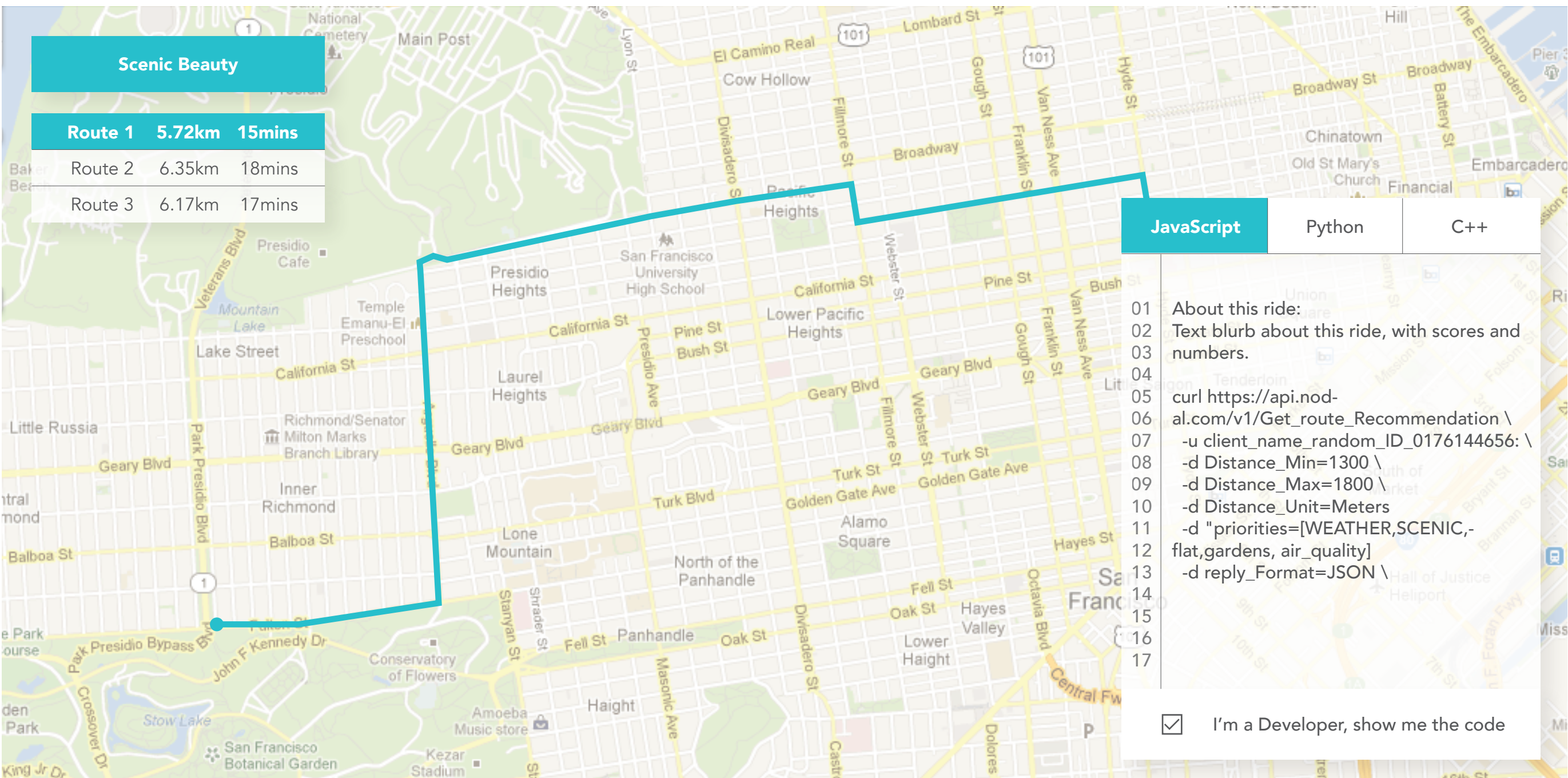
☐ I'm a Developer, show me the code

Scenic Beauty

Route 15.72km15mins

Route 26.35km18mins

Route 36.17km17mins



JavaScript

Python

C++

01

02

03

04

05

06

07

08

09

10

11

12

13

14

15

16

17

About this ride:

Text blurb about this ride, with scores and numbers.

curl https://api.node-al.com/v1/Get_route_Recommendation \

-u client_name_random_ID_0176144656: \

-d Distance_Min=1300 \

-d Distance_Max=1800 \

-d Distance_Unit=Meters

-d "priorities=[WEATHER,SCENIC,-flat,gardens, air_quality]"

-d reply_Format=JSON \

☒ I'm a Developer, show me the code

Home Page : Swipe Images

NODAL

FeaturesPricingMore

DocumentationHelp and SupportLog In

<

A different route for everyone

Our algorithms learn and adapt to individual preferences, creating personalized routes. Whether its minimizing exposure to the sun or avoiding pollution, we'll handle it. Just ask.

>

○ ○ ○ ●

NODAL

FeaturesPricingMore

DocumentationHelp and SupportLog In

<

Journeys designed to challenge

Nodal algorithms will create the most physical-ly demanding routes, if your users care to accept the challenge.

>

○ ○ ● ○

NODAL

FeaturesPricingMore

DocumentationHelp and SupportLog In

<

A calmer way across town

Let Nodal discover and suggest the most beautiful, scenic and stress-free routes for cyclists and runners.

>

○ ● ○ ○

NODAL

FeaturesPricingMore

DocumentationHelp and SupportLog In

<

Safety evolves. So do our routes.

Traffic, weather, incidents... these factors change all the time, and so does a route's safety. Urban cyclists want safer routes, and to be seen and heard by other vehicles. Nodal's platform is precisely designed for that.

>

● ○ ○ ○