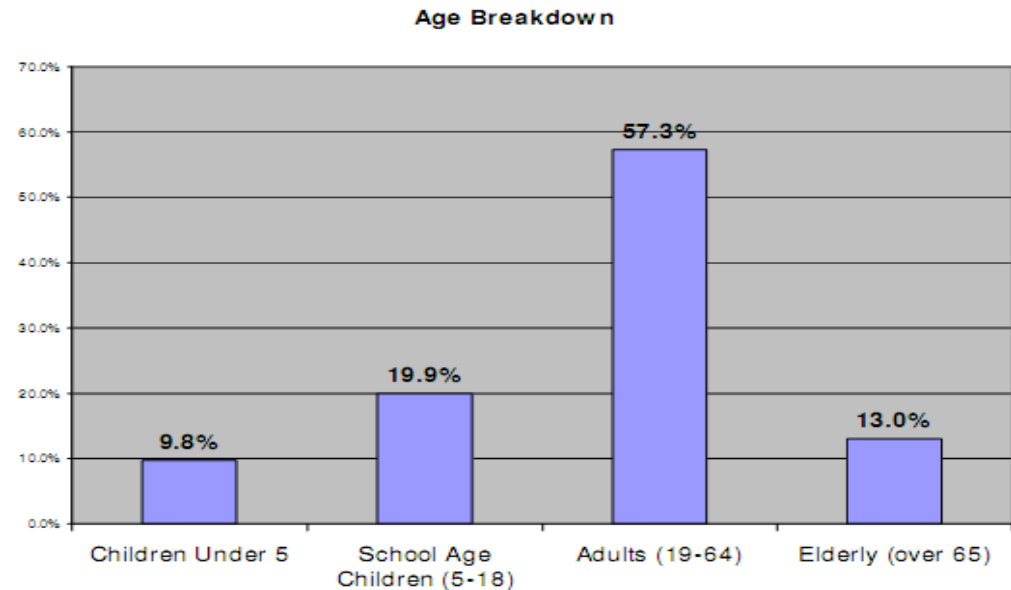
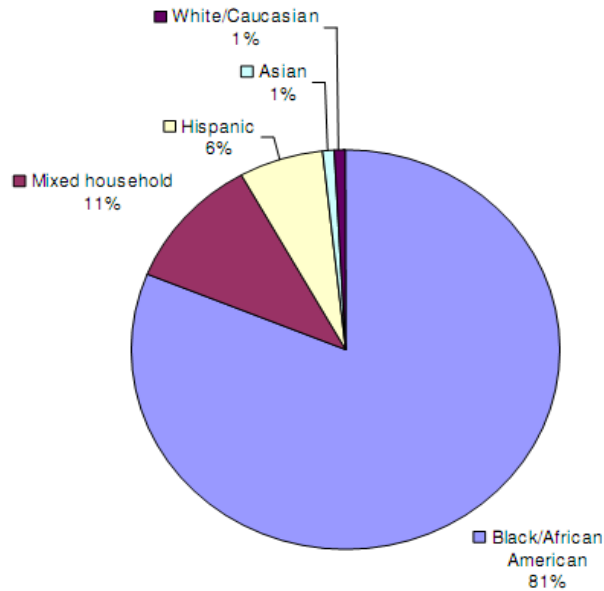


CSI Neighborhood Information Flash: ***The Hoffman Triangle***



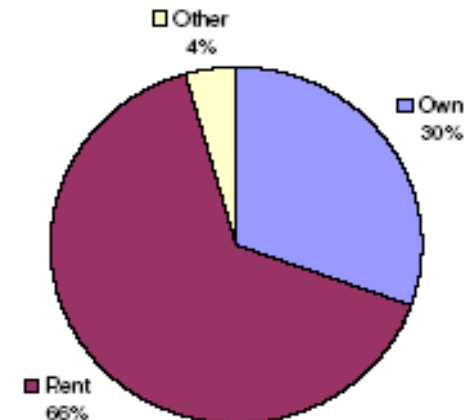
Renter vs. Owner Occupied

Initial Survey Estimates: November 2007

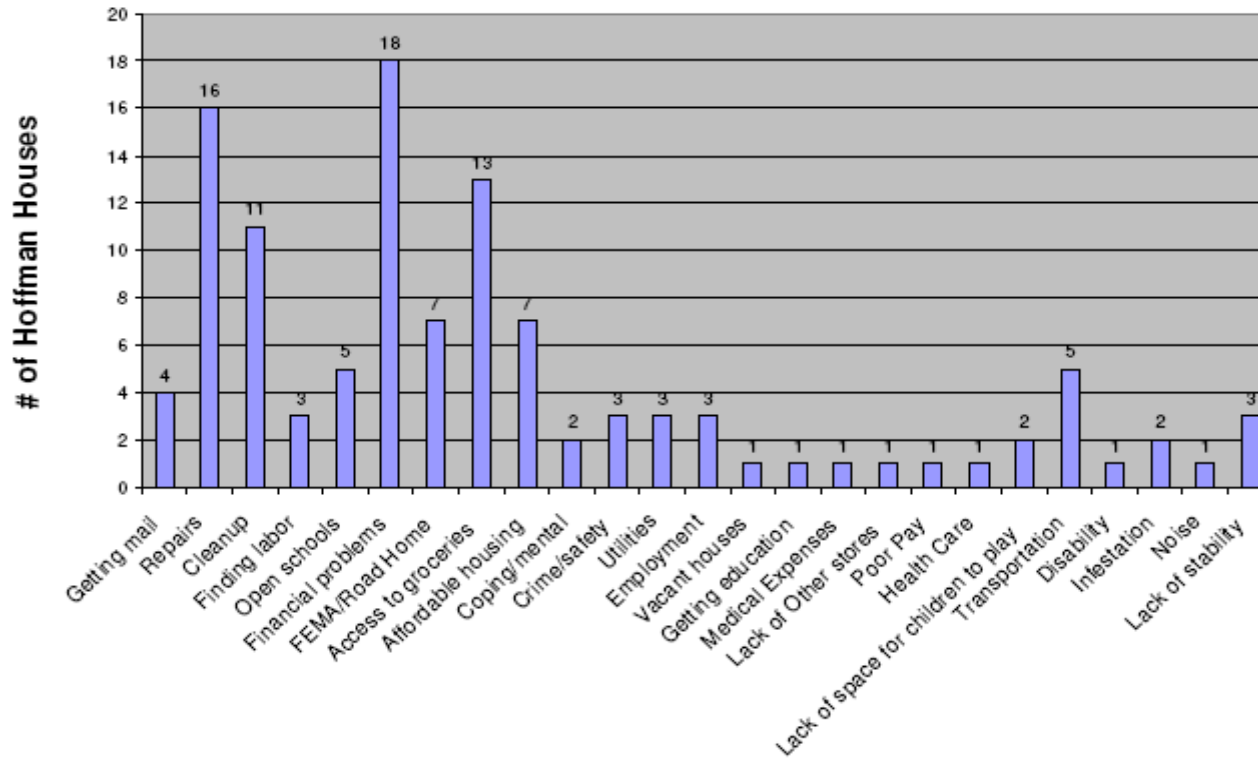
-Total Population: 799 people

-Occupancy rate: 30.2%

-Mean household size: 2.46 people

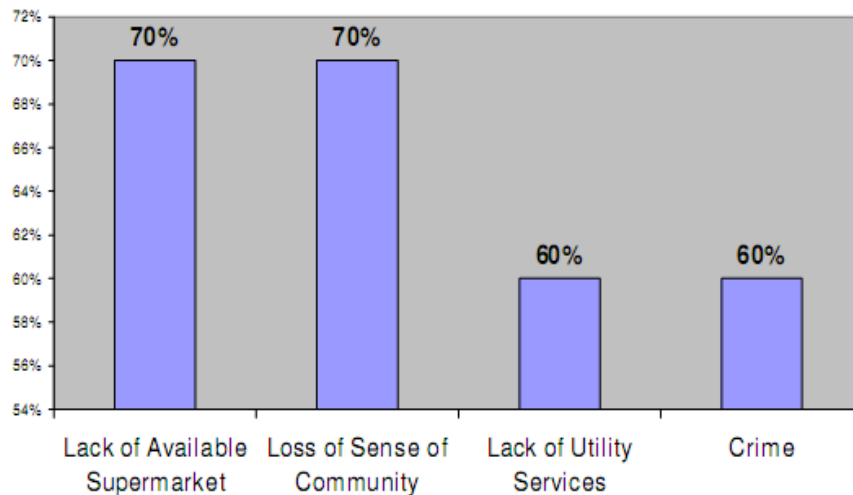


Major Concerns of Hoffman Triangle Residents

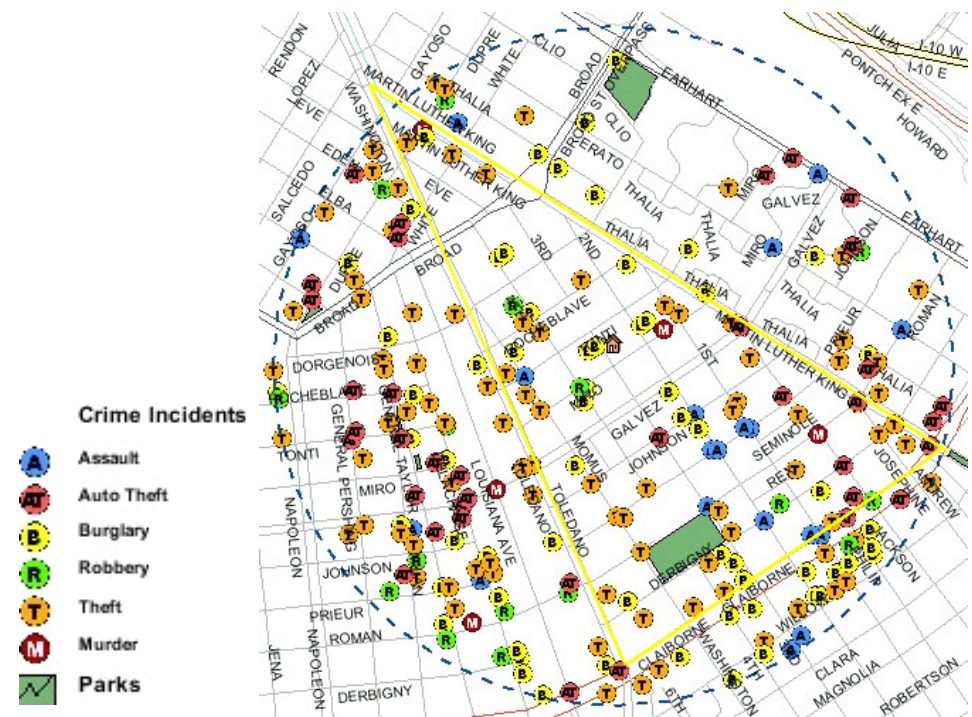


Household Needs

Identified Household Problems in Hoffman in 2006



NOPD calls to Hoffman Triangle Jan-Dec 2007



Office Of Recovery Management Redevelopment Plan: *S. Claiborne Ave and Toledano St.*



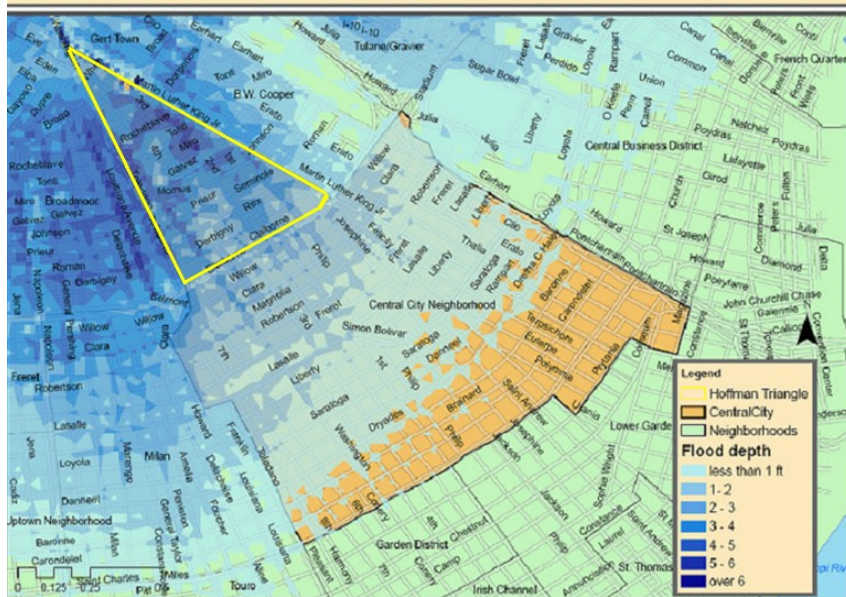
- 1:** Retail Center
- 2:** New Sidewalks
- 3:** S. Derbigny Housing Project
- 4:** Edgar P. Haney Housing Project
- 5:** Taylor Playground
- 6:** Street Improvements
- 7:** Police Substation
- 8:** After School Community Center
- 9:** Wellness & Treatment Facility
- 10:** C.J. Peete Housing Project

Color Key

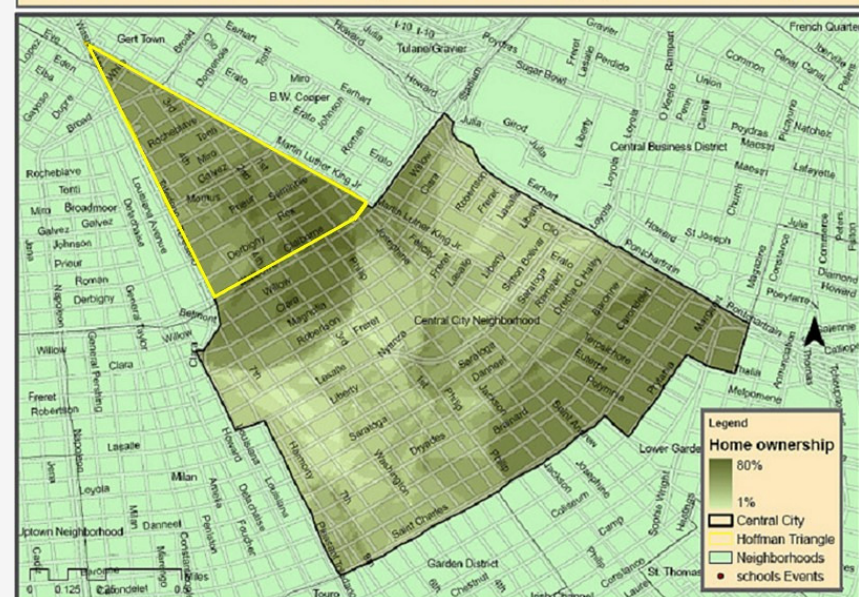
- Commercial
- Housing Trigger Site
- Public/Institutional Facilities
- Green Space
- Infrastructure

Hoffman Triangle Flood Levels and Home Ownership

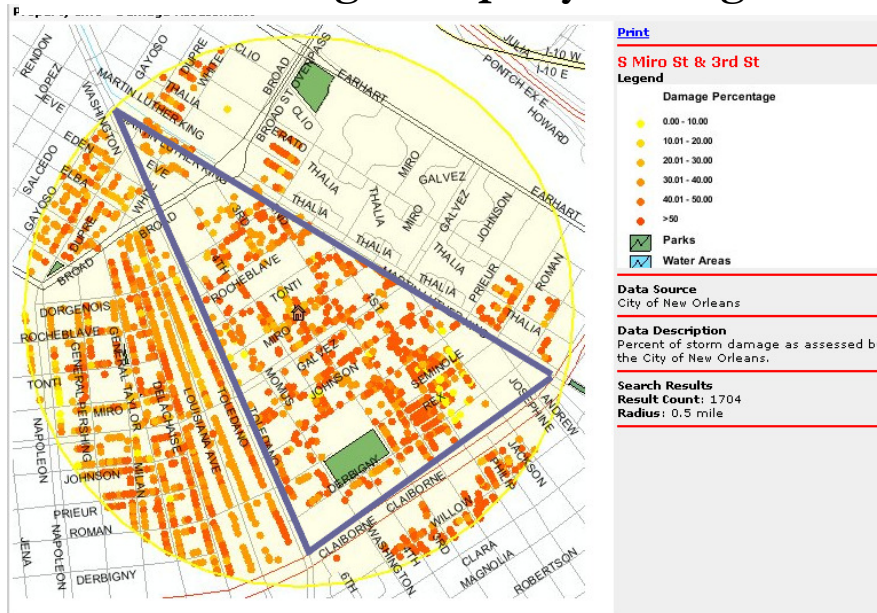
Katrina Flooding in Central City



Estimated Home Ownership in Central City (summer 2006)



Hoffman Triangle Property Damage



Hoffman Triangle Blighted Properties

