






















IMAGES, NUMBERS AND NAMES OF CHARACTERS.

PACK 01.











Table A.1 - Warning Signs

The picture and number sign	Name sign	The picture and number sign	Name sign
 1.1	Railway crossing with barrier	 1.4.1	The approach to the railway crossing
		 1.4.2	
 1.2	Railway crossing without barrier	 1.4.3	
		 1.4.4	
 1.3.1	Single-track railway	 1.4.5	
		 1.4.6	
 1.3.2	Multipath Railway	 1.5	Intersection of tram line









Continued Table A.1

The picture and number sign	Name sign	The picture and number sign	Name sign
 1.6	The intersection of equivalent roads	 1.11.1	Dangerous bend
 1.7	The intersection roundabouts	 1.11.2	
 1.8	Traffic Light regulation	 1.12.1	Dangerous bend
 1.9	Drawbridge	 1.12.2	
 1.10	Check out the promenade	 1.13	Steep descent

Continued Table A.1

The picture and number sign	Name sign	The picture and number sign	Name sign
<div><p>1.14</p></div>	EFWU _L T	<div><p>1.19</p></div>	Dangerous roadside
<div><p>1.15</p></div>	Slippery road	<div><p>1.20.1</p></div>	Road narrows
<div><p>1.16</p></div>	Rough road	<div><p>1.20.2</p></div>	
<div><p>1.17</p></div>	Artificial roughness	<div><p>1.20.3</p></div>	
<div><p>1.18</p></div>	Выброс гравия	<div><p>1.21</p></div>	Two-way traffic

Continued Table A.1

The picture and number sign	Name sign	The picture and number sign	Name sign
 <p>1.22</p>	Crosswalk	 <p>1.26</p>	Is distilled cattle
 <p>1.23</p>	Children	 <p>1.27</p>	Wild animals
 <p>1.24</p>	Intersection with the bike path	 <p>1.28</p>	Falling rocks
 <p>1.25</p>	Road construction	 <p>1.29</p>	cross wind

End Table A.1

















The picture and number sign	Name sign	The picture and number sign	Name sign
<div><p>1.30</p></div>	Low-flying aircraft	<div><p>1.34.1</p></div>	
<div><p>1.31</p></div>	Tunnel	<div><p>1.34.2</p></div>	
<div><p>1.32</p></div>	Congestion		The direction of rotation
<div><p>1.33</p></div>	Other dangers	<div><p>1.34.3</p></div>	

Table A.2 - Signs Priority

The picture and number sign	Name sign	The picture and number sign	Name sign
<div></div> <div>2.1</div>	The main road	<div></div> <div>2.3.3</div>	Junction of secondary road
<div></div> <div>2.2</div>	End of main road	<div></div> <div>2.3.4</div>	
<div></div> <div>2.3.1</div>	The intersection with secondary road	<div></div> <div>2.3.5</div>	
<div></div> <div>2.3.2</div>	Junction of secondary road	<div></div> <div>2.3.6</div>	
		<div></div> <div>2.3.7</div>	

End Table A.2

























The picture and number sign	Name sign	The picture and number sign	Name sign
<div> 2.4</div>	Make way	<div> 2.6</div>	The advantage of of oncoming traffic
<div> 2.5</div>	Movement without a stopis prohibited	<div> 2.7</div>	The advantage over oncoming traffic











Table A3 - Prohibiting signs

The picture and number sign	Name sign	The picture and number sign	Name sign
 3.1	Entry prohibited in	 3.6	Tractor driving is prohibited
 3.2	Movement Prohibition	 3.7	Driving with a trailer is prohibited
 3.3	The movement driven vehicles is prohibited	 3.8	The movement of animal-drawn vehicles is prohibited
 3.4	Truck movement is prohibited	 3.9	Biking movement is prohibited
 3.5	Movement of motorcycles is prohibited	 3.10	Pedestrian traffic is prohibited






Continued Table A3

The picture and number sign	Name sign	The picture and number sign	Name sign
 3.11	Limiting weight	 3.16	Limiting the minimum distance
 3.12	Limiting weight falling on the vehicle axle	 3.17.1	Customs
 3.13	Limiting heights	 3.17.2	Danger
 3.14	Limit width	 3.17.3	Control
 3.15	Limiting the length of	 3.18.1	Turn right denied

Continued Table A3

The picture and number sign	Name sign	The picture and number sign	Name sign
 3.18.2	Turn left prohibited	 3.23	End of prohibition of overtaking for goods vehicles
 3.19	U-turn prohibited	 3.24	Speed limit
 3.20	Overtaking is prohibited	 3.25	End of maximum speed limit
 3.21	End of prohibition of overtaking	 3.26	Beep prohibited
 3.22	Overtaking trucks prohibited	 3.27	Stop is forbidden

End Table A3

The picture and number sign	Name sign	The picture and number sign	Name sign
 3.28	No parking	 3.31	The end of all restrictions
 3.29	No parking on odd days of the month	 3.32	Movement of vehicles with dangerous goods is prohibited
 3.30	No parking on even days of the month		