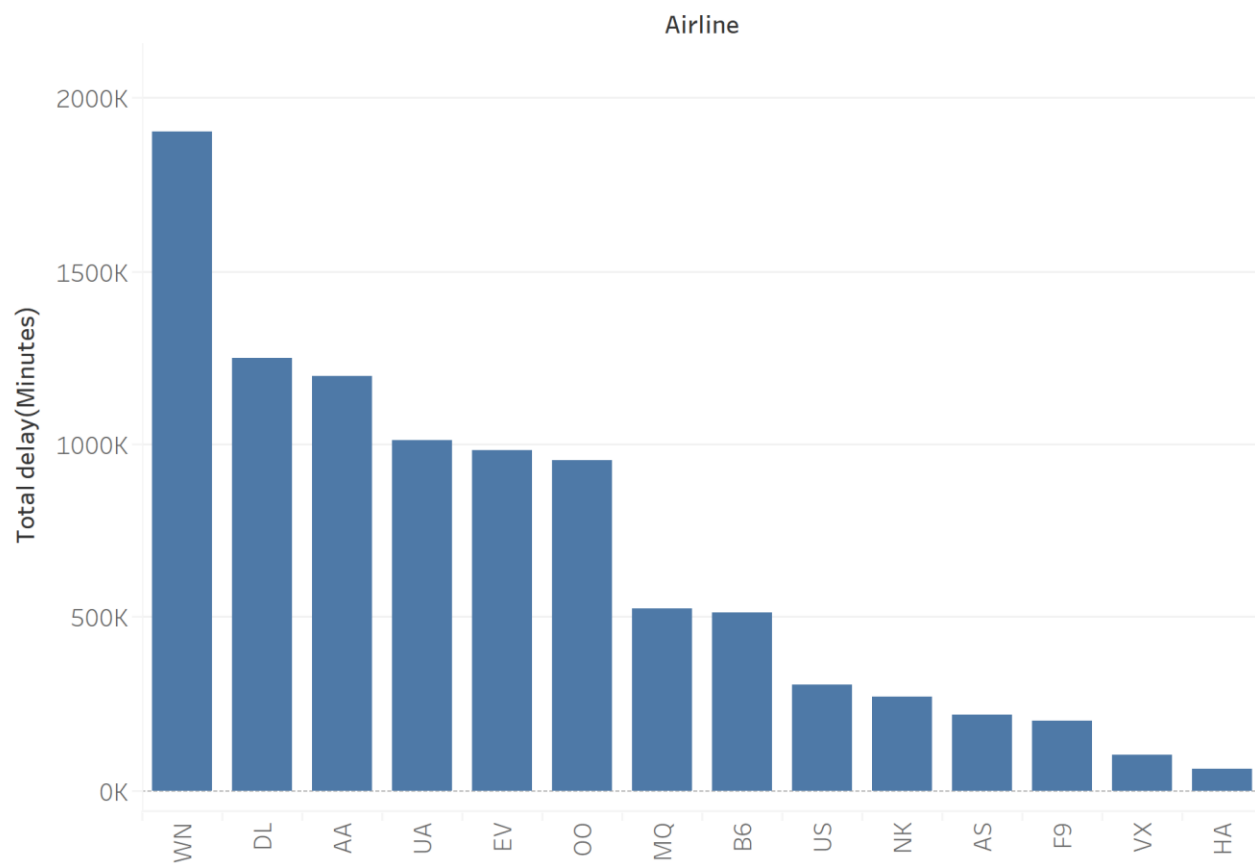


Flight_Project_Tableau

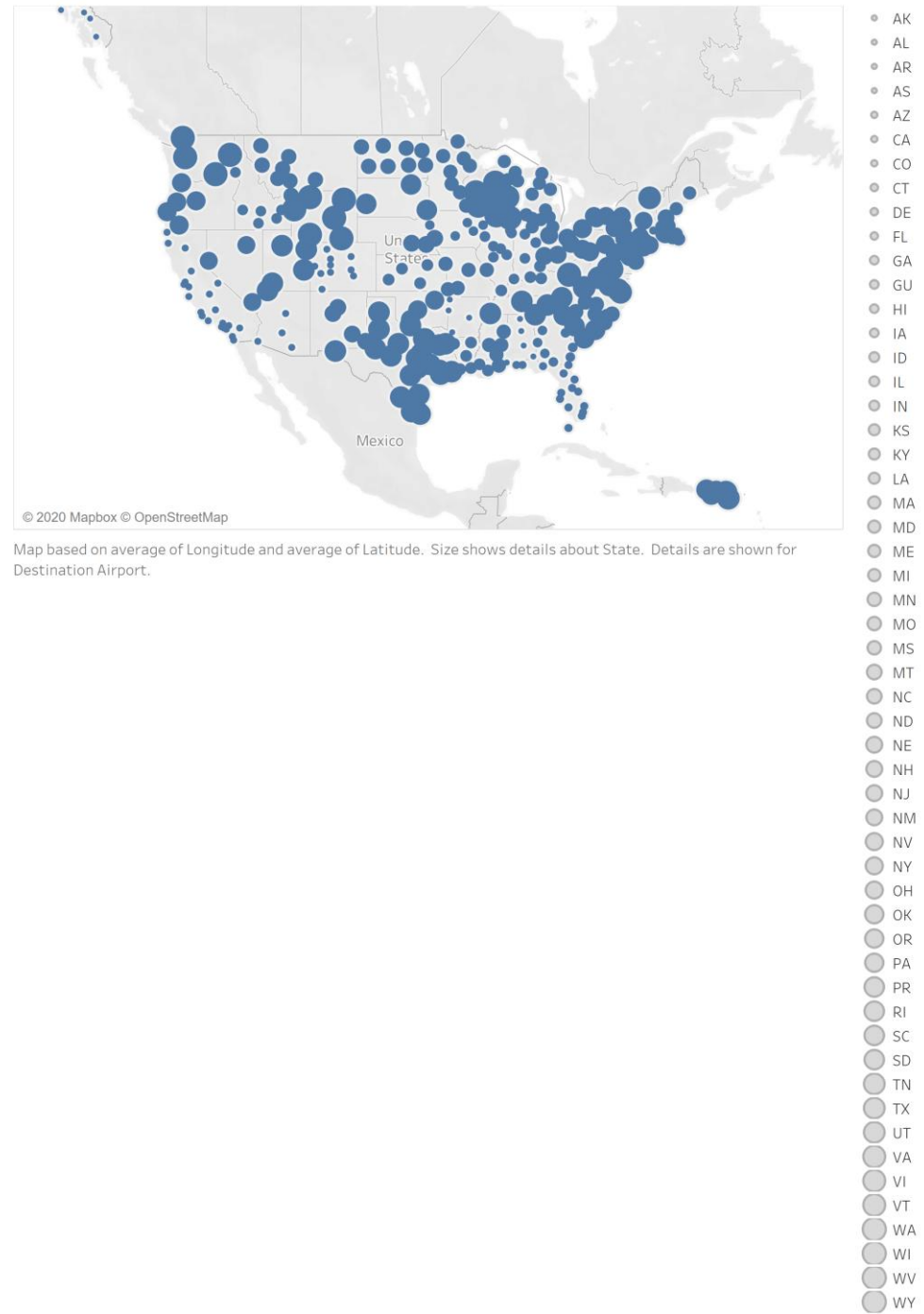
File created on: 3/4/2020 4:47:39 PM

Delay as per airlines

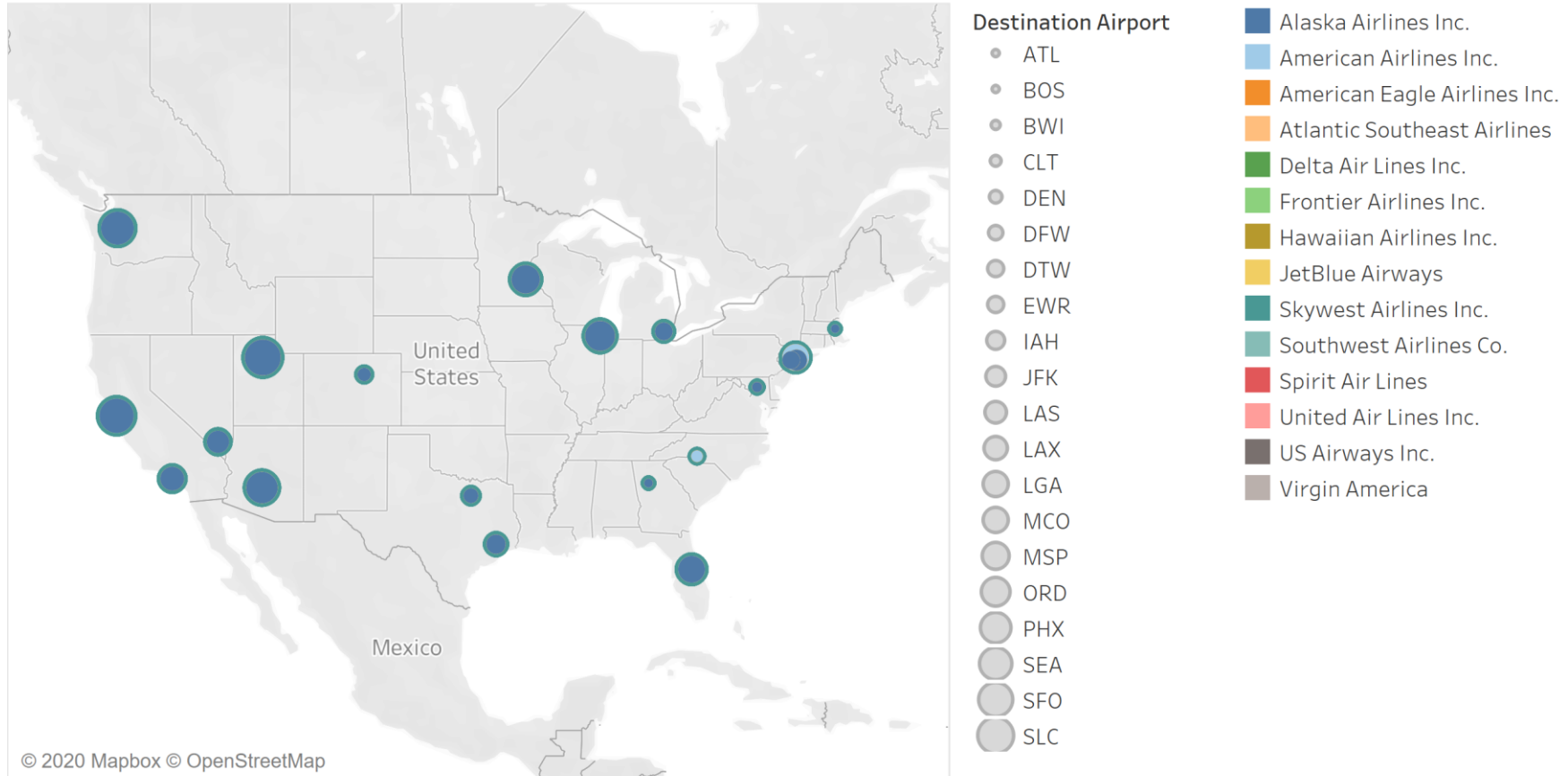


Sum of ABS([Arrival Delay])+ABS([Departure Delay]) for each Airline.

Delays_airport

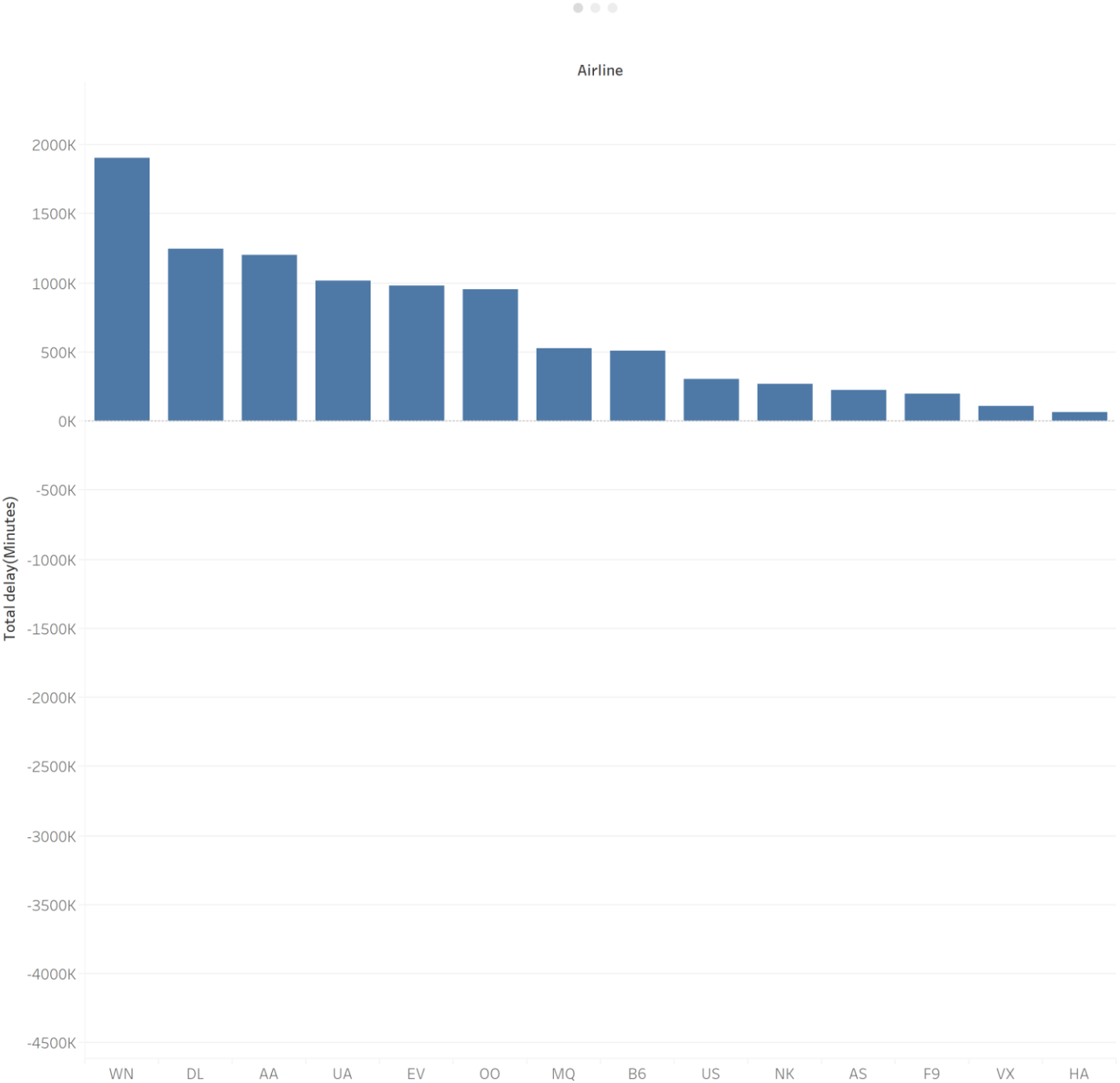


Popular airports

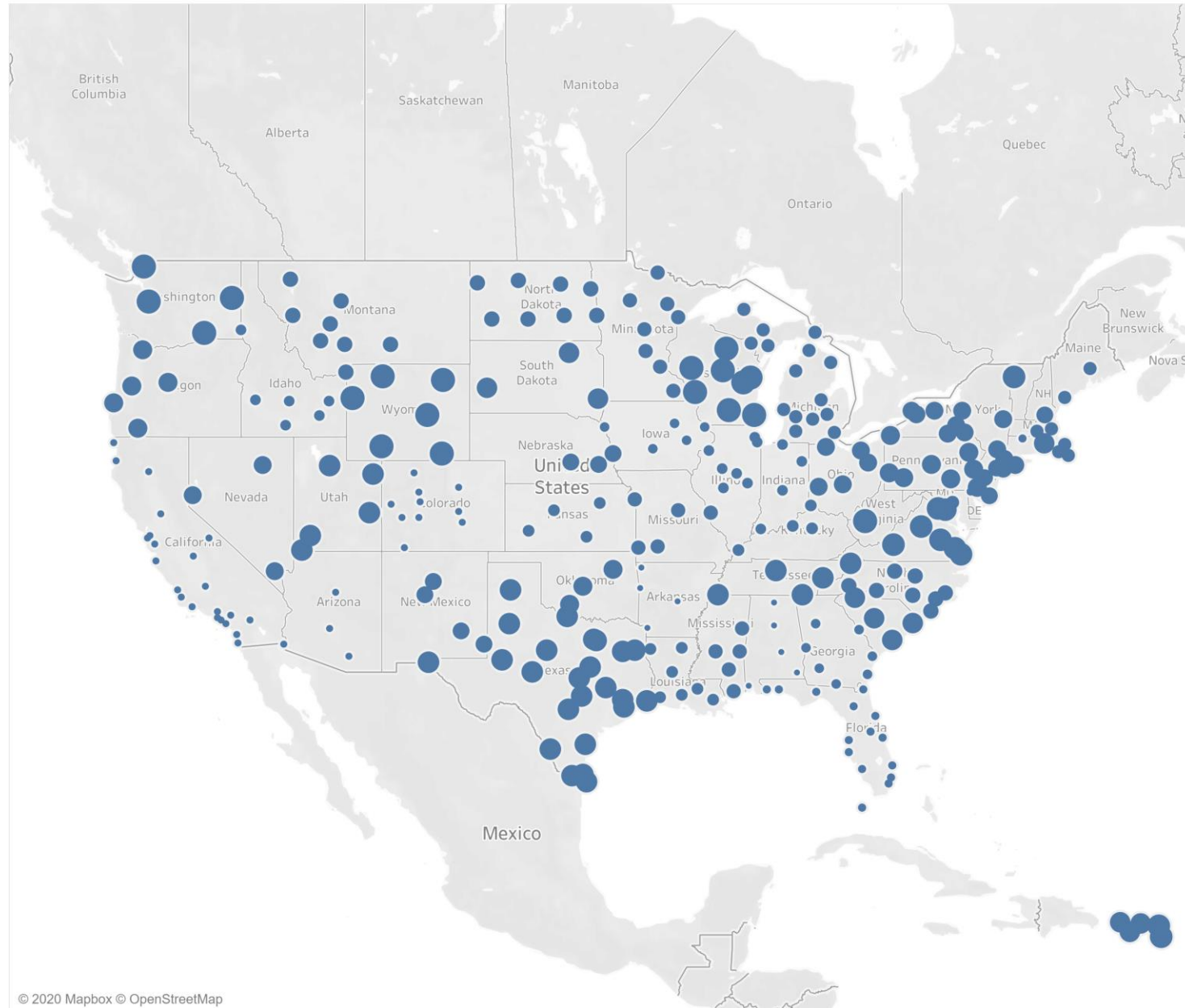


Map based on average of Longitude and average of Latitude. Color shows details about AIRLINE (airlines.csv). Size shows details about Destination Airport. The view is filtered on Destination Airport, which keeps 20 of 321 members.

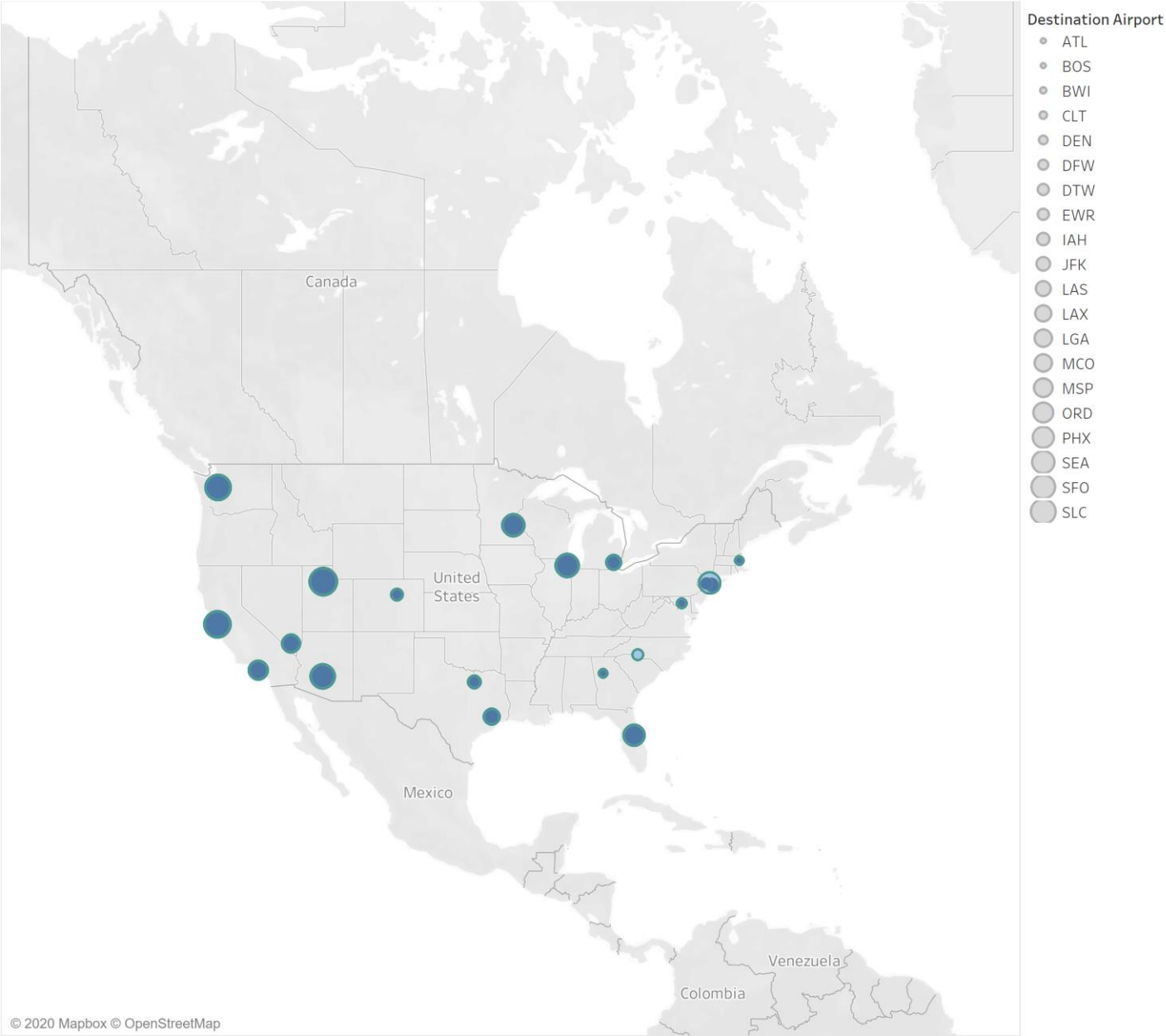
Story 1



Story 1

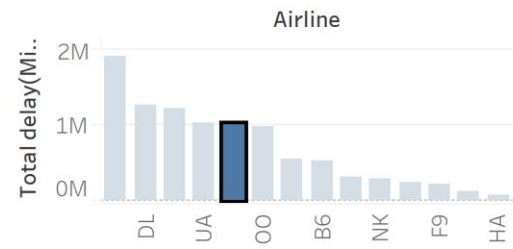


Story 1



Delays_airport

Delay as per airlines



Popular airports

