



Riyadh Public Transport Dashboard

Interactive Urban Mobility Insights – 2024

Prepared by: Ahmad Alamoush
Cardiff, Wales – United Kingdom
May 2025

6

Total Metro Lines

94

Total Metro Stations

117

Total Bus Routes

3K

Total Bus Stops

14K

Total Metro Ratings

3.22

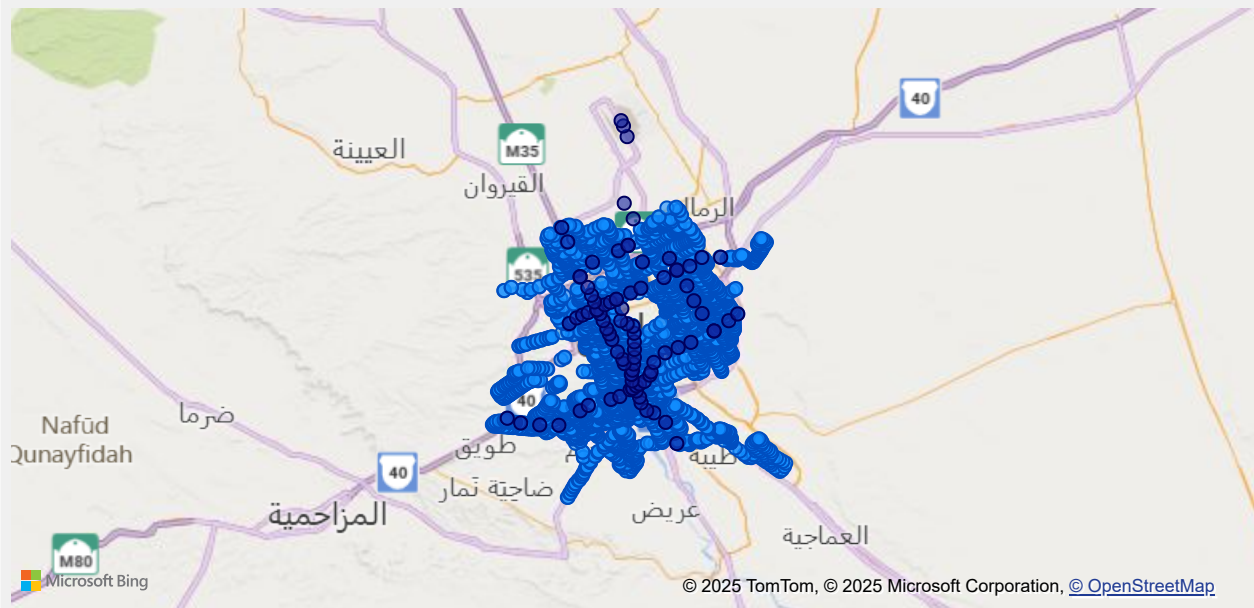
Average Metro Rating

57

High Rated Stations

Public Transport Coverage in Riyadh

● Bus ● Metro



Filter by Metro Line

All

Filter by Station Type

All

Filter by Source

All

Filter by Metro Line

All

High Rated Stations

57

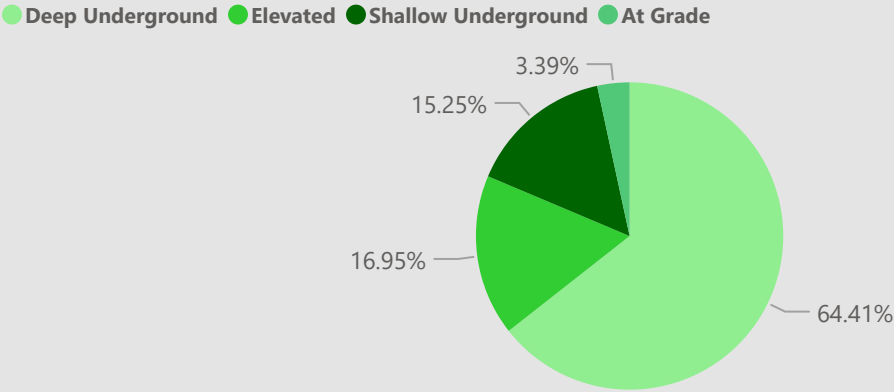
Low Rated Stations

38

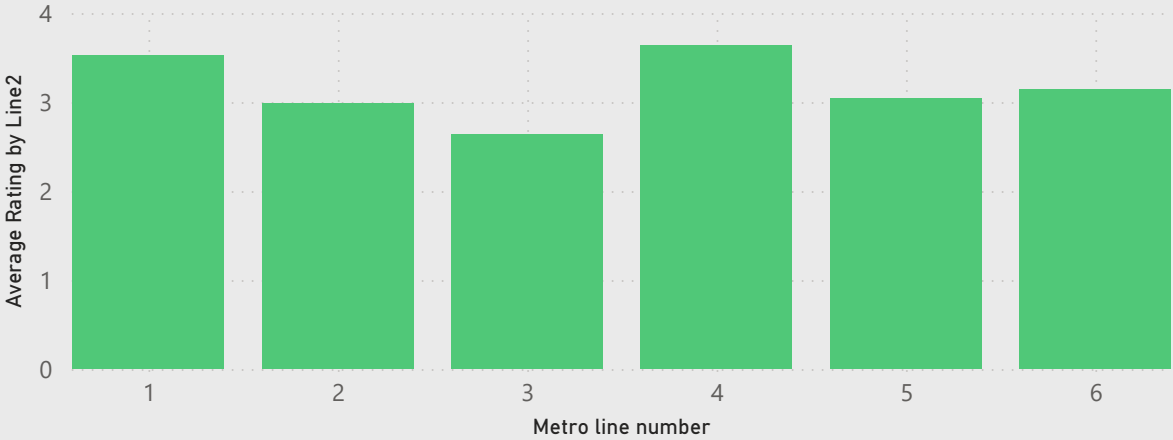
Top Rated Station (Preferred)

Sabic (5.0, 12 ratings), Sabic...

Station Type Distribution



Average Rating by Line



Station name	Avg Ratings	Number_of_Ratings	Type_of_Utility
Al Muorabba	0.00	4	Metro Station
Al Rajhi Grand Mosque	0.00	4	Metro Station
Hassan Bin Thabit Street	0.00	4	Metro Station
Pnu 1	0.00	4	Metro Station
Princess Noura University 2	0.00	2	Metro Station
Railway	0.00	2	Metro Station
Al Hamra	0.71	7	Metro Station
Airport T1-2	0.83	3	Metro Station
Courts Complex	1.10	3	Metro Station
Skirinah	1.17	3	Metro Station
Western Station	1.35	4	Metro Station
Ministry of Finance	1.43	3	Metro Station
King Abdulaziz Hospital	1.50	2	Metro Station

Select Bus Line

All

Bus Lines with Advanced Stops

86

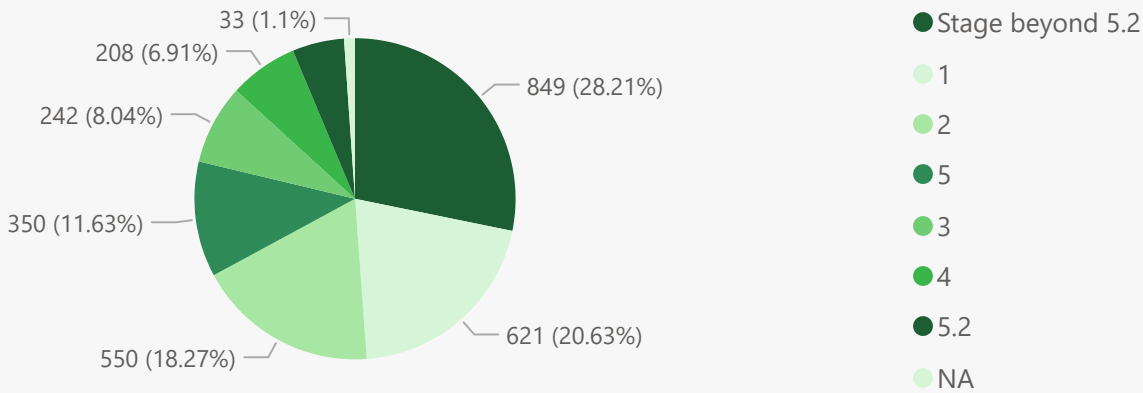
Active Bus Stops

3K

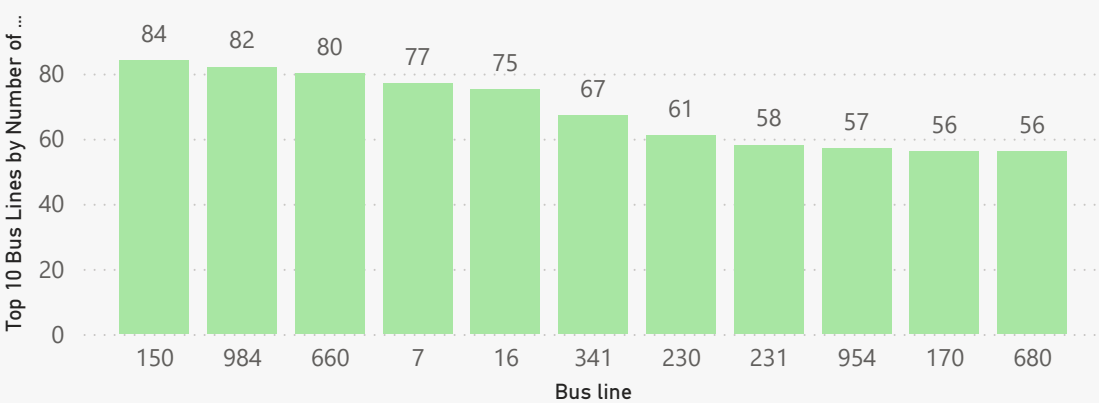
Stops in Final Stage

849

Distribution of Bus Stops by Development Stage

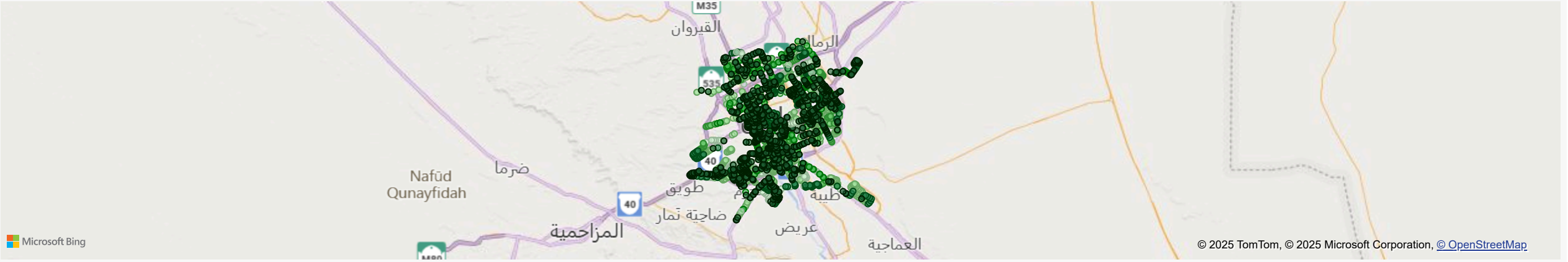


Top 10 Bus Lines by Number of Stops by Bus line



Interactive Bus Stop Map

1 2 3 4 5 5.2 NA Stage beyond 5.2



Select Metro Line

All

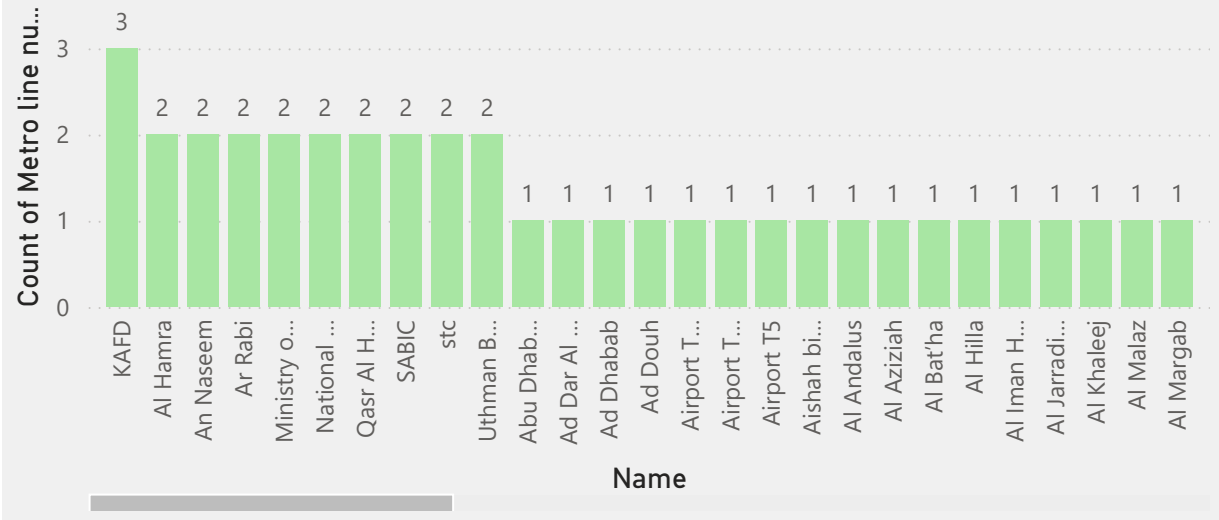
6

Total Metro Lines

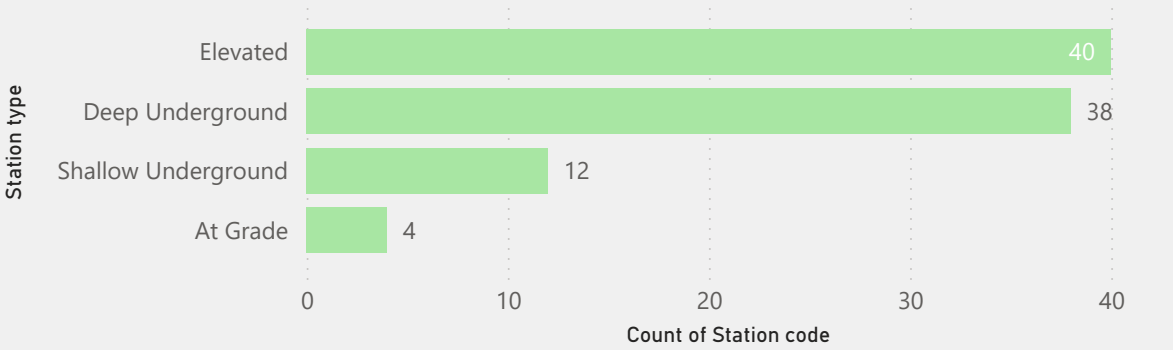
96

Total Metro Stations

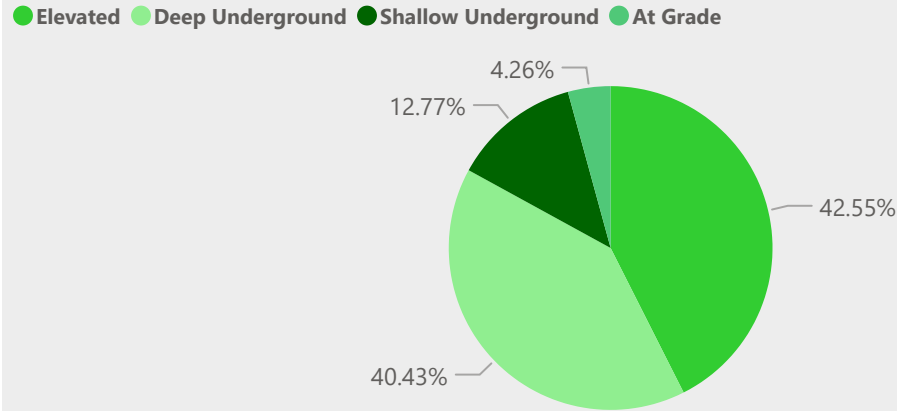
Number of Stations per Metro Line



Stations by Type



Station Type Distribution



Geographic Distribution of Metro Stations

