

Search



Tables

- Area
- City
- City type
- Country or Area
- Record Type
- Reliability
- Sex
- Source Year
- Value Footnotes
- Year
- Measure Names
- Population
- Latitude (generated)
- Longitude (generated)
- UN population data.csv (C...
- Measure Values

Filters

City

Marks

Automatic



Color



Size



Label

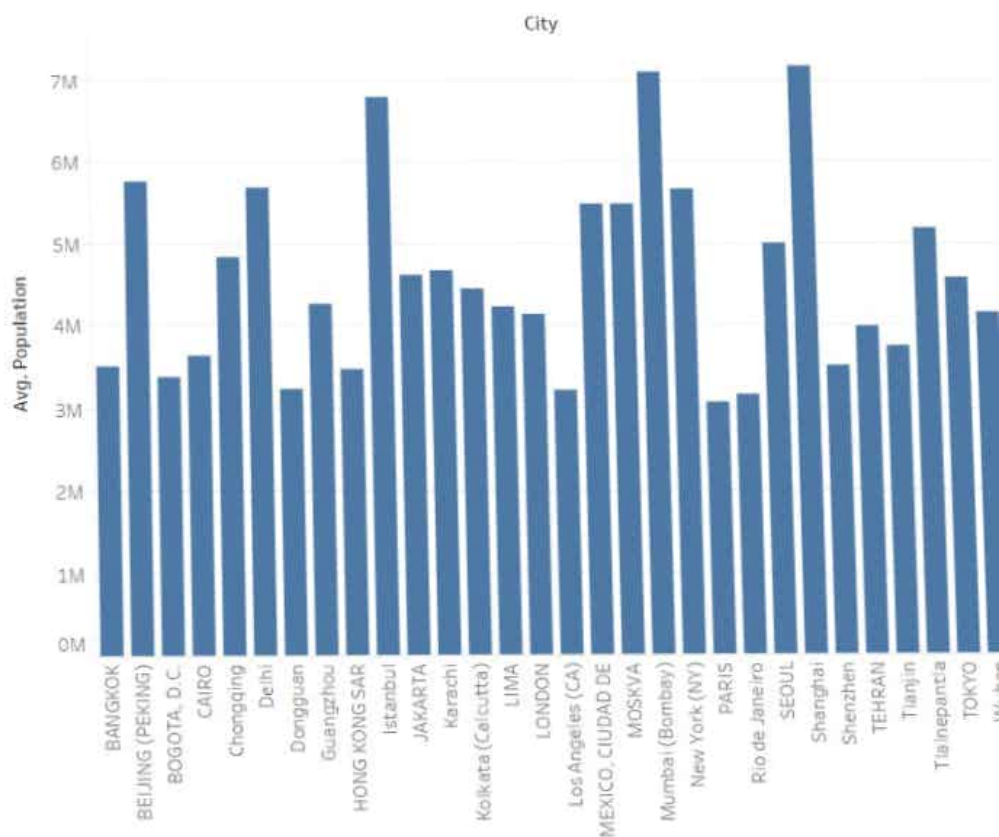


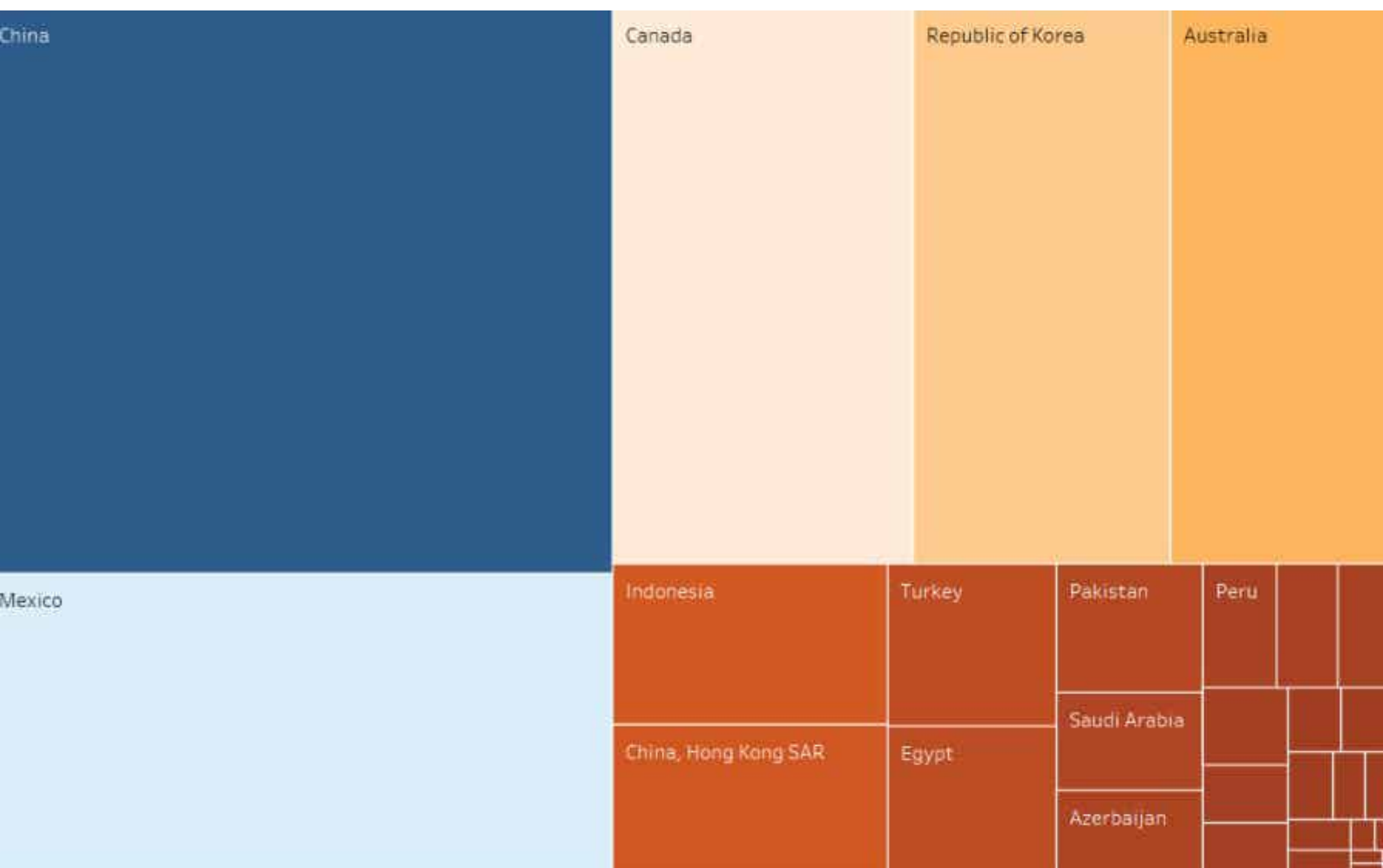
Detail



Tooltip

Sheet 4





Search

Tables

Area

City

City type

Country or Area

Record Type

Reliability

Sex

Source Year

Value Footnotes

Year

Measure Names

Population

Latitude (generated)

Longitude (generated)

UN population data csv (C...

Measure Values

Filters

Marks

Pie

Color

Size

Label

Detail

Tooltip

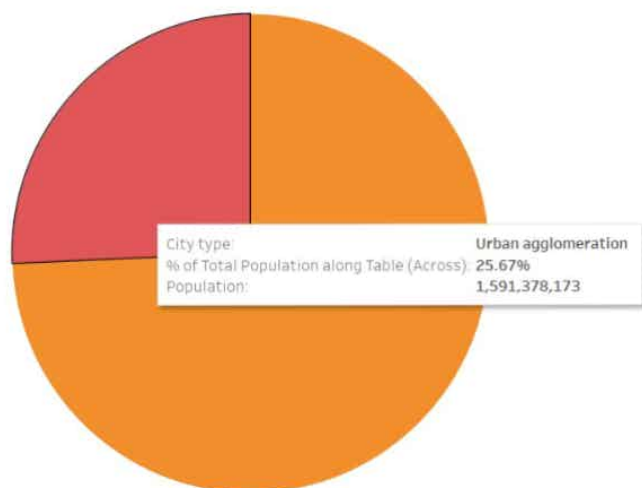
Angle

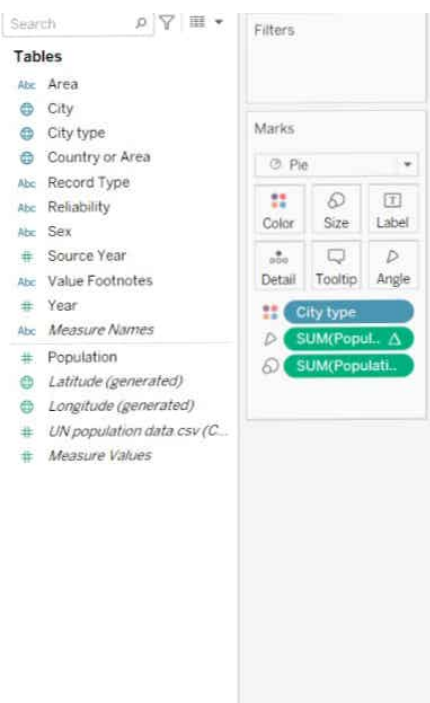
City type

SUM(Popul...

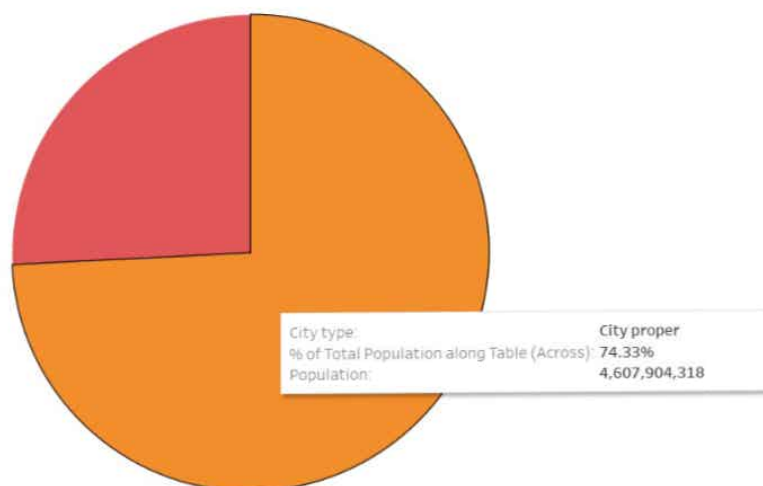
SUM(Populati...

Sheet 6

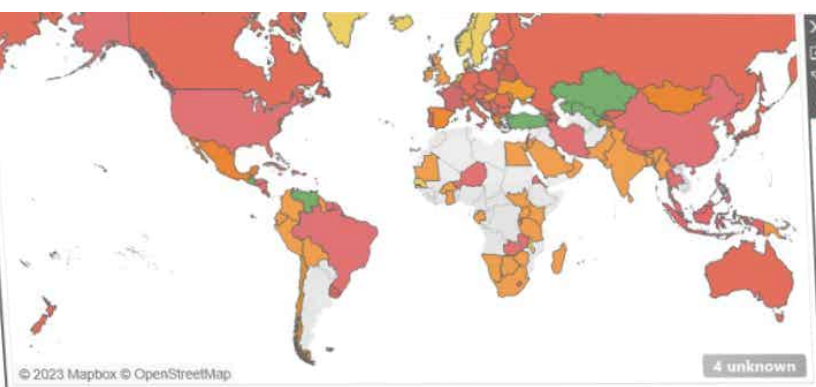




Sheet 6

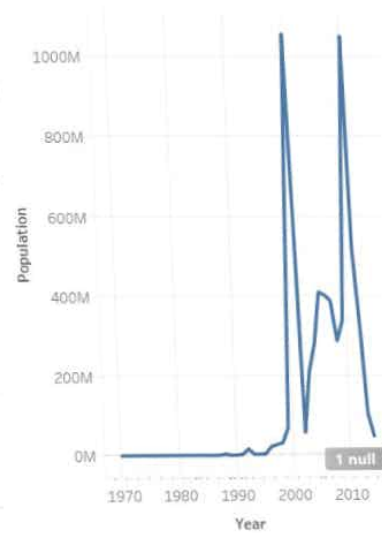


Country or Area										
City										
Sheet 7										
City	Brazil	China	Egypt	India	Indonesia	Japan	Pakistan	Republic of ..	United King..	United Stat..
6th of October City			154,093							
Abaeteluba	163,802									
Abbotabad							106,101			
Aberdeen									212,125	
Aberdeenshire									226,871	
Abiko						654,213				232,993
Abilene (TX)										
Abo Keber			103,175							
Abohar				124,339						
Açailândia	156,474									
Achalpur				107,316						
Acheng		638,894								
Adilabad				238,932						
Adityapur				119,233						
Adoni				319,763						
Agartala				189,998						
Ageo						1,093,308				
Agra				2,606,473						
Aguas Lindas de Goiás	318,276									
Ahmedabad				8,045,098						
Ahmednagar				655,164						
Alizawl				228,280						
Alzuwakamatsu						599,503				
Ajmer				976,095						
Atschi						1,450,302				

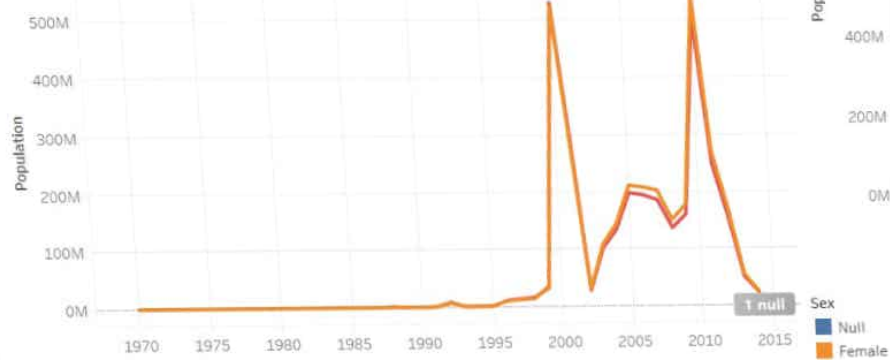


- Census - de jure - sample tabulation
- Estimate - de facto
- Estimate - de jure
- Record type not defined/applicable
- Sample survey - de facto
- Sample survey - de jure

Sheet 2



Sheet 3

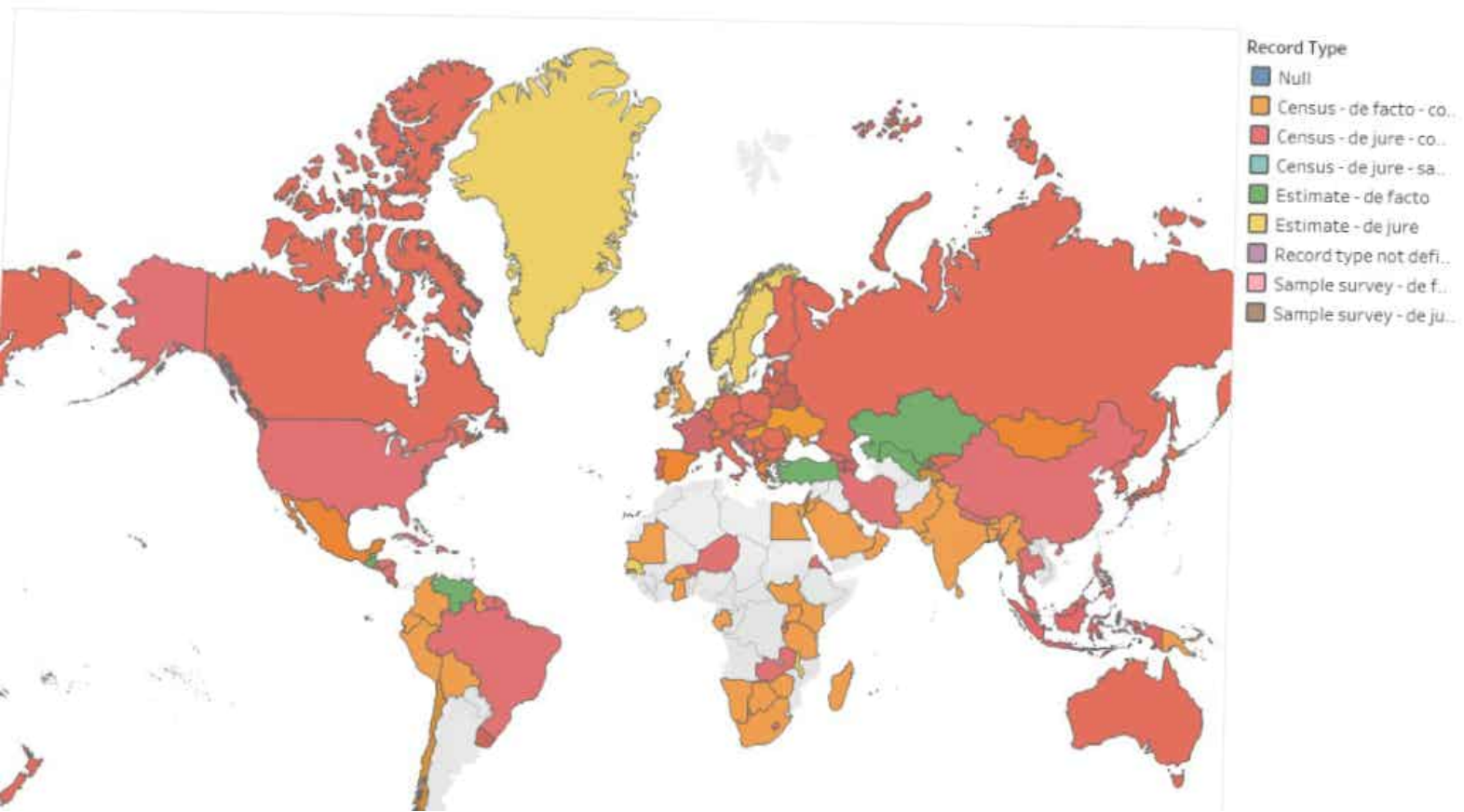


story 1



This is a graphic map it shows all the countries according to the population regard types

A story should give the understanding to the whole set



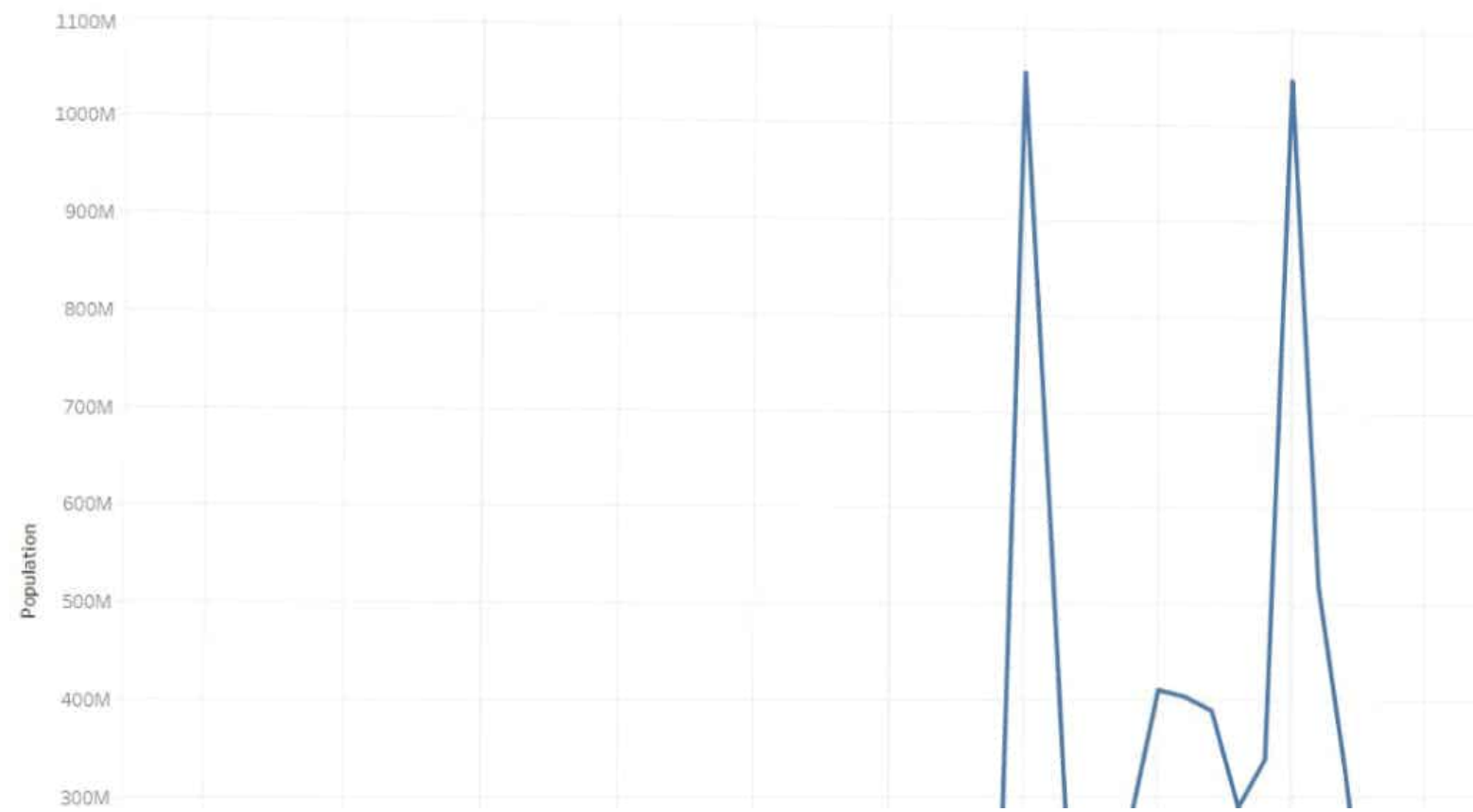
Story 1

<

This is a graphic map it shows all the countriies according to the population regard types

A story should give the understanding to the whole set

>



New story point

Blank

Duplicate

Sheet 1

Sheet 2

Sheet 3

Sheet 4

Sheet 5

Sheet 6

Sheet 7

Dashboard 1

Drag to add text

Show title

Size

Story (1016 x 964)

Story 2

<

population by ocunties

All population data

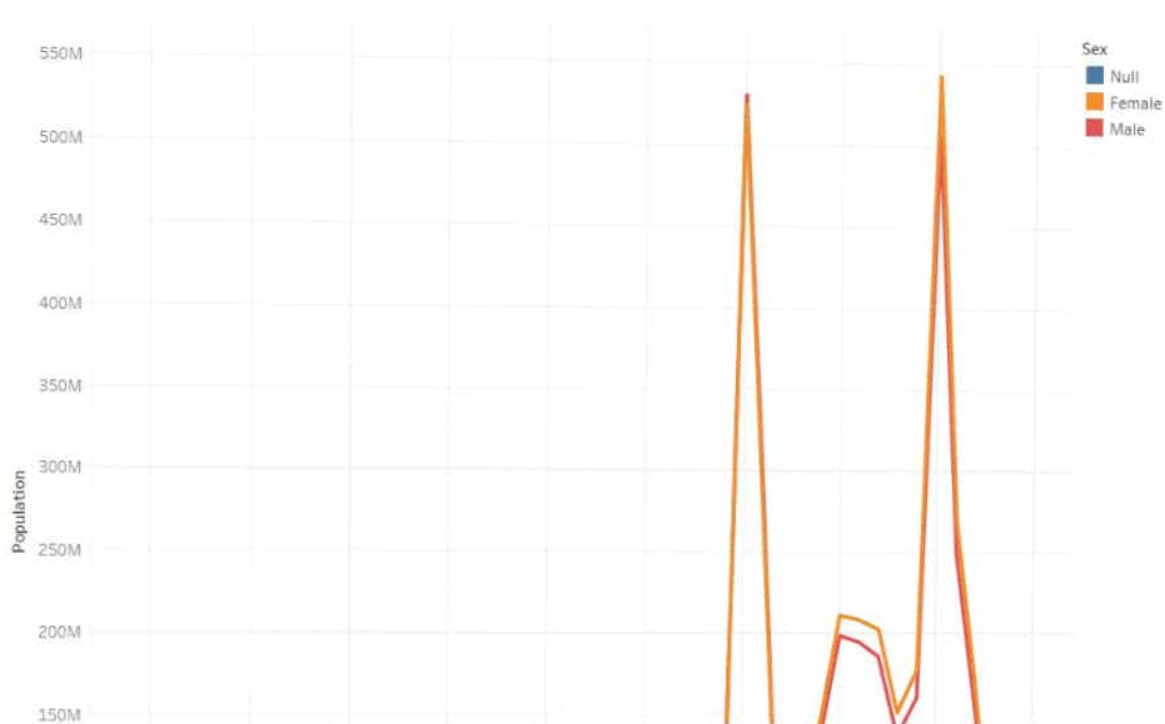
Various countries

pie type populatoin

country of area

Add a caption

>



Story 2

<

population by ocunties

All population data

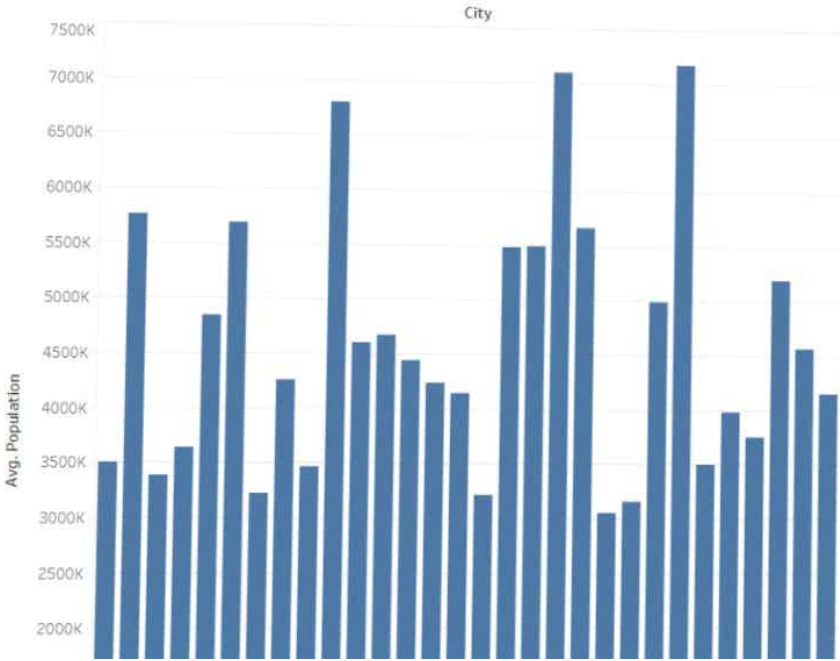
Various countries

pie type populatoin

country of area

Add a caption

>



Story

Layout

New story point

Blank

Duplicate

Sheet 1

Sheet 2

Sheet 3

Sheet 4

Sheet 5

Sheet 6

Sheet 7

Dashboard 1

Drag to add text

☒ Show title

Size

Story (1016 x 964)

Story 2

- <

population by counties

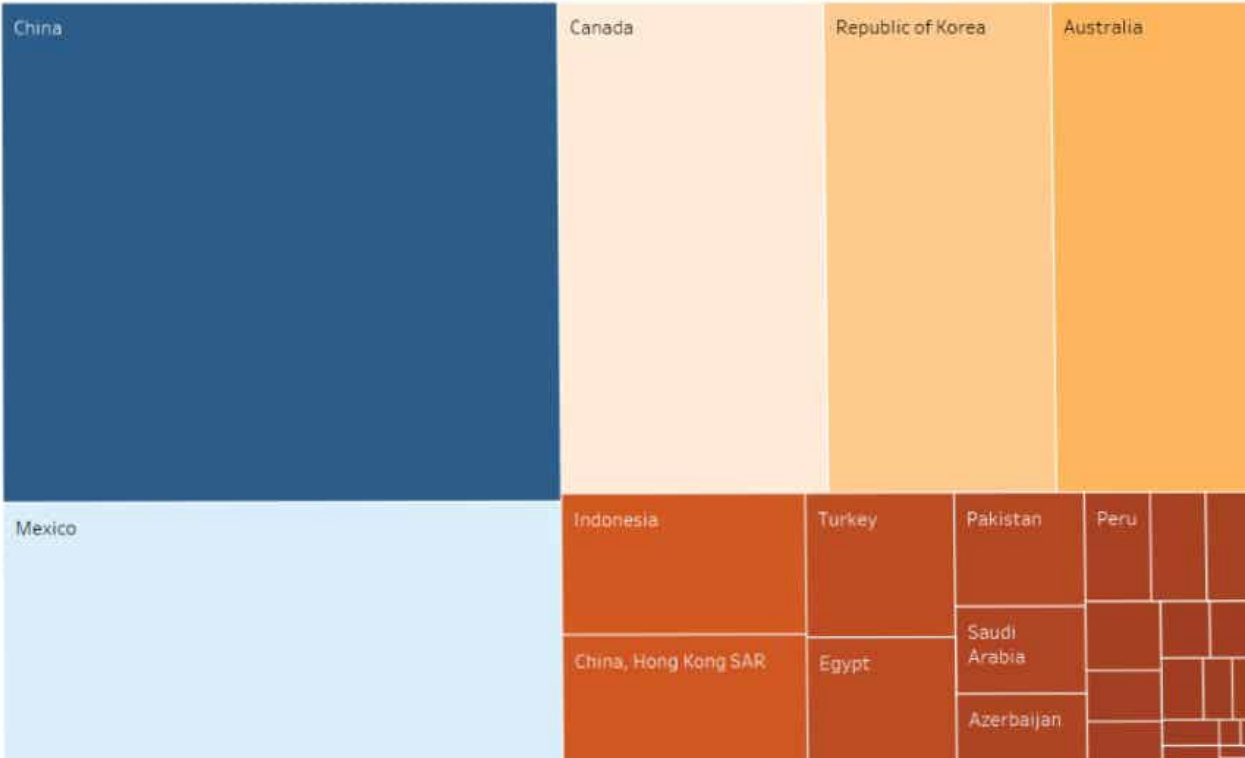
All population data

Various countries

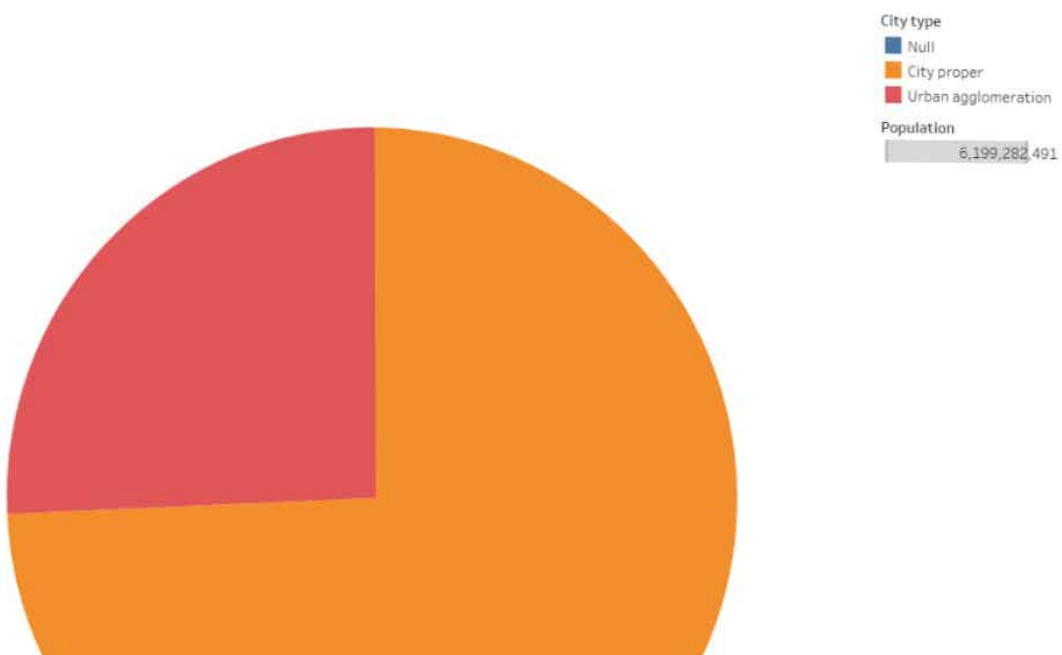
pie type populatoin

country of area

Ac



Story 2



[illegible]

Story 2

<

population by ocunties

All population data

Various countries

pie type populatoin

country of area

Add a caption

>

City	Country or Area									Year	
	Brazil	China	Egypt	India	Indonesia	Japan	Pakistan	Republic of ..	United King..	1978	2014
6th of Octo..			154,093								
Abaeteluba	163,802										
Abbotabad							106,101				
Aberdeen									212,125		
Aberdeensh..									226,871		
Abiko						654,213					
Abilene (TX)											
Abo Keber			103,175								
Abohar				124,339							
Açailândia	156,474										
Achalpur				107,316							
Acheng		638,894									
Adilabad				238,932							
Adityapur				119,233							
Adoni				319,763							
Agartala				189,998							
Agio						1,093,308					
Agua				2,606,473							
Agua Lind..	318,276										
Agmedabad				8,045,098							
Agmednagar				655,164							
Agrawl				228,280							
Aguwakam..						599,503					
Agner				976,095							