

# BANJARMASIN TENGAH



 Leaflet (<https://leafletjs.com>)

 Leaflet (<https://leafletjs.com>) | © [JawgMaps](http://jawg.io) (<http://jawg.io>) | © [OpenStreetMap](https://www.openstreetmap.org/copyright) (<https://www.openstreetmap.org/copyright>) contributors

## JUMLAH PENDUDUK

90,354

Laki-Laki : 44838 Jiwa, Perempuan : 45516 Jiwa  
Kepadatan Penduduk : 13740 jiwa/Km<sup>2</sup>  
Luas Wilayah : 6.47 Km<sup>2</sup>

 Print (/profilwilayah/1/pdf)

JUMLAH SEKOLAH

POSYANDU

IZIN USAHA

### JUMLAH SEKOLAH 142 BUAH

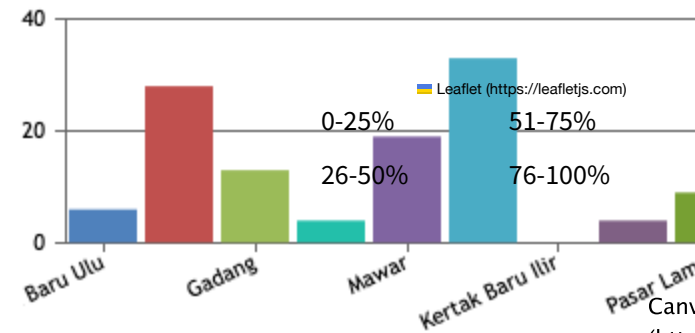
PERSENTASE JUMLAH SEKOLAH DI KELURAHAN **23% TELUK DALAM** **33 JUMLAH SEKOLAH**

RINCIAN JUMLAH SEKOLAH

Leaflet (<https://leafletjs.com>)

0-25% 51-75%

26-50% 76-100%

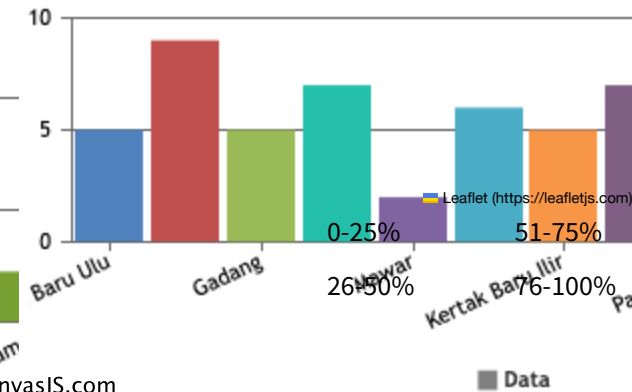


CanvasJS.com (<https://canvasjs.com/>)

### POSYANDU 68 BUAH

PERSENTASE POSYANDU DI KELURAHAN **13% ANTASAN BESAR** **9 POSYANDU**

RINCIAN POSYANDU

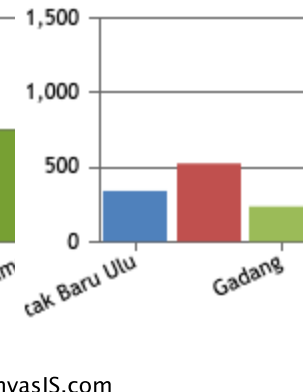


CanvasJS.com (<https://canvasjs.com/>)

### IZIN USAHA 4,943 IZIN USAHA

PERSENTASE IZIN USAHA DI KELURAHAN **23% TELUK DALAM** **1136 IZIN USAHA**

RINCIAN IZIN USAHA



CanvasJS.com (<https://canvasjs.com/>)

### KASUS STUNTING

#### KASUS STUNTING 155 ORANG

PERSENTASE KASUS STUNTING DI KELURAHAN **17% TELUK DALAM** **26 KASUS STUNTING**

RINCIAN KASUS STUNTING

Leaflet (<https://leafletjs.com>)

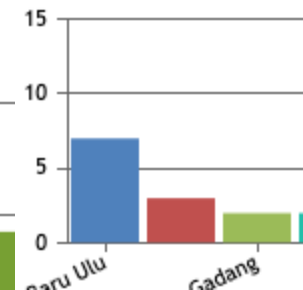


### JUMLAH TEMPAT PEMBUANGAN SAMPAH (TPS)

#### JUMLAH TEMPAT PEMBUANGAN SAMPAH (TPS) 29 UNIT

PERSENTASE TPS DI KELURAHAN **38% TELUK DALAM** **11 TPS**

RINCIAN TPS



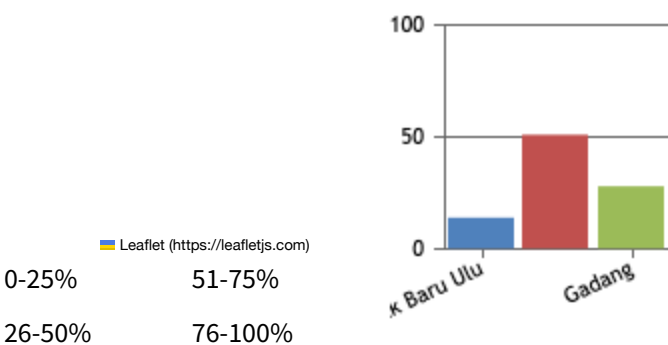
0-25%  
26-50%  
51-75%  
76-100%

0-25%  
26-50%  
51-75%  
76-100%



RTLH DI  
KELURAHAN  
**21% SUNGAI  
BARU  
93 RTLH**

RINCIAN RTLH



CanvasJS.com  
(<https://canvasjs.com/>)