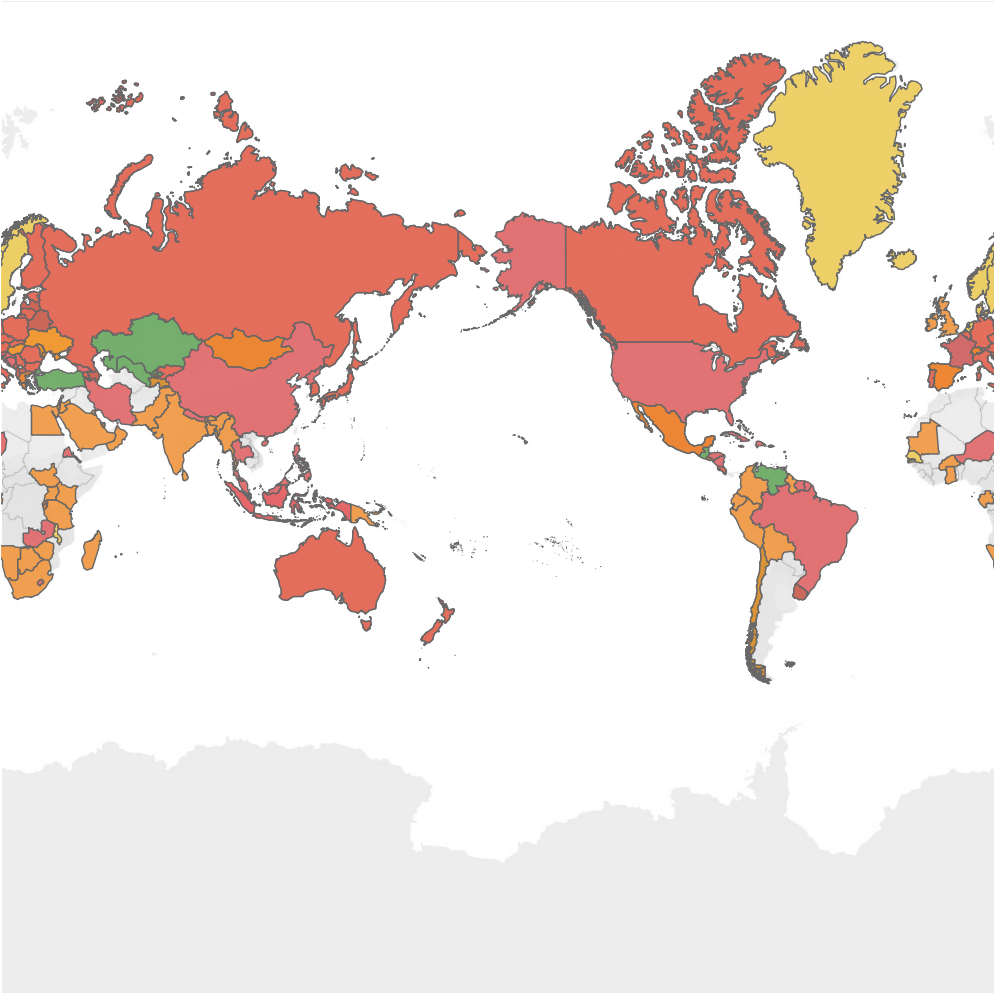


# Story 1

This is a geographic map,it shows all the countries according to the population record types

This is a line map,it shows the population trends over the years

This is a line map,it shows the population trends ove..



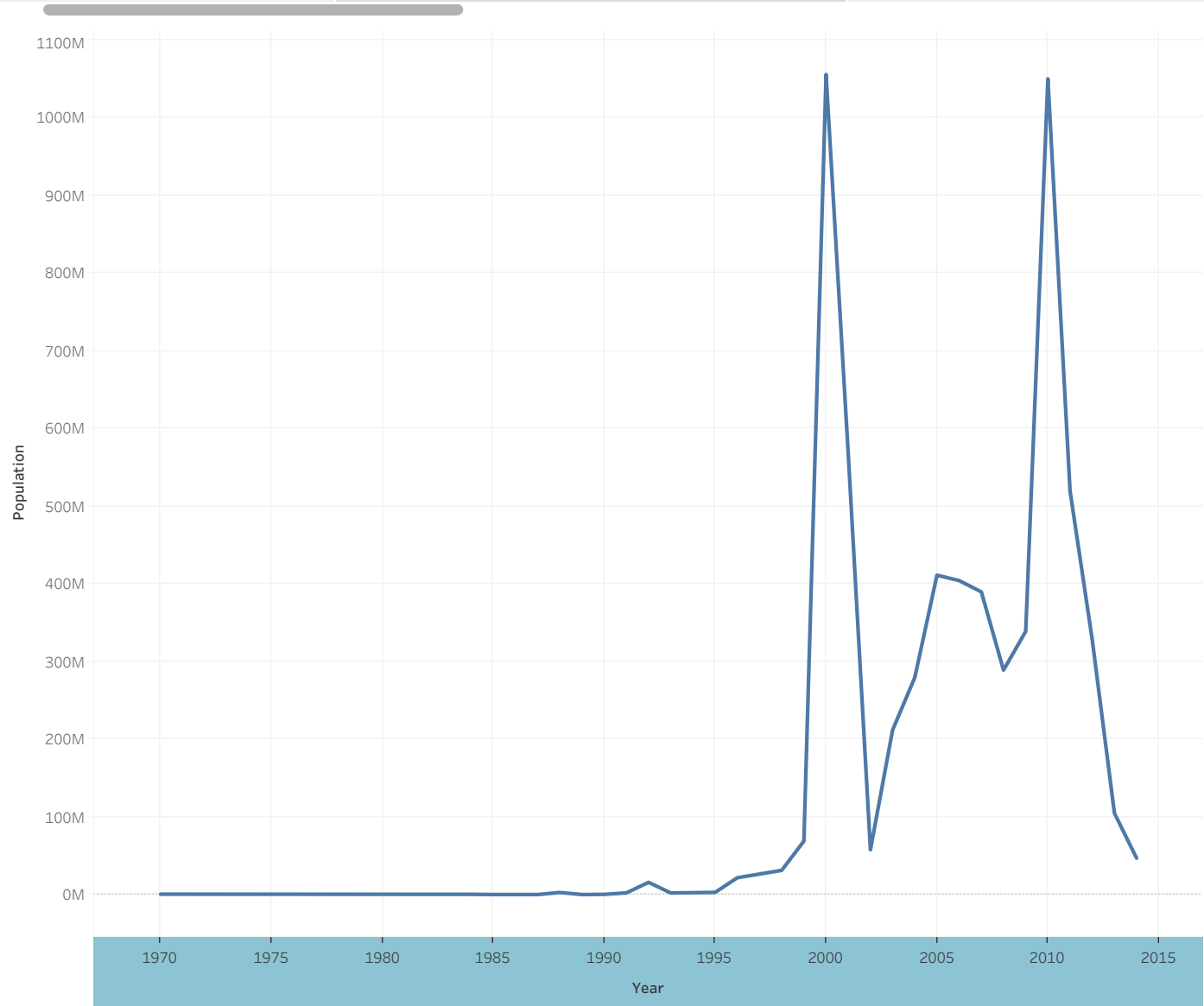
- Record Type
- Null
  - Census - de facto - co..
  - Census - de jure - com..
  - Census - de jure - sam..
  - Estimate - de facto
  - Estimate - de jure
  - Record type not defin..
  - Sample survey - de fa..
  - Sample survey - de ju..

# Story 1

This is a geographic map,it shows all the countries according to the population record ty..

This is a line map,it shows the population trends over the years

This is a line map,it shows the population trends over the years by sex

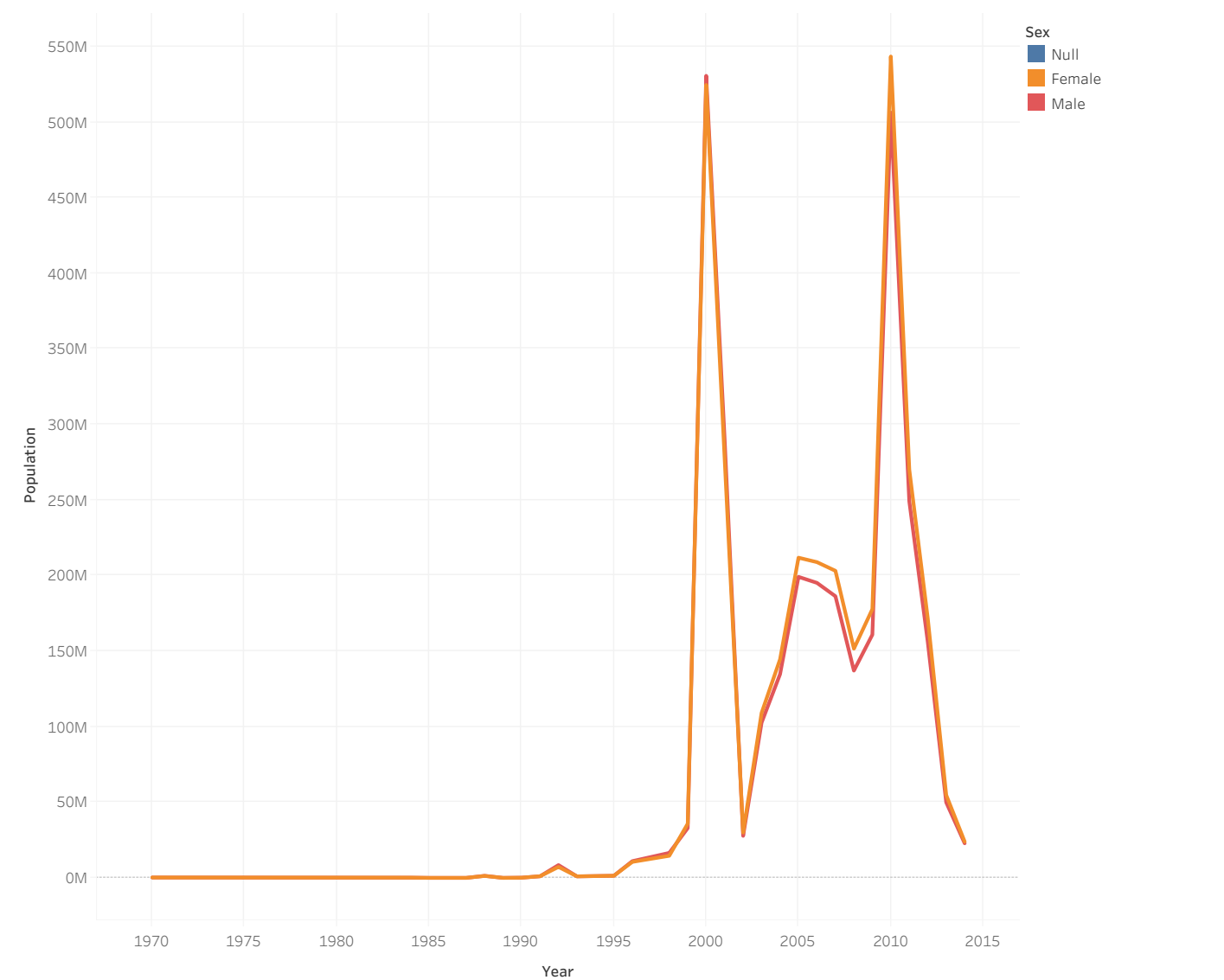


# Story 1

This is a line map,it shows the population trends over the years

This is a line map,it shows the population trends over the years by sex

This is a bar map,it shows the cities with highest average populations

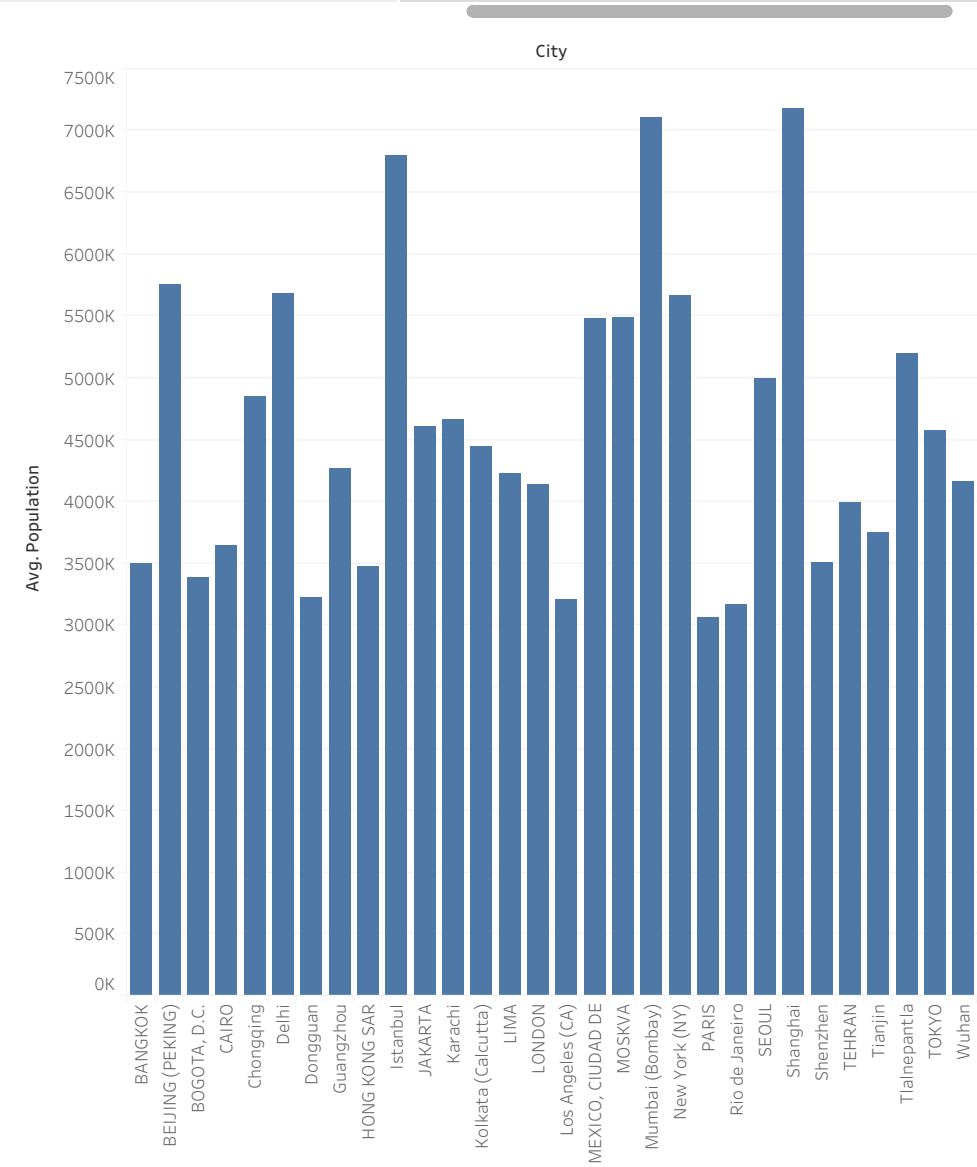


# Story 1

This is a line map,it shows the population trends over the years by sex

This is a bar map,it shows the cities with highest average populations

This is a square map,it shows the countries by highest avg population from 2000-2014

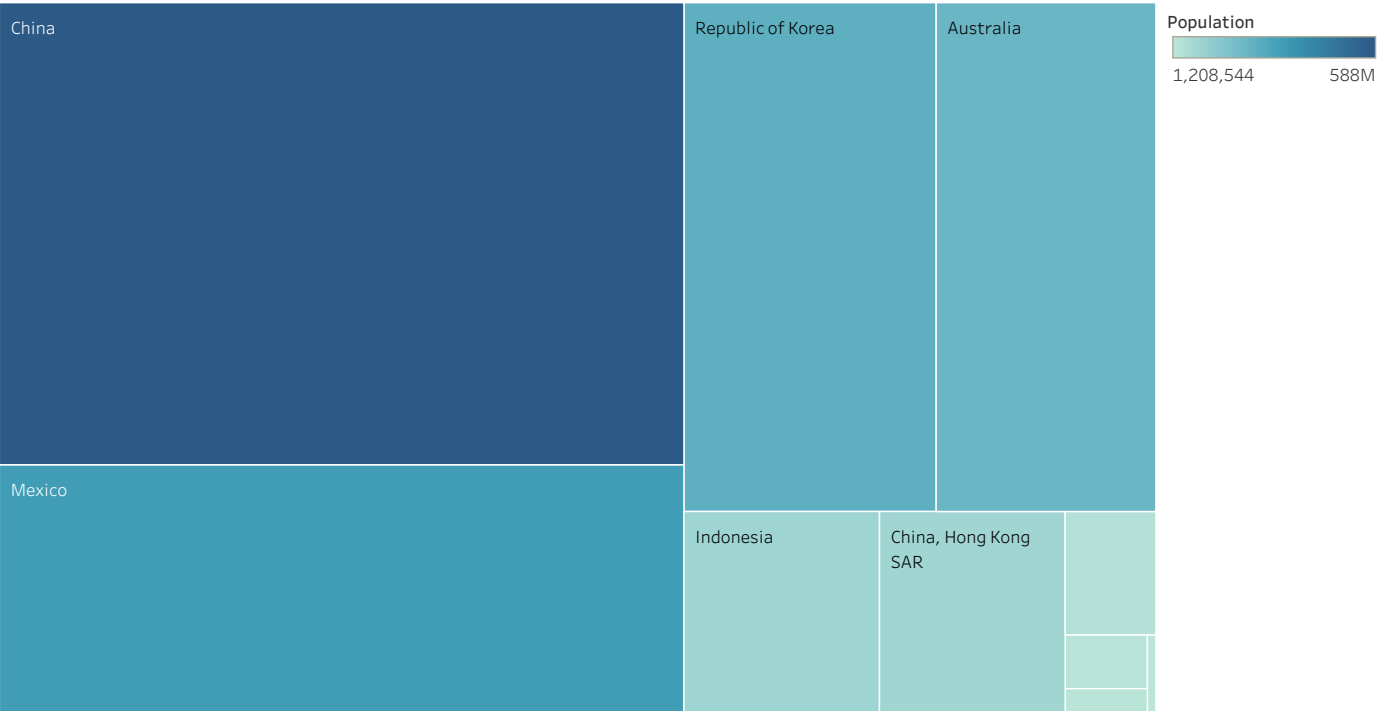


# Story 1

This is a bar map,it shows the cities with highest average populations

This is a square map,it shows the countries by highest avg population from 2000-2014

This is a pie map,it shows the population by city type



# Story 1

This is a square map,it shows the countries by highest avg population from 2000-2014

This is a pie map,it shows the population by city type

This is a text map,it shows the population of city by years

City type

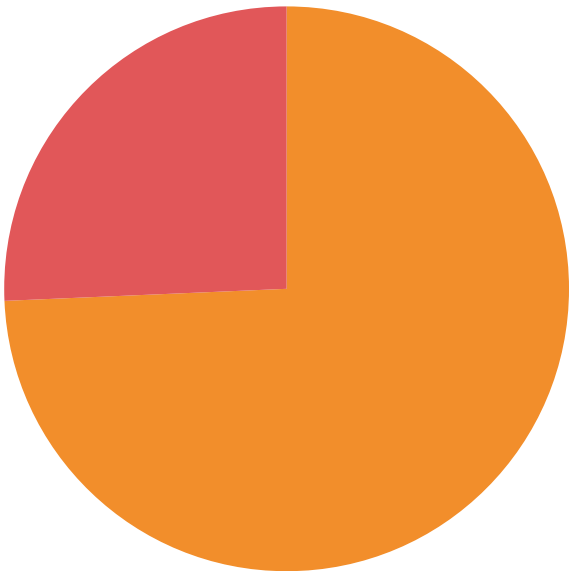
Null

City proper

Urban agglomeration

Population

6,199,282,491



## Story 1

This is a square map, it shows the countries by hi..

This is a pie map, it shows the population by city type

This is a text map, it shows the population of city by years

[illegible]