

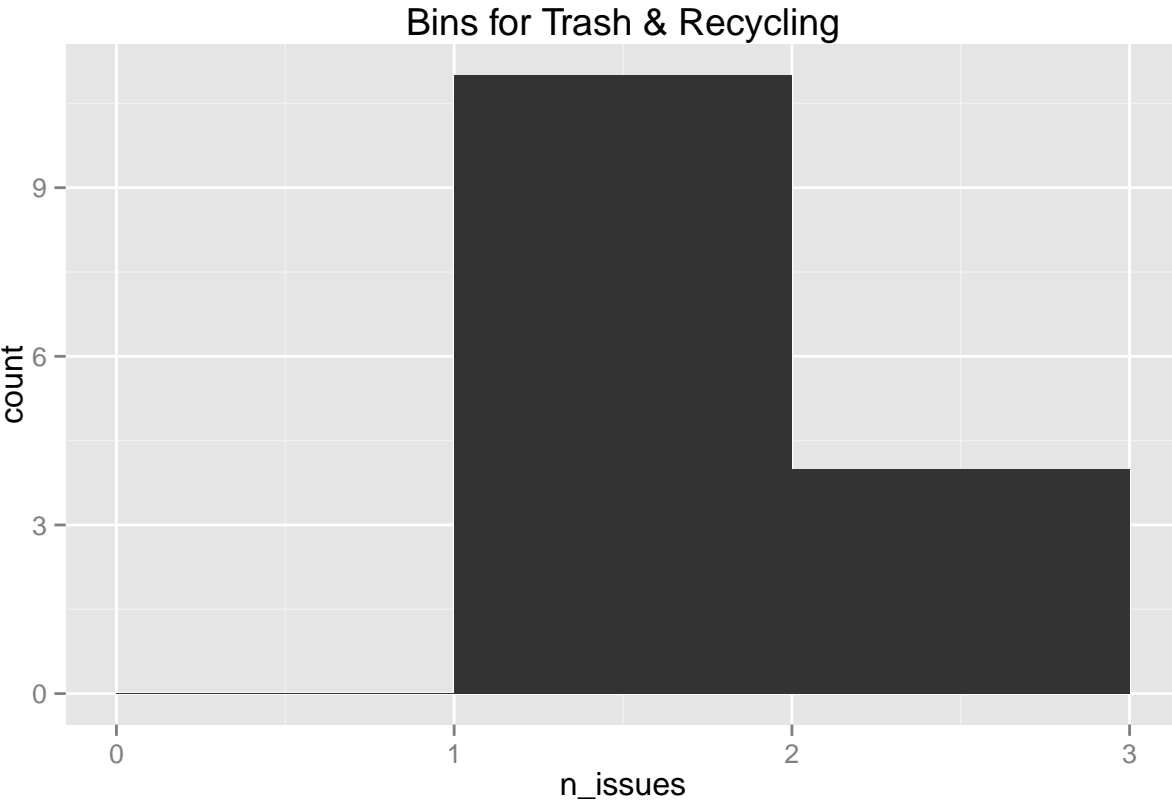
# New Haven Street Rankings

*Allan Visochek*

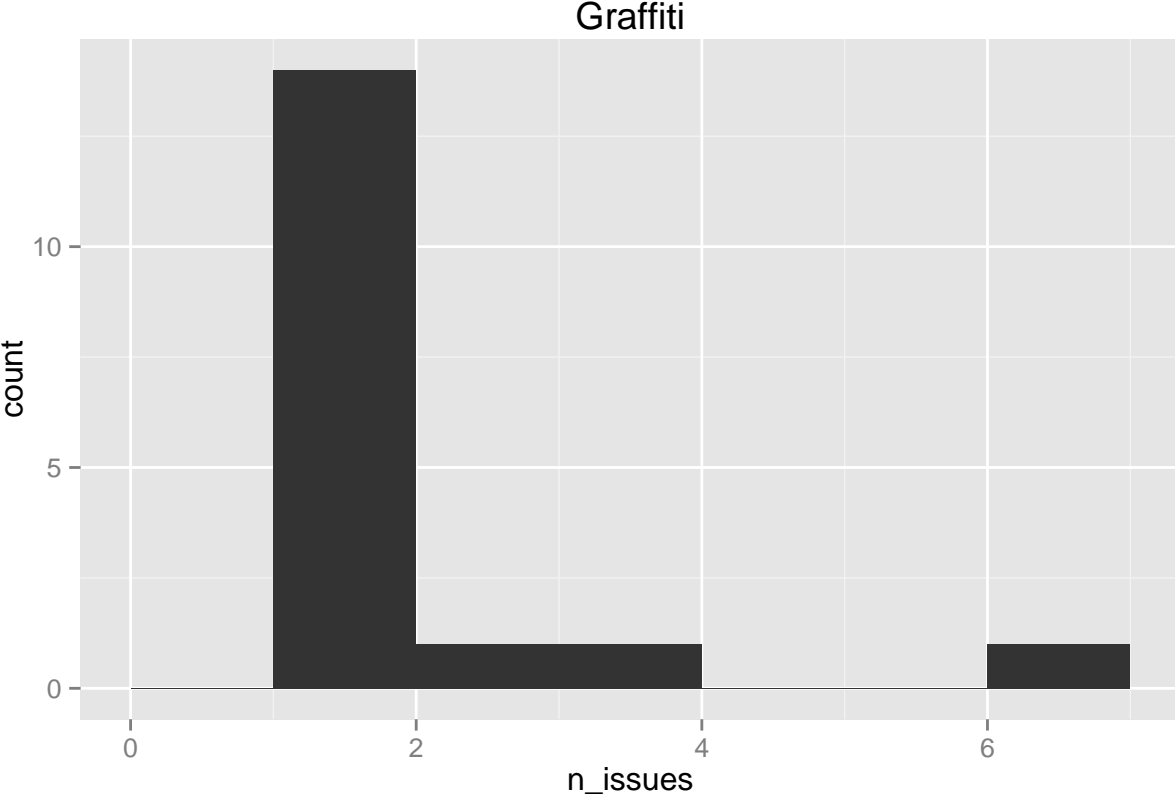
*November 26, 2015*

## Open Issues

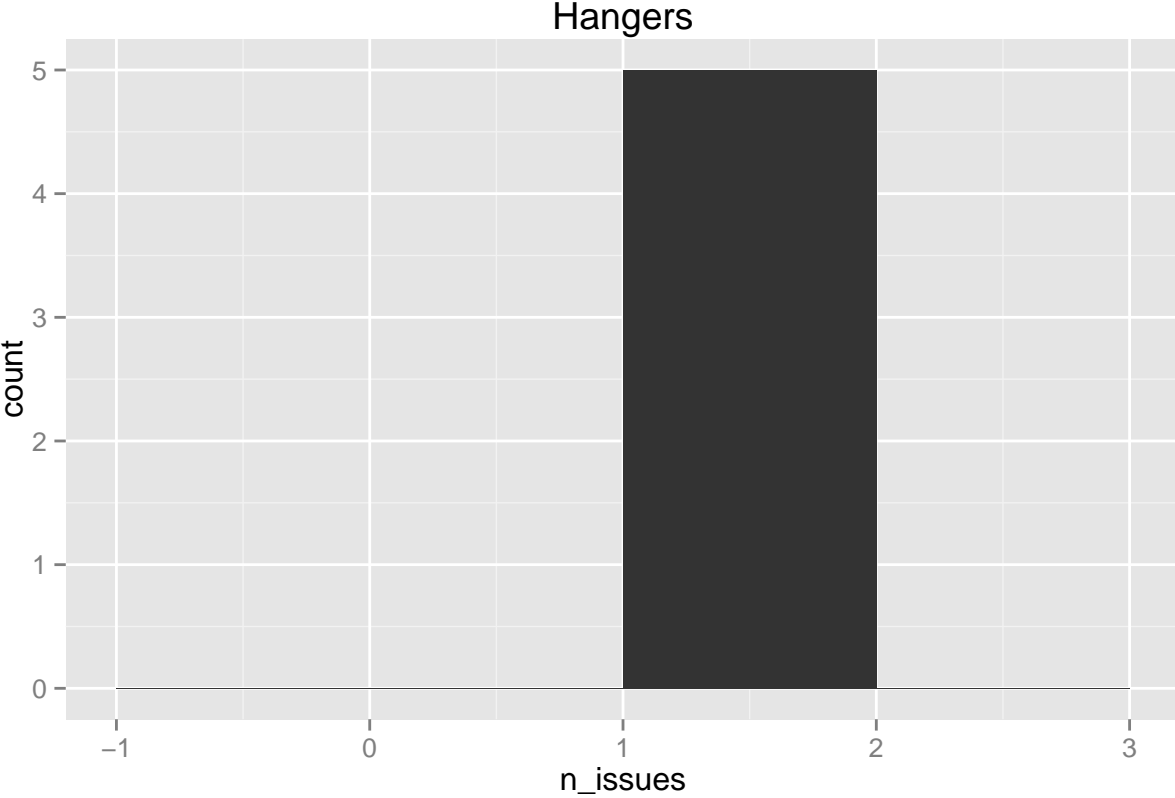
### Street Rankings by Request Type and Neighborhood:



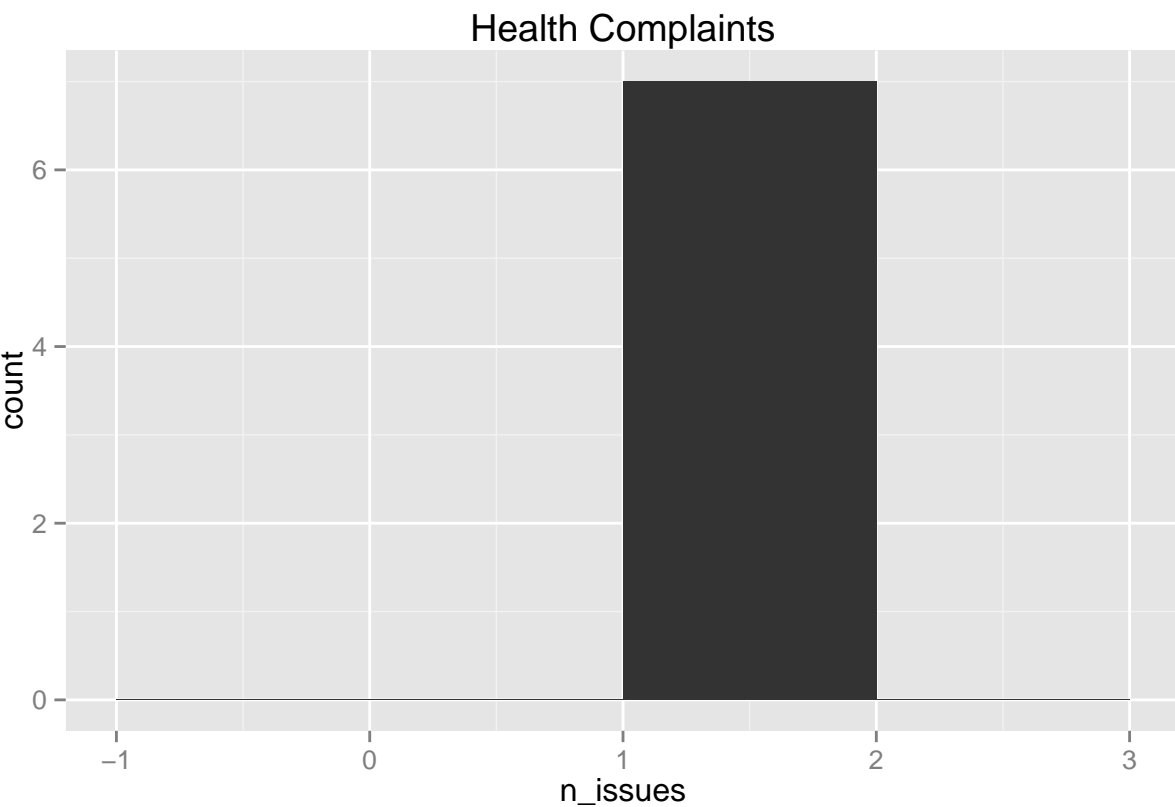
street_name	neighborhood	n_issues	street_length	issues_per_mile	request_type
Academy Street	Wooster Square/Mill River	2	0.0387836	51.568233	Bins for Trash & Recycling
Lewis Street	Fair Haven	1	0.0293926	34.022135	Bins for Trash & Recycling
King Place	Hill	2	0.0695949	28.737756	Bins for Trash & Recycling
Truman Street	Hill	1	0.2601054	3.844595	Bins for Trash & Recycling
Townsend Avenue	Annex	1	0.3407540	2.934668	Bins for Trash & Recycling
Orange Street	East Rock	2	0.7671879	2.606923	Bins for Trash & Recycling
Frank Street	Hill	1	0.4057516	2.464562	Bins for Trash & Recycling
Willard Street	Westville	1	0.5263154	1.900001	Bins for Trash & Recycling
Chapel Street	Downtown	2	1.0692090	1.870542	Bins for Trash & Recycling
Whalley Avenue	Edgewood	1	0.5833796	1.714150	Bins for Trash & Recycling
Munson Street	Dixwell	1	0.5891622	1.697326	Bins for Trash & Recycling
Wall Street	Downtown	1	0.6197135	1.613649	Bins for Trash & Recycling
Clay Street	Fair Haven	1	0.6344901	1.576069	Bins for Trash & Recycling
Dyer Street	Beaver Hills	1	0.7525483	1.328818	Bins for Trash & Recycling
Townsend Avenue	East Shore	1	0.9019680	1.108687	Bins for Trash & Recycling



street_name	neighborhood	n_issues	street_length	issues_per_mile	request_type
Pitkin Street	Downtown	1	0.0244776	40.8537046	Graffiti
Howe Street	Downtown	1	0.0571212	17.5066464	Graffiti
Hotchkiss Street	Edgewood	1	0.0634358	15.7639734	Graffiti
Winthrop Avenue	West River	1	0.1448926	6.9016652	Graffiti
Chapel Street	Downtown	6	1.0692090	5.6116250	Graffiti
Olive Street	Downtown	1	0.1956954	5.1099821	Graffiti
Chapel Street	Edgewood	3	0.5999659	5.0002844	Graffiti
Lloyd Street	Fair Haven	1	0.2019659	4.9513300	Graffiti
Ellsworth Avenue	Edgewood	1	0.2692809	3.7135937	Graffiti
Park Street	Downtown	1	0.3078484	3.2483524	Graffiti
Greene Street	Wooster Square/Mill River	1	0.3138814	3.1859167	Graffiti
Blatchley Avenue	Fair Haven	1	0.3811083	2.6239262	Graffiti
Chapel Street	Dwight	1	0.5592869	1.7879911	Graffiti
Whalley Avenue	Edgewood	1	0.5833796	1.7141497	Graffiti
Fountain Street	Westville	2	1.2172971	1.6429842	Graffiti
Townsend Avenue	East Shore	1	0.9019680	1.1086868	Graffiti
Edgewood Avenue	Edgewood	1	1.5831569	0.6316494	Graffiti

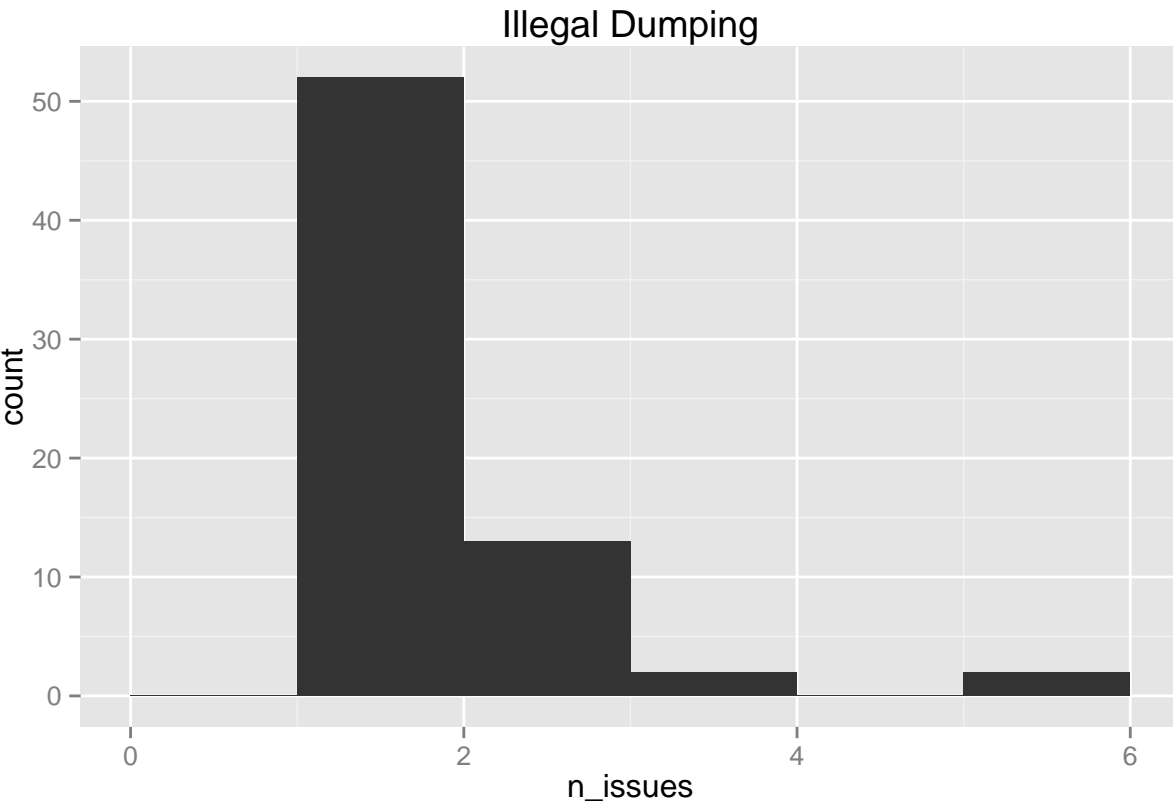


street_name	neighborhood	n_issues	street_length	issues_per_mile	request_type
Ocean View Street	East Shore	1	0.1174109	8.517095	Hangers
Mountain Road	Amity	1	0.2216511	4.511595	Hangers
Alston Avenue	Westville	1	0.2456260	4.071231	Hangers
Newhall Street	Newhallville	1	0.2573993	3.885014	Hangers
Woodward Avenue	East Shore	1	0.5838340	1.712816	Hangers



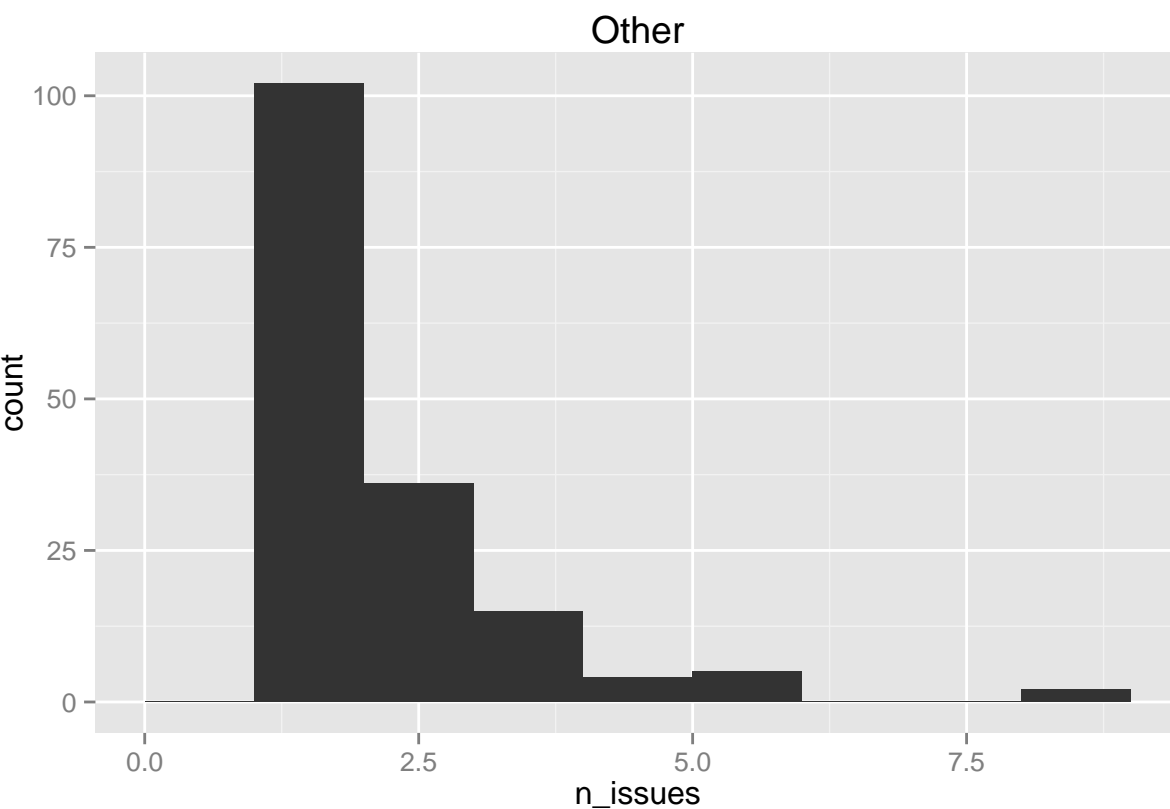
street_name	neighborhood	n_issues	street_length	issues_per_mile	request_type
Lloyd Street	Fair Haven	1	0.2019659	4.951330	Health Complaints
East Street	Wooster Square/Mill River	1	0.3109830	3.215610	Health Complaints
Orange Street	Downtown	1	0.5766699	1.734094	Health Complaints
Burr Street	East Shore	1	0.7299805	1.369900	Health Complaints

street_name	neighborhood	n_issues	street_length	issues_per_mile	request_type
Grand Avenue	Wooster Square/Mill River	1	0.7896551	1.266376	Health Complaints
Crown Street	Downtown	1	0.8791276	1.137491	Health Complaints
Chapel Street	Wooster Square/Mill River	1	1.0136879	0.986497	Health Complaints



street_name	neighborhood	n_issues	street_length	issues_per_mile	request_type
Downes Street	Hill	1	0.0378231	26.4388648	Illegal Dumping
Brown Street	Wooster Square/Mill River	1	0.0407280	24.5531501	Illegal Dumping
Huntington Avenue	Annex	2	0.1180665	16.9396007	Illegal Dumping
Old Foxon Road	Fair Haven Heights	1	0.0681113	14.6818539	Illegal Dumping
Lines Street	Hill	1	0.0736415	13.5792935	Illegal Dumping
Mill River Street	Wooster Square/Mill River	1	0.0765550	13.0624998	Illegal Dumping
Goodyear Street	Newhallville	1	0.0872803	11.4573409	Illegal Dumping
Springside Avenue	West Rock	5	0.4417680	11.3181574	Illegal Dumping
Rock Hill Road	Fair Haven Heights	1	0.0901047	11.0981986	Illegal Dumping
Winchester Avenue	Newhallville	2	0.1883980	10.6158234	Illegal Dumping
Kossuth Street	Hill	1	0.1016035	9.8421823	Illegal Dumping
Revere Street	Fair Haven Heights	1	0.1153553	8.6688727	Illegal Dumping
Poplar Street	Fair Haven	2	0.3208611	6.2332273	Illegal Dumping
Melrose Drive	Quinnipiac	1	0.1694201	5.9024868	Illegal Dumping
Dover Street	Fair Haven	2	0.3421907	5.8446944	Illegal Dumping
Plymouth Street	Hill	1	0.1755070	5.6977787	Illegal Dumping
Lloyd Street	Fair Haven	1	0.2019659	4.9513300	Illegal Dumping
Hallock Street	Hill	1	0.2060594	4.8529698	Illegal Dumping
Ellsworth Avenue	Beaver Hills	2	0.4252091	4.7035682	Illegal Dumping
Chapel Street	Downtown	5	1.0692090	4.6763542	Illegal Dumping
State Street	Downtown	3	0.6486321	4.6251180	Illegal Dumping
Warwick Street	Annex	1	0.2263308	4.4183107	Illegal Dumping
Rock Street	East Rock	1	0.2431253	4.1131056	Illegal Dumping
John W Murphy Drive	Fair Haven	1	0.2524125	3.9617687	Illegal Dumping
Orange Street	East Rock	3	0.7671879	3.9103849	Illegal Dumping
Admiral Street	Dixwell	1	0.2637342	3.7916967	Illegal Dumping
Yale Avenue	Westville	2	0.5402933	3.7016929	Illegal Dumping
Pearl Street	East Rock	1	0.2708955	3.6914601	Illegal Dumping
Fairmont Avenue	Annex	1	0.2844030	3.5161371	Illegal Dumping
Chapel Street	Edgewood	2	0.5999659	3.3335229	Illegal Dumping
Orchard Street	Dixwell	1	0.3026640	3.3039933	Illegal Dumping
Roger White Drive	Beaver Hills	1	0.3109555	3.2158947	Illegal Dumping

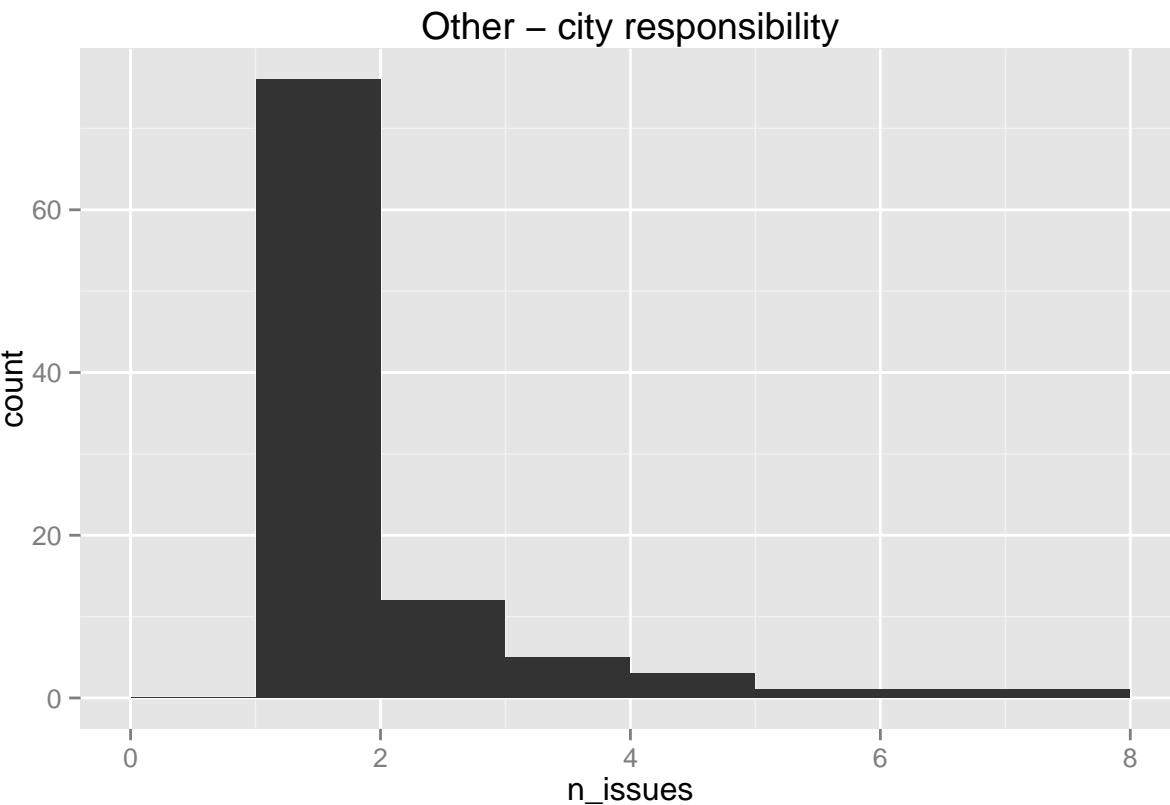
street_name	neighborhood	n_issues	street_length	issues_per_mile	request_type
Temple Street	Downtown	2	0.6225582	3.2125510	Illegal Dumping
East Rock Road	East Rock	1	0.3259498	3.0679572	Illegal Dumping
Townsend Avenue	Annex	1	0.3407540	2.9346680	Illegal Dumping
Nicoll Street	East Rock	1	0.3493867	2.8621585	Illegal Dumping
Blake Street	West Rock	1	0.3511233	2.8480028	Illegal Dumping
Eastern Street	Fair Haven Heights	1	0.3622149	2.7607922	Illegal Dumping
James Street	Fair Haven	1	0.3708896	2.6962204	Illegal Dumping
Wayfarer Street	West Rock	1	0.3838217	2.6053763	Illegal Dumping
West Rock Avenue	Westville	1	0.4035379	2.4780820	Illegal Dumping
Front Street	Fair Haven	2	0.8335743	2.3993062	Illegal Dumping
Forest Road	Westville	1	0.4252357	2.3516370	Illegal Dumping
Crown Street	Downtown	2	0.8791276	2.2749826	Illegal Dumping
Fulton Street	Annex	1	0.4629776	2.1599319	Illegal Dumping
Wooster Street	Wooster Square/Mill River	1	0.4859004	2.0580350	Illegal Dumping
Central Avenue	Westville	1	0.4902698	2.0396933	Illegal Dumping
Exchange Street	Fair Haven	2	0.9840836	2.0323476	Illegal Dumping
Livingston Street	East Rock	1	0.5061122	1.9758464	Illegal Dumping
Grafton Street	Fair Haven	1	0.5334183	1.8747013	Illegal Dumping
Trumbull Street	Downtown	1	0.5370371	1.8620687	Illegal Dumping
Humphrey Street	East Rock	1	0.5382259	1.8579560	Illegal Dumping
Spring Avenue	Hill	1	0.5782223	1.7294387	Illegal Dumping
Lombard Street	Fair Haven	2	1.1650639	1.7166440	Illegal Dumping
Munson Street	Dixwell	1	0.5891622	1.6973255	Illegal Dumping
East Grand Avenue	Fair Haven Heights	1	0.6438653	1.5531198	Illegal Dumping
River Street	Fair Haven	1	0.6485869	1.5418134	Illegal Dumping
Lawrence Street	East Rock	1	0.7099764	1.4084975	Illegal Dumping
Highland Street	Prospect Hill	1	0.7115617	1.4053594	Illegal Dumping
Elm Street	Dwight	1	0.7384336	1.3542178	Illegal Dumping
Dyer Street	Beaver Hills	1	0.7525483	1.3288183	Illegal Dumping
Edgewood Avenue	Edgewood	2	1.5831569	1.2632987	Illegal Dumping
Townsend Avenue	East Shore	1	0.9019680	1.1086868	Illegal Dumping
Edgewood Avenue	Westville	1	0.9198778	1.0871009	Illegal Dumping
Bassett Street	Newhallville	1	0.9234430	1.0829039	Illegal Dumping
Chapel Street	Wooster Square/Mill River	1	1.0136879	0.9864970	Illegal Dumping
Quinnipiac Avenue	Quinnipiac	1	1.3831448	0.7229901	Illegal Dumping
Forbes Avenue	Annex	1	1.4139329	0.7072471	Illegal Dumping
Ferry Street	Fair Haven Heights	1	NA	NA	Illegal Dumping



street_name	neighborhood	n_issues	street_length	issues_per_mile	request_type
East Grand Avenue	Quinnipiac	1	0.0076975	129.9126074	Other
Dayton Street	Amity	3	0.0301614	99.4647689	Other
Church Street	Hill	1	0.0185821	53.8151346	Other
Goodyear Street	Newhallville	4	0.0872803	45.8293634	Other
Court Street	Wooster Square/Mill River	4	0.0963123	41.5315703	Other
Runo Terrace	Fair Haven Heights	2	0.0535262	37.3648965	Other
Hyde Street	East Shore	5	0.1399378	35.7301717	Other
Lowin Avenue	Westville	2	0.0683579	29.2577721	Other
Perkins Street	Fair Haven	2	0.0789482	25.3330714	Other
Batter Terrace	West River	1	0.0400610	24.9619075	Other
Pearl Street	Downtown	1	0.0473597	21.1149878	Other
Woodside Terrace	Westville	1	0.0493074	20.2809457	Other
Humphrey Street	Fair Haven	2	0.1040214	19.2268080	Other
Arthur Street	Hill	1	0.0578624	17.2823810	Other
Russell Street	Annex	1	0.0595369	16.7962961	Other
State Street	East Rock	5	0.3186086	15.6932352	Other
Mechanic Street	East Rock	3	0.1973588	15.2007405	Other
Salem Street	Hill	1	0.0664864	15.0406689	Other
King Place	Hill	1	0.0695949	14.3688782	Other
Lines Street	Hill	1	0.0736415	13.5792935	Other
State Street	Downtown	8	0.6486321	12.3336481	Other
Downing Street	Fair Haven	2	0.1697196	11.7841445	Other
Whitney Avenue	Downtown	2	0.1703607	11.7397936	Other
Eld Street	Downtown	2	0.1776704	11.2568006	Other
Clinton Avenue	Fair Haven	3	0.2820954	10.6346984	Other
Prospect Street	Prospect Hill	4	0.3842830	10.4089952	Other
Olive Street	Downtown	2	0.1956954	10.2199641	Other
Middletown Avenue	East Rock	1	0.1029544	9.7130362	Other
Burns Street	East Rock	1	0.1078643	9.2709082	Other
Mansfield Street	Dixwell	1	0.1081169	9.2492464	Other
Greenwich Avenue	Hill	2	0.2219064	9.0128110	Other
View Street	East Rock	1	0.1120052	8.9281571	Other
Rosewood Avenue	Fair Haven Heights	1	0.1120488	8.9246829	Other
Orange Street	Downtown	5	0.5766699	8.6704720	Other
Button Street	Hill	1	0.1170219	8.5454090	Other
Atwater Street	Fair Haven	2	0.2431367	8.2258254	Other
Whitney Avenue	East Rock	3	0.3779844	7.9368350	Other
Union Street	Downtown	1	0.1261527	7.9269011	Other
Clark Street	East Rock	2	0.2535524	7.8879151	Other
Chester Street	Annex	2	0.2551335	7.8390331	Other
Hard Street	West Rock	1	0.1307072	7.6506898	Other
Elizabeth Ann Drive	East Shore	1	0.1353908	7.3860253	Other
Beers Street	Dwight	1	0.1368874	7.3052720	Other
Blake Street	Westville	1	0.1393396	7.1767083	Other
Alden Avenue	Westville	3	0.4243344	7.0698963	Other
Forest Road	Westville	3	0.4252357	7.0549109	Other
Oakley Street	Annex	1	0.1421289	7.0358664	Other
Chapel Street	Edgewood	4	0.5999659	6.6670459	Other
Hillside Avenue	Annex	1	0.1500292	6.6653678	Other
Hillhouse Avenue	Downtown	1	0.1525345	6.5558937	Other
Orange Street	East Rock	5	0.7671879	6.5173082	Other
Tilton Street	Dixwell	1	0.1608027	6.2187994	Other
Grand Avenue	Downtown	1	0.1613423	6.1980042	Other
Bradley Street	Downtown	2	0.3305096	6.0512619	Other
Carlisle Street	Hill	2	0.3322039	6.0203983	Other
Dwight Street	Dwight	2	0.3353290	5.9642919	Other
Livingston Street	East Rock	3	0.5061122	5.9275393	Other
Townsend Avenue	Annex	2	0.3407540	5.8693360	Other
Sherman Avenue	West River	1	0.1714407	5.8329197	Other
Hallock Avenue	Hill	1	0.1719505	5.8156260	Other
Court Street	Downtown	2	0.3482619	5.7428044	Other
State Street	Wooster Square/Mill River	2	0.3524380	5.6747574	Other
Osborn Avenue	Beaver Hills	2	0.3592668	5.5668939	Other
Lyon Street	Wooster Square/Mill River	1	0.1832697	5.4564386	Other

street_name	neighborhood	n_issues	street_length	issues_per_mile	request_type
Winthrop Avenue	Edgewood	1	0.1845038	5.4199419	Other
Winchester Avenue	Newhallville	1	0.1883980	5.3079117	Other
Union Avenue	Hill	1	0.1949188	5.1303421	Other
Edgewood Avenue	Edgewood	8	1.5831569	5.0531948	Other
Valley Street	West Rock	1	0.2039795	4.9024528	Other
Stuyvesant Avenue	East Shore	2	0.4115464	4.8597192	Other
Canner Street	East Rock	3	0.6225430	4.8189439	Other
Temple Street	Downtown	3	0.6225582	4.8188265	Other
Winchester Avenue	Dixwell	1	0.2075273	4.8186422	Other
College Street	Downtown	2	0.4274058	4.6793936	Other
Chapel Street	Downtown	5	1.0692090	4.6763542	Other
Eagle Street	East Rock	1	0.2153659	4.6432616	Other
Church Street	Downtown	2	0.4395389	4.5502233	Other
Whitney Avenue	Prospect Hill	1	0.2216697	4.5112175	Other
Barnes Avenue	Quinnipiac	2	0.4487888	4.4564392	Other
Elmwood Road	Westville	1	0.2258883	4.4269670	Other
Humphrey Street	Wooster Square/Mill River	2	0.4534891	4.4102489	Other
Whalley Avenue	Beaver Hills	2	0.4593522	4.3539581	Other
Emily Road	Quinnipiac	1	0.2318818	4.3125428	Other
Nash Street	East Rock	1	0.2373071	4.2139488	Other
Wooster Street	Wooster Square/Mill River	2	0.4859004	4.1160700	Other
Cottage Street	East Rock	2	0.4867059	4.1092577	Other
Alston Avenue	Westville	1	0.2456260	4.0712305	Other
Concord Street	East Shore	2	0.4973774	4.0210912	Other
John W Murphy Drive	Fair Haven	1	0.2524125	3.9617687	Other
Truman Street	Hill	1	0.2601054	3.8445949	Other
West Park Avenue	Edgewood	1	0.2679796	3.7316277	Other
Cooper Place	Westville	1	0.2697198	3.7075509	Other
Pope Street	East Shore	1	0.2720676	3.6755567	Other
Front Street	Fair Haven	3	0.8335743	3.5989593	Other
Tower Parkway	Downtown	2	0.5594571	3.5748940	Other
Everit Street	East Rock	1	0.2798885	3.5728517	Other
Westerleigh Road	Amity	1	0.2838442	3.5230600	Other
Fairmont Avenue	Annex	1	0.2844030	3.5161371	Other
Crown Street	Downtown	3	0.8791276	3.4124739	Other
Bishop Street	East Rock	2	0.5907038	3.3857919	Other
Saint John Street	Wooster Square/Mill River	1	0.2985548	3.3494691	Other
Townsend Avenue	East Shore	3	0.9019680	3.3260603	Other
Marvelwood Drive	Westville	1	0.3018278	3.3131474	Other
Edgewood Avenue	Westville	3	0.9198778	3.2613026	Other
Park Street	Downtown	1	0.3078484	3.2483524	Other
Colony Road	Beaver Hills	1	0.3082192	3.2444441	Other
Winthrop Avenue	Beaver Hills	1	0.3315126	3.0164769	Other
Chapel Street	Wooster Square/Mill River	3	1.0136879	2.9594909	Other
Nicoll Street	East Rock	1	0.3493867	2.8621585	Other
Derby Avenue	West River	2	0.7036537	2.8423074	Other
Lawrence Street	East Rock	2	0.7099764	2.8169950	Other
High Street	Downtown	1	0.3592231	2.7837855	Other
Eastern Street	Fair Haven Heights	1	0.3622149	2.7607922	Other
Burr Street	East Shore	2	0.7299805	2.7397994	Other
Blatchley Avenue	Fair Haven	1	0.3811083	2.6239262	Other
Burwell Street	Annex	1	0.3840501	2.6038271	Other
Water Street	Downtown	1	0.3868025	2.5852984	Other
Grand Avenue	Wooster Square/Mill River	2	0.7896551	2.5327512	Other
York Street	Downtown	1	0.4029923	2.4814372	Other
Lawncrest Road	Amity	1	0.4109376	2.4334595	Other
Sachem Street	Downtown	1	0.4251019	2.3523773	Other
State Street	Fair Haven	1	0.4260978	2.3468792	Other
Woolsey Street	Fair Haven	1	0.4261201	2.3467564	Other
Elm Street	Downtown	2	0.8568449	2.3341447	Other
Lenox Street	Fair Haven Heights	1	0.4395843	2.2748765	Other
Canner Street	Prospect Hill	1	0.4435559	2.2545071	Other
Grand Avenue	Fair Haven	3	1.3560422	2.2123205	Other
Westwood Road	Westville	1	0.4833635	2.0688366	Other

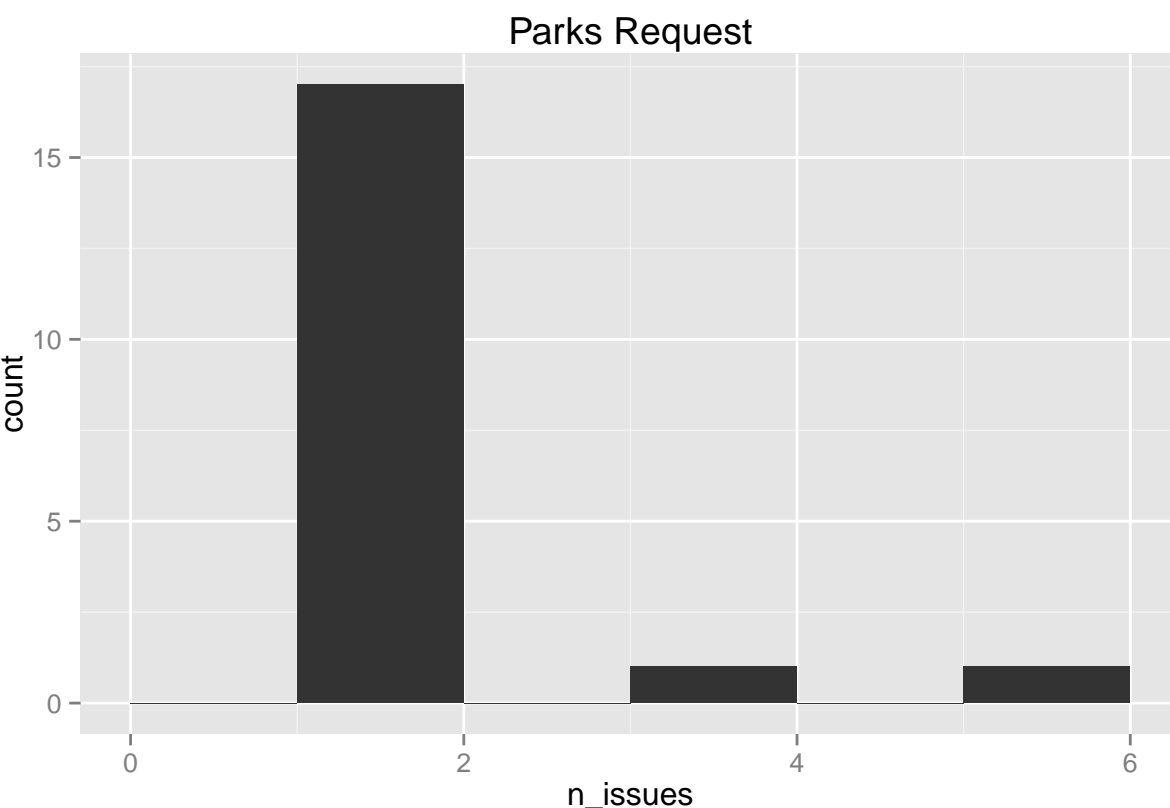
street_name	neighborhood	n_issues	street_length	issues_per_mile	request_type
Cleveland Road	Westville	1	0.4858063	2.0584335	Other
Central Avenue	Westville	1	0.4902698	2.0396933	Other
Linden Street	East Rock	1	0.5086579	1.9659581	Other
Sea Street	Hill	1	0.5185995	1.9282704	Other
Willard Street	Westville	1	0.5263154	1.9000014	Other
Yale Avenue	Westville	1	0.5402933	1.8508465	Other
Quinnipiac Avenue	Fair Haven Heights	1	0.5547728	1.8025398	Other
Sylvan Avenue	Hill	1	0.5747179	1.7399840	Other
Whalley Avenue	Edgewood	1	0.5833796	1.7141497	Other
Glen Road	Beaver Hills	1	0.5973037	1.6741902	Other
Lexington Avenue	Fair Haven Heights	1	0.5997140	1.6674616	Other
Grove Street	Downtown	1	0.6299576	1.5874084	Other
Valley Street	Amity	1	0.6360963	1.5720890	Other
East Grand Avenue	Fair Haven Heights	1	0.6438653	1.5531198	Other
River Street	Fair Haven	1	0.6485869	1.5418134	Other
Wolcott Street	Fair Haven	1	0.6762547	1.4787329	Other
Edgewood Avenue	Dwight	1	0.6831305	1.4638493	Other
Highland Street	Prospect Hill	1	0.7115617	1.4053594	Other
Fort Hale Road	East Shore	1	0.7290797	1.3715921	Other
Elm Street	Dwight	1	0.7384336	1.3542178	Other
Chatham Street	Fair Haven	1	0.7696219	1.2993393	Other
Fairfield Street	Amity	1	0.8798249	1.1365898	Other
Pine Street	Fair Haven	1	0.8963490	1.1156369	Other
Exchange Street	Fair Haven	1	0.9840836	1.0161738	Other
Chapel Street	Westville	1	1.0007034	0.9992971	Other
Willow Street	East Rock	1	1.0397909	0.9617318	Other
Long Wharf Drive	Long Wharf	1	1.2041590	0.8304551	Other
Middletown Avenue	Quinnipiac	1	1.6784178	0.5957992	Other
Cottage Street	Downtown	1	NA	NA	Other
Elliot Street	Downtown	1	NA	NA	Other
Marvelwood Drive	Fair Haven Heights	1	NA	NA	Other
Quinnipiac Avenue	Downtown	1	NA	NA	Other
Sherman Avenue	Edgewood	1	NA	NA	Other
Springside Avenue	Amity	1	NA	NA	Other
State Street		2	NA	NA	Other
Whalley Avenue	Dixwell	1	NA	NA	Other





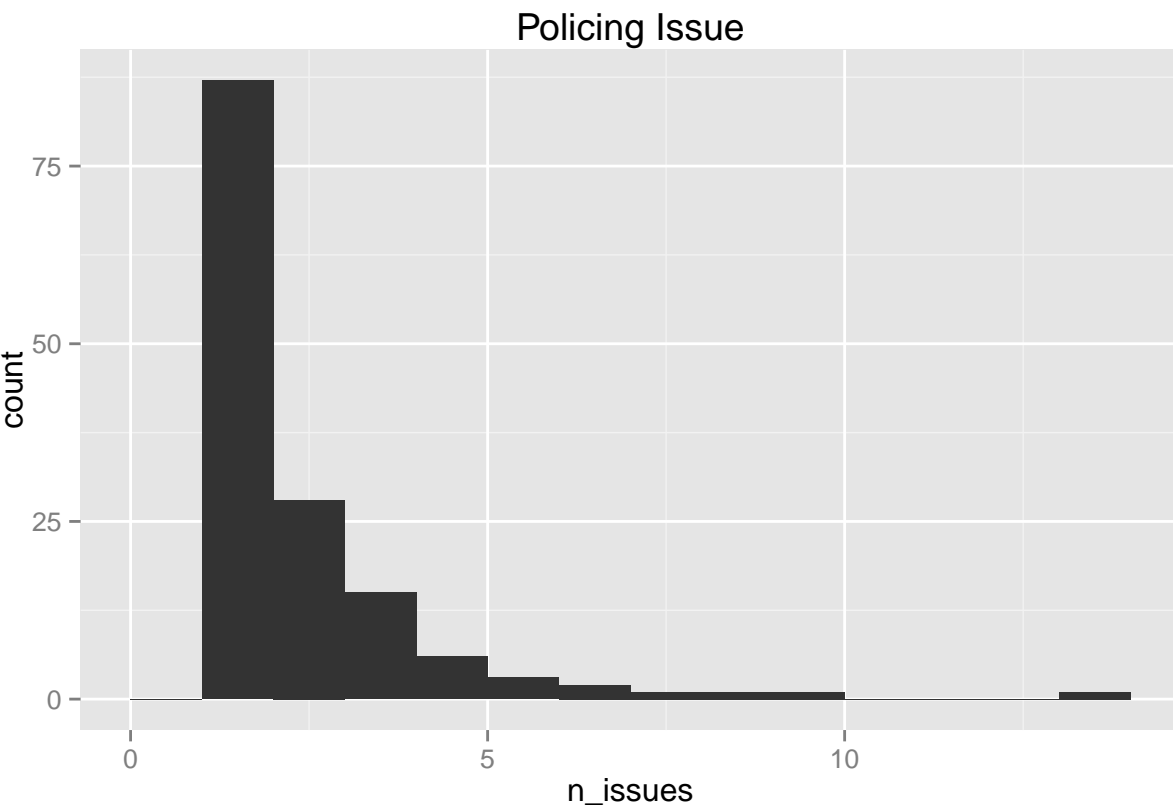
street_name	neighborhood	n_issues	street_length	issues_per_mile	request_type
Olive Street	Wooster Square/Mill River	2	0.0236420	84.5953489	Other - city responsibility
Church Street	Hill	1	0.0185821	53.8151346	Other - city responsibility
Cedar Street	Long Wharf	1	0.0269238	37.1418374	Other - city responsibility
Wooster Place	Wooster Square/Mill River	1	0.0389794	25.6545574	Other - city responsibility
Runo Terrace	Fair Haven Heights	1	0.0535262	18.6824482	Other - city responsibility
Chestnut Street	Wooster Square/Mill River	1	0.0645434	15.4934467	Other - city responsibility
South Water Street	Hill	4	0.2730207	14.6509046	Other - city responsibility
Goodyear Street	Newhallville	1	0.0872803	11.4573409	Other - city responsibility
Shepard Street	Newhallville	1	0.0877542	11.3954634	Other - city responsibility
Church Street	Downtown	5	0.4395389	11.3755583	Other - city responsibility
Ellsworth Avenue	Edgewood	3	0.2692809	11.1407811	Other - city responsibility
Compton Street	Dixwell	1	0.0967958	10.3310236	Other - city responsibility
Lexington Avenue	Fair Haven Heights	6	0.5997140	10.0047697	Other - city responsibility
Burns Street	East Rock	1	0.1078643	9.2709082	Other - city responsibility
Eden Street	East Shore	1	0.1097586	9.1109011	Other - city responsibility
Grace Street	East Rock	1	0.1112883	8.9856719	Other - city responsibility
Palmieri Avenue	Quinnipiac	1	0.1117958	8.9448791	Other - city responsibility
Ruby Street	Beaver Hills	1	0.1155855	8.6516021	Other - city responsibility
Sheldon Terrace	Prospect Hill	1	0.1184801	8.4402347	Other - city responsibility
Prospect Street	Downtown	2	0.2393937	8.3544383	Other - city responsibility
Elliot Street	Hill	1	0.1242936	8.0454694	Other - city responsibility
Vista Terrace	Westville	1	0.1280661	7.8084654	Other - city responsibility
Nelson Street	East Shore	1	0.1281936	7.8007019	Other - city responsibility
Pearl Street	East Rock	2	0.2708955	7.3829202	Other - city responsibility
Clinton Avenue	Fair Haven	2	0.2820954	7.0897989	Other - city responsibility
Orange Street	Downtown	4	0.5766699	6.9363776	Other - city responsibility
Chapel Street	Downtown	7	1.0692090	6.5468958	Other - city responsibility
Beacon Avenue	Annex	1	0.1649036	6.0641489	Other - city responsibility
Winthrop Avenue	Beaver Hills	2	0.3315126	6.0329537	Other - city responsibility
Downing Street	Fair Haven	1	0.1697196	5.8920722	Other - city responsibility
Whitney Avenue	Downtown	1	0.1703607	5.8698968	Other - city responsibility
Terrace Street	Annex	1	0.1756267	5.6938952	Other - city responsibility
Quinnipiac Avenue	Fair Haven Heights	3	0.5547728	5.4076194	Other - city responsibility
West Hazel Street	Newhallville	1	0.1914355	5.2236928	Other - city responsibility
Winchester Avenue	Prospect Hill	1	0.2070795	4.8290643	Other - city responsibility
College Street	Downtown	2	0.4274058	4.6793936	Other - city responsibility
Whitney Avenue	Prospect Hill	1	0.2216697	4.5112175	Other - city responsibility
Warwick Street	Annex	1	0.2263308	4.4183107	Other - city responsibility
Concord Street	East Shore	2	0.4973774	4.0210912	Other - city responsibility
Howard Avenue	Hill	3	0.7518806	3.9899954	Other - city responsibility
Summit Street	Fair Haven Heights	1	0.2704750	3.6972000	Other - city responsibility
Front Street	Fair Haven	3	0.8335743	3.5989593	Other - city responsibility
Westerleigh Road	Amity	1	0.2838442	3.5230600	Other - city responsibility
Saint John Street	Wooster Square/Mill River	1	0.2985548	3.3494691	Other - city responsibility
Colony Road	Beaver Hills	1	0.3082192	3.2444441	Other - city responsibility
Canner Street	East Rock	2	0.6225430	3.2126292	Other - city responsibility
Avon Street	East Rock	1	0.3236677	3.0895883	Other - city responsibility
River Street	Fair Haven	2	0.6485869	3.0836268	Other - city responsibility
Bradley Street	Downtown	1	0.3305096	3.0256310	Other - city responsibility
Dwight Street	Dwight	1	0.3353290	2.9821459	Other - city responsibility
Sherman Avenue	Dixwell	1	0.3360421	2.9758180	Other - city responsibility
Chapel Street	Wooster Square/Mill River	3	1.0136879	2.9594909	Other - city responsibility
Grand Avenue	Fair Haven	4	1.3560422	2.9497607	Other - city responsibility
Mitchell Drive	East Rock	1	0.3423740	2.9207828	Other - city responsibility
Court Street	Downtown	1	0.3482619	2.8714022	Other - city responsibility
Blake Street	West Rock	1	0.3511233	2.8480028	Other - city responsibility
Goffe Street	Dixwell	2	0.7134917	2.8031161	Other - city responsibility
Bristol Street	Dixwell	1	0.3610569	2.7696463	Other - city responsibility
Whitney Avenue	East Rock	1	0.3779844	2.6456117	Other - city responsibility
Burwell Street	Annex	1	0.3840501	2.6038271	Other - city responsibility
Kimberly Avenue	Hill	1	0.3958840	2.5259922	Other - city responsibility
Shelton Avenue	Newhallville	1	0.3973607	2.5166052	Other - city responsibility
Ray Road	Westville	1	0.4009101	2.4943248	Other - city responsibility
Middletown Avenue	Fair Haven	1	0.4019779	2.4876990	Other - city responsibility

street_name	neighborhood	n_issues	street_length	issues_per_mile	request_type
York Street	Downtown	1	0.4029923	2.4814372	Other - city responsibility
West Rock Avenue	Westville	1	0.4035379	2.4780820	Other - city responsibility
Stuyvesant Avenue	East Shore	1	0.4115464	2.4298596	Other - city responsibility
Ellsworth Avenue	Beaver Hills	1	0.4252091	2.3517841	Other - city responsibility
Starr Street	Newhallville	1	0.4301960	2.3245218	Other - city responsibility
Lenox Street	Fair Haven Heights	1	0.4395843	2.2748765	Other - city responsibility
Townsend Avenue	East Shore	2	0.9019680	2.2173735	Other - city responsibility
Whalley Avenue	Beaver Hills	1	0.4593522	2.1769790	Other - city responsibility
Wooster Street	Wooster Square/Mill River	1	0.4859004	2.0580350	Other - city responsibility
Cottage Street	East Rock	1	0.4867059	2.0546288	Other - city responsibility
Grafton Street	Fair Haven	1	0.5334183	1.8747013	Other - city responsibility
Trumbull Street	Downtown	1	0.5370371	1.8620687	Other - city responsibility
Humphrey Street	East Rock	1	0.5382259	1.8579560	Other - city responsibility
Whalley Avenue	Westville	1	0.5515371	1.8131146	Other - city responsibility
Chapel Street	Dwight	1	0.5592869	1.7879911	Other - city responsibility
Whalley Avenue	Edgewood	1	0.5833796	1.7141497	Other - city responsibility
Bishop Street	East Rock	1	0.5907038	1.6928959	Other - city responsibility
Lighthouse Road	East Shore	1	0.6076743	1.6456183	Other - city responsibility
State Street	Downtown	1	0.6486321	1.5417060	Other - city responsibility
Edgewood Avenue	Dwight	1	0.6831305	1.4638493	Other - city responsibility
South Frontage Road	Hill	1	0.7092947	1.4098511	Other - city responsibility
West Elm Street	Westville	1	0.7095281	1.4093875	Other - city responsibility
Orange Street	East Rock	1	0.7671879	1.3034616	Other - city responsibility
Chatham Street	Fair Haven	1	0.7696219	1.2993393	Other - city responsibility
Grand Avenue	Wooster Square/Mill River	1	0.7896551	1.2663756	Other - city responsibility
Edgewood Avenue	Edgewood	2	1.5831569	1.2632987	Other - city responsibility
Fairfield Street	Amity	1	0.8798249	1.1365898	Other - city responsibility
Edgewood Avenue	Westville	1	0.9198778	1.0871009	Other - city responsibility
Whalley Avenue	Amity	1	0.9397124	1.0641554	Other - city responsibility
Norton Parkway	Beaver Hills	1	0.9471054	1.0558487	Other - city responsibility
Willow Street	East Rock	1	1.0397909	0.9617318	Other - city responsibility
Long Wharf Drive	Long Wharf	1	1.2041590	0.8304551	Other - city responsibility
Congress Avenue	Hill	1	1.2573469	0.7953254	Other - city responsibility
Elliot Street	Downtown	1	NA	NA	Other - city responsibility
Ruby Street	Annex	1	NA	NA	Other - city responsibility



street_name	neighborhood	n_issues	street_length	issues_per_mile	request_type
-------------	--------------	----------	---------------	-----------------	--------------

street_name	neighborhood	n_issues	street_length	issues_per_mile	request_type
Wooster Place	Wooster Square/Mill River	1	0.0389794	25.6545574	Parks Request
Jefferson Street	Wooster Square/Mill River	1	0.0527551	18.9555283	Parks Request
Fitch Street	Westville	1	0.1139112	8.7787686	Parks Request
Front Street	Fair Haven	3	0.8335743	3.5989593	Parks Request
Edgewood Avenue	Edgewood	5	1.5831569	3.1582468	Parks Request
Yale Avenue	Westville	1	0.5402933	1.8508465	Parks Request
Hazel Street	Newhallville	1	0.5753380	1.7381088	Parks Request
Whalley Avenue	Edgewood	1	0.5833796	1.7141497	Parks Request
Lighthouse Road	East Shore	1	0.6076743	1.6456183	Parks Request
River Street	Fair Haven	1	0.6485869	1.5418134	Parks Request
Derby Avenue	West River	1	0.7036537	1.4211537	Parks Request
Orange Street	East Rock	1	0.7671879	1.3034616	Parks Request
Elm Street	Downtown	1	0.8568449	1.1670723	Parks Request
Chapel Street	Fair Haven	1	0.8931023	1.1196926	Parks Request
Edgewood Avenue	Westville	1	0.9198778	1.0871009	Parks Request
Chapel Street	Downtown	1	1.0692090	0.9352708	Parks Request
Peck Street	Fair Haven	1	1.0892966	0.9180236	Parks Request
Quinnipiac Avenue	Quinnipiac	1	1.3831448	0.7229901	Parks Request

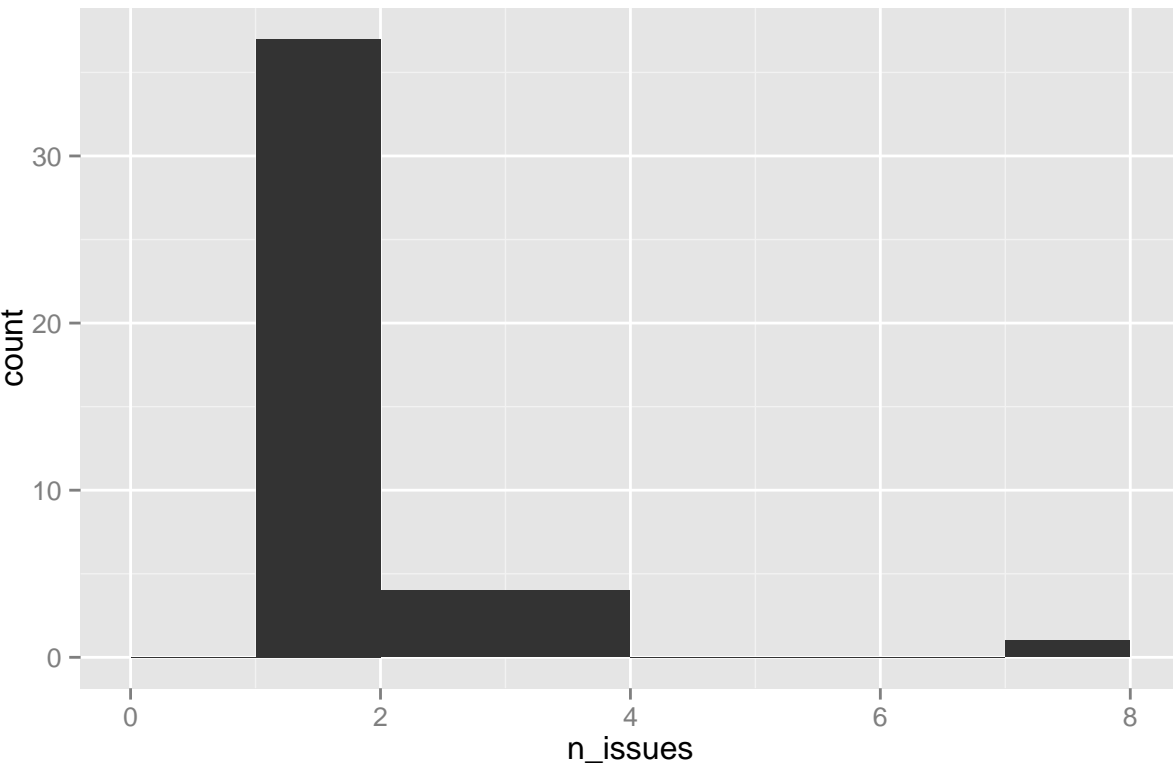


street_name	neighborhood	n_issues	street_length	issues_per_mile	request_type
East Grand Avenue	Quinnipiac	1	0.0076975	129.9126074	Policing Issue
Wooster Place	Wooster Square/Mill River	4	0.0389794	102.6182297	Policing Issue
Olive Street	Wooster Square/Mill River	2	0.0236420	84.5953489	Policing Issue
Court Street	Wooster Square/Mill River	6	0.0963123	62.2973555	Policing Issue
Academy Street	Wooster Square/Mill River	2	0.0387836	51.5682325	Policing Issue
Clifton Street	Quinnipiac	2	0.0425857	46.9640935	Policing Issue
Elliot Street	Hill	3	0.1242936	24.1364082	Policing Issue
Pearl Street	Downtown	1	0.0473597	21.1149878	Policing Issue
Compton Street	Dixwell	2	0.0967958	20.6620473	Policing Issue
Prospect Avenue	Annex	1	0.0517134	19.3373446	Policing Issue
Garden Street	Dwight	1	0.0539010	18.5525285	Policing Issue
Rosewood Avenue	Fair Haven Heights	2	0.1120488	17.8493657	Policing Issue
Tour Avenue	Westville	1	0.0615012	16.2598449	Policing Issue
Union Street	Downtown	2	0.1261527	15.8538021	Policing Issue
Chestnut Street	Wooster Square/Mill River	1	0.0645434	15.4934467	Policing Issue
North Bank Street	East Rock	1	0.0727503	13.7456483	Policing Issue
Stone Street	West Rock	1	0.0731121	13.6776206	Policing Issue

street_name	neighborhood	n_issues	street_length	issues_per_mile	request_type
Prospect Street	Downtown	3	0.2393937	12.5316575	Policing Issue
Downing Street	Fair Haven	2	0.1697196	11.7841445	Policing Issue
Church Street	Downtown	5	0.4395389	11.3755583	Policing Issue
Ellsworth Avenue	Edgewood	3	0.2692809	11.1407811	Policing Issue
Clinton Avenue	Fair Haven	3	0.2820954	10.6346984	Policing Issue
Leila Street	Fair Haven Heights	1	0.0953874	10.4835662	Policing Issue
Whalley Avenue	Edgewood	6	0.5833796	10.2848983	Policing Issue
College Street	Hill	1	0.0974500	10.2616725	Policing Issue
Union Avenue	Hill	2	0.1949188	10.2606841	Policing Issue
Mechanic Street	East Rock	2	0.1973588	10.1338270	Policing Issue
Phillip Street	Westville	1	0.1009346	9.9074029	Policing Issue
Front Street	Fair Haven	8	0.8335743	9.5972249	Policing Issue
Greenwich Avenue	Hill	2	0.2219064	9.0128110	Policing Issue
Quinnipiac Avenue	Fair Haven Heights	5	0.5547728	9.0126991	Policing Issue
Palmieri Avenue	Quinnipiac	1	0.1117958	8.9448791	Policing Issue
Nicoll Street	East Rock	3	0.3493867	8.5864756	Policing Issue
Chapel Street	Downtown	9	1.0692090	8.4174375	Policing Issue
Arden Street	East Shore	1	0.1206380	8.2892615	Policing Issue
Eastern Street	Fair Haven Heights	3	0.3622149	8.2823766	Policing Issue
Edgewood Avenue	Edgewood	13	1.5831569	8.2114416	Policing Issue
Davis Street	Amity	1	0.1265928	7.8993427	Policing Issue
Carmel Street	Beaver Hills	1	0.1279147	7.8177111	Policing Issue
Farren Avenue	Annex	1	0.1280419	7.8099446	Policing Issue
State Street	Downtown	5	0.6486321	7.7085301	Policing Issue
Kensington Street	Dwight	1	0.1297747	7.7056615	Policing Issue
Trumbull Street	Downtown	4	0.5370371	7.4482750	Policing Issue
South Water Street	Hill	2	0.2730207	7.3254523	Policing Issue
1st Avenue	Fair Haven Heights	1	0.1381223	7.2399590	Policing Issue
Barnett Street	Westville	1	0.1385054	7.2199347	Policing Issue
Hyde Street	East Shore	1	0.1399378	7.1460343	Policing Issue
College Street	Downtown	3	0.4274058	7.0190904	Policing Issue
Dean Street	East Shore	2	0.2898090	6.9010963	Policing Issue
Chapel Street	Edgewood	4	0.5999659	6.6670459	Policing Issue
Temple Street	Downtown	4	0.6225582	6.4251020	Policing Issue
Hubinger Street	Edgewood	1	0.1560082	6.4099175	Policing Issue
Wooster Street	Wooster Square/Mill River	3	0.4859004	6.1741049	Policing Issue
Edwards Street	East Rock	4	0.6522110	6.1329842	Policing Issue
Concord Street	East Shore	3	0.4973774	6.0316368	Policing Issue
Livingston Street	East Rock	3	0.5061122	5.9275393	Policing Issue
Eld Street	Downtown	1	0.1776704	5.6284003	Policing Issue
Chapel Street	Dwight	3	0.5592869	5.3639732	Policing Issue
4th Street	Hill	1	0.1878715	5.3227859	Policing Issue
Howard Avenue	Hill	4	0.7518806	5.3199939	Policing Issue
Winchester Avenue	Newhallville	1	0.1883980	5.3079117	Policing Issue
Blatchley Avenue	Fair Haven	2	0.3811083	5.2478524	Policing Issue
Orange Street	Downtown	3	0.5766699	5.2022832	Policing Issue
Olive Street	Downtown	1	0.1956954	5.1099821	Policing Issue
Quinnipiac Avenue	Quinnipiac	7	1.3831448	5.0609305	Policing Issue
Howard Street	Fair Haven Heights	1	0.2066037	4.8401848	Policing Issue
Alden Avenue	Westville	2	0.4243344	4.7132642	Policing Issue
William Street	Wooster Square/Mill River	1	0.2332586	4.2870879	Policing Issue
Nash Street	East Rock	1	0.2373071	4.2139488	Policing Issue
Westwood Road	Westville	2	0.4833635	4.1376732	Policing Issue
Rock Street	East Rock	1	0.2431253	4.1131056	Policing Issue
Cottage Street	East Rock	2	0.4867059	4.1092577	Policing Issue
Mansfield Street	Prospect Hill	1	0.2473215	4.0433198	Policing Issue
Clark Street	East Rock	1	0.2535524	3.9439575	Policing Issue
Linden Street	East Rock	2	0.5086579	3.9319161	Policing Issue
Chester Street	Annex	1	0.2551335	3.9195165	Policing Issue
Fair Street	Downtown	1	0.2555148	3.9136674	Policing Issue
George Street	Dwight	1	0.2555403	3.9132773	Policing Issue
Grafton Street	Fair Haven	2	0.5334183	3.7494026	Policing Issue
West Park Avenue	Edgewood	1	0.2679796	3.7316277	Policing Issue
Summit Street	Fair Haven Heights	1	0.2704750	3.6972000	Policing Issue

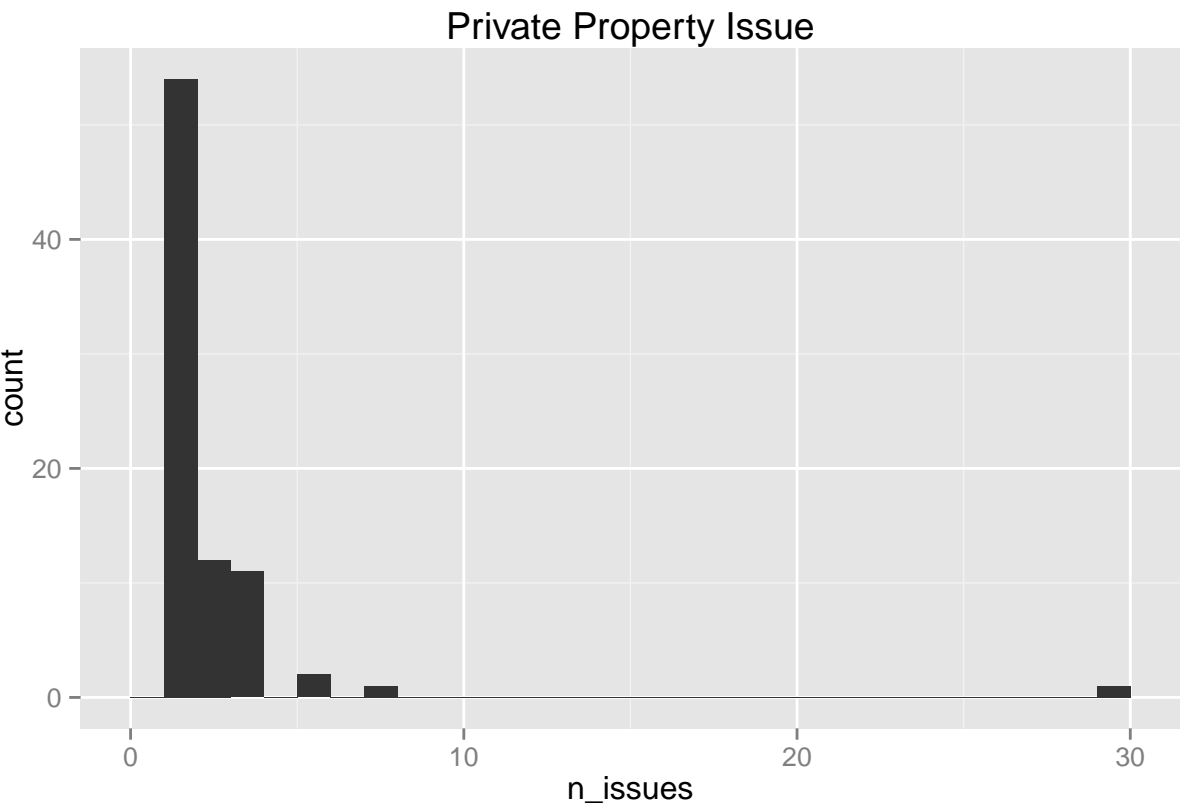
street_name	neighborhood	n_issues	street_length	issues_per_mile	request_type
Ferry Street	Fair Haven	2	0.5579110	3.5848009	Policing Issue
Howe Street	Dwight	1	0.2791614	3.5821570	Policing Issue
Everit Street	East Rock	1	0.2798885	3.5728517	Policing Issue
Lexington Avenue	Fair Haven Heights	2	0.5997140	3.3349232	Policing Issue
Munson Street	Newhallville	1	0.3089743	3.2365146	Policing Issue
Lilac Street	Newhallville	1	0.3101706	3.2240319	Policing Issue
East Street	Wooster Square/Mill River	1	0.3109830	3.2156098	Policing Issue
Grove Street	Downtown	2	0.6299576	3.1748169	Policing Issue
Poplar Street	Fair Haven	1	0.3208611	3.1166137	Policing Issue
Bradley Street	Downtown	1	0.3305096	3.0256310	Policing Issue
Winthrop Avenue	Beaver Hills	1	0.3315126	3.0164769	Policing Issue
Dwight Street	Dwight	1	0.3353290	2.9821459	Policing Issue
Townsend Avenue	Annex	1	0.3407540	2.9346680	Policing Issue
Moreland Road	Beaver Hills	1	0.3408103	2.9341839	Policing Issue
Peat Meadow Road	Annex	1	0.3410343	2.9322566	Policing Issue
Edgewood Avenue	Dwight	2	0.6831305	2.9276985	Policing Issue
Mitchell Drive	East Rock	1	0.3423740	2.9207828	Policing Issue
English Street	Fair Haven	1	0.3424198	2.9203920	Policing Issue
Court Street	Downtown	1	0.3482619	2.8714022	Policing Issue
Lawrence Street	East Rock	2	0.7099764	2.8169950	Policing Issue
Cold Spring Street	East Rock	1	0.3557521	2.8109461	Policing Issue
Parmelee Avenue	West River	1	0.3564732	2.8052597	Policing Issue
Foster Street	East Rock	1	0.3627332	2.7568473	Policing Issue
Peck Street	Fair Haven	3	1.0892966	2.7540709	Policing Issue
James Street	Fair Haven	1	0.3708896	2.6962204	Policing Issue
Whitney Avenue	East Rock	1	0.3779844	2.6456117	Policing Issue
Orange Street	East Rock	2	0.7671879	2.6069233	Policing Issue
Prospect Street	Prospect Hill	1	0.3842830	2.6022488	Policing Issue
Chatham Street	Fair Haven	2	0.7696219	2.5986786	Policing Issue
Lombard Street	Fair Haven	3	1.1650639	2.5749660	Policing Issue
Middletown Avenue	Fair Haven	1	0.4019779	2.4876990	Policing Issue
York Street	Downtown	1	0.4029923	2.4814372	Policing Issue
West Rock Avenue	Westville	1	0.4035379	2.4780820	Policing Issue
State Street	Fair Haven	1	0.4260978	2.3468792	Policing Issue
Elm Street	Downtown	2	0.8568449	2.3341447	Policing Issue
Starr Street	Newhallville	1	0.4301960	2.3245218	Policing Issue
Crown Street	Downtown	2	0.8791276	2.2749826	Policing Issue
Lenox Street	Fair Haven Heights	1	0.4395843	2.2748765	Policing Issue
Grand Avenue	Fair Haven	3	1.3560422	2.2123205	Policing Issue
Whalley Avenue	Beaver Hills	1	0.4593522	2.1769790	Policing Issue
Edgewood Avenue	Westville	2	0.9198778	2.1742017	Policing Issue
Central Avenue	Westville	1	0.4902698	2.0396933	Policing Issue
East Rock Road	Prospect Hill	1	0.5000661	1.9997358	Policing Issue
Willard Street	Westville	1	0.5263154	1.9000014	Policing Issue
Humphrey Street	East Rock	1	0.5382259	1.8579560	Policing Issue
Yale Avenue	Westville	1	0.5402933	1.8508465	Policing Issue
Bishop Street	East Rock	1	0.5907038	1.6928959	Policing Issue
Lighthouse Road	East Shore	1	0.6076743	1.6456183	Policing Issue
Wall Street	Downtown	1	0.6197135	1.6136489	Policing Issue
Canner Street	East Rock	1	0.6225430	1.6063146	Policing Issue
Goffe Terrace	Beaver Hills	1	0.6295469	1.5884439	Policing Issue
Maple Street	Edgewood	1	0.6464157	1.5469922	Policing Issue
Elm Street	Dwight	1	0.7384336	1.3542178	Policing Issue
Clifton Street	Fair Haven Heights	1	0.7734665	1.2928809	Policing Issue
Elm Street	Edgewood	1	0.8212605	1.2176405	Policing Issue
Pine Street	Fair Haven	1	0.8963490	1.1156369	Policing Issue
Townsend Avenue	East Shore	1	0.9019680	1.1086868	Policing Issue
Chapel Street	Wooster Square/Mill River	1	1.0136879	0.9864970	Policing Issue
Willow Street	East Rock	1	1.0397909	0.9617318	Policing Issue
Russell Street	Fair Haven Heights	1	1.0493334	0.9529860	Policing Issue
Fountain Street	Westville	1	1.2172971	0.8214921	Policing Issue
Elliot Street	Downtown	1	NA	NA	Policing Issue
Sea Street	Long Wharf	1	NA	NA	Policing Issue
Union Avenue	Downtown	1	NA	NA	Policing Issue

Potholes



street_name	neighborhood	n_issues	street_length	issues_per_mile	request_type
East Shore Parkway	Annex	1	0.0370558	26.9862942	Potholes
Sperry Street	Dixwell	1	0.0421906	23.7019389	Potholes
Pearl Street	Downtown	1	0.0473597	21.1149878	Potholes
Ellsworth Avenue	West River	1	0.0715905	13.9683271	Potholes
Winchester Avenue	Dixwell	2	0.2075273	9.6372845	Potholes
Connecticut Avenue	Annex	1	0.1252586	7.9834845	Potholes
Woodland Street	Dixwell	1	0.1331103	7.5125685	Potholes
Barnett Street	Westville	1	0.1385054	7.2199347	Potholes
Ellsworth Avenue	Beaver Hills	3	0.4252091	7.0553523	Potholes
Willow Street	East Rock	7	1.0397909	6.7321228	Potholes
Hubinger Street	Edgewood	1	0.1560082	6.4099175	Potholes
Burwell Street	Annex	2	0.3840501	5.2076543	Potholes
Prospect Street	Prospect Hill	2	0.3842830	5.2044976	Potholes
Orchard Street	Dwight	1	0.2057226	4.8609135	Potholes
Derby Avenue	West River	3	0.7036537	4.2634610	Potholes
Audubon Street	Downtown	1	0.2578558	3.8781371	Potholes
Amity Road	Amity	1	0.2659737	3.7597709	Potholes
Morse Place	East Shore	1	0.2678499	3.7334339	Potholes
Cooper Place	Westville	1	0.2697198	3.7075509	Potholes
Webster Street	Dixwell	2	0.5700412	3.5085184	Potholes
Crown Street	Downtown	3	0.8791276	3.4124739	Potholes
Townsend Avenue	Annex	1	0.3407540	2.9346680	Potholes
Eastern Street	Fair Haven Heights	1	0.3622149	2.7607922	Potholes
James Street	Fair Haven	1	0.3708896	2.6962204	Potholes
Blatchley Avenue	Fair Haven	1	0.3811083	2.6239262	Potholes
Shelton Avenue	Newhallville	1	0.3973607	2.5166052	Potholes
Long Wharf Drive	Long Wharf	3	1.2041590	2.4913653	Potholes
York Street	Downtown	1	0.4029923	2.4814372	Potholes
Church Street	Downtown	1	0.4395389	2.2751117	Potholes
Canner Street	Prospect Hill	1	0.4435559	2.2545071	Potholes
Livingston Street	East Rock	1	0.5061122	1.9758464	Potholes
Willard Street	Westville	1	0.5263154	1.9000014	Potholes
Humphrey Street	East Rock	1	0.5382259	1.8579560	Potholes
Orange Street	Downtown	1	0.5766699	1.7340944	Potholes
Judwin Avenue	Westville	1	0.5927162	1.6871480	Potholes
Lighthouse Road	East Shore	1	0.6076743	1.6456183	Potholes
Temple Street	Downtown	1	0.6225582	1.6062755	Potholes
State Street	Downtown	1	0.6486321	1.5417060	Potholes
Lamberton Street	Hill	1	0.6740861	1.4834900	Potholes

street_name	neighborhood	n_issues	street_length	issues_per_mile	request_type
Edgewood Avenue	Dwight	1	0.6831305	1.4638493	Potholes
Orange Street	East Rock	1	0.7671879	1.3034616	Potholes
Fairfield Street	Amity	1	0.8798249	1.1365898	Potholes
Chapel Street	Wooster Square/Mill River	1	1.0136879	0.9864970	Potholes
Peck Street	Fair Haven	1	1.0892966	0.9180236	Potholes
Congress Avenue	Hill	1	1.2573469	0.7953254	Potholes
Quinnipiac Avenue	Quinnipiac	1	1.3831448	0.7229901	Potholes

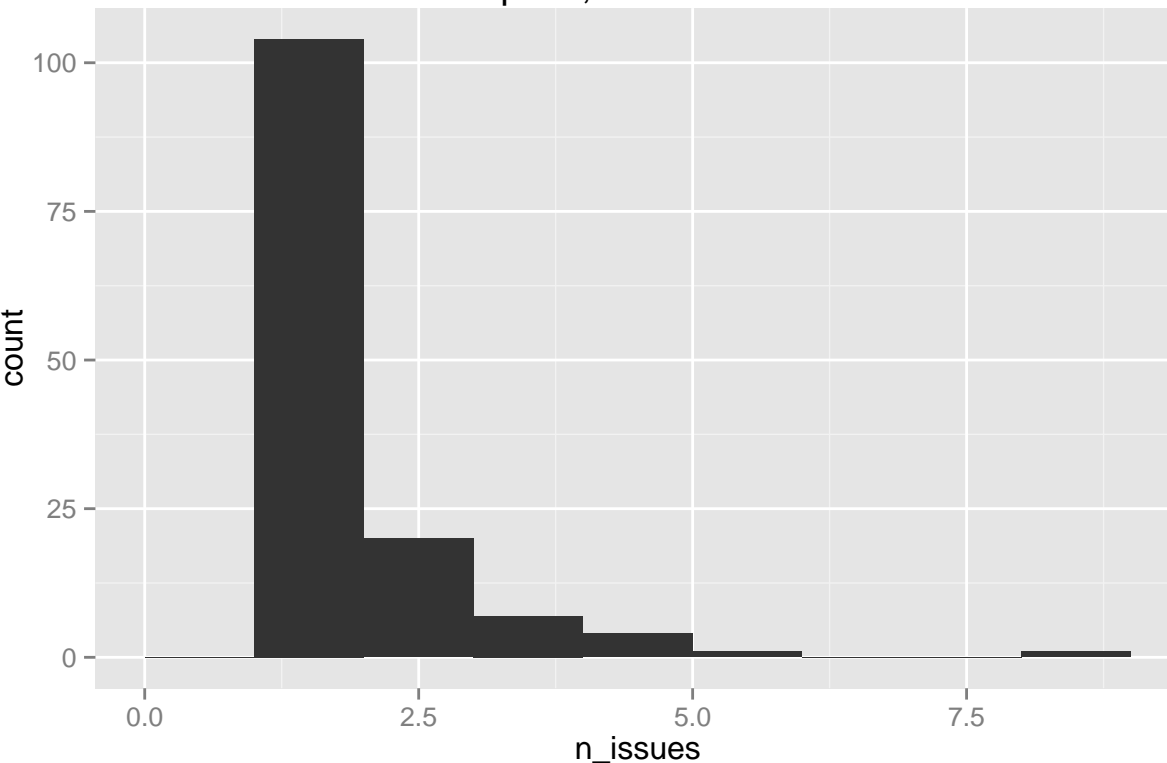


street_name	neighborhood	n_issues	street_length	issues_per_mile	request_type
Lexington Avenue	Fair Haven Heights	29	0.5997140	48.3563868	Private Property Issue
Palmieri Avenue	Quinnipiac	5	0.1117958	44.7243957	Private Property Issue
Compton Street	Dixwell	3	0.0967958	30.9930709	Private Property Issue
Huntington Avenue	Annex	3	0.1180665	25.4094010	Private Property Issue
Arden Street	East Shore	3	0.1206380	24.8677844	Private Property Issue
Clinton Avenue	Fair Haven	7	0.2820954	24.8142962	Private Property Issue
King Place	Hill	1	0.0695949	14.3688782	Private Property Issue
Winthrop Avenue	West River	2	0.1448926	13.8033304	Private Property Issue
Harrison Street	Westville	1	0.0920679	10.8615532	Private Property Issue
Sheffield Avenue	Prospect Hill	2	0.1877586	10.6519756	Private Property Issue
Elaine Terrace	Annex	1	0.0973232	10.2750404	Private Property Issue
Olive Street	Downtown	2	0.1956954	10.2199641	Private Property Issue
Mechanic Street	East Rock	2	0.1973588	10.1338270	Private Property Issue
Whittlesey Avenue	Beaver Hills	1	0.1033689	9.6740880	Private Property Issue
Winchester Avenue	Dixwell	2	0.2075273	9.6372845	Private Property Issue
Bellevue Road	Beaver Hills	3	0.3176761	9.4435806	Private Property Issue
Rock View Terrace	Beaver Hills	1	0.1081605	9.2455219	Private Property Issue
Rosewood Avenue	Fair Haven Heights	1	0.1120488	8.9246829	Private Property Issue
State Street	Wooster Square/Mill River	3	0.3524380	8.5121361	Private Property Issue
Elliot Street	Hill	1	0.1242936	8.0454694	Private Property Issue
Pond Street	Newhallville	2	0.2664687	7.5055720	Private Property Issue
Ellsworth Avenue	Edgewood	2	0.2692809	7.4271874	Private Property Issue
Elizabeth Ann Drive	East Shore	1	0.1353908	7.3860253	Private Property Issue
Church Street	Downtown	3	0.4395389	6.8253350	Private Property Issue
Downing Street	Fair Haven	1	0.1697196	5.8920722	Private Property Issue
Whitney Avenue	Downtown	1	0.1703607	5.8698968	Private Property Issue
Terrace Street	Annex	1	0.1756267	5.6938952	Private Property Issue
Cedar Street	Hill	2	0.3605580	5.5469581	Private Property Issue

street_name	neighborhood	n_issues	street_length	issues_per_mile	request_type
Foster Street	East Rock	2	0.3627332	5.5136945	Private Property Issue
Lyon Street	Wooster Square/Mill River	1	0.1832697	5.4564386	Private Property Issue
4th Street	Hill	1	0.1878715	5.3227859	Private Property Issue
Winchester Avenue	Newhallville	1	0.1883980	5.3079117	Private Property Issue
Orange Street	Downtown	3	0.5766699	5.2022832	Private Property Issue
Chapel Street	Edgewood	3	0.5999659	5.0002844	Private Property Issue
Frank Street	Hill	2	0.4057516	4.9291245	Private Property Issue
Raynham Road	East Shore	1	0.2223489	4.4974365	Private Property Issue
Edgewood Avenue	Dwight	3	0.6831305	4.3915478	Private Property Issue
Dorman Street	Newhallville	1	0.2283221	4.3797776	Private Property Issue
Anita Street	Beaver Hills	1	0.2326573	4.2981668	Private Property Issue
Hervey Street	East Shore	1	0.2409162	4.1508205	Private Property Issue
Quinnipiac Avenue	Annex	1	0.2533323	3.9473853	Private Property Issue
Clark Street	East Rock	1	0.2535524	3.9439575	Private Property Issue
Newhall Street	Newhallville	1	0.2573993	3.8850143	Private Property Issue
Grafton Street	Fair Haven	2	0.5334183	3.7494026	Private Property Issue
Orchard Street	Dixwell	1	0.3026640	3.3039933	Private Property Issue
East Street	Wooster Square/Mill River	1	0.3109830	3.2156098	Private Property Issue
Poplar Street	Fair Haven	1	0.3208611	3.1166137	Private Property Issue
Chapel Street	Downtown	3	1.0692090	2.8058125	Private Property Issue
Girard Avenue	East Shore	1	0.3667646	2.7265442	Private Property Issue
Diamond Street	Beaver Hills	1	0.3817897	2.6192428	Private Property Issue
York Street	Downtown	1	0.4029923	2.4814372	Private Property Issue
Stuyvesant Avenue	East Shore	1	0.4115464	2.4298596	Private Property Issue
Ellsworth Avenue	Beaver Hills	1	0.4252091	2.3517841	Private Property Issue
Forest Road	Westville	1	0.4252357	2.3516370	Private Property Issue
Lenox Street	Fair Haven Heights	1	0.4395843	2.2748765	Private Property Issue
Canner Street	Prospect Hill	1	0.4435559	2.2545071	Private Property Issue
Concord Street	East Shore	1	0.4973774	2.0105456	Private Property Issue
Linden Street	East Rock	1	0.5086579	1.9659581	Private Property Issue
Russell Street	Fair Haven Heights	2	1.0493334	1.9059720	Private Property Issue
Ivy Street	Newhallville	1	0.5532220	1.8075925	Private Property Issue
Quinnipiac Avenue	Fair Haven Heights	1	0.5547728	1.8025398	Private Property Issue
Webster Street	Dixwell	1	0.5700412	1.7542592	Private Property Issue
Whalley Avenue	Edgewood	1	0.5833796	1.7141497	Private Property Issue
Temple Street	Downtown	1	0.6225582	1.6062755	Private Property Issue
State Street	Downtown	1	0.6486321	1.5417060	Private Property Issue
Fort Hale Road	East Shore	1	0.7290797	1.3715921	Private Property Issue
Clifton Street	Fair Haven Heights	1	0.7734665	1.2928809	Private Property Issue
Front Street	Fair Haven	1	0.8335743	1.1996531	Private Property Issue
Elm Street	Downtown	1	0.8568449	1.1670723	Private Property Issue
Chapel Street	Fair Haven	1	0.8931023	1.1196926	Private Property Issue
Pine Street	Fair Haven	1	0.8963490	1.1156369	Private Property Issue
Townsend Avenue	East Shore	1	0.9019680	1.1086868	Private Property Issue
Exchange Street	Fair Haven	1	0.9840836	1.0161738	Private Property Issue
Chapel Street	Wooster Square/Mill River	1	1.0136879	0.9864970	Private Property Issue
Willow Street	East Rock	1	1.0397909	0.9617318	Private Property Issue
Lombard Street	Fair Haven	1	1.1650639	0.8583220	Private Property Issue
Elliot Street	Downtown	5	NA	NA	Private Property Issue
Sherman Avenue	Beaver Hills	3	NA	NA	Private Property Issue
Townsend Street	Downtown	1	NA	NA	Private Property Issue
Whalley Avenue	Dixwell	1	NA	NA	Private Property Issue
Winthrop Avenue	Downtown	1	NA	NA	Private Property Issue



Public Space, Streets and Drains

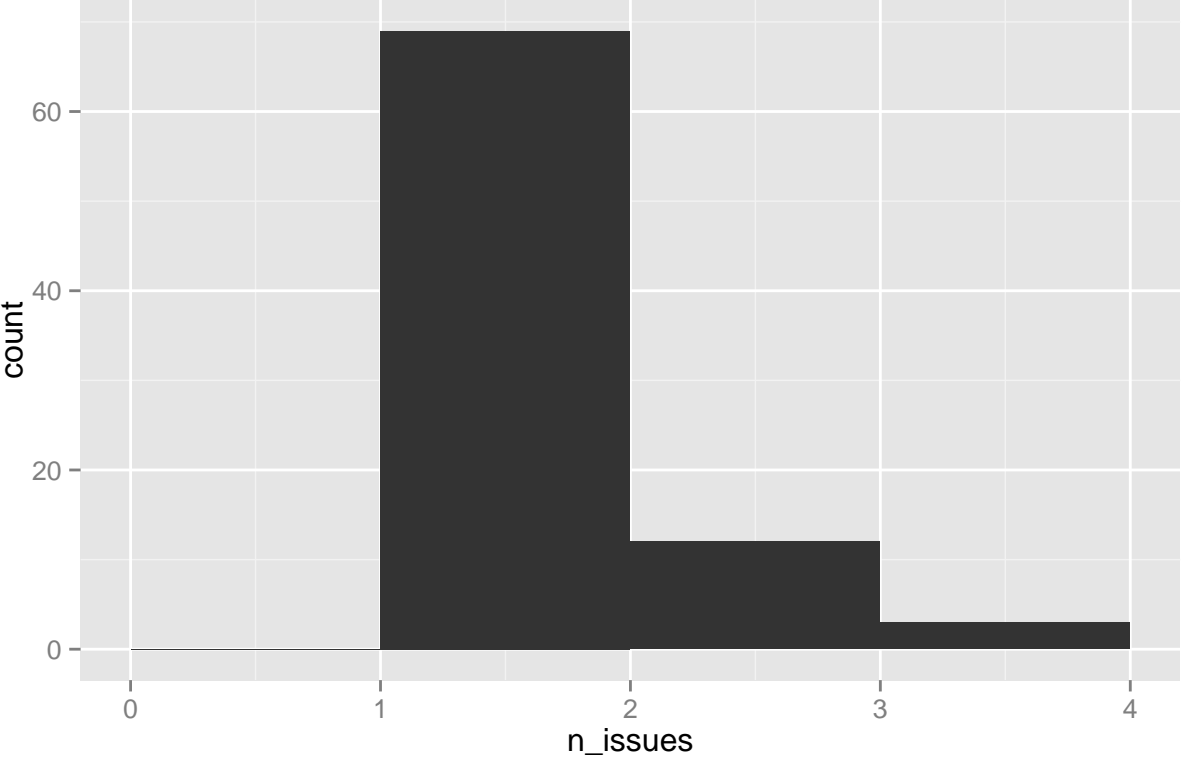


street_name	neighborhood	n_issues	street_length	issues_per_mile	request_type
Cove Place	East Shore	1	0.0114069	87.6662651	Public Space, Streets and Drains
Pardee Place	Amity	1	0.0156728	63.8048027	Public Space, Streets and Drains
Olive Street	Wooster Square/Mill River	1	0.0236420	42.2976744	Public Space, Streets and Drains
Legion Avenue	Hill	1	0.0332885	30.0404188	Public Space, Streets and Drains
Academy Street	Wooster Square/Mill River	1	0.0387836	25.7841162	Public Space, Streets and Drains
Batter Terrace	West River	1	0.0400610	24.9619075	Public Space, Streets and Drains
Greenwood Street	West River	2	0.0912420	21.9197282	Public Space, Streets and Drains
Pearl Street	Downtown	1	0.0473597	21.1149878	Public Space, Streets and Drains
Porter Street	West River	2	0.0951061	21.0291388	Public Space, Streets and Drains
Howe Street	Downtown	1	0.0571212	17.5066464	Public Space, Streets and Drains
Mansion Street	East Shore	1	0.0602345	16.6017843	Public Space, Streets and Drains
Davis Street	Amity	2	0.1265928	15.7986853	Public Space, Streets and Drains
Union Avenue	Hill	3	0.1949188	15.3910262	Public Space, Streets and Drains
Artizan Street	Downtown	1	0.0650558	15.3714217	Public Space, Streets and Drains
Lincoln Street	Downtown	2	0.1644848	12.1591757	Public Space, Streets and Drains
South Water Street	Hill	3	0.2730207	10.9881785	Public Space, Streets and Drains
Robertson Street	Fair Haven Heights	1	0.0935506	10.6894016	Public Space, Streets and Drains
Oak Ridge Drive	Quinnipiac	1	0.0960753	10.4085066	Public Space, Streets and Drains
Dean Street	East Shore	3	0.2898090	10.3516444	Public Space, Streets and Drains
Winchester Avenue	Dixwell	2	0.2075273	9.6372845	Public Space, Streets and Drains
Park Street	Hill	1	0.1057916	9.4525432	Public Space, Streets and Drains
Orchard Street	West River	1	0.1082599	9.2370263	Public Space, Streets and Drains
Whitney Avenue	Prospect Hill	2	0.2216697	9.0224350	Public Space, Streets and Drains
Valley Street	Westville	1	0.1141193	8.7627594	Public Space, Streets and Drains
Redfield Street	Hill	1	0.1229751	8.1317283	Public Space, Streets and Drains
Union Street	Downtown	1	0.1261527	7.9269011	Public Space, Streets and Drains
Linden Street	East Rock	4	0.5086579	7.8638322	Public Space, Streets and Drains
Farren Avenue	Annex	1	0.1280419	7.8099446	Public Space, Streets and Drains
State Street	Downtown	5	0.6486321	7.7085301	Public Space, Streets and Drains
Chapel Street	Downtown	8	1.0692090	7.4821667	Public Space, Streets and Drains
Elizabeth Ann Drive	East Shore	1	0.1353908	7.3860253	Public Space, Streets and Drains
Ferry Street	Fair Haven	4	0.5579110	7.1696017	Public Space, Streets and Drains
West Read Street	Newhallville	1	0.1405527	7.1147691	Public Space, Streets and Drains
Orange Street	Downtown	4	0.5766699	6.9363776	Public Space, Streets and Drains
Butler Street	Newhallville	1	0.1445040	6.9202230	Public Space, Streets and Drains
Hillhouse Avenue	Downtown	1	0.1525345	6.5558937	Public Space, Streets and Drains
East Street	Wooster Square/Mill River	2	0.3109830	6.4312195	Public Space, Streets and Drains
Fountain Terrace	Westville	1	0.1580052	6.3289069	Public Space, Streets and Drains
Grand Avenue	Downtown	1	0.1613423	6.1980042	Public Space, Streets and Drains

street_name	neighborhood	n_issues	street_length	issues_per_mile	request_type
Concord Street	East Shore	3	0.4973774	6.0316368	Public Space, Streets and Drains
Melrose Drive	Quinnipiac	1	0.1694201	5.9024868	Public Space, Streets and Drains
Downing Street	Fair Haven	1	0.1697196	5.8920722	Public Space, Streets and Drains
Whitney Avenue	Downtown	1	0.1703607	5.8698968	Public Space, Streets and Drains
Sherman Avenue	West River	1	0.1714407	5.8329197	Public Space, Streets and Drains
Eld Street	Downtown	1	0.1776704	5.6284003	Public Space, Streets and Drains
Winchester Avenue	Newhallville	1	0.1883980	5.3079117	Public Space, Streets and Drains
Olive Street	Downtown	1	0.1956954	5.1099821	Public Space, Streets and Drains
Mechanic Street	East Rock	1	0.1973588	5.0669135	Public Space, Streets and Drains
Hobart Street	Edgewood	1	0.2008622	4.9785388	Public Space, Streets and Drains
Lawncrest Road	Amity	2	0.4109376	4.8669189	Public Space, Streets and Drains
Front Street	Fair Haven	4	0.8335743	4.7986124	Public Space, Streets and Drains
Ellsworth Avenue	Beaver Hills	2	0.4252091	4.7035682	Public Space, Streets and Drains
Read Street	Newhallville	2	0.4366729	4.5800868	Public Space, Streets and Drains
Springside Avenue	West Rock	2	0.4417680	4.5272629	Public Space, Streets and Drains
County Street	Dixwell	1	0.2289977	4.3668554	Public Space, Streets and Drains
Beverly Road	Amity	1	0.2312253	4.3247859	Public Space, Streets and Drains
Alston Avenue	Westville	1	0.2456260	4.0712305	Public Space, Streets and Drains
Willis Street	Newhallville	1	0.2512949	3.9793884	Public Space, Streets and Drains
Quinnipiac Avenue	Annex	1	0.2533323	3.9473853	Public Space, Streets and Drains
Newhall Street	Newhallville	1	0.2573993	3.8850143	Public Space, Streets and Drains
Audubon Street	Downtown	1	0.2578558	3.8781371	Public Space, Streets and Drains
Morse Place	East Shore	1	0.2678499	3.7334339	Public Space, Streets and Drains
West Park Avenue	Edgewood	1	0.2679796	3.7316277	Public Space, Streets and Drains
Cooper Place	Westville	1	0.2697198	3.7075509	Public Space, Streets and Drains
Pearl Street	East Rock	1	0.2708955	3.6914601	Public Space, Streets and Drains
Dixwell Avenue	Newhallville	1	0.2788937	3.5855960	Public Space, Streets and Drains
Howe Street	Dwight	1	0.2791614	3.5821570	Public Space, Streets and Drains
George Street	Downtown	3	0.8539665	3.5130185	Public Space, Streets and Drains
Webster Street	Dixwell	2	0.5700412	3.5085184	Public Space, Streets and Drains
Elm Street	Downtown	3	0.8568449	3.5012170	Public Space, Streets and Drains
Woodbridge Avenue	Westville	1	0.2858210	3.4986929	Public Space, Streets and Drains
Ramsdell Street	Amity	1	0.2945843	3.3946139	Public Space, Streets and Drains
Park Street	Downtown	1	0.3078484	3.2483524	Public Space, Streets and Drains
Division Street	Prospect Hill	1	0.3133297	3.1915263	Public Space, Streets and Drains
State Street	East Rock	1	0.3186086	3.1386470	Public Space, Streets and Drains
Winthrop Avenue	Beaver Hills	1	0.3315126	3.0164769	Public Space, Streets and Drains
Dwight Street	Dwight	1	0.3353290	2.9821459	Public Space, Streets and Drains
Judson Avenue	West River	1	0.3439035	2.9077920	Public Space, Streets and Drains
Court Street	Downtown	1	0.3482619	2.8714022	Public Space, Streets and Drains
Fountain Street	Amity	3	1.0550222	2.8435421	Public Space, Streets and Drains
High Street	Downtown	1	0.3592231	2.7837855	Public Space, Streets and Drains
Osborn Avenue	Beaver Hills	1	0.3592668	2.7834469	Public Space, Streets and Drains
Bristol Street	Dixwell	1	0.3610569	2.7696463	Public Space, Streets and Drains
Blatchley Avenue	Fair Haven	1	0.3811083	2.6239262	Public Space, Streets and Drains
Burwell Street	Annex	1	0.3840501	2.6038271	Public Space, Streets and Drains
Prospect Street	Prospect Hill	1	0.3842830	2.6022488	Public Space, Streets and Drains
Rock Creek Road	Amity	1	0.3951398	2.5307501	Public Space, Streets and Drains
Shelton Avenue	Newhallville	1	0.3973607	2.5166052	Public Space, Streets and Drains
York Street	Downtown	1	0.4029923	2.4814372	Public Space, Streets and Drains
Elm Street	Edgewood	2	0.8212605	2.4352810	Public Space, Streets and Drains
Stuyvesant Avenue	East Shore	1	0.4115464	2.4298596	Public Space, Streets and Drains
Forest Road	Westville	1	0.4252357	2.3516370	Public Space, Streets and Drains
Woolsey Street	Fair Haven	1	0.4261201	2.3467564	Public Space, Streets and Drains
College Street	Downtown	1	0.4274058	2.3396968	Public Space, Streets and Drains
Church Street	Downtown	1	0.4395389	2.2751117	Public Space, Streets and Drains
Crown Street	Downtown	2	0.8791276	2.2749826	Public Space, Streets and Drains
Lenox Street	Fair Haven Heights	1	0.4395843	2.2748765	Public Space, Streets and Drains
Norton Parkway	Beaver Hills	2	0.9471054	2.1116974	Public Space, Streets and Drains
Cleveland Road	Westville	1	0.4858063	2.0584335	Public Space, Streets and Drains
Wooster Street	Wooster Square/Mill River	1	0.4859004	2.0580350	Public Space, Streets and Drains
Livingston Street	East Rock	1	0.5061122	1.9758464	Public Space, Streets and Drains
Chapel Street	Wooster Square/Mill River	2	1.0136879	1.9729939	Public Space, Streets and Drains
Sea Street	Hill	1	0.5185995	1.9282704	Public Space, Streets and Drains

street_name	neighborhood	n_issues	street_length	issues_per_mile	request_type
Willow Street	East Rock	2	1.0397909	1.9234636	Public Space, Streets and Drains
Division Street	Newhallville	1	0.5201737	1.9224347	Public Space, Streets and Drains
Russell Street	Fair Haven Heights	2	1.0493334	1.9059720	Public Space, Streets and Drains
Yale Avenue	Westville	1	0.5402933	1.8508465	Public Space, Streets and Drains
Whalley Avenue	Westville	1	0.5515371	1.8131146	Public Space, Streets and Drains
Sylvan Avenue	Hill	1	0.5747179	1.7399840	Public Space, Streets and Drains
Woodward Avenue	East Shore	1	0.5838340	1.7128157	Public Space, Streets and Drains
Davenport Avenue	Hill	1	0.5847153	1.7102340	Public Space, Streets and Drains
Bishop Street	East Rock	1	0.5907038	1.6928959	Public Space, Streets and Drains
Lexington Avenue	Fair Haven Heights	1	0.5997140	1.6674616	Public Space, Streets and Drains
Temple Street	Downtown	1	0.6225582	1.6062755	Public Space, Streets and Drains
Goffe Terrace	Beaver Hills	1	0.6295469	1.5884439	Public Space, Streets and Drains
Valley Street	Amity	1	0.6360963	1.5720890	Public Space, Streets and Drains
Henry Street	Dixwell	1	0.6402459	1.5618998	Public Space, Streets and Drains
Edwards Street	East Rock	1	0.6522110	1.5332461	Public Space, Streets and Drains
Edgewood Avenue	Dwight	1	0.6831305	1.4638493	Public Space, Streets and Drains
Quinnipiac Avenue	Quinnipiac	2	1.3831448	1.4459802	Public Space, Streets and Drains
Lawrence Street	East Rock	1	0.7099764	1.4084975	Public Space, Streets and Drains
Highland Street	Prospect Hill	1	0.7115617	1.4053594	Public Space, Streets and Drains
Goffe Street	Dixwell	1	0.7134917	1.4015580	Public Space, Streets and Drains
Orange Street	East Rock	1	0.7671879	1.3034616	Public Space, Streets and Drains
Crescent Street	Beaver Hills	1	0.7721049	1.2951608	Public Space, Streets and Drains
Townsend Avenue	East Shore	1	0.9019680	1.1086868	Public Space, Streets and Drains
Whalley Avenue	Amity	1	0.9397124	1.0641554	Public Space, Streets and Drains
Chapel Street	Westville	1	1.0007034	0.9992971	Public Space, Streets and Drains
Lombard Street	Fair Haven	1	1.1650639	0.8583220	Public Space, Streets and Drains
Fountain Street	Westville	1	1.2172971	0.8214921	Public Space, Streets and Drains
Edgewood Avenue	Edgewood	1	1.5831569	0.6316494	Public Space, Streets and Drains
Howard Avenue	Long Wharf	1	NA	NA	Public Space, Streets and Drains
Lexington Avenue	Annex	1	NA	NA	Public Space, Streets and Drains
Peck Street	Downtown	1	NA	NA	Public Space, Streets and Drains
State Street		1	NA	NA	Public Space, Streets and Drains
Valley Street		1	NA	NA	Public Space, Streets and Drains
Whalley Avenue	Dixwell	2	NA	NA	Public Space, Streets and Drains

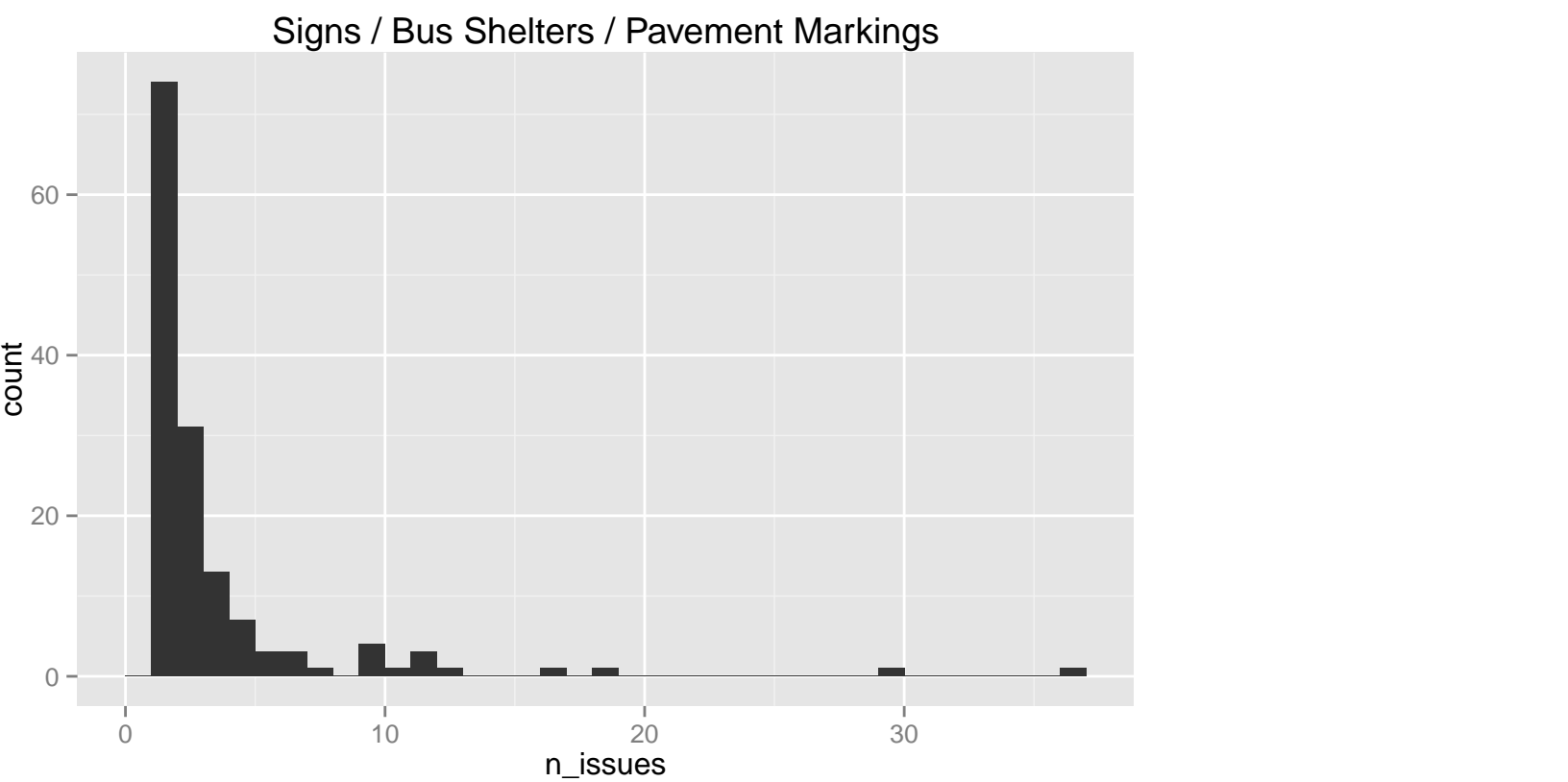
Sidewalks and Curb damage



street_name	neighborhood	n_issues	street_length	issues_per_mile	request_type
Dayton Street	Amity	1	0.0301614	33.1549230	Sidewalks and Curb damage

street_name	neighborhood	n_issues	street_length	issues_per_mile	request_type
Harrison Street	Westville	2	0.0920679	21.7231064	Sidewalks and Curb damage
Woodside Terrace	Westville	1	0.0493074	20.2809457	Sidewalks and Curb damage
Whittlesey Avenue	Beaver Hills	2	0.1033689	19.3481759	Sidewalks and Curb damage
Sherman Avenue	West River	3	0.1714407	17.4987590	Sidewalks and Curb damage
Huntington Avenue	Annex	2	0.1180665	16.9396007	Sidewalks and Curb damage
Chestnut Street	Wooster Square/Mill River	1	0.0645434	15.4934467	Sidewalks and Curb damage
Platt Street	Dwight	1	0.0771797	12.9567812	Sidewalks and Curb damage
Roydon Road	Beaver Hills	2	0.1686189	11.8610651	Sidewalks and Curb damage
Austin Street	West Rock	1	0.0969879	10.3105689	Sidewalks and Curb damage
Marvel Road	Westville	1	0.1276762	7.8323129	Sidewalks and Curb damage
Carmel Street	Beaver Hills	1	0.1279147	7.8177111	Sidewalks and Curb damage
Vista Terrace	Westville	1	0.1280661	7.8084654	Sidewalks and Curb damage
Clover Place	Hill	1	0.1354510	7.3827445	Sidewalks and Curb damage
Hyde Street	East Shore	1	0.1399378	7.1460343	Sidewalks and Curb damage
Hillside Avenue	Annex	1	0.1500292	6.6653678	Sidewalks and Curb damage
Anthony Street	Amity	1	0.1532072	6.5271090	Sidewalks and Curb damage
Colony Road	Beaver Hills	2	0.3082192	6.4888881	Sidewalks and Curb damage
Stimson Road	Beaver Hills	1	0.1601223	6.2452275	Sidewalks and Curb damage
Whitney Avenue	Downtown	1	0.1703607	5.8698968	Sidewalks and Curb damage
Oxford Street	Fair Haven Heights	1	0.1812281	5.5179075	Sidewalks and Curb damage
Brownell Street	Edgewood	1	0.1814070	5.5124675	Sidewalks and Curb damage
Prospect Street	Prospect Hill	2	0.3842830	5.2044976	Sidewalks and Curb damage
Fulton Terrace	Annex	1	0.1947800	5.1339983	Sidewalks and Curb damage
College Street	Downtown	2	0.4274058	4.6793936	Sidewalks and Curb damage
Church Street	Downtown	2	0.4395389	4.5502233	Sidewalks and Curb damage
Whitney Avenue	Prospect Hill	1	0.2216697	4.5112175	Sidewalks and Curb damage
Barclay Street	Hill	1	0.2268349	4.4084920	Sidewalks and Curb damage
Curtis Drive	Westville	2	0.4545375	4.4000771	Sidewalks and Curb damage
William Street	Wooster Square/Mill River	1	0.2332586	4.2870879	Sidewalks and Curb damage
Nash Street	East Rock	1	0.2373071	4.2139488	Sidewalks and Curb damage
Lancraft Street	Annex	1	0.2463691	4.0589501	Sidewalks and Curb damage
Quinnipiac Avenue	Annex	1	0.2533323	3.9473853	Sidewalks and Curb damage
Clark Street	East Rock	1	0.2535524	3.9439575	Sidewalks and Curb damage
Blake Street	Beaver Hills	1	0.2650407	3.7730052	Sidewalks and Curb damage
Pond Street	Newhallville	1	0.2664687	3.7527860	Sidewalks and Curb damage
Ellsworth Avenue	Edgewood	1	0.2692809	3.7135937	Sidewalks and Curb damage
Fowler Street	Amity	1	0.2711998	3.6873179	Sidewalks and Curb damage
South Water Street	Hill	1	0.2730207	3.6627262	Sidewalks and Curb damage
Kohary Drive	Westville	1	0.2739793	3.6499103	Sidewalks and Curb damage
Quinnipiac Avenue	Fair Haven Heights	2	0.5547728	3.6050796	Sidewalks and Curb damage
Front Street	Fair Haven	3	0.8335743	3.5989593	Sidewalks and Curb damage
Fairmont Avenue	Annex	1	0.2844030	3.5161371	Sidewalks and Curb damage
George Street	Downtown	3	0.8539665	3.5130185	Sidewalks and Curb damage
Woodbridge Avenue	Westville	1	0.2858210	3.4986929	Sidewalks and Curb damage
Ramsdell Street	Amity	1	0.2945843	3.3946139	Sidewalks and Curb damage
Wall Street	Downtown	2	0.6197135	3.2272978	Sidewalks and Curb damage
East Street	Wooster Square/Mill River	1	0.3109830	3.2156098	Sidewalks and Curb damage
Bellevue Road	Beaver Hills	1	0.3176761	3.1478602	Sidewalks and Curb damage
Dwight Street	Dwight	1	0.3353290	2.9821459	Sidewalks and Curb damage
Mitchell Drive	East Rock	1	0.3423740	2.9207828	Sidewalks and Curb damage
Judson Avenue	West River	1	0.3439035	2.9077920	Sidewalks and Curb damage
State Street	Wooster Square/Mill River	1	0.3524380	2.8373787	Sidewalks and Curb damage
High Street	Downtown	1	0.3592231	2.7837855	Sidewalks and Curb damage
Osborn Avenue	Beaver Hills	1	0.3592668	2.7834469	Sidewalks and Curb damage
Girard Avenue	East Shore	1	0.3667646	2.7265442	Sidewalks and Curb damage
Whitney Avenue	East Rock	1	0.3779844	2.6456117	Sidewalks and Curb damage
Ray Road	Westville	1	0.4009101	2.4943248	Sidewalks and Curb damage
York Street	Downtown	1	0.4029923	2.4814372	Sidewalks and Curb damage
West Rock Avenue	Westville	1	0.4035379	2.4780820	Sidewalks and Curb damage
Alden Avenue	Westville	1	0.4243344	2.3566321	Sidewalks and Curb damage
Ellsworth Avenue	Beaver Hills	1	0.4252091	2.3517841	Sidewalks and Curb damage
East Rock Road	Prospect Hill	1	0.5000661	1.9997358	Sidewalks and Curb damage
Chapel Street	Downtown	2	1.0692090	1.8705417	Sidewalks and Curb damage
Sylvan Avenue	Hill	1	0.5747179	1.7399840	Sidewalks and Curb damage

street_name	neighborhood	n_issues	street_length	issues_per_mile	request_type
Orange Street	Downtown	1	0.5766699	1.7340944	Sidewalks and Curb damage
Lexington Avenue	Fair Haven Heights	1	0.5997140	1.6674616	Sidewalks and Curb damage
Lighthouse Road	East Shore	1	0.6076743	1.6456183	Sidewalks and Curb damage
Temple Street	Downtown	1	0.6225582	1.6062755	Sidewalks and Curb damage
Edgewood Avenue	Dwight	1	0.6831305	1.4638493	Sidewalks and Curb damage
West Elm Street	Westville	1	0.7095281	1.4093875	Sidewalks and Curb damage
Howard Avenue	Hill	1	0.7518806	1.3299985	Sidewalks and Curb damage
Orange Street	East Rock	1	0.7671879	1.3034616	Sidewalks and Curb damage
Elm Street	Edgewood	1	0.8212605	1.2176405	Sidewalks and Curb damage
Crown Street	Downtown	1	0.8791276	1.1374913	Sidewalks and Curb damage
Townsend Avenue	East Shore	1	0.9019680	1.1086868	Sidewalks and Curb damage
Edgewood Avenue	Westville	1	0.9198778	1.0871009	Sidewalks and Curb damage
Willow Street	East Rock	1	1.0397909	0.9617318	Sidewalks and Curb damage
Grand Avenue	Fair Haven	1	1.3560422	0.7374402	Sidewalks and Curb damage
Quinnipiac Avenue	Quinnipiac	1	1.3831448	0.7229901	Sidewalks and Curb damage
Edgewood Avenue	Edgewood	1	1.5831569	0.6316494	Sidewalks and Curb damage
Middletown Avenue	Quinnipiac	1	1.6784178	0.5957992	Sidewalks and Curb damage
Hobart Street	Downtown	1	NA	NA	Sidewalks and Curb damage
Main Street	Annex	1	NA	NA	Sidewalks and Curb damage

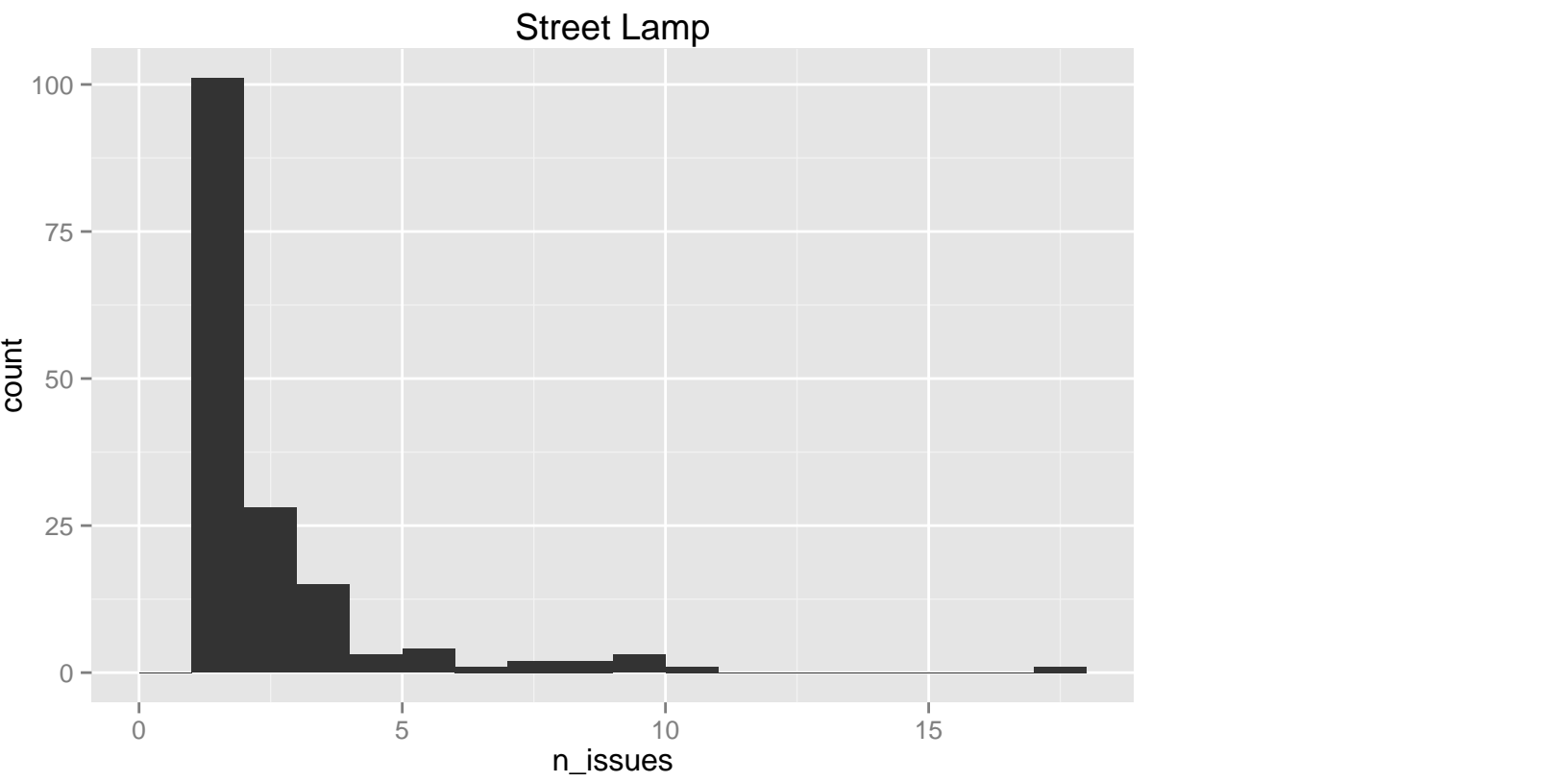


street_name	neighborhood	n_issues	street_length	issues_per_mile	request_type
Olive Street	Wooster Square/Mill River	2	0.0236420	84.5953489	Signs / Bus Shelters / Pavement Markings
Mill Street	Fair Haven	4	0.0493048	81.1280193	Signs / Bus Shelters / Pavement Markings
James Street	Fair Haven	29	0.3708896	78.1903920	Signs / Bus Shelters / Pavement Markings
Huntington Road	East Shore	3	0.0451659	66.4218502	Signs / Bus Shelters / Pavement Markings
Poplar Street	Fair Haven	18	0.3208611	56.0990460	Signs / Bus Shelters / Pavement Markings
Welton Street	East Rock	5	0.1136363	44.0000116	Signs / Bus Shelters / Pavement Markings
Monroe Street	Fair Haven	9	0.2076276	43.3468412	Signs / Bus Shelters / Pavement Markings
Pitkin Street	Downtown	1	0.0244776	40.8537046	Signs / Bus Shelters / Pavement Markings
Townsend Avenue	East Shore	36	0.9019680	39.9127233	Signs / Bus Shelters / Pavement Markings
Upton Terrace	Annex	3	0.0804239	37.3023515	Signs / Bus Shelters / Pavement Markings
Lloyd Street	Fair Haven	7	0.2019659	34.6593100	Signs / Bus Shelters / Pavement Markings
Legion Avenue	Hill	1	0.0332885	30.0404188	Signs / Bus Shelters / Pavement Markings
Mansfield Street	Dixwell	3	0.1081169	27.7477392	Signs / Bus Shelters / Pavement Markings
Orange Street	Downtown	16	0.5766699	27.7455105	Signs / Bus Shelters / Pavement Markings
Church Street	Downtown	12	0.4395389	27.3013400	Signs / Bus Shelters / Pavement Markings
Townsend Avenue	Annex	9	0.3407540	26.4120122	Signs / Bus Shelters / Pavement Markings

street_name	neighborhood	n_issues	street_length	issues_per_mile	request_type
Academy Street	Wooster Square/Mill River	1	0.0387836	25.7841162	Signs / Bus Shelters / Pavement Markings
Bradley Street	Wooster Square/Mill River	1	0.0420887	23.7593646	Signs / Bus Shelters / Pavement Markings
Woodside Terrace	Westville	1	0.0493074	20.2809457	Signs / Bus Shelters / Pavement Markings
Whitney Avenue	Downtown	3	0.1703607	17.6096904	Signs / Bus Shelters / Pavement Markings
Wheeler Street	Annex	3	0.1791556	16.7452172	Signs / Bus Shelters / Pavement Markings
Hotchkiss Street	Edgewood	1	0.0634358	15.7639734	Signs / Bus Shelters / Pavement Markings
Lowin Avenue	Westville	1	0.0683579	14.6288860	Signs / Bus Shelters / Pavement Markings
Barnett Street	Westville	2	0.1385054	14.4398694	Signs / Bus Shelters / Pavement Markings
Chatham Street	Fair Haven	11	0.7696219	14.2927324	Signs / Bus Shelters / Pavement Markings
Alden Avenue	Westville	6	0.4243344	14.1397926	Signs / Bus Shelters / Pavement Markings
Emerson Street	Westville	1	0.0744940	13.4238949	Signs / Bus Shelters / Pavement Markings
Blatchley Avenue	Fair Haven	5	0.3811083	13.1196311	Signs / Bus Shelters / Pavement Markings
Whalley Avenue	Beaver Hills	6	0.4593522	13.0618742	Signs / Bus Shelters / Pavement Markings
Birch Drive	Westville	1	0.0767624	13.0272081	Signs / Bus Shelters / Pavement Markings
Goffe Street	Dixwell	9	0.7134917	12.6140224	Signs / Bus Shelters / Pavement Markings
Marlin Drive	Westville	1	0.0798312	12.5264235	Signs / Bus Shelters / Pavement Markings
Atwater Street	Fair Haven	3	0.2431367	12.3387382	Signs / Bus Shelters / Pavement Markings
Douglass Avenue	East Shore	2	0.1639597	12.1981179	Signs / Bus Shelters / Pavement Markings
Lincoln Street	Downtown	2	0.1644848	12.1591757	Signs / Bus Shelters / Pavement Markings
Bright Street	Fair Haven	1	0.0828362	12.0720112	Signs / Bus Shelters / Pavement Markings
Main Street	Fair Haven	1	0.0829057	12.0618930	Signs / Bus Shelters / Pavement Markings
Shepard Street	Newhallville	1	0.0877542	11.3954634	Signs / Bus Shelters / Pavement Markings
Castle Street	Fair Haven	2	0.1871949	10.6840536	Signs / Bus Shelters / Pavement Markings
Chapel Street	West River	2	0.2004394	9.9780766	Signs / Bus Shelters / Pavement Markings
Orchard Street	Dixwell	3	0.3026640	9.9119800	Signs / Bus Shelters / Pavement Markings
Center Street	Downtown	1	0.1046627	9.5545017	Signs / Bus Shelters / Pavement Markings
Lombard Street	Fair Haven	11	1.1650639	9.4415420	Signs / Bus Shelters / Pavement Markings
College Street	Downtown	4	0.4274058	9.3587873	Signs / Bus Shelters / Pavement Markings
Humphrey Street	East Rock	5	0.5382259	9.2897800	Signs / Bus Shelters / Pavement Markings
Peck Street	Fair Haven	10	1.0892966	9.1802363	Signs / Bus Shelters / Pavement Markings
Dwight Street	Dwight	3	0.3353290	8.9464378	Signs / Bus Shelters / Pavement Markings
View Street	East Rock	1	0.1120052	8.9281571	Signs / Bus Shelters / Pavement Markings
Irving Street	West River	2	0.2368298	8.4448837	Signs / Bus Shelters / Pavement Markings
Chapel Street	Downtown	9	1.0692090	8.4174375	Signs / Bus Shelters / Pavement Markings
Stanley Street	Edgewood	2	0.2378528	8.4085630	Signs / Bus Shelters / Pavement Markings
Prospect Street	Downtown	2	0.2393937	8.3544383	Signs / Bus Shelters / Pavement Markings
Hervey Street	East Shore	2	0.2409162	8.3016411	Signs / Bus Shelters / Pavement Markings
Central Avenue	Westville	4	0.4902698	8.1587732	Signs / Bus Shelters / Pavement Markings
Grand Avenue	Fair Haven	11	1.3560422	8.1118420	Signs / Bus Shelters / Pavement Markings
Thorn Street	Hill	1	0.1245535	8.0286767	Signs / Bus Shelters / Pavement Markings
Parker Place	East Shore	2	0.2534893	7.8898782	Signs / Bus Shelters / Pavement Markings
Marvel Road	Westville	1	0.1276762	7.8323129	Signs / Bus Shelters / Pavement Markings
George Street	Dwight	2	0.2555403	7.8265546	Signs / Bus Shelters / Pavement Markings
Newhall Street	Newhallville	2	0.2573993	7.7700287	Signs / Bus Shelters / Pavement Markings
Morse Place	East Shore	2	0.2678499	7.4668677	Signs / Bus Shelters / Pavement Markings
Pearl Street	East Rock	2	0.2708955	7.3829202	Signs / Bus Shelters / Pavement Markings
Stevens Street	Hill	1	0.1393639	7.1754596	Signs / Bus Shelters / Pavement Markings
Ferry Street	Fair Haven	4	0.5579110	7.1696017	Signs / Bus Shelters / Pavement Markings
Albert Street	East Rock	1	0.1403287	7.1261270	Signs / Bus Shelters / Pavement Markings
Canal Street	Dixwell	1	0.1408431	7.1000992	Signs / Bus Shelters / Pavement Markings
Elm Street	Downtown	6	0.8568449	7.0024341	Signs / Bus Shelters / Pavement Markings
Butler Street	Newhallville	1	0.1445040	6.9202230	Signs / Bus Shelters / Pavement Markings
Grove Street	Downtown	4	0.6299576	6.3496337	Signs / Bus Shelters / Pavement Markings
Fountain Terrace	Westville	1	0.1580052	6.3289069	Signs / Bus Shelters / Pavement Markings
Kingswood Drive	Fair Haven Heights	1	0.1600969	6.2462153	Signs / Bus Shelters / Pavement Markings
Tilton Street	Dixwell	1	0.1608027	6.2187994	Signs / Bus Shelters / Pavement Markings
Lake Place	Dixwell	1	0.1629253	6.1377822	Signs / Bus Shelters / Pavement Markings
Beacon Avenue	Annex	1	0.1649036	6.0641489	Signs / Bus Shelters / Pavement Markings
Bradley Street	Downtown	2	0.3305096	6.0512619	Signs / Bus Shelters / Pavement Markings
Waterfront Street	Annex	1	0.1805362	5.5390555	Signs / Bus Shelters / Pavement Markings
Winthrop Avenue	Edgewood	1	0.1845038	5.4199419	Signs / Bus Shelters / Pavement Markings
Winchester Avenue	Newhallville	1	0.1883980	5.3079117	Signs / Bus Shelters / Pavement Markings
Prospect Street	Prospect Hill	2	0.3842830	5.2044976	Signs / Bus Shelters / Pavement Markings
West Rock Avenue	Westville	2	0.4035379	4.9561640	Signs / Bus Shelters / Pavement Markings

street_name	neighborhood	n_issues	street_length	issues_per_mile	request_type
Orchard Street	Dwight	1	0.2057226	4.8609135	Signs / Bus Shelters / Pavement Markings
Pendleton Street	Edgewood	1	0.2065789	4.8407662	Signs / Bus Shelters / Pavement Markings
Winchester Avenue	Prospect Hill	1	0.2070795	4.8290643	Signs / Bus Shelters / Pavement Markings
Whalley Avenue	Dwight	3	0.6390170	4.6947111	Signs / Bus Shelters / Pavement Markings
Greenwich Avenue	Hill	1	0.2219064	4.5064055	Signs / Bus Shelters / Pavement Markings
Fitch Street	West Rock	1	0.2247947	4.4485041	Signs / Bus Shelters / Pavement Markings
Nash Street	East Rock	1	0.2373071	4.2139488	Signs / Bus Shelters / Pavement Markings
Dickerman Street	Dixwell	1	0.2394817	4.1756837	Signs / Bus Shelters / Pavement Markings
Wooster Street	Wooster Square/Mill River	2	0.4859004	4.1160700	Signs / Bus Shelters / Pavement Markings
Alston Avenue	Westville	1	0.2456260	4.0712305	Signs / Bus Shelters / Pavement Markings
Elm Street	Dwight	3	0.7384336	4.0626535	Signs / Bus Shelters / Pavement Markings
Howard Avenue	Hill	3	0.7518806	3.9899954	Signs / Bus Shelters / Pavement Markings
Chapel Street	Wooster Square/Mill River	4	1.0136879	3.9459878	Signs / Bus Shelters / Pavement Markings
Willard Street	Westville	2	0.5263154	3.8000027	Signs / Bus Shelters / Pavement Markings
Amity Road	Amity	1	0.2659737	3.7597709	Signs / Bus Shelters / Pavement Markings
Ives Place	Wooster Square/Mill River	1	0.2664626	3.7528723	Signs / Bus Shelters / Pavement Markings
Grafton Street	Fair Haven	2	0.5334183	3.7494026	Signs / Bus Shelters / Pavement Markings
South Water Street	Hill	1	0.2730207	3.6627262	Signs / Bus Shelters / Pavement Markings
Whalley Avenue	Westville	2	0.5515371	3.6262291	Signs / Bus Shelters / Pavement Markings
Woodbridge Avenue	Westville	1	0.2858210	3.4986929	Signs / Bus Shelters / Pavement Markings
Stevenson Road	Westville	2	0.5723197	3.4945502	Signs / Bus Shelters / Pavement Markings
Park Street	Downtown	1	0.3078484	3.2483524	Signs / Bus Shelters / Pavement Markings
Temple Street	Downtown	2	0.6225582	3.2125510	Signs / Bus Shelters / Pavement Markings
Clay Street	Fair Haven	2	0.6344901	3.1521375	Signs / Bus Shelters / Pavement Markings
State Street	Downtown	2	0.6486321	3.0834120	Signs / Bus Shelters / Pavement Markings
Mitchell Drive	East Rock	1	0.3423740	2.9207828	Signs / Bus Shelters / Pavement Markings
Market Street	Fair Haven	1	0.3474226	2.8783385	Signs / Bus Shelters / Pavement Markings
West Elm Street	Westville	2	0.7095281	2.8187749	Signs / Bus Shelters / Pavement Markings
Parmelee Avenue	West River	1	0.3564732	2.8052597	Signs / Bus Shelters / Pavement Markings
Eastern Street	Fair Haven Heights	1	0.3622149	2.7607922	Signs / Bus Shelters / Pavement Markings
Foster Street	East Rock	1	0.3627332	2.7568473	Signs / Bus Shelters / Pavement Markings
Orange Street	East Rock	2	0.7671879	2.6069233	Signs / Bus Shelters / Pavement Markings
Kimberly Avenue	Hill	1	0.3958840	2.5259922	Signs / Bus Shelters / Pavement Markings
York Street	Downtown	1	0.4029923	2.4814372	Signs / Bus Shelters / Pavement Markings
Townsend Terrace	East Shore	1	0.4158746	2.4045709	Signs / Bus Shelters / Pavement Markings
Forest Road	Westville	1	0.4252357	2.3516370	Signs / Bus Shelters / Pavement Markings
Humphrey Street	Wooster Square/Mill River	1	0.4534891	2.2051244	Signs / Bus Shelters / Pavement Markings
Sargent Drive	Long Wharf	2	0.9633777	2.0760290	Signs / Bus Shelters / Pavement Markings
Westwood Road	Westville	1	0.4833635	2.0688366	Signs / Bus Shelters / Pavement Markings
Brookside Avenue	West Rock	1	0.4897232	2.0419698	Signs / Bus Shelters / Pavement Markings
Oliver Road	Westville	1	0.4975069	2.0100225	Signs / Bus Shelters / Pavement Markings
Chapel Street	Westville	2	1.0007034	1.9985941	Signs / Bus Shelters / Pavement Markings
Linden Street	East Rock	1	0.5086579	1.9659581	Signs / Bus Shelters / Pavement Markings
Sea Street	Hill	1	0.5185995	1.9282704	Signs / Bus Shelters / Pavement Markings
Edgewood Avenue	Edgewood	3	1.5831569	1.8949481	Signs / Bus Shelters / Pavement Markings
Quinnipiac Avenue	Fair Haven Heights	1	0.5547728	1.8025398	Signs / Bus Shelters / Pavement Markings
Whalley Avenue	Edgewood	1	0.5833796	1.7141497	Signs / Bus Shelters / Pavement Markings
Chapel Street	Edgewood	1	0.5999659	1.6667615	Signs / Bus Shelters / Pavement Markings
East Grand Avenue	Fair Haven Heights	1	0.6438653	1.5531198	Signs / Bus Shelters / Pavement Markings
Highland Street	Prospect Hill	1	0.7115617	1.4053594	Signs / Bus Shelters / Pavement Markings
Huntington Street	Prospect Hill	1	0.7780186	1.2853163	Signs / Bus Shelters / Pavement Markings
Front Street	Fair Haven	1	0.8335743	1.1996531	Signs / Bus Shelters / Pavement Markings
George Street	Downtown	1	0.8539665	1.1710062	Signs / Bus Shelters / Pavement Markings
Crown Street	Downtown	1	0.8791276	1.1374913	Signs / Bus Shelters / Pavement Markings
Fairfield Street	Amity	1	0.8798249	1.1365898	Signs / Bus Shelters / Pavement Markings
Edgewood Avenue	Westville	1	0.9198778	1.0871009	Signs / Bus Shelters / Pavement Markings
Exchange Street	Fair Haven	1	0.9840836	1.0161738	Signs / Bus Shelters / Pavement Markings
Willow Street	East Rock	1	1.0397909	0.9617318	Signs / Bus Shelters / Pavement Markings
Long Wharf Drive	Long Wharf	1	1.2041590	0.8304551	Signs / Bus Shelters / Pavement Markings
Englewood Drive	Hill	1	NA	NA	Signs / Bus Shelters / Pavement Markings
Main Street	Annex	1	NA	NA	Signs / Bus Shelters / Pavement Markings
North Frontage Road	West River	1	NA	NA	Signs / Bus Shelters / Pavement Markings
Norton Parkway	Edgewood	3	NA	NA	Signs / Bus Shelters / Pavement Markings
Norton Parkway	West River	2	NA	NA	Signs / Bus Shelters / Pavement Markings

street_name	neighborhood	n_issues	street_length	issues_per_mile	request_type
Whalley Avenue	Dixwell	4	NA	NA	Signs / Bus Shelters / Pavement Marki

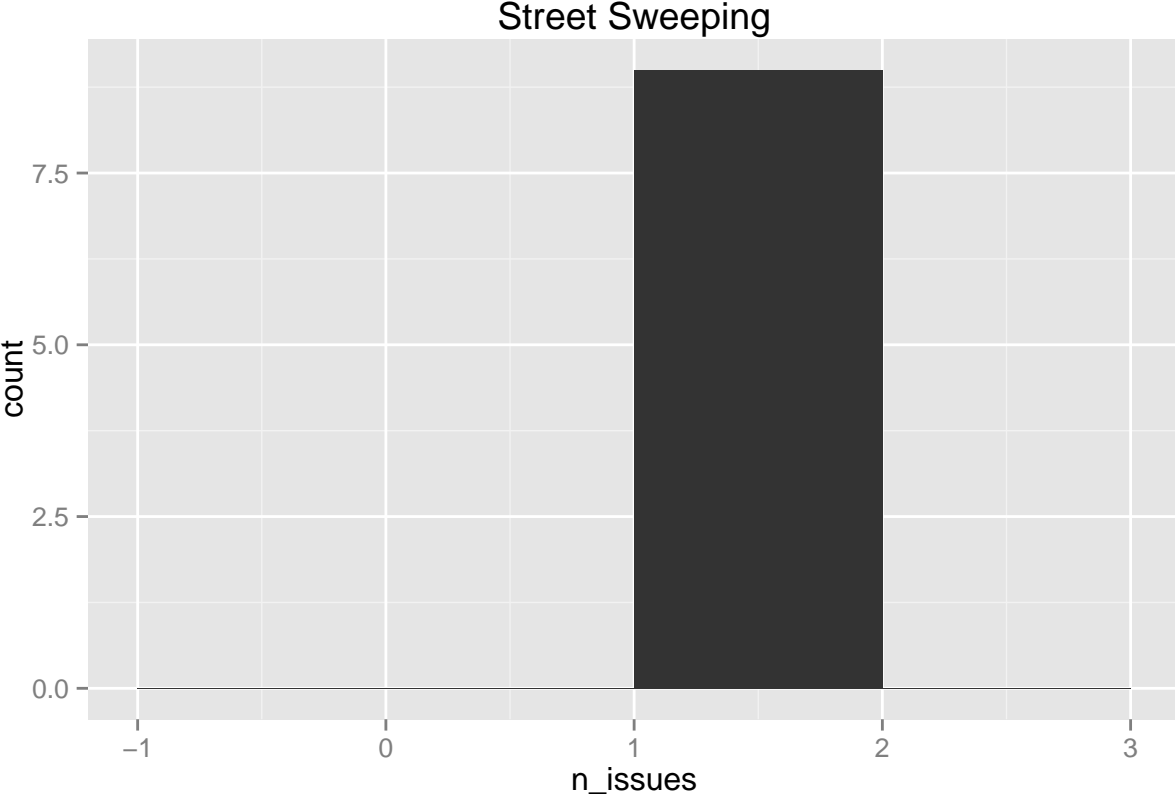


street_name	neighborhood	n_issues	street_length	issues_per_mile	request_type
Hughes Place	Wooster Square/Mill River	3	0.0227045	132.1323950	Street Lamp
Olive Street	Wooster Square/Mill River	2	0.0236420	84.5953489	Street Lamp
Spring Street	Hill	2	0.0237186	84.3218352	Street Lamp
Autumn Street	Prospect Hill	9	0.1244107	72.3410671	Street Lamp
Church Street	Hill	1	0.0185821	53.8151346	Street Lamp
Jefferson Street	Wooster Square/Mill River	2	0.0527551	37.9110565	Street Lamp
Prospect Street	Downtown	9	0.2393937	37.5949725	Street Lamp
Lewis Street	Fair Haven	1	0.0293926	34.0221347	Street Lamp
Stimson Road	Beaver Hills	5	0.1601223	31.2261374	Street Lamp
Legion Avenue	Hill	1	0.0332885	30.0404188	Street Lamp
Hallock Avenue	Long Wharf	1	0.0344343	29.0408458	Street Lamp
Barnett Street	Westville	4	0.1385054	28.8797387	Street Lamp
Tower Parkway	Dixwell	1	0.0360996	27.7011072	Street Lamp
Olive Street	Downtown	5	0.1956954	25.5499104	Street Lamp
Union Street	Downtown	3	0.1261527	23.7807032	Street Lamp
College Street	Downtown	10	0.4274058	23.3969681	Street Lamp
York Street	Downtown	9	0.4029923	22.3329352	Street Lamp
Robertson Street	Fair Haven Heights	2	0.0935506	21.3788032	Street Lamp
College Street	Hill	2	0.0974500	20.5233450	Street Lamp
Woodside Terrace	Westville	1	0.0493074	20.2809457	Street Lamp
Taylor Avenue	Amity	2	0.0997098	20.0582087	Street Lamp
Morris Cove Road	East Shore	1	0.0550963	18.1500481	Street Lamp
Mansion Street	East Shore	1	0.0602345	16.6017843	Street Lamp
Lyon Street	Wooster Square/Mill River	3	0.1832697	16.3693157	Street Lamp
Church Street	Downtown	7	0.4395389	15.9257817	Street Lamp
Chapel Street	Downtown	17	1.0692090	15.8996042	Street Lamp
Clark Street	East Rock	4	0.2535524	15.7758301	Street Lamp
Tower Parkway	Downtown	8	0.5594571	14.2995760	Street Lamp
High Street	Downtown	5	0.3592231	13.9189276	Street Lamp
Livingston Street	East Rock	7	0.5061122	13.8309251	Street Lamp
Lines Street	Hill	1	0.0736415	13.5792935	Street Lamp
Lynwood Place	Downtown	1	0.0741889	13.4791030	Street Lamp
Platt Street	Dwight	1	0.0771797	12.9567812	Street Lamp
Perkins Street	Fair Haven	1	0.0789482	12.6665357	Street Lamp

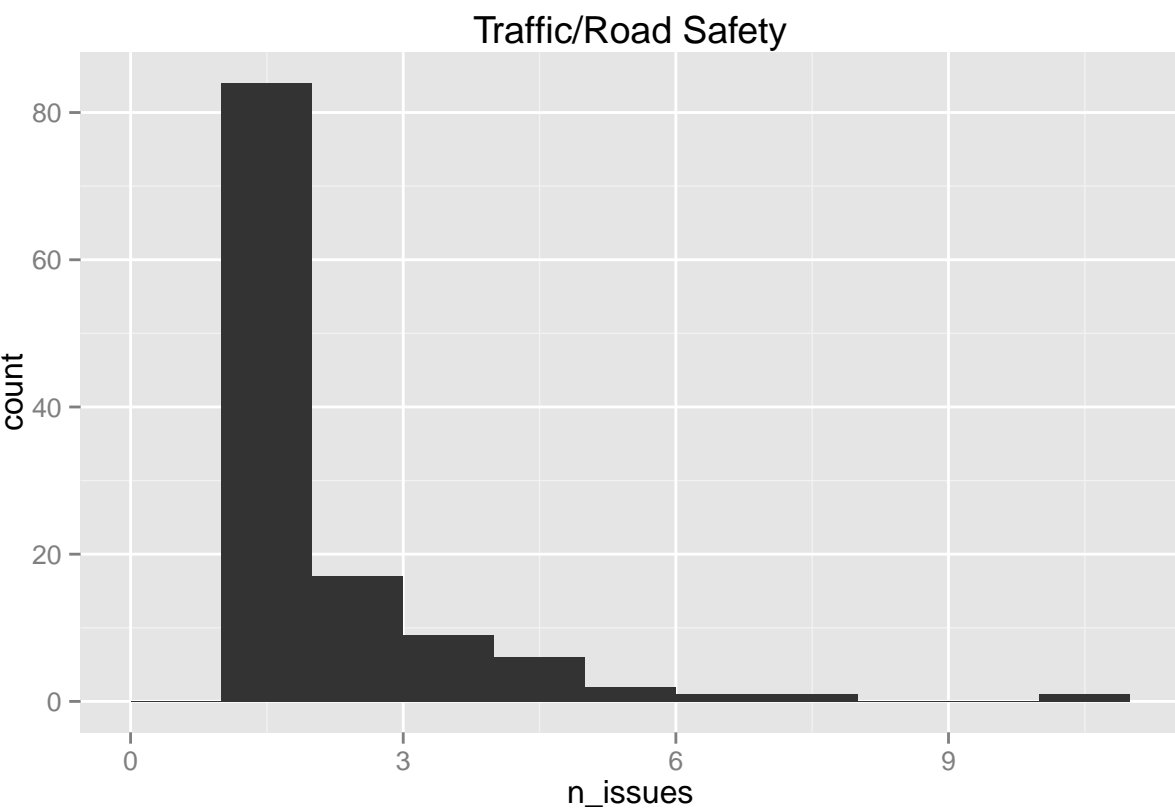


street_name	neighborhood	n_issues	street_length	issues_per_mile	request_type
Frances Hunter Drive	Dixwell	2	0.1585803	12.6119088	Street Lamp
Edwards Street	East Rock	8	0.6522110	12.2659684	Street Lamp
Wallace Street	Wooster Square/Mill River	2	0.1633061	12.2469424	Street Lamp
Hamilton Street	Wooster Square/Mill River	2	0.1671504	11.9652692	Street Lamp
West Park Avenue	Edgewood	3	0.2679796	11.1948832	Street Lamp
Porter Street	West River	1	0.0951061	10.5145694	Street Lamp
Elaine Terrace	Annex	1	0.0973232	10.2750404	Street Lamp
Lock Street	Dixwell	1	0.1011091	9.8903094	Street Lamp
Pendleton Street	Edgewood	2	0.2065789	9.6815323	Street Lamp
Lilac Street	Newhallville	3	0.3101706	9.6720958	Street Lamp
Greene Street	Wooster Square/Mill River	3	0.3138814	9.5577500	Street Lamp
Earl Street	Amity	1	0.1072484	9.3241460	Street Lamp
Doty Place	East Shore	1	0.1078126	9.2753510	Street Lamp
Mansfield Street	Dixwell	1	0.1081169	9.2492464	Street Lamp
Richmond Avenue	Westville	1	0.1094124	9.1397321	Street Lamp
Court Street	Downtown	3	0.3482619	8.6142066	Street Lamp
Ocean View Street	East Shore	1	0.1174109	8.5170949	Street Lamp
Huntington Avenue	Annex	1	0.1180665	8.4698003	Street Lamp
Redfield Street	Hill	1	0.1229751	8.1317283	Street Lamp
Vista Terrace	Westville	1	0.1280661	7.8084654	Street Lamp
State Street	Downtown	5	0.6486321	7.7085301	Street Lamp
Woodland Street	Dixwell	1	0.1331103	7.5125685	Street Lamp
West Rock Avenue	Westville	3	0.4035379	7.4342460	Street Lamp
Elizabeth Ann Drive	East Shore	1	0.1353908	7.3860253	Street Lamp
Pearl Street	East Rock	2	0.2708955	7.3829202	Street Lamp
Beers Street	Dwight	1	0.1368874	7.3052720	Street Lamp
Howe Street	Dwight	2	0.2791614	7.1643140	Street Lamp
Hyde Street	East Shore	1	0.1399378	7.1460343	Street Lamp
Alden Avenue	Westville	3	0.4243344	7.0698963	Street Lamp
Sachem Street	Downtown	3	0.4251019	7.0571319	Street Lamp
Orchard Place	Dixwell	1	0.1419223	7.0461111	Street Lamp
Elm Street	Downtown	6	0.8568449	7.0024341	Street Lamp
Anderson Street	East Rock	1	0.1429500	6.9954519	Street Lamp
Walnut Street	Wooster Square/Mill River	1	0.1474215	6.7832705	Street Lamp
Saint John Street	Wooster Square/Mill River	2	0.2985548	6.6989381	Street Lamp
Laura Street	Annex	1	0.1494845	6.6896589	Street Lamp
Hillside Avenue	Annex	1	0.1500292	6.6653678	Street Lamp
Hillhouse Avenue	Downtown	1	0.1525345	6.5558937	Street Lamp
Arch Street	Hill	1	0.1525654	6.5545676	Street Lamp
Colony Road	Beaver Hills	2	0.3082192	6.4888881	Street Lamp
Pierpont Street	Fair Haven	2	0.3100685	6.4501881	Street Lamp
Temple Street	Downtown	4	0.6225582	6.4251020	Street Lamp
Victory Drive	Amity	1	0.1596160	6.2650344	Street Lamp
Dwight Street	Dwight	2	0.3353290	5.9642919	Street Lamp
Burton Street	Westville	1	0.1730150	5.7798468	Street Lamp
Eld Street	Downtown	1	0.1776704	5.6284003	Street Lamp
Wheeler Street	Annex	1	0.1791556	5.5817391	Street Lamp
Foster Street	East Rock	2	0.3627332	5.5136945	Street Lamp
South End Road	East Shore	1	0.1836495	5.4451562	Street Lamp
Quinnipiac Avenue	Fair Haven Heights	3	0.5547728	5.4076194	Street Lamp
Castle Street	Fair Haven	1	0.1871949	5.3420268	Street Lamp
Winchester Avenue	Newhallville	1	0.1883980	5.3079117	Street Lamp
Orange Street	Downtown	3	0.5766699	5.2022832	Street Lamp
Union Avenue	Hill	1	0.1949188	5.1303421	Street Lamp
Chapel Street	West River	1	0.2004394	4.9890383	Street Lamp
Lawncrest Road	Amity	2	0.4109376	4.8669189	Street Lamp
Wall Street	Downtown	3	0.6197135	4.8409467	Street Lamp
Daniel Drive	Quinnipiac	1	0.2079802	4.8081500	Street Lamp
Grove Street	Downtown	3	0.6299576	4.7622253	Street Lamp
Canner Street	Prospect Hill	2	0.4435559	4.5090143	Street Lamp
Elmwood Road	Westville	1	0.2258883	4.4269670	Street Lamp
William Street	Wooster Square/Mill River	1	0.2332586	4.2870879	Street Lamp
Brewster Street	Newhallville	1	0.2337633	4.2778307	Street Lamp
Alston Avenue	Westville	1	0.2456260	4.0712305	Street Lamp

street_name	neighborhood	n_issues	street_length	issues_per_mile	request_type
Kneeland Road	East Shore	1	0.2473367	4.0430721	Street Lamp
Franklin Street	Wooster Square/Mill River	1	0.2633092	3.7978157	Street Lamp
South Water Street	Hill	1	0.2730207	3.6627262	Street Lamp
Whalley Avenue	Westville	2	0.5515371	3.6262291	Street Lamp
Dixwell Avenue	Dixwell	1	0.2801822	3.5691063	Street Lamp
Westerleigh Road	Amity	1	0.2838442	3.5230600	Street Lamp
Whittier Road	Westville	1	0.2876263	3.4767340	Street Lamp
Knollwood Drive	Westville	1	0.2937009	3.4048246	Street Lamp
Park Street	Downtown	1	0.3078484	3.2483524	Street Lamp
State Street	East Rock	1	0.3186086	3.1386470	Street Lamp
Avon Street	East Rock	1	0.3236677	3.0895883	Street Lamp
East Rock Road	East Rock	1	0.3259498	3.0679572	Street Lamp
Mitchell Drive	East Rock	1	0.3423740	2.9207828	Street Lamp
Glenview Terrace	Amity	1	0.3508537	2.8501906	Street Lamp
Derby Avenue	West River	2	0.7036537	2.8423074	Street Lamp
Cedar Street	Hill	1	0.3605580	2.7734790	Street Lamp
Cliff Street	Prospect Hill	1	0.3634294	2.7515658	Street Lamp
Fort Hale Road	East Shore	2	0.7290797	2.7431843	Street Lamp
Burr Street	East Shore	2	0.7299805	2.7397994	Street Lamp
Kenny Drive	Quinnipiac	1	0.3701722	2.7014453	Street Lamp
Howard Avenue	Hill	2	0.7518806	2.6599970	Street Lamp
Cranston Street	Quinnipiac	1	0.3765051	2.6560066	Street Lamp
Whitney Avenue	East Rock	1	0.3779844	2.6456117	Street Lamp
Prospect Street	Prospect Hill	1	0.3842830	2.6022488	Street Lamp
Rock Creek Road	Amity	1	0.3951398	2.5307501	Street Lamp
Townsend Terrace	East Shore	1	0.4158746	2.4045709	Street Lamp
Forest Road	Westville	1	0.4252357	2.3516370	Street Lamp
Putnam Street	Hill	1	0.4254057	2.3506974	Street Lamp
Crown Street	Downtown	2	0.8791276	2.2749826	Street Lamp
Lenox Street	Fair Haven Heights	1	0.4395843	2.2748765	Street Lamp
Westwood Road	Westville	1	0.4833635	2.0688366	Street Lamp
Cottage Street	East Rock	1	0.4867059	2.0546288	Street Lamp
Central Avenue	Westville	1	0.4902698	2.0396933	Street Lamp
Oliver Road	Westville	1	0.4975069	2.0100225	Street Lamp
Russell Street	Fair Haven Heights	2	1.0493334	1.9059720	Street Lamp
Trumbull Street	Downtown	1	0.5370371	1.8620687	Street Lamp
Humphrey Street	East Rock	1	0.5382259	1.8579560	Street Lamp
Glen Road	Beaver Hills	1	0.5973037	1.6741902	Street Lamp
Lexington Avenue	Fair Haven Heights	1	0.5997140	1.6674616	Street Lamp
Chapel Street	Edgewood	1	0.5999659	1.6667615	Street Lamp
Fountain Street	Westville	2	1.2172971	1.6429842	Street Lamp
East Grand Avenue	Fair Haven Heights	1	0.6438653	1.5531198	Street Lamp
Quinnipiac Avenue	Quinnipiac	2	1.3831448	1.4459802	Street Lamp
Elm Street	Dwight	1	0.7384336	1.3542178	Street Lamp
Orange Street	East Rock	1	0.7671879	1.3034616	Street Lamp
Clifton Street	Fair Haven Heights	1	0.7734665	1.2928809	Street Lamp
Huntington Street	Prospect Hill	1	0.7780186	1.2853163	Street Lamp
Elm Street	Edgewood	1	0.8212605	1.2176405	Street Lamp
Townsend Avenue	East Shore	1	0.9019680	1.1086868	Street Lamp
Whalley Avenue	Amity	1	0.9397124	1.0641554	Street Lamp
Exchange Street	Fair Haven	1	0.9840836	1.0161738	Street Lamp
Chapel Street	Wooster Square/Mill River	1	1.0136879	0.9864970	Street Lamp
Willow Street	East Rock	1	1.0397909	0.9617318	Street Lamp
Lombard Street	Fair Haven	1	1.1650639	0.8583220	Street Lamp
Long Wharf Drive	Long Wharf	1	1.2041590	0.8304551	Street Lamp
Congress Avenue	Hill	1	1.2573469	0.7953254	Street Lamp
Wintergreen Avenue	West Rock	1	1.3965765	0.7160367	Street Lamp
Burton Street	Hill	1	NA	NA	Street Lamp
Englewood Drive	Long Wharf	1	NA	NA	Street Lamp
Fowler Street	Westville	1	NA	NA	Street Lamp
Main Street	Annex	1	NA	NA	Street Lamp
Mansfield Street	Hill	3	NA	NA	Street Lamp
Sea Street	Long Wharf	1	NA	NA	Street Lamp



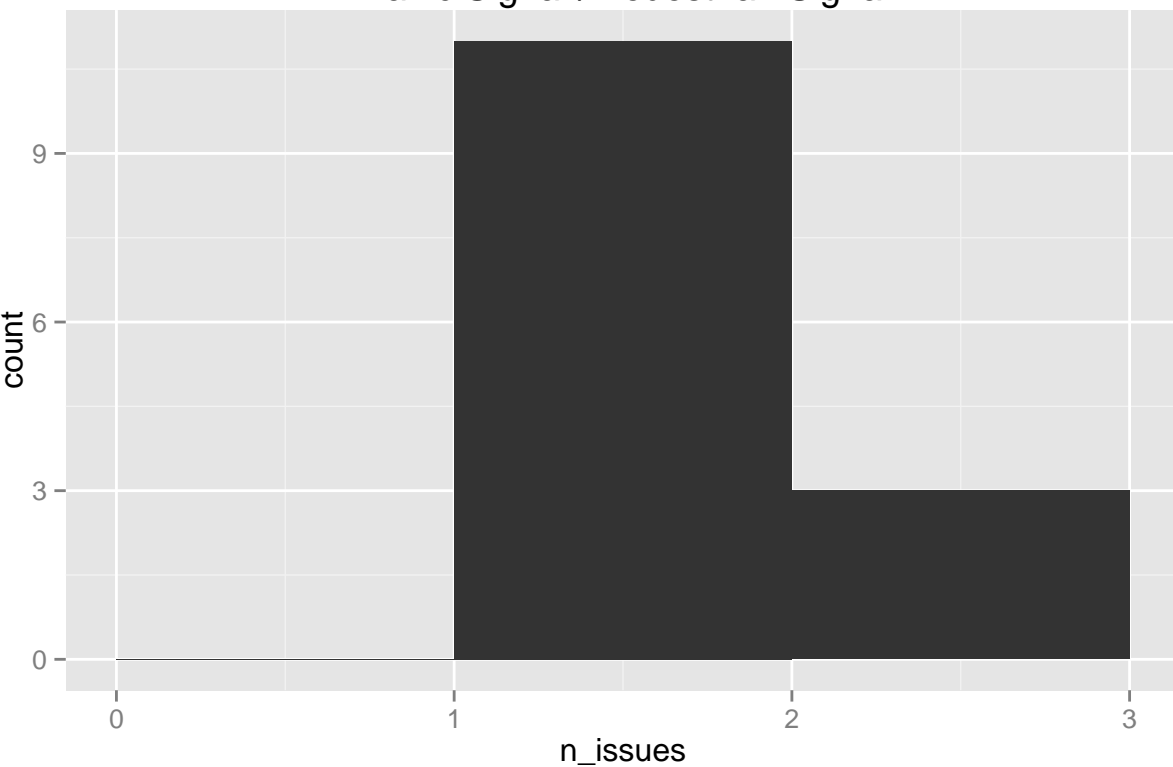
street_name	neighborhood	n_issues	street_length	issues_per_mile	request_type
Academy Street	Wooster Square/Mill River	1	0.0387836	25.784116	Street Sweeping
Autumn Street	Prospect Hill	1	0.1244107	8.037896	Street Sweeping
Park Street	Downtown	1	0.3078484	3.248352	Street Sweeping
Greene Street	Wooster Square/Mill River	1	0.3138814	3.185917	Street Sweeping
James Street	Fair Haven	1	0.3708896	2.696220	Street Sweeping
Lenox Street	Fair Haven Heights	1	0.4395843	2.274876	Street Sweeping
Trumbull Street	Downtown	1	0.5370371	1.862069	Street Sweeping
Quinnipiac Avenue	Fair Haven Heights	1	0.5547728	1.802540	Street Sweeping
Chapel Street	Wooster Square/Mill River	1	1.0136879	0.986497	Street Sweeping



street_name	neighborhood	n_issues	street_length	issues_per_mile	request_type
Howe Street	Hill	1	0.0134419	74.3942170	Traffic/Road Safety
Derby Avenue	Edgewood	1	0.0225991	44.2496433	Traffic/Road Safety
Miller Street	West River	1	0.0258352	38.7068580	Traffic/Road Safety
Legion Avenue	Hill	1	0.0332885	30.0404188	Traffic/Road Safety
Tower Parkway	Dixwell	1	0.0360996	27.7011072	Traffic/Road Safety
Olive Street	Downtown	5	0.1956954	25.5499104	Traffic/Road Safety
Brown Street	Wooster Square/Mill River	1	0.0407280	24.5531501	Traffic/Road Safety
Hillhouse Avenue	Downtown	3	0.1525345	19.6676812	Traffic/Road Safety
South Orange Street	Downtown	1	0.0510275	19.5972928	Traffic/Road Safety
Garden Street	Dwight	1	0.0539010	18.5525285	Traffic/Road Safety
Church Street	Downtown	7	0.4395389	15.9257817	Traffic/Road Safety
Barnett Street	Westville	2	0.1385054	14.4398694	Traffic/Road Safety
Stevens Street	Hill	2	0.1393639	14.3509191	Traffic/Road Safety
Roosevelt Street	Quinnipiac	1	0.0770411	12.9800930	Traffic/Road Safety
Perkins Street	Fair Haven	1	0.0789482	12.6665357	Traffic/Road Safety
Lincoln Street	Downtown	2	0.1644848	12.1591757	Traffic/Road Safety
Elm Street	Downtown	10	0.8568449	11.6707234	Traffic/Road Safety
Pearl Street	East Rock	3	0.2708955	11.0743804	Traffic/Road Safety
Porter Street	West River	1	0.0951061	10.5145694	Traffic/Road Safety
College Street	Hill	1	0.0974500	10.2616725	Traffic/Road Safety
Lock Street	Dixwell	1	0.1011091	9.8903094	Traffic/Road Safety
Maltby Street	Fair Haven	1	0.1048278	9.5394563	Traffic/Road Safety
College Street	Downtown	4	0.4274058	9.3587873	Traffic/Road Safety
York Street	Hill	1	0.1138096	8.7866085	Traffic/Road Safety
Huntington Avenue	Annex	1	0.1180665	8.4698003	Traffic/Road Safety
Lexington Avenue	Fair Haven Heights	5	0.5997140	8.3373081	Traffic/Road Safety
Farren Avenue	Annex	1	0.1280419	7.8099446	Traffic/Road Safety
Vista Terrace	Westville	1	0.1280661	7.8084654	Traffic/Road Safety
Trumbull Street	Downtown	4	0.5370371	7.4482750	Traffic/Road Safety
Elizabeth Ann Drive	East Shore	1	0.1353908	7.3860253	Traffic/Road Safety
1st Avenue	Fair Haven Heights	1	0.1381223	7.2399590	Traffic/Road Safety
Clinton Avenue	Fair Haven	2	0.2820954	7.0897989	Traffic/Road Safety
Anderson Street	East Rock	1	0.1429500	6.9954519	Traffic/Road Safety
Temple Street	Downtown	4	0.6225582	6.4251020	Traffic/Road Safety
Fountain Terrace	Westville	1	0.1580052	6.3289069	Traffic/Road Safety
Tilton Street	Dixwell	1	0.1608027	6.2187994	Traffic/Road Safety
Wooster Street	Wooster Square/Mill River	3	0.4859004	6.1741049	Traffic/Road Safety
Central Avenue	Westville	3	0.4902698	6.1190799	Traffic/Road Safety
Whitney Avenue	Downtown	1	0.1703607	5.8698968	Traffic/Road Safety
Florence Avenue	East Shore	1	0.1747578	5.7222037	Traffic/Road Safety
Chapel Street	Downtown	6	1.0692090	5.6116250	Traffic/Road Safety
Eastern Street	Fair Haven Heights	2	0.3622149	5.5215844	Traffic/Road Safety
Lyon Street	Wooster Square/Mill River	1	0.1832697	5.4564386	Traffic/Road Safety
Whalley Avenue	Westville	3	0.5515371	5.4393437	Traffic/Road Safety
Winthrop Avenue	Edgewood	1	0.1845038	5.4199419	Traffic/Road Safety
Quinnipiac Avenue	Fair Haven Heights	3	0.5547728	5.4076194	Traffic/Road Safety
Whitney Avenue	East Rock	2	0.3779844	5.2912233	Traffic/Road Safety
Prospect Street	Prospect Hill	2	0.3842830	5.2044976	Traffic/Road Safety
Mechanic Street	East Rock	1	0.1973588	5.0669135	Traffic/Road Safety
Chapel Street	West River	1	0.2004394	4.9890383	Traffic/Road Safety
York Street	Downtown	2	0.4029923	4.9628745	Traffic/Road Safety
Winchester Avenue	Dixwell	1	0.2075273	4.8186422	Traffic/Road Safety
Forest Road	Westville	2	0.4252357	4.7032739	Traffic/Road Safety
Putnam Street	Hill	2	0.4254057	4.7013949	Traffic/Road Safety
Atwater Street	Fair Haven	1	0.2431367	4.1129127	Traffic/Road Safety
Mansfield Street	Prospect Hill	1	0.2473215	4.0433198	Traffic/Road Safety
Chapel Street	Westville	4	1.0007034	3.9971883	Traffic/Road Safety
Frederick Street	Amity	1	0.2507044	3.9887614	Traffic/Road Safety
Fair Street	Downtown	1	0.2555148	3.9136674	Traffic/Road Safety
Orange Street	East Rock	3	0.7671879	3.9103849	Traffic/Road Safety
Newhall Street	Newhallville	1	0.2573993	3.8850143	Traffic/Road Safety
Audubon Street	Downtown	1	0.2578558	3.8781371	Traffic/Road Safety
Willow Street	East Rock	4	1.0397909	3.8469273	Traffic/Road Safety
Morse Place	East Shore	1	0.2678499	3.7334339	Traffic/Road Safety

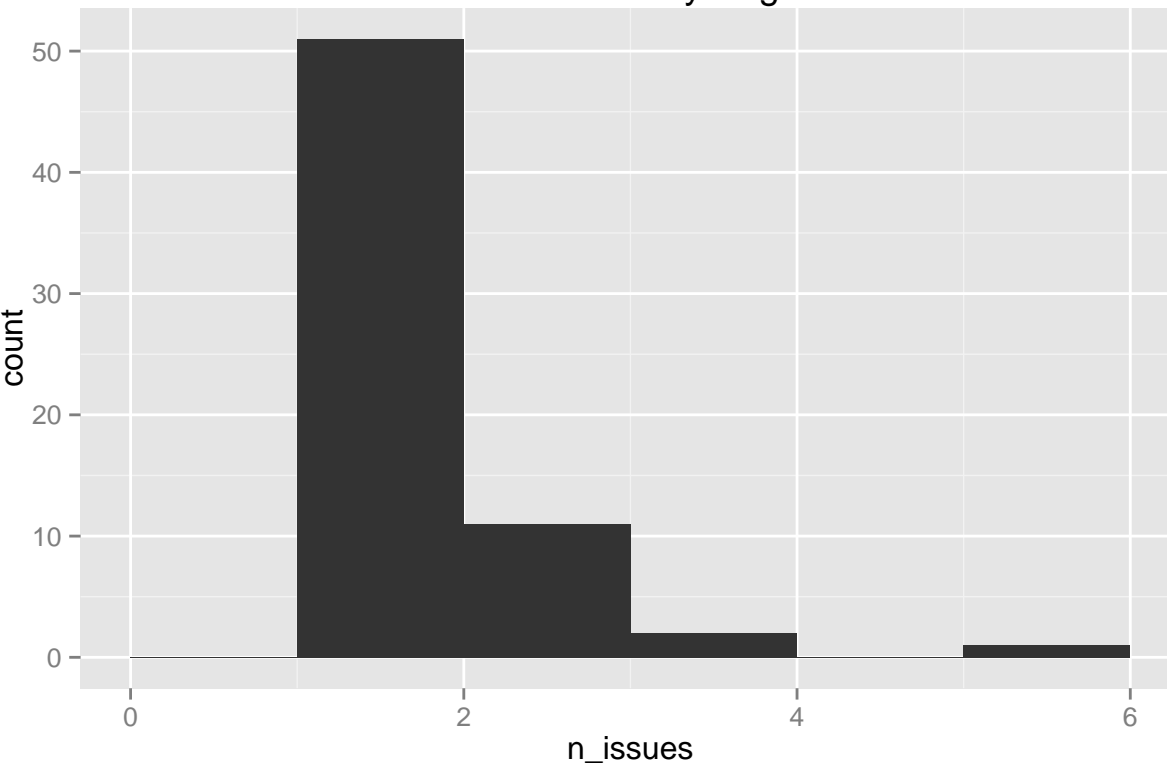
street_name	neighborhood	n_issues	street_length	issues_per_mile	request_type
West Park Avenue	Edgewood	1	0.2679796	3.7316277	Traffic/Road Safety
Yale Avenue	Westville	2	0.5402933	3.7016929	Traffic/Road Safety
Kohary Drive	Westville	1	0.2739793	3.6499103	Traffic/Road Safety
Front Street	Fair Haven	3	0.8335743	3.5989593	Traffic/Road Safety
Howe Street	Dwight	1	0.2791614	3.5821570	Traffic/Road Safety
Crown Street	Downtown	3	0.8791276	3.4124739	Traffic/Road Safety
Long Wharf Drive	Long Wharf	4	1.2041590	3.3218205	Traffic/Road Safety
East Street	Wooster Square/Mill River	1	0.3109830	3.2156098	Traffic/Road Safety
Grove Street	Downtown	2	0.6299576	3.1748169	Traffic/Road Safety
State Street	East Rock	1	0.3186086	3.1386470	Traffic/Road Safety
Edgewood Avenue	Dwight	2	0.6831305	2.9276985	Traffic/Road Safety
Judson Avenue	West River	1	0.3439035	2.9077920	Traffic/Road Safety
Court Street	Downtown	1	0.3482619	2.8714022	Traffic/Road Safety
Nicoll Street	East Rock	1	0.3493867	2.8621585	Traffic/Road Safety
Highland Street	Prospect Hill	2	0.7115617	2.8107188	Traffic/Road Safety
Bristol Street	Dixwell	1	0.3610569	2.7696463	Traffic/Road Safety
Girard Avenue	East Shore	1	0.3667646	2.7265442	Traffic/Road Safety
Kenny Drive	Quinnipiac	1	0.3701722	2.7014453	Traffic/Road Safety
Foxon Hill Road	Quinnipiac	1	0.3707466	2.6972601	Traffic/Road Safety
Meadow View Road	East Shore	1	0.3738438	2.6749141	Traffic/Road Safety
Clifton Street	Fair Haven Heights	2	0.7734665	2.5857618	Traffic/Road Safety
Rock Creek Road	Amity	1	0.3951398	2.5307501	Traffic/Road Safety
Kimberly Avenue	Hill	1	0.3958840	2.5259922	Traffic/Road Safety
Ray Road	Westville	1	0.4009101	2.4943248	Traffic/Road Safety
Alden Avenue	Westville	1	0.4243344	2.3566321	Traffic/Road Safety
State Street	Fair Haven	1	0.4260978	2.3468792	Traffic/Road Safety
George Street	Downtown	2	0.8539665	2.3420124	Traffic/Road Safety
Woodward Avenue	Annex	1	0.4303357	2.3237670	Traffic/Road Safety
Whalley Avenue	Beaver Hills	1	0.4593522	2.1769790	Traffic/Road Safety
Cleveland Road	Westville	1	0.4858063	2.0584335	Traffic/Road Safety
Concord Street	East Shore	1	0.4973774	2.0105456	Traffic/Road Safety
Willard Street	Westville	1	0.5263154	1.9000014	Traffic/Road Safety
Humphrey Street	East Rock	1	0.5382259	1.8579560	Traffic/Road Safety
Webster Street	Dixwell	1	0.5700412	1.7542592	Traffic/Road Safety
Stevenson Road	Westville	1	0.5723197	1.7472751	Traffic/Road Safety
Whalley Avenue	Edgewood	1	0.5833796	1.7141497	Traffic/Road Safety
Woodward Avenue	East Shore	1	0.5838340	1.7128157	Traffic/Road Safety
Munson Street	Dixwell	1	0.5891622	1.6973255	Traffic/Road Safety
Bishop Street	East Rock	1	0.5907038	1.6928959	Traffic/Road Safety
Judwin Avenue	Westville	1	0.5927162	1.6871480	Traffic/Road Safety
Fountain Street	Westville	2	1.2172971	1.6429842	Traffic/Road Safety
Canner Street	East Rock	1	0.6225430	1.6063146	Traffic/Road Safety
State Street	Downtown	1	0.6486321	1.5417060	Traffic/Road Safety
George Street	West River	1	0.6727236	1.4864947	Traffic/Road Safety
Derby Avenue	West River	1	0.7036537	1.4211537	Traffic/Road Safety
Goffe Street	Dixwell	1	0.7134917	1.4015580	Traffic/Road Safety
Conrad Drive	Westville	1	0.7235530	1.3820688	Traffic/Road Safety
Elm Street	Dwight	1	0.7384336	1.3542178	Traffic/Road Safety
Howard Avenue	Hill	1	0.7518806	1.3299985	Traffic/Road Safety
Chapel Street	Fair Haven	1	0.8931023	1.1196926	Traffic/Road Safety
Edgewood Avenue	Westville	1	0.9198778	1.0871009	Traffic/Road Safety
Chapel Street	Wooster Square/Mill River	1	1.0136879	0.9864970	Traffic/Road Safety
Grand Avenue	Fair Haven	1	1.3560422	0.7374402	Traffic/Road Safety
Middletown Avenue	Quinnipiac	1	1.6784178	0.5957992	Traffic/Road Safety
Forbes Avenue		1	NA	NA	Traffic/Road Safety
Fountain Street	Downtown	1	NA	NA	Traffic/Road Safety
State Street		1	NA	NA	Traffic/Road Safety

Traffic Signal / Pedestrian Signal



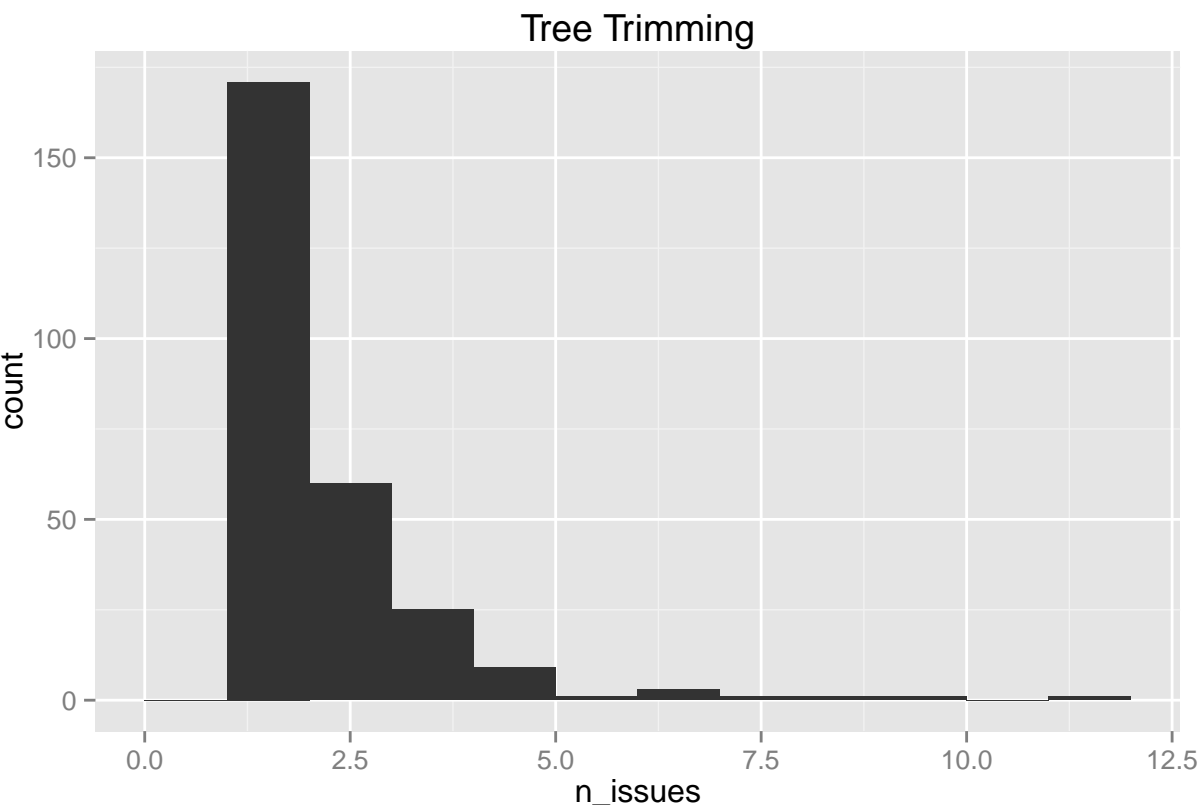
street_name	neighborhood	n_issues	street_length	issues_per_mile	request_type
Church Street	Hill	1	0.0185821	53.8151346	Traffic Signal / Pedestrian Signal
York Street	Hill	1	0.1138096	8.7866085	Traffic Signal / Pedestrian Signal
Whitney Avenue	East Rock	2	0.3779844	5.2912233	Traffic Signal / Pedestrian Signal
Court Street	Downtown	1	0.3482619	2.8714022	Traffic Signal / Pedestrian Signal
West Rock Avenue	Westville	1	0.4035379	2.4780820	Traffic Signal / Pedestrian Signal
Church Street	Downtown	1	0.4395389	2.2751117	Traffic Signal / Pedestrian Signal
Edgewood Avenue	Westville	2	0.9198778	2.1742017	Traffic Signal / Pedestrian Signal
Trumbull Street	Downtown	1	0.5370371	1.8620687	Traffic Signal / Pedestrian Signal
Long Wharf Drive	Long Wharf	2	1.2041590	1.6609102	Traffic Signal / Pedestrian Signal
Grand Avenue	Wooster Square/Mill River	1	0.7896551	1.2663756	Traffic Signal / Pedestrian Signal
George Street	Downtown	1	0.8539665	1.1710062	Traffic Signal / Pedestrian Signal
Whalley Avenue	Amity	1	0.9397124	1.0641554	Traffic Signal / Pedestrian Signal
Willow Street	East Rock	1	1.0397909	0.9617318	Traffic Signal / Pedestrian Signal
Chapel Street	Downtown	1	1.0692090	0.9352708	Traffic Signal / Pedestrian Signal

# Trash & Recycling



street_name	neighborhood	n_issues	street_length	issues_per_mile	request_type
Pardee Street	Annex	2	0.0757384	26.4066916	Trash & Recycling
Norton Street	West River	1	0.0471190	21.2228464	Trash & Recycling
Boston Avenue	Annex	1	0.0503483	19.8616528	Trash & Recycling
Truman Street	Hill	5	0.2601054	19.2229746	Trash & Recycling
Jefferson Street	Wooster Square/Mill River	1	0.0527551	18.9555283	Trash & Recycling
Morris Cove Road	East Shore	1	0.0550963	18.1500481	Trash & Recycling
Rosewood Avenue	Fair Haven Heights	2	0.1120488	17.8493657	Trash & Recycling
Elizabeth Ann Drive	East Shore	2	0.1353908	14.7720507	Trash & Recycling
Stone Street	West Rock	1	0.0731121	13.6776206	Trash & Recycling
Marion Street	East Shore	1	0.0894947	11.1738423	Trash & Recycling
Howe Street	Dwight	3	0.2791614	10.7464710	Trash & Recycling
Edgewood Avenue	Downtown	1	0.1173954	8.5182231	Trash & Recycling
Carmel Street	Beaver Hills	1	0.1279147	7.8177111	Trash & Recycling
Ellsworth Avenue	Edgewood	2	0.2692809	7.4271874	Trash & Recycling
Edgehill Road	Prospect Hill	1	0.1378383	7.2548761	Trash & Recycling
Hilltop Road	Amity	1	0.1426086	7.0121981	Trash & Recycling
Vernon Street	Hill	1	0.1548000	6.4599501	Trash & Recycling
Norton Street	Beaver Hills	1	0.1578577	6.3348179	Trash & Recycling
Lake Place	Dixwell	1	0.1629253	6.1377822	Trash & Recycling
Laurel Road	Westville	1	0.1630568	6.1328327	Trash & Recycling
Winthrop Avenue	Beaver Hills	2	0.3315126	6.0329537	Trash & Recycling
Lexington Avenue	Fair Haven Heights	3	0.5997140	5.0023848	Trash & Recycling
Monroe Street	Fair Haven	1	0.2076276	4.8163157	Trash & Recycling
Wooster Street	Wooster Square/Mill River	2	0.4859004	4.1160700	Trash & Recycling
Atwater Street	Fair Haven	1	0.2431367	4.1129127	Trash & Recycling
Quinnipiac Avenue	Annex	1	0.2533323	3.9473853	Trash & Recycling
Clark Street	East Rock	1	0.2535524	3.9439575	Trash & Recycling
Morse Place	East Shore	1	0.2678499	3.7334339	Trash & Recycling
West Park Avenue	Edgewood	1	0.2679796	3.7316277	Trash & Recycling
Clinton Avenue	Fair Haven	1	0.2820954	3.5448995	Trash & Recycling
Knollwood Drive	Westville	1	0.2937009	3.4048246	Trash & Recycling
Saint John Street	Wooster Square/Mill River	1	0.2985548	3.3494691	Trash & Recycling
Temple Street	Downtown	2	0.6225582	3.2125510	Trash & Recycling
Judson Avenue	West River	1	0.3439035	2.9077920	Trash & Recycling
Court Street	Downtown	1	0.3482619	2.8714022	Trash & Recycling
Nicoll Street	East Rock	1	0.3493867	2.8621585	Trash & Recycling
West Street	Hill	1	0.3710308	2.6951943	Trash & Recycling
Orange Street	East Rock	2	0.7671879	2.6069233	Trash & Recycling
Burwell Street	Annex	1	0.3840501	2.6038271	Trash & Recycling

street_name	neighborhood	n_issues	street_length	issues_per_mile	request_type
Rock Creek Road	Amity	1	0.3951398	2.5307501	Trash & Recycling
Middletown Avenue	Fair Haven	1	0.4019779	2.4876990	Trash & Recycling
West Rock Avenue	Westville	1	0.4035379	2.4780820	Trash & Recycling
Frank Street	Hill	1	0.4057516	2.4645622	Trash & Recycling
Lawncrest Road	Amity	1	0.4109376	2.4334595	Trash & Recycling
Ellsworth Avenue	Beaver Hills	1	0.4252091	2.3517841	Trash & Recycling
College Street	Downtown	1	0.4274058	2.3396968	Trash & Recycling
Church Street	Downtown	1	0.4395389	2.2751117	Trash & Recycling
Lenox Street	Fair Haven Heights	1	0.4395843	2.2748765	Trash & Recycling
Concord Street	East Shore	1	0.4973774	2.0105456	Trash & Recycling
Livingston Street	East Rock	1	0.5061122	1.9758464	Trash & Recycling
Linden Street	East Rock	1	0.5086579	1.9659581	Trash & Recycling
Sea Street	Hill	1	0.5185995	1.9282704	Trash & Recycling
Willow Street	East Rock	2	1.0397909	1.9234636	Trash & Recycling
Chapel Street	Downtown	2	1.0692090	1.8705417	Trash & Recycling
Weybosset Street	Quinnipiac	1	0.5705584	1.7526690	Trash & Recycling
Stevenson Road	Westville	1	0.5723197	1.7472751	Trash & Recycling
Hazel Street	Newhallville	1	0.5753380	1.7381088	Trash & Recycling
Woodward Avenue	East Shore	1	0.5838340	1.7128157	Trash & Recycling
Goffe Terrace	Beaver Hills	1	0.6295469	1.5884439	Trash & Recycling
Grand Avenue	Fair Haven	2	1.3560422	1.4748804	Trash & Recycling
Lawrence Street	East Rock	1	0.7099764	1.4084975	Trash & Recycling
Huntington Street	Prospect Hill	1	0.7780186	1.2853163	Trash & Recycling
Grand Avenue	Wooster Square/Mill River	1	0.7896551	1.2663756	Trash & Recycling
Long Wharf Drive	Long Wharf	1	1.2041590	0.8304551	Trash & Recycling
Bishop Street	Downtown	1	NA	NA	Trash & Recycling



street_name	neighborhood	n_issues	street_length	issues_per_mile	request_type
Mansfield Street	Downtown	1	0.0006412	1559.6191838	Tree Trimming
Pardee Place	Amity	3	0.0156728	191.4144082	Tree Trimming
Spring Street	Hill	2	0.0237186	84.3218352	Tree Trimming
Miller Street	West River	2	0.0258352	77.4137160	Tree Trimming
Hughes Place	Wooster Square/Mill River	1	0.0227045	44.0441317	Tree Trimming
Olive Street	Wooster Square/Mill River	1	0.0236420	42.2976744	Tree Trimming
Butler Street	Newhallville	6	0.1445040	41.5213380	Tree Trimming
Kneeland Road	East Shore	9	0.2473367	36.3876493	Tree Trimming
Downes Street	Hill	1	0.0378231	26.4388648	Tree Trimming



street_name	neighborhood	n_issues	street_length	issues_per_mile	request_type
Huntington Road	East Shore	1	0.0451659	22.1406167	Tree Trimming
Pearl Street	Downtown	1	0.0473597	21.1149878	Tree Trimming
Haven Street	Fair Haven	2	0.0959963	20.8341394	Tree Trimming
Kneeland Road	Annex	1	0.0486570	20.5520434	Tree Trimming
Woodside Terrace	Westville	1	0.0493074	20.2809457	Tree Trimming
Boston Avenue	Annex	1	0.0503483	19.8616528	Tree Trimming
West Prospect Street	Amity	1	0.0511811	19.5384717	Tree Trimming
Prospect Avenue	Annex	1	0.0517134	19.3373446	Tree Trimming
Bellevue Road	Beaver Hills	6	0.3176761	18.8871613	Tree Trimming
Mansfield Street	Dixwell	2	0.1081169	18.4984928	Tree Trimming
Ashmun Street	Downtown	1	0.0540948	18.4860699	Tree Trimming
University Place	Dwight	2	0.1104890	18.1013570	Tree Trimming
Rosewood Avenue	Fair Haven Heights	2	0.1120488	17.8493657	Tree Trimming
Percival Street	Beaver Hills	2	0.1125132	17.7756936	Tree Trimming
Cora Street	East Shore	1	0.0566914	17.6393728	Tree Trimming
Howe Street	Downtown	1	0.0571212	17.5066464	Tree Trimming
Sherland Avenue	Fair Haven Heights	2	0.1156844	17.2884130	Tree Trimming
Hawthorne Road	Quinnipiac	1	0.0593300	16.8548911	Tree Trimming
Russell Street	Annex	1	0.0595369	16.7962961	Tree Trimming
Arden Street	East Shore	2	0.1206380	16.5785229	Tree Trimming
Stewart Street	East Shore	1	0.0608551	16.4324779	Tree Trimming
Colony Road	Beaver Hills	5	0.3082192	16.2222204	Tree Trimming
Autumn Street	Prospect Hill	2	0.1244107	16.0757927	Tree Trimming
Nelson Street	East Shore	2	0.1281936	15.6014038	Tree Trimming
Hobart Street	Edgewood	3	0.2008622	14.9356163	Tree Trimming
Lowin Avenue	Westville	1	0.0683579	14.6288860	Tree Trimming
Winchester Avenue	Dixwell	3	0.2075273	14.4559267	Tree Trimming
Hyde Street	East Shore	2	0.1399378	14.2920687	Tree Trimming
Concord Street	East Shore	7	0.4973774	14.0738191	Tree Trimming
Hudson Street	Dixwell	1	0.0710989	14.0649082	Tree Trimming
Whalley Avenue	Edgewood	8	0.5833796	13.7131978	Tree Trimming
Stone Street	West Rock	1	0.0731121	13.6776206	Tree Trimming
Lines Street	Hill	1	0.0736415	13.5792935	Tree Trimming
Englewood Drive	Westville	3	0.2216909	13.5323526	Tree Trimming
Lynwood Place	Downtown	1	0.0741889	13.4791030	Tree Trimming
Anthony Street	Amity	2	0.1532072	13.0542180	Tree Trimming
Lilac Street	Newhallville	4	0.3101706	12.8961278	Tree Trimming
Bright Street	Fair Haven	1	0.0828362	12.0720112	Tree Trimming
Winthrop Avenue	Beaver Hills	4	0.3315126	12.0659075	Tree Trimming
Roydon Road	Beaver Hills	2	0.1686189	11.8610651	Tree Trimming
Day Street	Dwight	1	0.0849743	11.7682695	Tree Trimming
Hallock Avenue	Hill	2	0.1719505	11.6312520	Tree Trimming
Norton Parkway	Beaver Hills	11	0.9471054	11.6143354	Tree Trimming
Goodyear Street	Newhallville	1	0.0872803	11.4573409	Tree Trimming
Shepard Street	Newhallville	1	0.0877542	11.3954634	Tree Trimming
Sherman Avenue	Dwight	2	0.1757774	11.3780285	Tree Trimming
Admiral Street	Dixwell	3	0.2637342	11.3750900	Tree Trimming
Wright Avenue	Amity	2	0.1820279	10.9873270	Tree Trimming
Greenwood Street	West River	1	0.0912420	10.9598641	Tree Trimming
Lyon Street	Wooster Square/Mill River	2	0.1832697	10.9128771	Tree Trimming
Cabot Street	Annex	1	0.0918249	10.8902967	Tree Trimming
Compton Street	Dixwell	1	0.0967958	10.3310236	Tree Trimming
Austin Street	West Rock	1	0.0969879	10.3105689	Tree Trimming
Lawncrest Road	Amity	4	0.4109376	9.7338379	Tree Trimming
Orchard Street	Dwight	2	0.2057226	9.7218270	Tree Trimming
Monroe Street	Fair Haven	2	0.2076276	9.6326314	Tree Trimming
Alden Street	East Shore	1	0.1047700	9.5447132	Tree Trimming
Ellsworth Avenue	Beaver Hills	4	0.4252091	9.4071365	Tree Trimming
Plant Street	Amity	1	0.1075060	9.3018034	Tree Trimming
Myron Street	East Shore	3	0.3229276	9.2900091	Tree Trimming
Ridge Street	East Rock	1	0.1081251	9.2485468	Tree Trimming
Palmieri Avenue	Quinnipiac	1	0.1117958	8.9448791	Tree Trimming
Elmwood Road	Westville	2	0.2258883	8.8539340	Tree Trimming
Townsend Avenue	Annex	3	0.3407540	8.8040041	Tree Trimming

street_name	neighborhood	n_issues	street_length	issues_per_mile	request_type
Welton Street	East Rock	1	0.1136363	8.8000023	Tree Trimming
Valley Street	Westville	1	0.1141193	8.7627594	Tree Trimming
Dorman Street	Newhallville	2	0.2283221	8.7595552	Tree Trimming
County Street	Dixwell	2	0.2289977	8.7337109	Tree Trimming
Beverly Road	Amity	2	0.2312253	8.6495717	Tree Trimming
Ocean View Street	East Shore	1	0.1174109	8.5170949	Tree Trimming
Huntington Avenue	Annex	1	0.1180665	8.4698003	Tree Trimming
Sheldon Terrace	Prospect Hill	1	0.1184801	8.4402347	Tree Trimming
Byron Place	Westville	1	0.1203152	8.3115046	Tree Trimming
Hervey Street	East Shore	2	0.2409162	8.3016411	Tree Trimming
Hall Street	East Shore	4	0.4851018	8.2456915	Tree Trimming
Rock Street	East Rock	2	0.2431253	8.2262112	Tree Trimming
Girard Avenue	East Shore	3	0.3667646	8.1796325	Tree Trimming
Central Avenue	Westville	4	0.4902698	8.1587732	Tree Trimming
Willis Street	Newhallville	2	0.2512949	7.9587767	Tree Trimming
Marvel Road	Westville	1	0.1276762	7.8323129	Tree Trimming
Carmel Street	Beaver Hills	1	0.1279147	7.8177111	Tree Trimming
Vista Terrace	Westville	1	0.1280661	7.8084654	Tree Trimming
Newhall Street	Newhallville	2	0.2573993	7.7700287	Tree Trimming
Willard Street	Westville	4	0.5263154	7.6000054	Tree Trimming
Shelton Avenue	Newhallville	3	0.3973607	7.5498156	Tree Trimming
Huntington Street	Newhallville	3	0.3980714	7.5363368	Tree Trimming
Woodland Street	Dixwell	1	0.1331103	7.5125685	Tree Trimming
Pond Street	Newhallville	2	0.2664687	7.5055720	Tree Trimming
Elmer Street	East Shore	1	0.1336956	7.4796795	Tree Trimming
Kohary Drive	Westville	2	0.2739793	7.2998207	Tree Trimming
White Street	Hill	1	0.1377638	7.2588018	Tree Trimming
Barnett Street	Westville	1	0.1385054	7.2199347	Tree Trimming
Townsend Terrace	East Shore	3	0.4158746	7.2137126	Tree Trimming
Dixwell Avenue	Dixwell	2	0.2801822	7.1382126	Tree Trimming
Clinton Avenue	Fair Haven	2	0.2820954	7.0897989	Tree Trimming
Anderson Street	East Rock	1	0.1429500	6.9954519	Tree Trimming
Beecher Place	East Shore	1	0.1448896	6.9018056	Tree Trimming
Winthrop Avenue	West River	1	0.1448926	6.9016652	Tree Trimming
Cassius Street	Hill	1	0.1461879	6.8405120	Tree Trimming
Orchard Street	Hill	1	0.1466833	6.8174103	Tree Trimming
Hillside Avenue	Annex	1	0.1500292	6.6653678	Tree Trimming
Townsend Avenue	East Shore	6	0.9019680	6.6521205	Tree Trimming
Marvelwood Drive	Westville	2	0.3018278	6.6262948	Tree Trimming
Vernon Street	Hill	1	0.1548000	6.4599501	Tree Trimming
Hubinger Street	Edgewood	1	0.1560082	6.4099175	Tree Trimming
Norton Street	Beaver Hills	1	0.1578577	6.3348179	Tree Trimming
Victory Drive	Amity	1	0.1596160	6.2650344	Tree Trimming
Stimson Road	Beaver Hills	1	0.1601223	6.2452275	Tree Trimming
Westwood Road	Westville	3	0.4833635	6.2065097	Tree Trimming
Ford Street	Newhallville	1	0.1625887	6.1504904	Tree Trimming
Beacon Avenue	Annex	1	0.1649036	6.0641489	Tree Trimming
Downing Street	Fair Haven	1	0.1697196	5.8920722	Tree Trimming
Whitney Avenue	Downtown	1	0.1703607	5.8698968	Tree Trimming
East Pearl Street	Fair Haven	1	0.1705197	5.8644237	Tree Trimming
Foster Street	East Rock	2	0.3627332	5.5136945	Tree Trimming
Winthrop Avenue	Edgewood	1	0.1845038	5.4199419	Tree Trimming
Sheffield Avenue	Prospect Hill	1	0.1877586	5.3259878	Tree Trimming
Cranston Street	Quinnipiac	2	0.3765051	5.3120131	Tree Trimming
Whitney Avenue	East Rock	2	0.3779844	5.2912233	Tree Trimming
Orange Street	Downtown	3	0.5766699	5.2022832	Tree Trimming
Morris Street	Hill	1	0.1949966	5.1282938	Tree Trimming
Olive Street	Downtown	1	0.1956954	5.1099821	Tree Trimming
Bishop Street	East Rock	3	0.5907038	5.0786878	Tree Trimming
Mechanic Street	East Rock	1	0.1973588	5.0669135	Tree Trimming
Chapel Street	Edgewood	3	0.5999659	5.0002844	Tree Trimming
West Rock Avenue	Westville	2	0.4035379	4.9561640	Tree Trimming
Lloyd Street	Fair Haven	1	0.2019659	4.9513300	Tree Trimming
Winchester Avenue	Prospect Hill	1	0.2070795	4.8290643	Tree Trimming

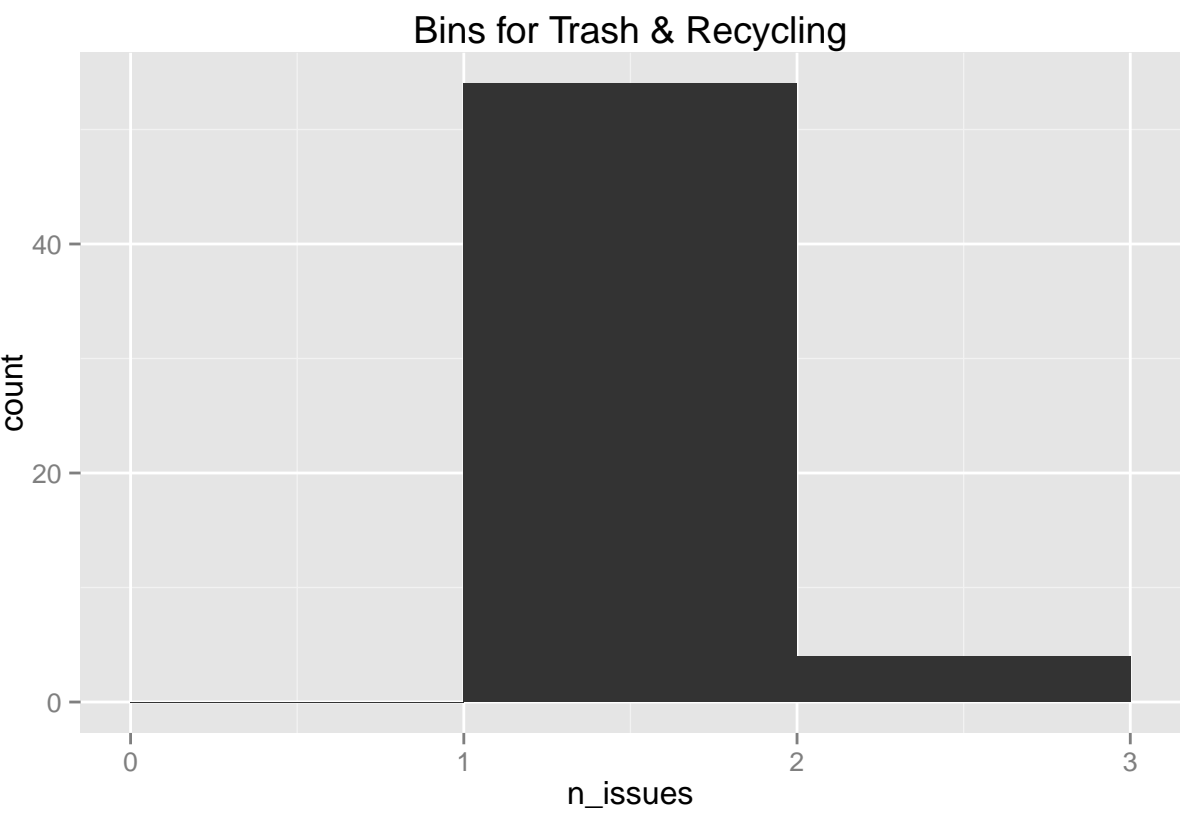
street_name	neighborhood	n_issues	street_length	issues_per_mile	request_type
Alden Avenue	Westville	2	0.4243344	4.7132642	Tree Trimming
Sachem Street	Downtown	2	0.4251019	4.7047546	Tree Trimming
Whalley Avenue	Dwight	3	0.6390170	4.6947111	Tree Trimming
Woodward Avenue	Annex	2	0.4303357	4.6475340	Tree Trimming
Eagle Street	East Rock	1	0.2153659	4.6432616	Tree Trimming
State Street	Downtown	3	0.6486321	4.6251180	Tree Trimming
Edwards Street	East Rock	3	0.6522110	4.5997382	Tree Trimming
Green Hill Terrace	Amity	1	0.2174093	4.5996196	Tree Trimming
Lenox Street	Fair Haven Heights	2	0.4395843	4.5497529	Tree Trimming
Whitney Avenue	Prospect Hill	1	0.2216697	4.5112175	Tree Trimming
Raynham Road	East Shore	1	0.2223489	4.4974365	Tree Trimming
Warwick Street	Annex	1	0.2263308	4.4183107	Tree Trimming
Edgewood Avenue	Dwight	3	0.6831305	4.3915478	Tree Trimming
Whalley Avenue	Beaver Hills	2	0.4593522	4.3539581	Tree Trimming
William Street	Wooster Square/Mill River	1	0.2332586	4.2870879	Tree Trimming
Brewster Street	Newhallville	1	0.2337633	4.2778307	Tree Trimming
Highland Street	Prospect Hill	3	0.7115617	4.2160783	Tree Trimming
Atwater Street	Fair Haven	1	0.2431367	4.1129127	Tree Trimming
East Rock Road	Prospect Hill	2	0.5000661	3.9994715	Tree Trimming
Chapel Street	Westville	4	1.0007034	3.9971883	Tree Trimming
Frederick Street	Amity	1	0.2507044	3.9887614	Tree Trimming
Quinnipiac Avenue	Annex	1	0.2533323	3.9473853	Tree Trimming
Parker Place	East Shore	1	0.2534893	3.9449391	Tree Trimming
Clark Street	East Rock	1	0.2535524	3.9439575	Tree Trimming
George Street	Dwight	1	0.2555403	3.9132773	Tree Trimming
Seneca Road	Amity	1	0.2570471	3.8903380	Tree Trimming
Clifton Street	Fair Haven Heights	3	0.7734665	3.8786426	Tree Trimming
Huntington Street	Prospect Hill	3	0.7780186	3.8559490	Tree Trimming
Truman Street	Hill	1	0.2601054	3.8445949	Tree Trimming
Humphrey Street	East Rock	2	0.5382259	3.7159120	Tree Trimming
Yale Avenue	Westville	2	0.5402933	3.7016929	Tree Trimming
Summit Street	Fair Haven Heights	1	0.2704750	3.6972000	Tree Trimming
Pope Street	East Shore	1	0.2720676	3.6755567	Tree Trimming
South Water Street	Hill	1	0.2730207	3.6627262	Tree Trimming
Dixwell Avenue	Newhallville	1	0.2788937	3.5855960	Tree Trimming
Ferry Street	Fair Haven	2	0.5579110	3.5848009	Tree Trimming
Westerleigh Road	Amity	1	0.2838442	3.5230600	Tree Trimming
Ley Street	East Shore	1	0.2839210	3.5221067	Tree Trimming
Woodward Avenue	East Shore	2	0.5838340	3.4256314	Tree Trimming
Judwin Avenue	Westville	2	0.5927162	3.3742959	Tree Trimming
Essex Street	Fair Haven Heights	1	0.2987891	3.3468424	Tree Trimming
Orchard Street	Dixwell	1	0.3026640	3.3039933	Tree Trimming
Roger White Drive	Beaver Hills	1	0.3109555	3.2158947	Tree Trimming
Canner Street	East Rock	2	0.6225430	3.2126292	Tree Trimming
Division Street	Prospect Hill	1	0.3133297	3.1915263	Tree Trimming
State Street	East Rock	1	0.3186086	3.1386470	Tree Trimming
Henry Street	Dixwell	2	0.6402459	3.1237997	Tree Trimming
Poplar Street	Fair Haven	1	0.3208611	3.1166137	Tree Trimming
Avon Street	East Rock	1	0.3236677	3.0895883	Tree Trimming
Carlisle Street	Hill	1	0.3322039	3.0101992	Tree Trimming
Kendall Street	Annex	1	0.3344871	2.9896516	Tree Trimming
Moreland Road	Beaver Hills	1	0.3408103	2.9341839	Tree Trimming
Mitchell Drive	East Rock	1	0.3423740	2.9207828	Tree Trimming
English Street	Fair Haven	1	0.3424198	2.9203920	Tree Trimming
Willow Street	East Rock	3	1.0397909	2.8851955	Tree Trimming
Nicoll Street	East Rock	1	0.3493867	2.8621585	Tree Trimming
Glenview Terrace	Amity	1	0.3508537	2.8501906	Tree Trimming
High Street	Downtown	1	0.3592231	2.7837855	Tree Trimming
Osborn Avenue	Beaver Hills	1	0.3592668	2.7834469	Tree Trimming
Bristol Street	Dixwell	1	0.3610569	2.7696463	Tree Trimming
Kenny Drive	Quinnipiac	1	0.3701722	2.7014453	Tree Trimming
Meadow View Road	East Shore	1	0.3738438	2.6749141	Tree Trimming
Dyer Street	Beaver Hills	2	0.7525483	2.6576367	Tree Trimming
Orange Street	East Rock	2	0.7671879	2.6069233	Tree Trimming

street_name	neighborhood	n_issues	street_length	issues_per_mile	request_type
Burwell Street	Annex	1	0.3840501	2.6038271	Tree Trimming
Prospect Street	Prospect Hill	1	0.3842830	2.6022488	Tree Trimming
Chatham Street	Fair Haven	2	0.7696219	2.5986786	Tree Trimming
Crescent Street	Beaver Hills	2	0.7721049	2.5903215	Tree Trimming
Rock Creek Road	Amity	1	0.3951398	2.5307501	Tree Trimming
Edgewood Avenue	Edgewood	4	1.5831569	2.5265974	Tree Trimming
York Street	Downtown	1	0.4029923	2.4814372	Tree Trimming
Stuyvesant Avenue	East Shore	1	0.4115464	2.4298596	Tree Trimming
Woolsey Street	Fair Haven	1	0.4261201	2.3467564	Tree Trimming
Starr Street	Newhallville	1	0.4301960	2.3245218	Tree Trimming
Read Street	Newhallville	1	0.4366729	2.2900434	Tree Trimming
Church Street	Downtown	1	0.4395389	2.2751117	Tree Trimming
Upson Terrace	East Shore	1	0.4403664	2.2708363	Tree Trimming
Springside Avenue	West Rock	1	0.4417680	2.2636315	Tree Trimming
Hemingway Street	Fair Haven Heights	1	0.4424296	2.2602466	Tree Trimming
Grand Avenue	Fair Haven	3	1.3560422	2.2123205	Tree Trimming
Curtis Drive	Westville	1	0.4545375	2.2000385	Tree Trimming
Bassett Street	Newhallville	2	0.9234430	2.1658078	Tree Trimming
Gilbert Avenue	West River	1	0.4632152	2.1588239	Tree Trimming
Cleveland Road	Westville	1	0.4858063	2.0584335	Tree Trimming
Wooster Street	Wooster Square/Mill River	1	0.4859004	2.0580350	Tree Trimming
Livingston Street	East Rock	1	0.5061122	1.9758464	Tree Trimming
Chapel Street	Wooster Square/Mill River	2	1.0136879	1.9729939	Tree Trimming
Linden Street	East Rock	1	0.5086579	1.9659581	Tree Trimming
Russell Street	Fair Haven Heights	2	1.0493334	1.9059720	Tree Trimming
Chapel Street	Downtown	2	1.0692090	1.8705417	Tree Trimming
Trumbull Street	Downtown	1	0.5370371	1.8620687	Tree Trimming
Thompson Street	Newhallville	1	0.5397572	1.8526847	Tree Trimming
Rosette Street	Hill	1	0.5461249	1.8310829	Tree Trimming
Whalley Avenue	Westville	1	0.5515371	1.8131146	Tree Trimming
Weybosset Street	Quinnipiac	1	0.5705584	1.7526690	Tree Trimming
Sylvan Avenue	Hill	1	0.5747179	1.7399840	Tree Trimming
Munson Street	Dixwell	1	0.5891622	1.6973255	Tree Trimming
Glen Road	Beaver Hills	1	0.5973037	1.6741902	Tree Trimming
Lexington Avenue	Fair Haven Heights	1	0.5997140	1.6674616	Tree Trimming
Lighthouse Road	East Shore	1	0.6076743	1.6456183	Tree Trimming
Wall Street	Downtown	1	0.6197135	1.6136489	Tree Trimming
Temple Street	Downtown	1	0.6225582	1.6062755	Tree Trimming
Fitch Street	Beaver Hills	1	0.6306368	1.5856987	Tree Trimming
Clay Street	Fair Haven	1	0.6344901	1.5760688	Tree Trimming
Maple Street	Edgewood	1	0.6464157	1.5469922	Tree Trimming
Lamberton Street	Hill	1	0.6740861	1.4834900	Tree Trimming
West Elm Street	Westville	1	0.7095281	1.4093875	Tree Trimming
Conrad Drive	Westville	1	0.7235530	1.3820688	Tree Trimming
Elm Street	Dwight	1	0.7384336	1.3542178	Tree Trimming
Howard Avenue	Hill	1	0.7518806	1.3299985	Tree Trimming
Grand Avenue	Wooster Square/Mill River	1	0.7896551	1.2663756	Tree Trimming
Elm Street	Edgewood	1	0.8212605	1.2176405	Tree Trimming
Front Street	Fair Haven	1	0.8335743	1.1996531	Tree Trimming
Crown Street	Downtown	1	0.8791276	1.1374913	Tree Trimming
Fairfield Street	Amity	1	0.8798249	1.1365898	Tree Trimming
Pine Street	Fair Haven	1	0.8963490	1.1156369	Tree Trimming
Whalley Avenue	Amity	1	0.9397124	1.0641554	Tree Trimming
Exchange Street	Fair Haven	1	0.9840836	1.0161738	Tree Trimming
Fountain Street	Amity	1	1.0550222	0.9478474	Tree Trimming
Peck Street	Fair Haven	1	1.0892966	0.9180236	Tree Trimming
Quinnipiac Avenue	Quinnipiac	1	1.3831448	0.7229901	Tree Trimming
Bassett Street	Downtown	2	NA	NA	Tree Trimming
Colonial Place	Downtown	1	NA	NA	Tree Trimming
Englewood Drive	Downtown	1	NA	NA	Tree Trimming
Fountain Street	Downtown	1	NA	NA	Tree Trimming
Hemlock Road	Hill	1	NA	NA	Tree Trimming
Judwin Avenue	Edgewood	1	NA	NA	Tree Trimming
Main Street	Annex	2	NA	NA	Tree Trimming

street_name	neighborhood	n_issues	street_length	issues_per_mile	request_type
Norton Parkway	West River	1	NA	NA	Tree Trimming
Saint Ronan Street	East Rock	1	NA	NA	Tree Trimming
Sea Street	Long Wharf	1	NA	NA	Tree Trimming
Sherman Avenue	Downtown	1	NA	NA	Tree Trimming
Shoreham Road	Downtown	1	NA	NA	Tree Trimming
Stewart Street	Downtown	1	NA	NA	Tree Trimming
Whalley Avenue	Dixwell	3	NA	NA	Tree Trimming
Yale Avenue	Edgewood	1	NA	NA	Tree Trimming

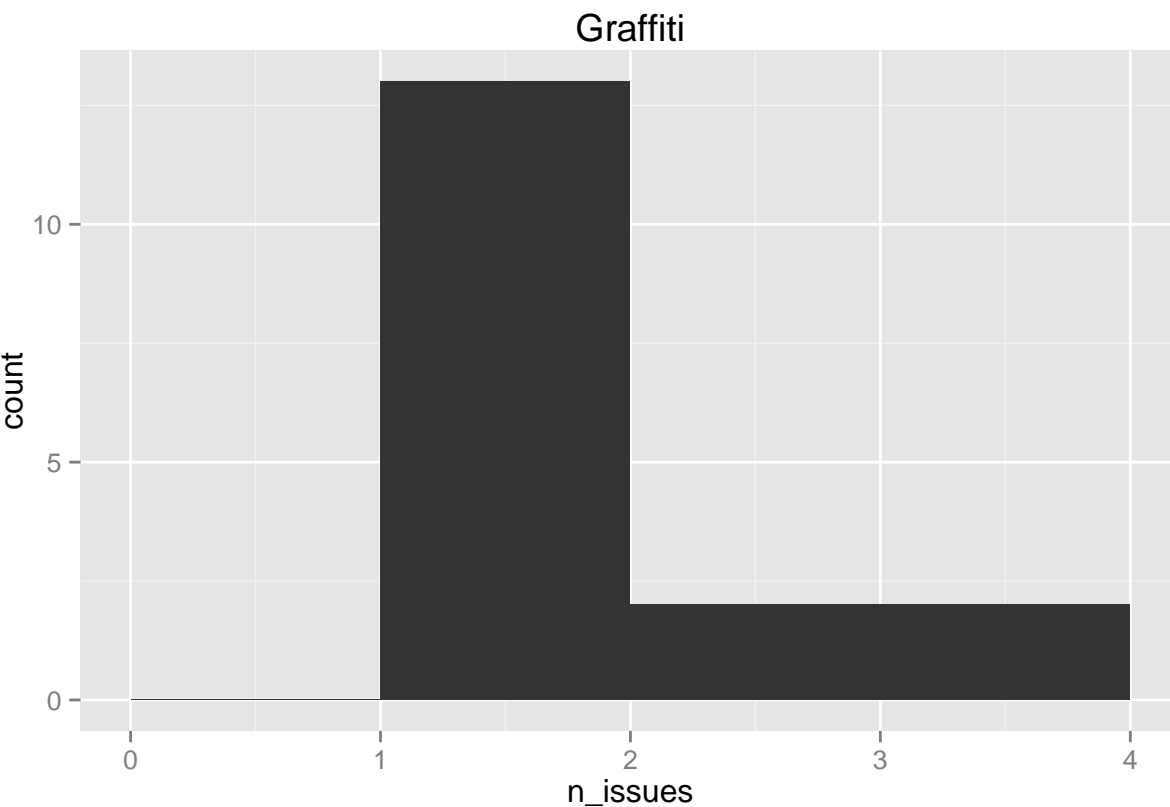
## Acknowledged Issues

Street Rankings by Request Type and Neighborhood:

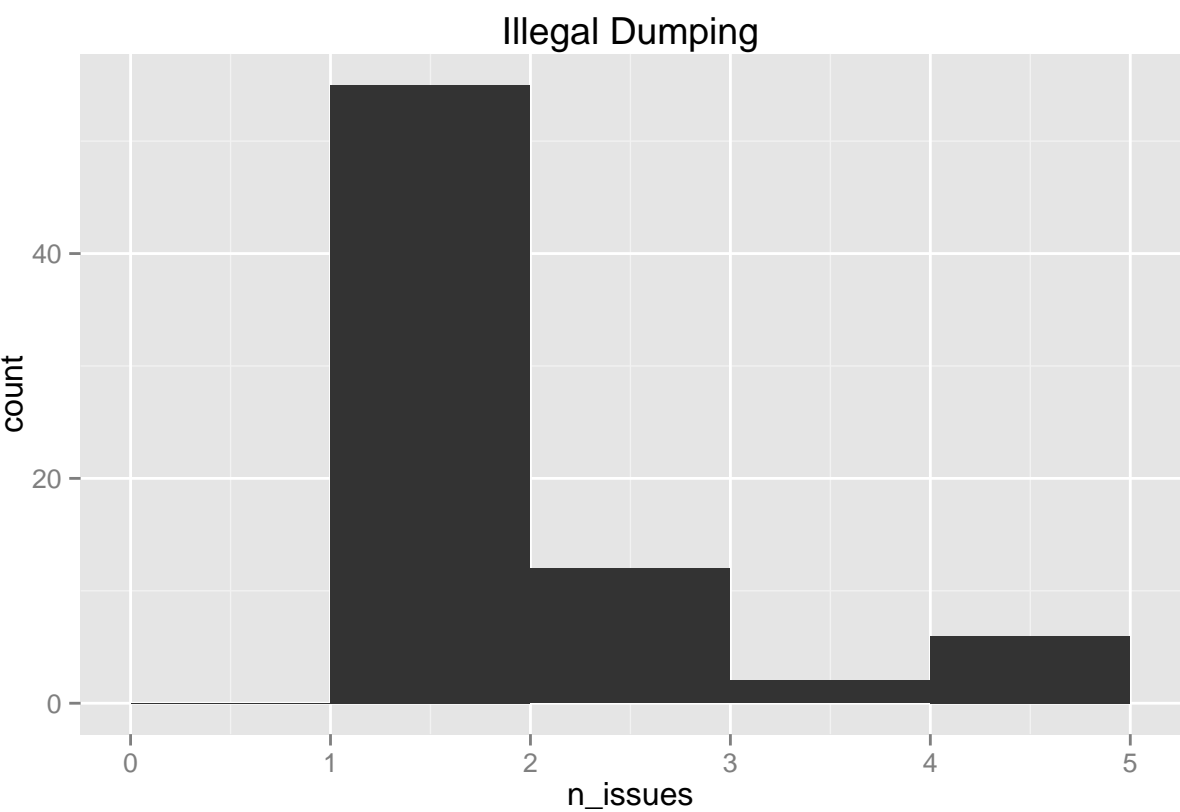


street_name	neighborhood	n_issues	street_length	issues_per_mile	request_type
Ira Street	East Shore	1	0.0490369	20.3928155	Bins for Trash & Recycling
Stevens Street	Hill	2	0.1393639	14.3509191	Bins for Trash & Recycling
Ellsworth Avenue	West River	1	0.0715905	13.9683271	Bins for Trash & Recycling
Shepard Street	Newhallville	1	0.0877542	11.3954634	Bins for Trash & Recycling
Houston Street	Fair Haven	1	0.1052527	9.5009471	Bins for Trash & Recycling
Earl Street	Amity	1	0.1072484	9.3241460	Bins for Trash & Recycling
Norton Street	Edgewood	2	0.2352372	8.5020568	Bins for Trash & Recycling
Hurlburt Street	Hill	1	0.1269610	7.8764362	Bins for Trash & Recycling
Barnett Street	Westville	1	0.1385054	7.2199347	Bins for Trash & Recycling
Orchard Street	Hill	1	0.1466833	6.8174103	Bins for Trash & Recycling
Anthony Street	Amity	1	0.1532072	6.5271090	Bins for Trash & Recycling
Lincoln Street	Downtown	1	0.1644848	6.0795878	Bins for Trash & Recycling
Wright Avenue	Amity	1	0.1820279	5.4936635	Bins for Trash & Recycling
Lyon Street	Wooster Square/Mill River	1	0.1832697	5.4564386	Bins for Trash & Recycling
Chapel Street	West River	1	0.2004394	4.9890383	Bins for Trash & Recycling
Hobart Street	Edgewood	1	0.2008622	4.9785388	Bins for Trash & Recycling
Lloyd Street	Fair Haven	1	0.2019659	4.9513300	Bins for Trash & Recycling
Parkside Drive	Amity	1	0.2059510	4.8555228	Bins for Trash & Recycling
Hallock Street	Hill	1	0.2060594	4.8529698	Bins for Trash & Recycling
Winchester Avenue	Prospect Hill	1	0.2070795	4.8290643	Bins for Trash & Recycling
County Street	Dixwell	1	0.2289977	4.3668554	Bins for Trash & Recycling
Prospect Street	Downtown	1	0.2393937	4.1772192	Bins for Trash & Recycling

street_name	neighborhood	n_issues	street_length	issues_per_mile	request_type
Dickerman Street	Dixwell	1	0.2394817	4.1756837	Bins for Trash & Recycling
Seneca Road	Amity	1	0.2570471	3.8903380	Bins for Trash & Recycling
Newhall Street	Newhallville	1	0.2573993	3.8850143	Bins for Trash & Recycling
Ellsworth Avenue	Edgewood	1	0.2692809	3.7135937	Bins for Trash & Recycling
Adeline Street	Hill	1	0.2741505	3.6476313	Bins for Trash & Recycling
Dixwell Avenue	Newhallville	1	0.2788937	3.5855960	Bins for Trash & Recycling
Fairmont Avenue	Annex	1	0.2844030	3.5161371	Bins for Trash & Recycling
Greene Street	Wooster Square/Mill River	1	0.3138814	3.1859167	Bins for Trash & Recycling
Poplar Street	Fair Haven	1	0.3208611	3.1166137	Bins for Trash & Recycling
Edwards Street	East Rock	2	0.6522110	3.0664921	Bins for Trash & Recycling
Townsend Avenue	Annex	1	0.3407540	2.9346680	Bins for Trash & Recycling
Judson Avenue	West River	1	0.3439035	2.9077920	Bins for Trash & Recycling
Nicoll Street	East Rock	1	0.3493867	2.8621585	Bins for Trash & Recycling
Eastern Street	Fair Haven Heights	1	0.3622149	2.7607922	Bins for Trash & Recycling
Kenny Drive	Quinnipiac	1	0.3701722	2.7014453	Bins for Trash & Recycling
West Rock Avenue	Westville	1	0.4035379	2.4780820	Bins for Trash & Recycling
Lawncrest Road	Amity	1	0.4109376	2.4334595	Bins for Trash & Recycling
Ellsworth Avenue	Beaver Hills	1	0.4252091	2.3517841	Bins for Trash & Recycling
Forest Road	Westville	1	0.4252357	2.3516370	Bins for Trash & Recycling
Putnam Street	Hill	1	0.4254057	2.3506974	Bins for Trash & Recycling
Gilbert Avenue	West River	1	0.4632152	2.1588239	Bins for Trash & Recycling
Wooster Street	Wooster Square/Mill River	1	0.4859004	2.0580350	Bins for Trash & Recycling
Chapel Street	Wooster Square/Mill River	2	1.0136879	1.9729939	Bins for Trash & Recycling
Cove Street	East Shore	1	0.5240122	1.9083524	Bins for Trash & Recycling
Saltonstall Avenue	Fair Haven	1	0.6818528	1.4665922	Bins for Trash & Recycling
Lawrence Street	East Rock	1	0.7099764	1.4084975	Bins for Trash & Recycling
Elm Street	Edgewood	1	0.8212605	1.2176405	Bins for Trash & Recycling
Front Street	Fair Haven	1	0.8335743	1.1996531	Bins for Trash & Recycling
Peck Street	Fair Haven	1	1.0892966	0.9180236	Bins for Trash & Recycling
Quinnipiac Avenue	Quinnipiac	1	1.3831448	0.7229901	Bins for Trash & Recycling
Edgewood Avenue	Edgewood	1	1.5831569	0.6316494	Bins for Trash & Recycling
Bellevue Road	Hill	1	NA	NA	Bins for Trash & Recycling
Hazel Street	Edgewood	1	NA	NA	Bins for Trash & Recycling
Main Street	Annex	1	NA	NA	Bins for Trash & Recycling
Sherman Avenue	Beaver Hills	1	NA	NA	Bins for Trash & Recycling
Whalley Avenue	Hill	1	NA	NA	Bins for Trash & Recycling



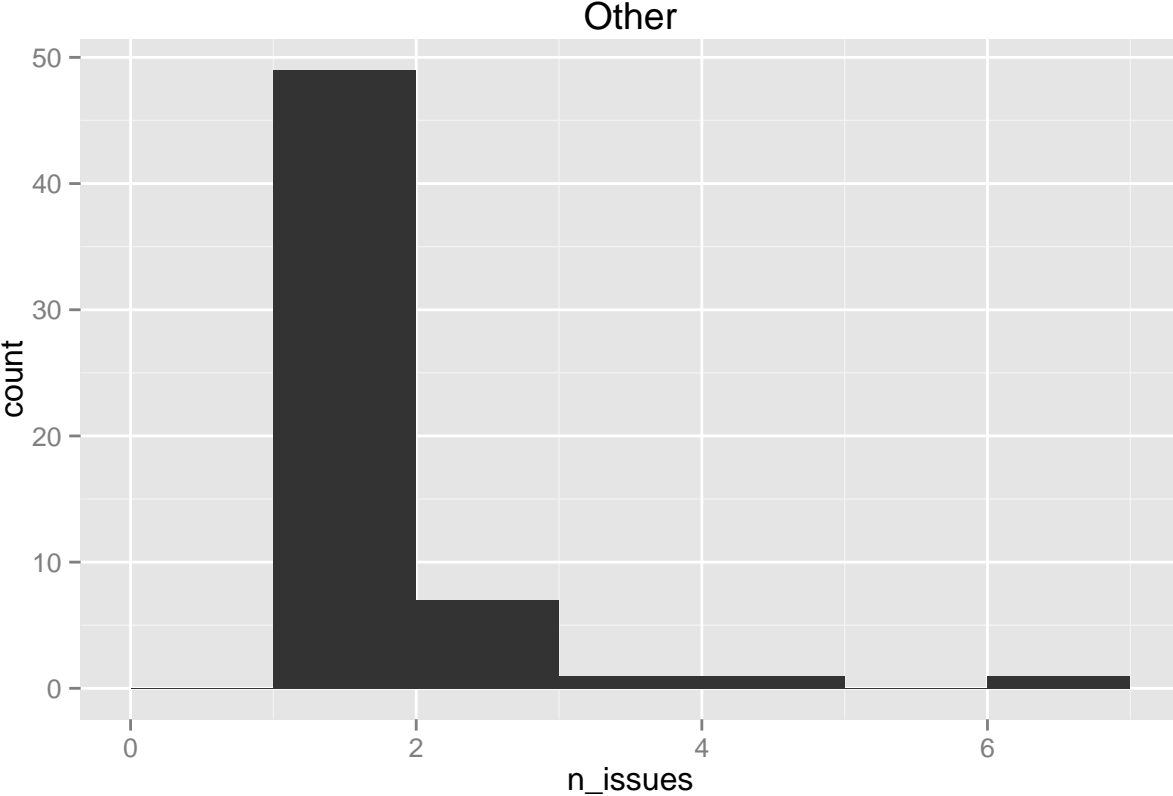
street_name	neighborhood	n_issues	street_length	issues_per_mile	request_type
Jefferson Street	Wooster Square/Mill River	1	0.0527551	18.9555283	Graffiti
Mead Street	West River	1	0.0682377	14.6546617	Graffiti
Grand Avenue	Downtown	1	0.1613423	6.1980042	Graffiti
Eld Street	Downtown	1	0.1776704	5.6284003	Graffiti
Chapel Street	Edgewood	3	0.5999659	5.0002844	Graffiti
State Street	Downtown	3	0.6486321	4.6251180	Graffiti
Humphrey Street	Wooster Square/Mill River	2	0.4534891	4.4102489	Graffiti
Fair Street	Downtown	1	0.2555148	3.9136674	Graffiti
Orange Street	Downtown	2	0.5766699	3.4681888	Graffiti
East Street	Wooster Square/Mill River	1	0.3109830	3.2156098	Graffiti
State Street	East Rock	1	0.3186086	3.1386470	Graffiti
Dwight Street	Dwight	1	0.3353290	2.9821459	Graffiti
State Street	Wooster Square/Mill River	1	0.3524380	2.8373787	Graffiti
Wall Street	Downtown	1	0.6197135	1.6136489	Graffiti
River Street	Fair Haven	1	0.6485869	1.5418134	Graffiti
Front Street	Fair Haven	1	0.8335743	1.1996531	Graffiti
Chapel Street	Downtown	1	1.0692090	0.9352708	Graffiti



street_name	neighborhood	n_issues	street_length	issues_per_mile	request_type
Russell Street	Annex	4	0.0595369	67.1851842	Illegal Dumping
Hallock Avenue	Long Wharf	2	0.0344343	58.0816917	Illegal Dumping
Miller Street	West River	1	0.0258352	38.7068580	Illegal Dumping
Prospect Avenue	Annex	1	0.0517134	19.3373446	Illegal Dumping
Morris Cove Road	East Shore	1	0.0550963	18.1500481	Illegal Dumping
Hudson Street	Dixwell	1	0.0710989	14.0649082	Illegal Dumping
Stone Street	West Rock	1	0.0731121	13.6776206	Illegal Dumping
Lynwood Place	Downtown	1	0.0741889	13.4791030	Illegal Dumping
Emerson Street	Westville	1	0.0744940	13.4238949	Illegal Dumping
State Street	East Rock	4	0.3186086	12.5545882	Illegal Dumping
Main Street	Fair Haven	1	0.0829057	12.0618930	Illegal Dumping
Oak Ridge Drive	Quinnipiac	1	0.0960753	10.4085066	Illegal Dumping
Asylum Street	Hill	1	0.0997058	10.0295081	Illegal Dumping
Mansfield Street	Dixwell	1	0.1081169	9.2492464	Illegal Dumping
Ridge Street	East Rock	1	0.1081251	9.2485468	Illegal Dumping
Springside Avenue	West Rock	4	0.4417680	9.0545259	Illegal Dumping
Revere Street	Fair Haven Heights	1	0.1153553	8.6688727	Illegal Dumping
Ruby Street	Beaver Hills	1	0.1155855	8.6516021	Illegal Dumping

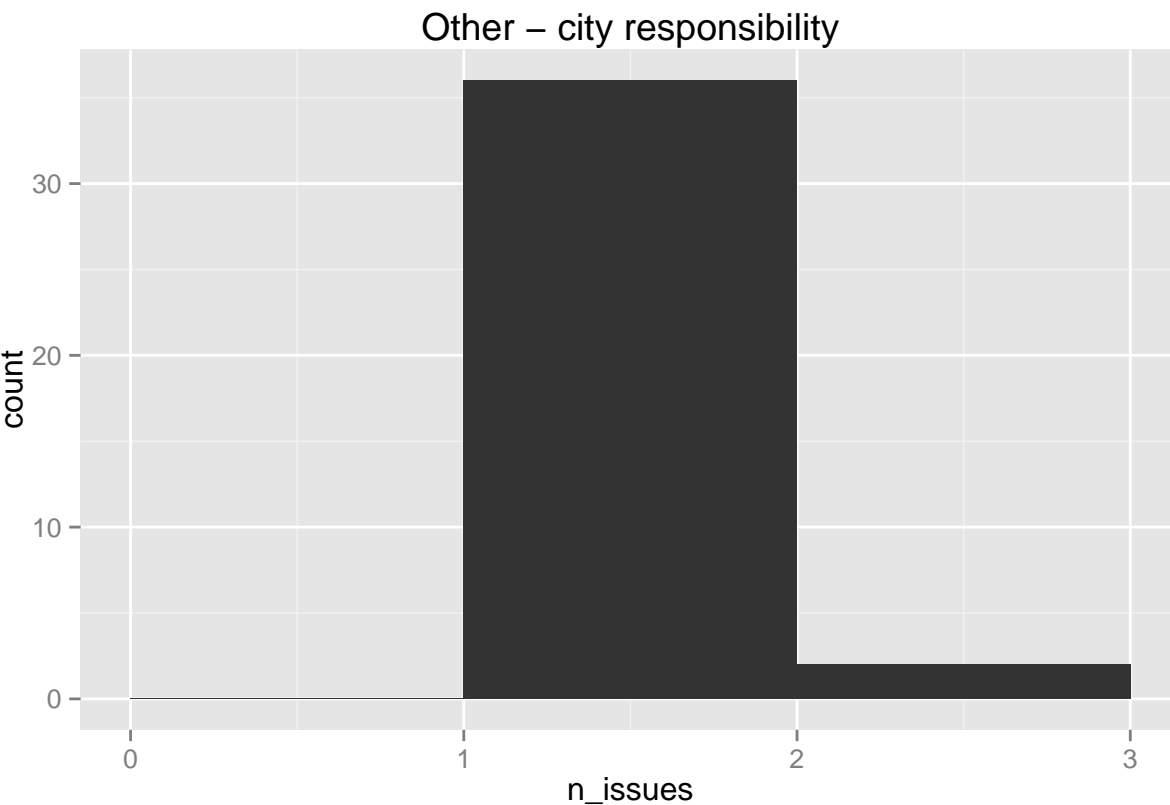
street_name	neighborhood	n_issues	street_length	issues_per_mile	request_type
Button Street	Hill	1	0.1170219	8.5454090	Illegal Dumping
Harrington Avenue	Annex	1	0.1176195	8.5019912	Illegal Dumping
Dickerman Street	Dixwell	2	0.2394817	8.3513673	Illegal Dumping
Kensington Street	Dwight	1	0.1297747	7.7056615	Illegal Dumping
Pearl Street	East Rock	2	0.2708955	7.3829202	Illegal Dumping
Winthrop Avenue	West River	1	0.1448926	6.9016652	Illegal Dumping
Liberty Street	Hill	1	0.1466821	6.8174666	Illegal Dumping
Sherman Avenue	Dwight	1	0.1757774	5.6890142	Illegal Dumping
Oxford Street	Fair Haven Heights	1	0.1812281	5.5179075	Illegal Dumping
Howard Avenue	Hill	4	0.7518806	5.3199939	Illegal Dumping
Bishop Street	East Rock	3	0.5907038	5.0786878	Illegal Dumping
Lloyd Street	Fair Haven	1	0.2019659	4.9513300	Illegal Dumping
Church Street	Downtown	2	0.4395389	4.5502233	Illegal Dumping
Warwick Street	Annex	1	0.2263308	4.4183107	Illegal Dumping
Edgewood Avenue	Dwight	3	0.6831305	4.3915478	Illegal Dumping
Chambers Street	Fair Haven	1	0.2399235	4.1679952	Illegal Dumping
Atwater Street	Fair Haven	1	0.2431367	4.1129127	Illegal Dumping
Central Avenue	Westville	2	0.4902698	4.0793866	Illegal Dumping
John W Murphy Drive	Fair Haven	1	0.2524125	3.9617687	Illegal Dumping
Quinnipiac Avenue	Annex	1	0.2533323	3.9473853	Illegal Dumping
Chapel Street	Wooster Square/Mill River	4	1.0136879	3.9459878	Illegal Dumping
Adeline Street	Hill	1	0.2741505	3.6476313	Illegal Dumping
Clinton Avenue	Fair Haven	1	0.2820954	3.5448995	Illegal Dumping
Fairmont Avenue	Annex	1	0.2844030	3.5161371	Illegal Dumping
Chapel Street	Edgewood	2	0.5999659	3.3335229	Illegal Dumping
Colony Road	Beaver Hills	1	0.3082192	3.2444441	Illegal Dumping
Pierpont Street	Fair Haven	1	0.3100685	3.2250940	Illegal Dumping
East Street	Wooster Square/Mill River	1	0.3109830	3.2156098	Illegal Dumping
Goffe Terrace	Beaver Hills	2	0.6295469	3.1768879	Illegal Dumping
East Grand Avenue	Fair Haven Heights	2	0.6438653	3.1062395	Illegal Dumping
Winthrop Avenue	Beaver Hills	1	0.3315126	3.0164769	Illegal Dumping
Dover Street	Fair Haven	1	0.3421907	2.9223472	Illegal Dumping
Cedar Street	Hill	1	0.3605580	2.7734790	Illegal Dumping
Eastern Street	Fair Haven Heights	1	0.3622149	2.7607922	Illegal Dumping
Whitney Avenue	East Rock	1	0.3779844	2.6456117	Illegal Dumping
Edgewood Avenue	Edgewood	4	1.5831569	2.5265974	Illegal Dumping
Lawncrest Road	Amity	1	0.4109376	2.4334595	Illegal Dumping
Front Street	Fair Haven	2	0.8335743	2.3993062	Illegal Dumping
Chapel Street	Fair Haven	2	0.8931023	2.2393852	Illegal Dumping
Pine Street	Fair Haven	2	0.8963490	2.2312738	Illegal Dumping
Whalley Avenue	Beaver Hills	1	0.4593522	2.1769790	Illegal Dumping
Edgewood Avenue	Westville	2	0.9198778	2.1742017	Illegal Dumping
Wooster Street	Wooster Square/Mill River	1	0.4859004	2.0580350	Illegal Dumping
Sea Street	Hill	1	0.5185995	1.9282704	Illegal Dumping
Ferry Street	Fair Haven	1	0.5579110	1.7924004	Illegal Dumping
Stevenson Road	Westville	1	0.5723197	1.7472751	Illegal Dumping
Munson Street	Dixwell	1	0.5891622	1.6973255	Illegal Dumping
Lexington Avenue	Fair Haven Heights	1	0.5997140	1.6674616	Illegal Dumping
River Street	Fair Haven	1	0.6485869	1.5418134	Illegal Dumping
Orange Street	East Rock	1	0.7671879	1.3034616	Illegal Dumping
Huntington Street	Prospect Hill	1	0.7780186	1.2853163	Illegal Dumping
Grand Avenue	Wooster Square/Mill River	1	0.7896551	1.2663756	Illegal Dumping
Chapel Street	Downtown	1	1.0692090	0.9352708	Illegal Dumping
Lombard Street	Fair Haven	1	1.1650639	0.8583220	Illegal Dumping
Fountain Street	Westville	1	1.2172971	0.8214921	Illegal Dumping
Chapel Street	Annex	1	NA	NA	Illegal Dumping
Main Street	Annex	1	NA	NA	Illegal Dumping





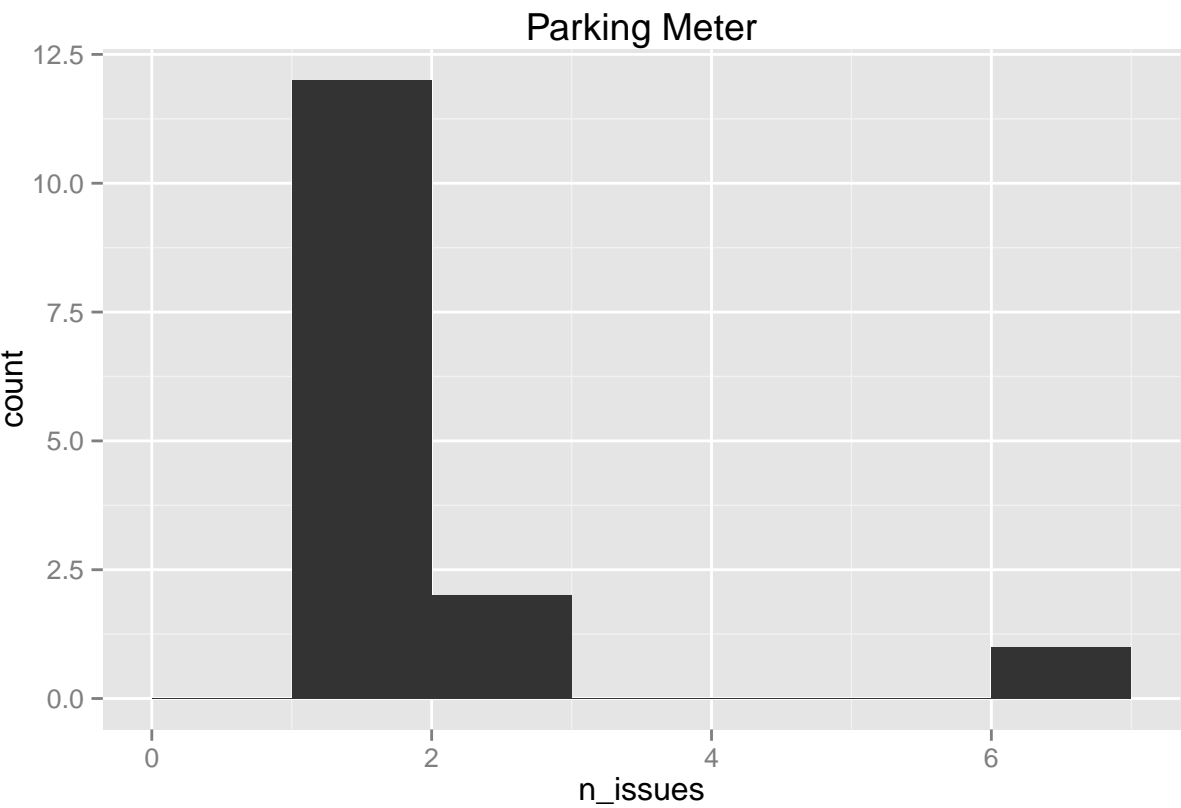
street_name	neighborhood	n_issues	street_length	issues_per_mile	request_type
Pequot Street	Fair Haven Heights	1	0.0241239	41.4526343	Other
Academy Street	Wooster Square/Mill River	1	0.0387836	25.7841162	Other
Wooster Place	Wooster Square/Mill River	1	0.0389794	25.6545574	Other
Minor Street	Hill	3	0.1664457	18.0239002	Other
Howe Street	Downtown	1	0.0571212	17.5066464	Other
Wilson Street	Hill	1	0.0601915	16.6136336	Other
Court Street	Wooster Square/Mill River	1	0.0963123	10.3828926	Other
Mechanic Street	East Rock	2	0.1973588	10.1338270	Other
York Street	Hill	1	0.1138096	8.7866085	Other
Ocean View Street	East Shore	1	0.1174109	8.5170949	Other
Bishop Street	East Rock	4	0.5907038	6.7715837	Other
Hillside Place	Downtown	1	0.1492864	6.6985353	Other
Anthony Street	Amity	1	0.1532072	6.5271090	Other
Hubinger Street	Edgewood	1	0.1560082	6.4099175	Other
Grand Avenue	Downtown	1	0.1613423	6.1980042	Other
Chapel Street	Downtown	6	1.0692090	5.6116250	Other
South End Road	East Shore	1	0.1836495	5.4451562	Other
Chapel Street	West River	1	0.2004394	4.9890383	Other
Hobart Street	Edgewood	1	0.2008622	4.9785388	Other
Union Avenue	Long Wharf	1	0.2096616	4.7695907	Other
Alden Avenue	Westville	2	0.4243344	4.7132642	Other
Church Street	Downtown	2	0.4395389	4.5502233	Other
Brewster Street	Newhallville	1	0.2337633	4.2778307	Other
Quinnipiac Avenue	Fair Haven Heights	2	0.5547728	3.6050796	Other
Clinton Avenue	Fair Haven	1	0.2820954	3.5448995	Other
Saint John Street	Wooster Square/Mill River	1	0.2985548	3.3494691	Other
Wall Street	Downtown	2	0.6197135	3.2272978	Other
East Street	Wooster Square/Mill River	1	0.3109830	3.2156098	Other
State Street	East Rock	1	0.3186086	3.1386470	Other
State Street	Downtown	2	0.6486321	3.0834120	Other
Dover Street	Fair Haven	1	0.3421907	2.9223472	Other
State Street	Wooster Square/Mill River	1	0.3524380	2.8373787	Other
Orange Street	East Rock	2	0.7671879	2.6069233	Other
Prospect Street	Prospect Hill	1	0.3842830	2.6022488	Other
Shelton Avenue	Newhallville	1	0.3973607	2.5166052	Other
York Street	Downtown	1	0.4029923	2.4814372	Other
Ellsworth Avenue	Beaver Hills	1	0.4252091	2.3517841	Other
College Street	Downtown	1	0.4274058	2.3396968	Other
Lenox Street	Fair Haven Heights	1	0.4395843	2.2748765	Other

street_name	neighborhood	n_issues	street_length	issues_per_mile	request_type
Cottage Street	East Rock	1	0.4867059	2.0546288	Other
Central Avenue	Westville	1	0.4902698	2.0396933	Other
Livingston Street	East Rock	1	0.5061122	1.9758464	Other
Stevenson Road	Westville	1	0.5723197	1.7472751	Other
Orange Street	Downtown	1	0.5766699	1.7340944	Other
Whalley Avenue	Edgewood	1	0.5833796	1.7141497	Other
Chapel Street	Edgewood	1	0.5999659	1.6667615	Other
Canner Street	East Rock	1	0.6225430	1.6063146	Other
Fitch Street	Beaver Hills	1	0.6306368	1.5856987	Other
Edwards Street	East Rock	1	0.6522110	1.5332461	Other
Derby Avenue	West River	1	0.7036537	1.4211537	Other
Elm Street	Dwight	1	0.7384336	1.3542178	Other
Howard Avenue	Hill	1	0.7518806	1.3299985	Other
Clifton Street	Fair Haven Heights	1	0.7734665	1.2928809	Other
Elm Street	Downtown	1	0.8568449	1.1670723	Other
Legion Avenue	West River	1	0.9213382	1.0853778	Other
Chapel Street	Wooster Square/Mill River	1	1.0136879	0.9864970	Other
Fountain Street	Westville	1	1.2172971	0.8214921	Other
Columbus Avenue	Hill	1	1.3543179	0.7383791	Other
Sherman Avenue	Beaver Hills	1	NA	NA	Other



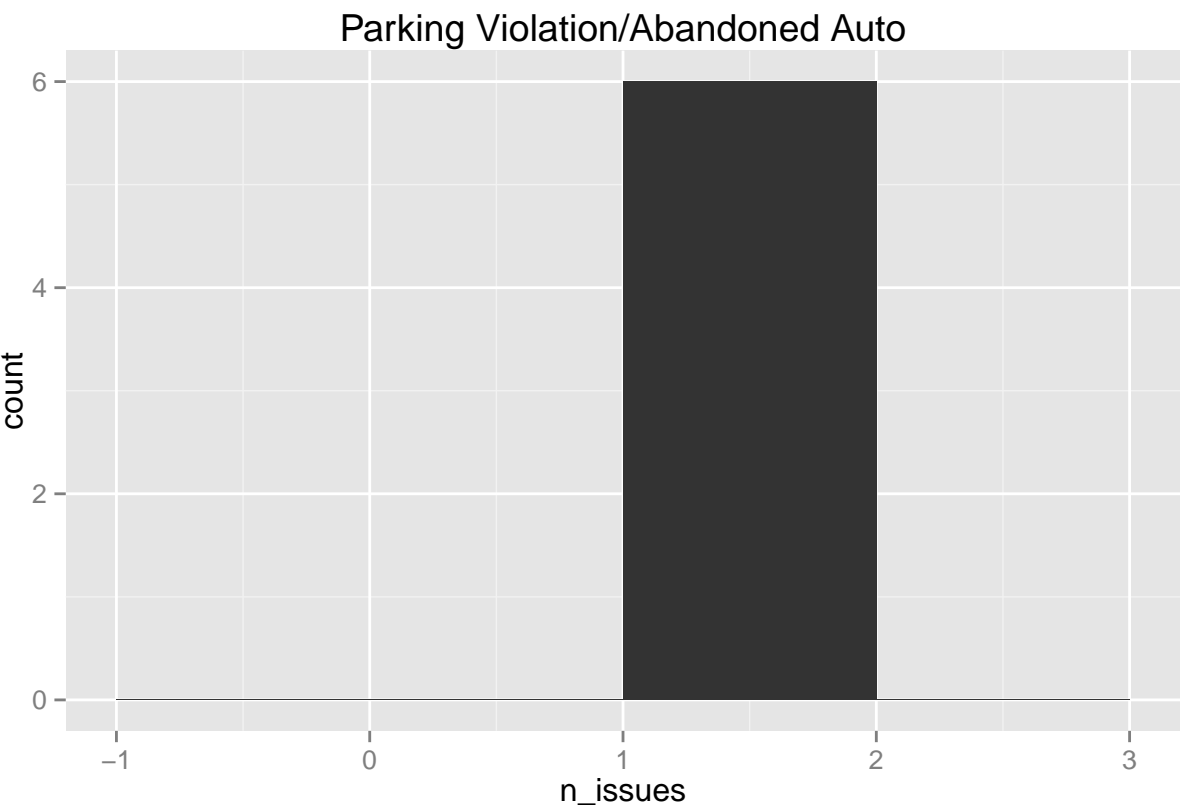
street_name	neighborhood	n_issues	street_length	issues_per_mile	request_type
Leroy Terrace	East Shore	1	0.0230094	43.4604748	Other - city responsibility
Anthony Drive	East Shore	1	0.0349872	28.5818625	Other - city responsibility
Academy Street	Wooster Square/Mill River	1	0.0387836	25.7841162	Other - city responsibility
Chestnut Street	Wooster Square/Mill River	1	0.0645434	15.4934467	Other - city responsibility
Rock Hill Road	Fair Haven Heights	1	0.0901047	11.0981986	Other - city responsibility
Harrison Street	Westville	1	0.0920679	10.8615532	Other - city responsibility
Edgewood Avenue	Downtown	1	0.1173954	8.5182231	Other - city responsibility
Rowe Street	Fair Haven	1	0.1500757	6.6633055	Other - city responsibility
Anthony Street	Amity	1	0.1532072	6.5271090	Other - city responsibility
Plymouth Street	Hill	1	0.1755070	5.6977787	Other - city responsibility
Winthrop Avenue	Edgewood	1	0.1845038	5.4199419	Other - city responsibility
West Rock Avenue	Westville	2	0.4035379	4.9561640	Other - city responsibility
Orchard Street	Dwight	1	0.2057226	4.8609135	Other - city responsibility
Warwick Street	Annex	1	0.2263308	4.4183107	Other - city responsibility
Irving Street	West River	1	0.2368298	4.2224418	Other - city responsibility

street_name	neighborhood	n_issues	street_length	issues_per_mile	request_type
Kneeland Road	East Shore	1	0.2473367	4.0430721	Other - city responsibility
Howe Street	Dwight	1	0.2791614	3.5821570	Other - city responsibility
Bradley Street	Downtown	1	0.3305096	3.0256310	Other - city responsibility
Dwight Street	Dwight	1	0.3353290	2.9821459	Other - city responsibility
High Street	Downtown	1	0.3592231	2.7837855	Other - city responsibility
James Street	Fair Haven	1	0.3708896	2.6962204	Other - city responsibility
Ellsworth Avenue	Beaver Hills	1	0.4252091	2.3517841	Other - city responsibility
Church Street	Downtown	1	0.4395389	2.2751117	Other - city responsibility
Springside Avenue	West Rock	1	0.4417680	2.2636315	Other - city responsibility
Canner Street	Prospect Hill	1	0.4435559	2.2545071	Other - city responsibility
Chapel Street	Downtown	2	1.0692090	1.8705417	Other - city responsibility
Bishop Street	East Rock	1	0.5907038	1.6928959	Other - city responsibility
Highland Street	Prospect Hill	1	0.7115617	1.4053594	Other - city responsibility
Elm Street	Dwight	1	0.7384336	1.3542178	Other - city responsibility
Crescent Street	Beaver Hills	1	0.7721049	1.2951608	Other - city responsibility
Huntington Street	Prospect Hill	1	0.7780186	1.2853163	Other - city responsibility
Exchange Street	Fair Haven	1	0.9840836	1.0161738	Other - city responsibility
Willow Street	East Rock	1	1.0397909	0.9617318	Other - city responsibility
Fountain Street	Amity	1	1.0550222	0.9478474	Other - city responsibility
Grand Avenue	Fair Haven	1	1.3560422	0.7374402	Other - city responsibility
Middletown Avenue	Quinnipiac	1	1.6784178	0.5957992	Other - city responsibility
Peck Street	Downtown	1	NA	NA	Other - city responsibility
Sea Street	Long Wharf	1	NA	NA	Other - city responsibility

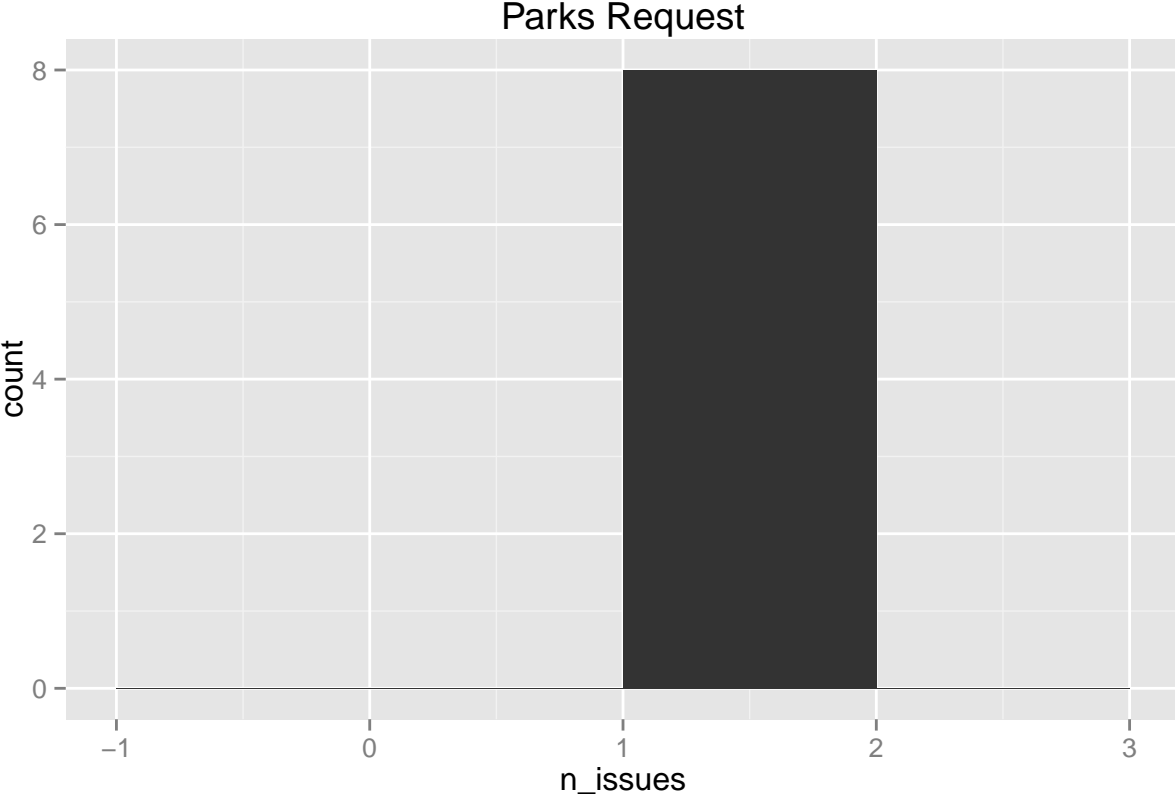


street_name	neighborhood	n_issues	street_length	issues_per_mile	request_type
Hughes Place	Wooster Square/Mill River	1	0.0227045	44.044132	Parking Meter
Howe Street	Downtown	1	0.0571212	17.506646	Parking Meter
College Street	Hill	1	0.0974500	10.261672	Parking Meter
Chapel Street	Downtown	6	1.0692090	5.611625	Parking Meter
College Street	Downtown	2	0.4274058	4.679394	Parking Meter
Howe Street	Dwight	1	0.2791614	3.582157	Parking Meter
Grove Street	Downtown	2	0.6299576	3.174817	Parking Meter
Court Street	Downtown	1	0.3482619	2.871402	Parking Meter
High Street	Downtown	1	0.3592231	2.783786	Parking Meter
York Street	Downtown	1	0.4029923	2.481437	Parking Meter
Church Street	Downtown	1	0.4395389	2.275112	Parking Meter
Temple Street	Downtown	1	0.6225582	1.606275	Parking Meter

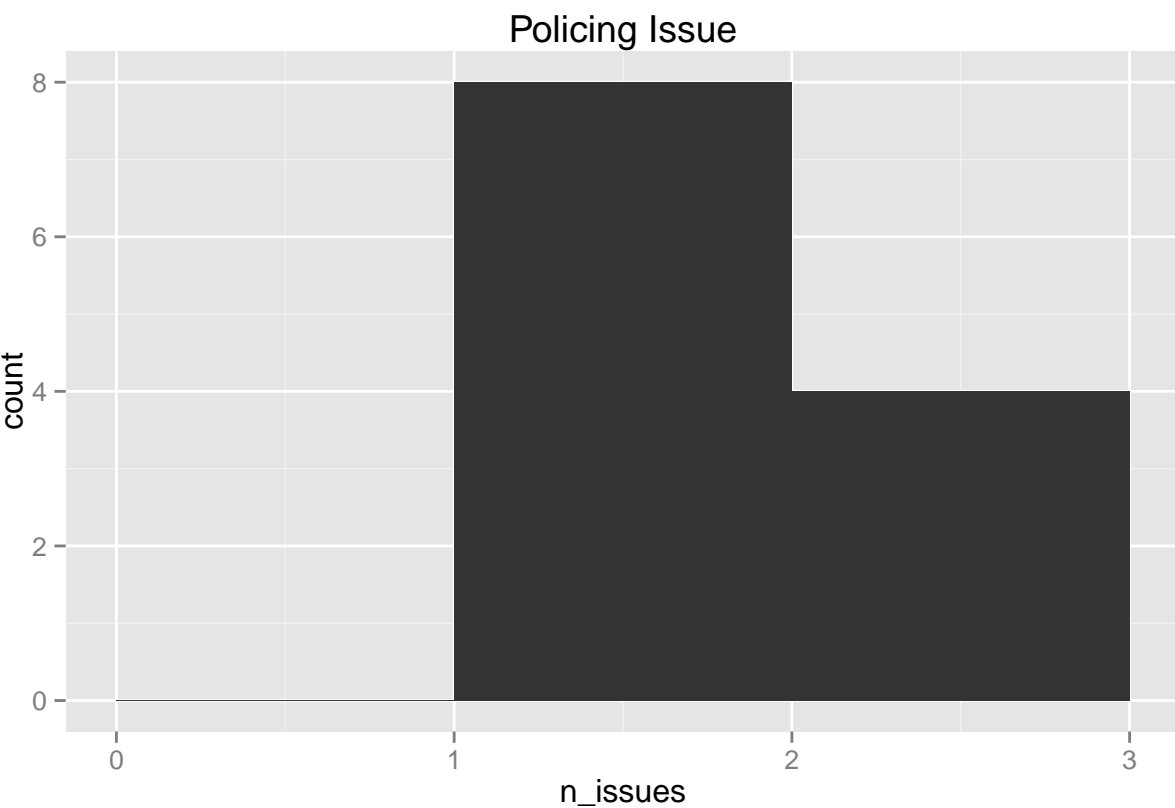
street_name	neighborhood	n_issues	street_length	issues_per_mile	request_type
State Street	Downtown	1	0.6486321	1.541706	Parking Meter
Chapel Street	Wooster Square/Mill River	1	1.0136879	0.986497	Parking Meter
Sherman Avenue	Edgewood	1	NA	NA	Parking Meter



street_name	neighborhood	n_issues	street_length	issues_per_mile	request_type
Mansfield Street	Dixwell	1	0.1081169	9.2492464	Parking Violation/Abandoned Auto
Whitney Avenue	Downtown	1	0.1703607	5.8698968	Parking Violation/Abandoned Auto
Parkside Drive	Amity	1	0.2059510	4.8555228	Parking Violation/Abandoned Auto
Winchester Avenue	Dixwell	1	0.2075273	4.8186422	Parking Violation/Abandoned Auto
Chapel Street	Downtown	1	1.0692090	0.9352708	Parking Violation/Abandoned Auto
Grand Avenue	Fair Haven	1	1.3560422	0.7374402	Parking Violation/Abandoned Auto

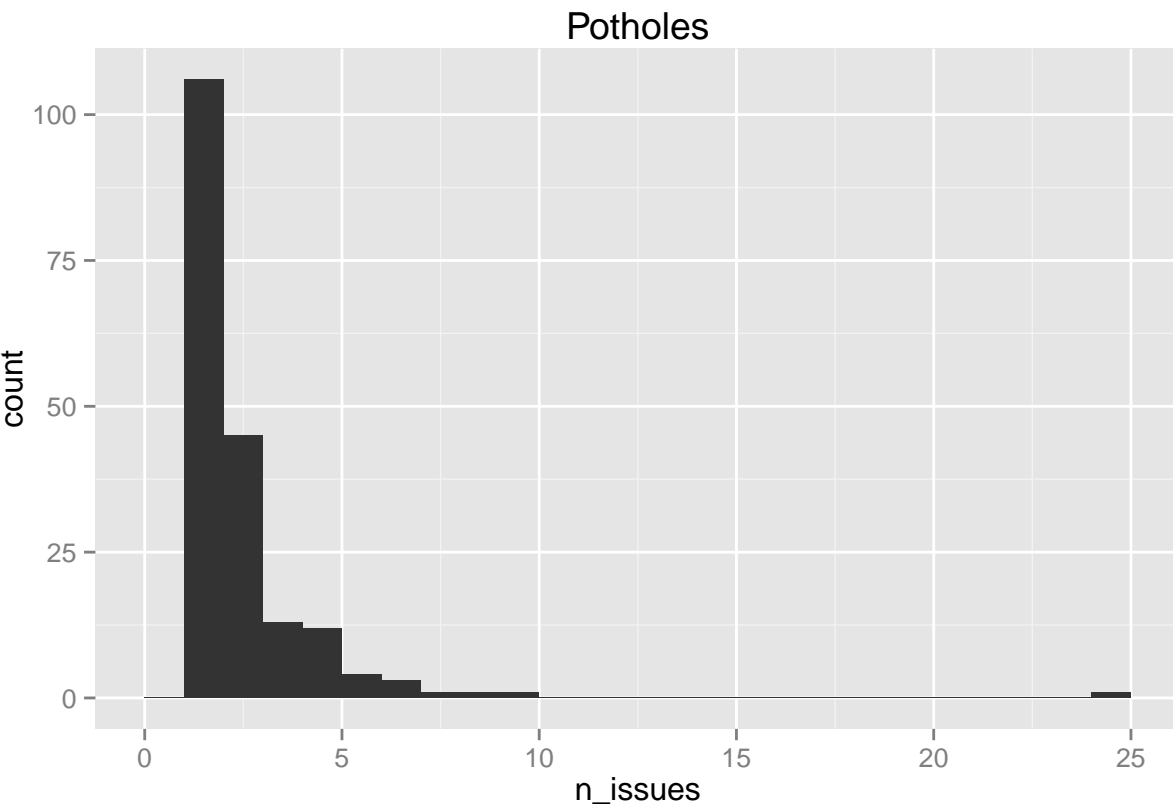


street_name	neighborhood	n_issues	street_length	issues_per_mile	request_type
East Pearl Street	Fair Haven	1	0.1705197	5.8644237	Parks Request
Daniel Drive	Quinnipiac	1	0.2079802	4.8081500	Parks Request
County Street	Dixwell	1	0.2289977	4.3668554	Parks Request
Derby Avenue	West River	1	0.7036537	1.4211537	Parks Request
Townsend Avenue	East Shore	1	0.9019680	1.1086868	Parks Request
Long Wharf Drive	Long Wharf	1	1.2041590	0.8304551	Parks Request
Edgewood Avenue	Edgewood	1	1.5831569	0.6316494	Parks Request
West Park Avenue	Westville	1	NA	NA	Parks Request



street_name	neighborhood	n_issues	street_length	issues_per_mile	request_type
Academy Street	Wooster Square/Mill River	1	0.0387836	25.7841162	Policing Issue

street_name	neighborhood	n_issues	street_length	issues_per_mile	request_type
Meadow Street	Hill	1	0.0400469	24.9707306	Policing Issue
Court Street	Wooster Square/Mill River	2	0.0963123	20.7657852	Policing Issue
Union Street	Downtown	1	0.1261527	7.9269011	Policing Issue
Barnett Street	Westville	1	0.1385054	7.2199347	Policing Issue
Church Street	Downtown	2	0.4395389	4.5502233	Policing Issue
Westwood Road	Westville	2	0.4833635	4.1376732	Policing Issue
Whalley Avenue	Edgewood	2	0.5833796	3.4282994	Policing Issue
West Rock Avenue	Westville	1	0.4035379	2.4780820	Policing Issue
Central Avenue	Westville	1	0.4902698	2.0396933	Policing Issue
Edgewood Avenue	Edgewood	1	1.5831569	0.6316494	Policing Issue
Goffe Street	Beaver Hills	1	NA	NA	Policing Issue



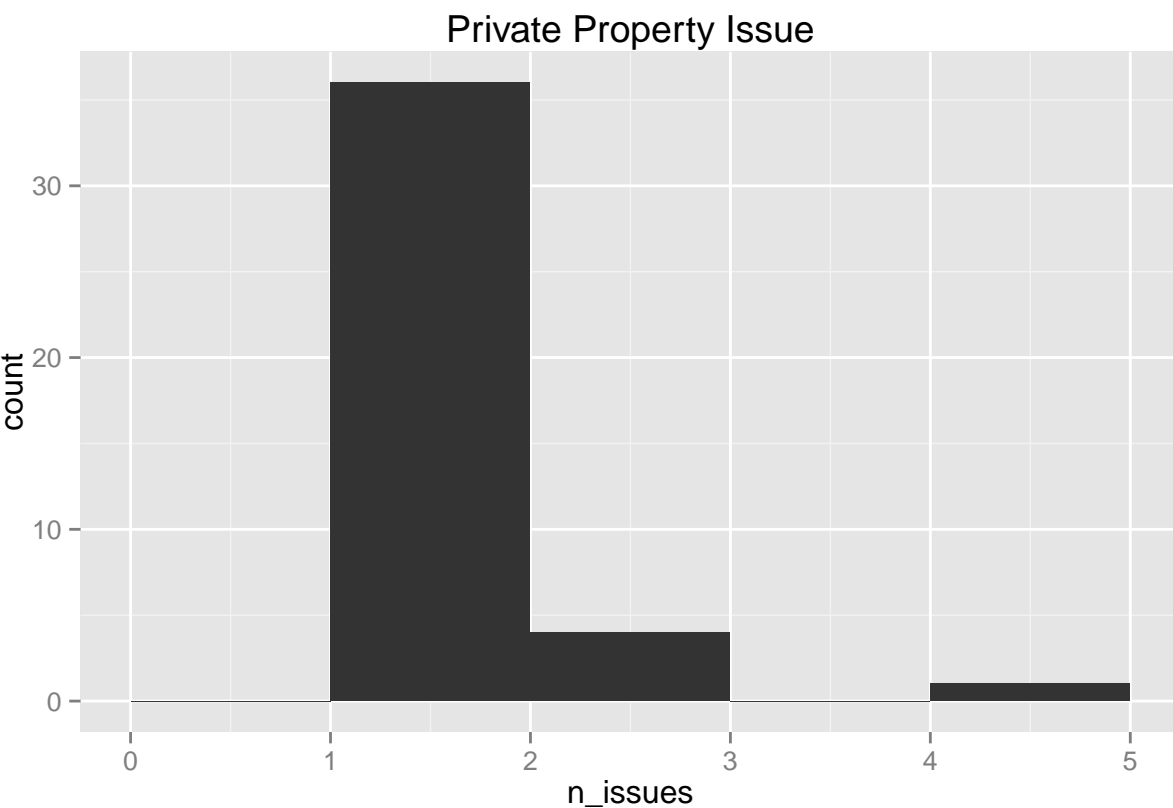
street_name	neighborhood	n_issues	street_length	issues_per_mile	request_type
Sperry Street	Dixwell	5	0.0421906	118.5096945	Potholes
Prospect Avenue	Annex	3	0.0517134	58.0120339	Potholes
James Street	Wooster Square/Mill River	1	0.0243232	41.1129753	Potholes
Barnett Street	Westville	5	0.1385054	36.0996734	Potholes
Pine Rock Avenue	West Rock	3	0.0881221	34.0436788	Potholes
Legion Avenue	Hill	1	0.0332885	30.0404188	Potholes
Hallock Avenue	Long Wharf	1	0.0344343	29.0408458	Potholes
East Shore Parkway	Annex	1	0.0370558	26.9862942	Potholes
Bright Street	Fair Haven	2	0.0828362	24.1440225	Potholes
Lincoln Street	East Rock	1	0.0429930	23.2595975	Potholes
Willow Street	East Rock	24	1.0397909	23.0815637	Potholes
Winthrop Avenue	Edgewood	4	0.1845038	21.6797675	Potholes
Runo Terrace	Fair Haven Heights	1	0.0535262	18.6824482	Potholes
Ferry Street	East Rock	1	0.0540303	18.5081283	Potholes
Arden Street	East Shore	2	0.1206380	16.5785229	Potholes
Concord Street	East Shore	8	0.4973774	16.0843647	Potholes
Dell Drive	Quinnipiac	1	0.0636038	15.7223358	Potholes
Ellsworth Avenue	West River	1	0.0715905	13.9683271	Potholes
Canner Street	Prospect Hill	6	0.4435559	13.5270428	Potholes
Edgewood Avenue	Dwight	9	0.6831305	13.1746433	Potholes
Arch Street	Hill	2	0.1525654	13.1091352	Potholes
Marlin Drive	Westville	1	0.0798312	12.5264235	Potholes
Orange Street	Downtown	7	0.5766699	12.1386608	Potholes
Roydon Road	Beaver Hills	2	0.1686189	11.8610651	Potholes

street_name	neighborhood	n_issues	street_length	issues_per_mile	request_type
Loomis Place	Prospect Hill	1	0.0933225	10.7155245	Potholes
Ramsdell Street	Amity	3	0.2945843	10.1838416	Potholes
Taylor Avenue	Amity	1	0.0997098	10.0291044	Potholes
Winchester Avenue	Dixwell	2	0.2075273	9.6372845	Potholes
Humphrey Street	Fair Haven	1	0.1040214	9.6134040	Potholes
Alden Avenue	Westville	4	0.4243344	9.4265284	Potholes
State Street	Downtown	6	0.6486321	9.2502361	Potholes
Orchard Street	West River	1	0.1082599	9.2370263	Potholes
Whitney Avenue	Prospect Hill	2	0.2216697	9.0224350	Potholes
Englewood Drive	Westville	2	0.2216909	9.0215684	Potholes
Webster Street	Dixwell	5	0.5700412	8.7712960	Potholes
Court Street	Downtown	3	0.3482619	8.6142066	Potholes
Prospect Street	Downtown	2	0.2393937	8.3544383	Potholes
Central Avenue	Westville	4	0.4902698	8.1587732	Potholes
Alston Avenue	Westville	2	0.2456260	8.1424611	Potholes
Connecticut Avenue	Annex	1	0.1252586	7.9834845	Potholes
Willis Street	Newhallville	2	0.2512949	7.9587767	Potholes
Blatchley Avenue	Fair Haven	3	0.3811083	7.8717787	Potholes
Burwell Street	Annex	3	0.3840501	7.8114814	Potholes
Farren Avenue	Annex	1	0.1280419	7.8099446	Potholes
Seneca Road	Amity	2	0.2570471	7.7806760	Potholes
Beers Street	Dwight	1	0.1368874	7.3052720	Potholes
Blake Street	Westville	1	0.1393396	7.1767083	Potholes
Clinton Avenue	Fair Haven	2	0.2820954	7.0897989	Potholes
Ellsworth Avenue	Beaver Hills	3	0.4252091	7.0553523	Potholes
Foxon Street	Fair Haven Heights	1	0.1420720	7.0386827	Potholes
Fairmont Avenue	Annex	2	0.2844030	7.0322743	Potholes
George Street	Downtown	6	0.8539665	7.0260371	Potholes
Hilltop Road	Amity	1	0.1426086	7.0121981	Potholes
Church Street	Downtown	3	0.4395389	6.8253350	Potholes
Knollwood Drive	Westville	2	0.2937009	6.8096491	Potholes
Hillside Avenue	Annex	1	0.1500292	6.6653678	Potholes
Orange Street	East Rock	5	0.7671879	6.5173082	Potholes
Park Street	Downtown	2	0.3078484	6.4967048	Potholes
Gilbert Avenue	West River	3	0.4632152	6.4764718	Potholes
Canner Street	East Rock	4	0.6225430	6.4252585	Potholes
Valley Street	Amity	4	0.6360963	6.2883561	Potholes
Grand Avenue	Downtown	1	0.1613423	6.1980042	Potholes
Edwards Street	East Rock	4	0.6522110	6.1329842	Potholes
Wallace Street	Wooster Square/Mill River	1	0.1633061	6.1234712	Potholes
Douglass Avenue	East Shore	1	0.1639597	6.0990590	Potholes
Beacon Avenue	Annex	1	0.1649036	6.0641489	Potholes
Bradley Street	Downtown	2	0.3305096	6.0512619	Potholes
Winthrop Avenue	Beaver Hills	2	0.3315126	6.0329537	Potholes
Oliver Road	Westville	3	0.4975069	6.0300676	Potholes
Downing Street	Fair Haven	1	0.1697196	5.8920722	Potholes
Townsend Avenue	Annex	2	0.3407540	5.8693360	Potholes
Goodwin Street	Annex	1	0.1753589	5.7025890	Potholes
Blake Street	West Rock	2	0.3511233	5.6960056	Potholes
Cold Spring Street	East Rock	2	0.3557521	5.6218922	Potholes
Parmelee Avenue	West River	2	0.3564732	5.6105193	Potholes
Goffe Street	Dixwell	4	0.7134917	5.6062322	Potholes
Cedar Street	Hill	2	0.3605580	5.5469581	Potholes
Eastern Street	Fair Haven Heights	2	0.3622149	5.5215844	Potholes
Daisy Street	Newhallville	1	0.1874729	5.3341043	Potholes
Howard Avenue	Hill	4	0.7518806	5.3199939	Potholes
Cranston Street	Quinnipiac	2	0.3765051	5.3120131	Potholes
Winchester Avenue	Newhallville	1	0.1883980	5.3079117	Potholes
Whitney Avenue	East Rock	2	0.3779844	5.2912233	Potholes
Olive Street	Downtown	1	0.1956954	5.1099821	Potholes
Chapel Street	West River	1	0.2004394	4.9890383	Potholes
York Street	Downtown	2	0.4029923	4.9628745	Potholes
Elm Street	Edgewood	4	0.8212605	4.8705619	Potholes
Judith Terrace	Annex	1	0.2059384	4.8558213	Potholes

street_name	neighborhood	n_issues	street_length	issues_per_mile	request_type
Springside Avenue	West Rock	2	0.4417680	4.5272629	Potholes
Hemingway Street	Fair Haven Heights	2	0.4424296	4.5204932	Potholes
Greenwich Avenue	Hill	1	0.2219064	4.5064055	Potholes
Raynham Road	East Shore	1	0.2223489	4.4974365	Potholes
Warwick Street	Annex	1	0.2263308	4.4183107	Potholes
Humphrey Street	Wooster Square/Mill River	2	0.4534891	4.4102489	Potholes
1st Street	Hill	1	0.2346230	4.2621573	Potholes
Norton Street	Edgewood	1	0.2352372	4.2510284	Potholes
West Elm Street	Westville	3	0.7095281	4.2281624	Potholes
Hervey Street	East Shore	1	0.2409162	4.1508205	Potholes
Hall Street	East Shore	2	0.4851018	4.1228458	Potholes
Cleveland Road	Westville	2	0.4858063	4.1168669	Potholes
Atwater Street	Fair Haven	1	0.2431367	4.1129127	Potholes
Frederick Street	Amity	1	0.2507044	3.9887614	Potholes
Chester Street	Annex	1	0.2551335	3.9195165	Potholes
Fair Street	Downtown	1	0.2555148	3.9136674	Potholes
Saint Ronan Street	Prospect Hill	1	0.2629210	3.8034246	Potholes
Admiral Street	Dixwell	1	0.2637342	3.7916967	Potholes
Blake Street	Beaver Hills	1	0.2650407	3.7730052	Potholes
Grafton Street	Fair Haven	2	0.5334183	3.7494026	Potholes
Chapel Street	Downtown	4	1.0692090	3.7410833	Potholes
Morse Place	East Shore	1	0.2678499	3.7334339	Potholes
Humphrey Street	East Rock	2	0.5382259	3.7159120	Potholes
Ellsworth Avenue	Edgewood	1	0.2692809	3.7135937	Potholes
Cooper Place	Westville	1	0.2697198	3.7075509	Potholes
Summit Street	Fair Haven Heights	1	0.2704750	3.6972000	Potholes
Pearl Street	East Rock	1	0.2708955	3.6914601	Potholes
South Water Street	Hill	1	0.2730207	3.6627262	Potholes
Howe Street	Dwight	1	0.2791614	3.5821570	Potholes
Chapel Street	Dwight	2	0.5592869	3.5759821	Potholes
Everit Street	East Rock	1	0.2798885	3.5728517	Potholes
Dixwell Avenue	Dixwell	1	0.2801822	3.5691063	Potholes
Woodbridge Avenue	Westville	1	0.2858210	3.4986929	Potholes
Farnham Avenue	West Rock	1	0.2881945	3.4698790	Potholes
Dean Street	East Shore	1	0.2898090	3.4505481	Potholes
Lombard Street	Fair Haven	4	1.1650639	3.4332880	Potholes
Bishop Street	East Rock	2	0.5907038	3.3857919	Potholes
Saint John Street	Wooster Square/Mill River	1	0.2985548	3.3494691	Potholes
Long Wharf Drive	Long Wharf	4	1.2041590	3.3218205	Potholes
Orchard Street	Dixwell	1	0.3026640	3.3039933	Potholes
Wall Street	Downtown	2	0.6197135	3.2272978	Potholes
East Street	Wooster Square/Mill River	1	0.3109830	3.2156098	Potholes
Division Street	Prospect Hill	1	0.3133297	3.1915263	Potholes
Irvington Street	Annex	1	0.3137160	3.1875959	Potholes
Goffe Terrace	Beaver Hills	2	0.6295469	3.1768879	Potholes
Hemlock Road	Westville	1	0.3148510	3.1761054	Potholes
Whalley Avenue	Dwight	2	0.6390170	3.1298074	Potholes
Chapel Street	Wooster Square/Mill River	3	1.0136879	2.9594909	Potholes
Bailey Street	Fair Haven	1	0.3439334	2.9075393	Potholes
Nicoll Street	East Rock	1	0.3493867	2.8621585	Potholes
Derby Avenue	West River	2	0.7036537	2.8423074	Potholes
High Street	Downtown	1	0.3592231	2.7837855	Potholes
Osborn Avenue	Beaver Hills	1	0.3592668	2.7834469	Potholes
Cliff Street	Prospect Hill	1	0.3634294	2.7515658	Potholes
Burr Street	East Shore	2	0.7299805	2.7397994	Potholes
Gando Drive	Quinnipiac	1	0.3689871	2.7101218	Potholes
Meadow View Road	East Shore	1	0.3738438	2.6749141	Potholes
Chatham Street	Fair Haven	2	0.7696219	2.5986786	Potholes
Crescent Street	Beaver Hills	2	0.7721049	2.5903215	Potholes
Ray Road	Westville	1	0.4009101	2.4943248	Potholes
Fountain Street	Westville	3	1.2172971	2.4644763	Potholes
Forest Road	Westville	1	0.4252357	2.3516370	Potholes
Westwood Road	Westville	1	0.4833635	2.0688366	Potholes
Willard Street	Westville	1	0.5263154	1.9000014	Potholes



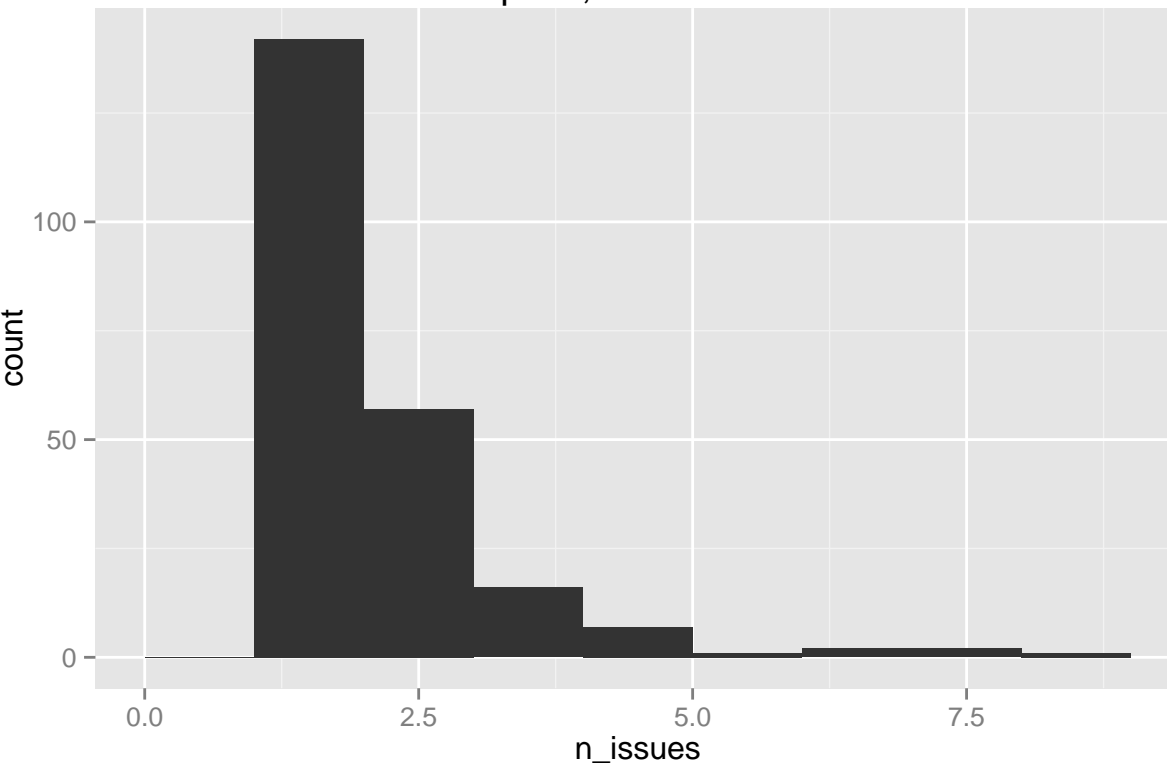
street_name	neighborhood	n_issues	street_length	issues_per_mile	request_type
Glen Haven Road	Quinnipiac	1	0.5271026	1.8971640	Potholes
Thompson Street	Newhallville	1	0.5397572	1.8526847	Potholes
Tower Parkway	Downtown	1	0.5594571	1.7874470	Potholes
Stevenson Road	Westville	1	0.5723197	1.7472751	Potholes
Whalley Avenue	Edgewood	1	0.5833796	1.7141497	Potholes
Davenport Avenue	Hill	1	0.5847153	1.7102340	Potholes
Lexington Avenue	Fair Haven Heights	1	0.5997140	1.6674616	Potholes
Chapel Street	Edgewood	1	0.5999659	1.6667615	Potholes
Lighthouse Road	East Shore	1	0.6076743	1.6456183	Potholes
Temple Street	Downtown	1	0.6225582	1.6062755	Potholes
Congress Avenue	Hill	2	1.2573469	1.5906509	Potholes
Grove Street	Downtown	1	0.6299576	1.5874084	Potholes
East Grand Avenue	Fair Haven Heights	1	0.6438653	1.5531198	Potholes
River Street	Fair Haven	1	0.6485869	1.5418134	Potholes
George Street	West River	1	0.6727236	1.4864947	Potholes
Wintergreen Avenue	West Rock	2	1.3965765	1.4320734	Potholes
Conrad Drive	Westville	1	0.7235530	1.3820688	Potholes
Huntington Street	Prospect Hill	1	0.7780186	1.2853163	Potholes
Grand Avenue	Wooster Square/Mill River	1	0.7896551	1.2663756	Potholes
Front Street	Fair Haven	1	0.8335743	1.1996531	Potholes
Crown Street	Downtown	1	0.8791276	1.1374913	Potholes
Legion Avenue	West River	1	0.9213382	1.0853778	Potholes
Norton Parkway	Beaver Hills	1	0.9471054	1.0558487	Potholes
Sargent Drive	Long Wharf	1	0.9633777	1.0380145	Potholes
Chapel Street	Westville	1	1.0007034	0.9992971	Potholes
Russell Street	Fair Haven Heights	1	1.0493334	0.9529860	Potholes
Fountain Street	Amity	1	1.0550222	0.9478474	Potholes
Peck Street	Fair Haven	1	1.0892966	0.9180236	Potholes
Quinnipiac Avenue	Quinnipiac	1	1.3831448	0.7229901	Potholes
Edgewood Avenue	Edgewood	1	1.5831569	0.6316494	Potholes
Conrad Drive	Hill	1	NA	NA	Potholes
Judith Terrace	Fair Haven Heights	1	NA	NA	Potholes
Pine Rock Avenue	Beaver Hills	1	NA	NA	Potholes
Sea Street	Long Wharf	1	NA	NA	Potholes
Whalley Avenue	Dixwell	2	NA	NA	Potholes



street_name	neighborhood	n_issues	street_length	issues_per_mile	request_type
-------------	--------------	----------	---------------	-----------------	--------------

street_name	neighborhood	n_issues	street_length	issues_per_mile	request_type
Derby Avenue	Westville	1	0.0451954	22.1261604	Private Property Issue
Salem Street	Hill	1	0.0664864	15.0406689	Private Property Issue
Blake Street	Westville	2	0.1393396	14.3534166	Private Property Issue
Young Street	Beaver Hills	1	0.0923668	10.8264041	Private Property Issue
Cave Street	Newhallville	1	0.1085096	9.2157784	Private Property Issue
Valley Street	Westville	1	0.1141193	8.7627594	Private Property Issue
Harding Place	Newhallville	1	0.1355659	7.3764866	Private Property Issue
Hyde Street	East Shore	1	0.1399378	7.1460343	Private Property Issue
Winthrop Avenue	West River	1	0.1448926	6.9016652	Private Property Issue
Lexington Avenue	Fair Haven Heights	4	0.5997140	6.6698465	Private Property Issue
Winthrop Avenue	Edgewood	1	0.1845038	5.4199419	Private Property Issue
4th Street	Hill	1	0.1878715	5.3227859	Private Property Issue
Howard Street	Fair Haven Heights	1	0.2066037	4.8401848	Private Property Issue
Lenox Street	Fair Haven Heights	2	0.4395843	4.5497529	Private Property Issue
Nash Street	East Rock	1	0.2373071	4.2139488	Private Property Issue
Central Avenue	Westville	2	0.4902698	4.0793866	Private Property Issue
Audubon Street	Downtown	1	0.2578558	3.8781371	Private Property Issue
Summit Street	Fair Haven Heights	1	0.2704750	3.6972000	Private Property Issue
Park Street	Downtown	1	0.3078484	3.2483524	Private Property Issue
Townsend Avenue	Annex	1	0.3407540	2.9346680	Private Property Issue
Blake Street	West Rock	1	0.3511233	2.8480028	Private Property Issue
Cedar Street	Hill	1	0.3605580	2.7734790	Private Property Issue
Rock Creek Road	Amity	1	0.3951398	2.5307501	Private Property Issue
Shelton Avenue	Newhallville	1	0.3973607	2.5166052	Private Property Issue
Frank Street	Hill	1	0.4057516	2.4645622	Private Property Issue
Alden Avenue	Westville	1	0.4243344	2.3566321	Private Property Issue
Hall Street	East Shore	1	0.4851018	2.0614229	Private Property Issue
Concord Street	East Shore	1	0.4973774	2.0105456	Private Property Issue
Willow Street	East Rock	2	1.0397909	1.9234636	Private Property Issue
Hazel Street	Newhallville	1	0.5753380	1.7381088	Private Property Issue
Orange Street	Downtown	1	0.5766699	1.7340944	Private Property Issue
State Street	Downtown	1	0.6486321	1.5417060	Private Property Issue
Edgewood Avenue	Dwight	1	0.6831305	1.4638493	Private Property Issue
West Elm Street	Westville	1	0.7095281	1.4093875	Private Property Issue
Chatham Street	Fair Haven	1	0.7696219	1.2993393	Private Property Issue
Townsend Avenue	East Shore	1	0.9019680	1.1086868	Private Property Issue
Chapel Street	Downtown	1	1.0692090	0.9352708	Private Property Issue
Quinnipiac Avenue	Quinnipiac	1	1.3831448	0.7229901	Private Property Issue
Edgewood Avenue	Edgewood	1	1.5831569	0.6316494	Private Property Issue
State Street		1	NA	NA	Private Property Issue

# Public Space, Streets and Drains



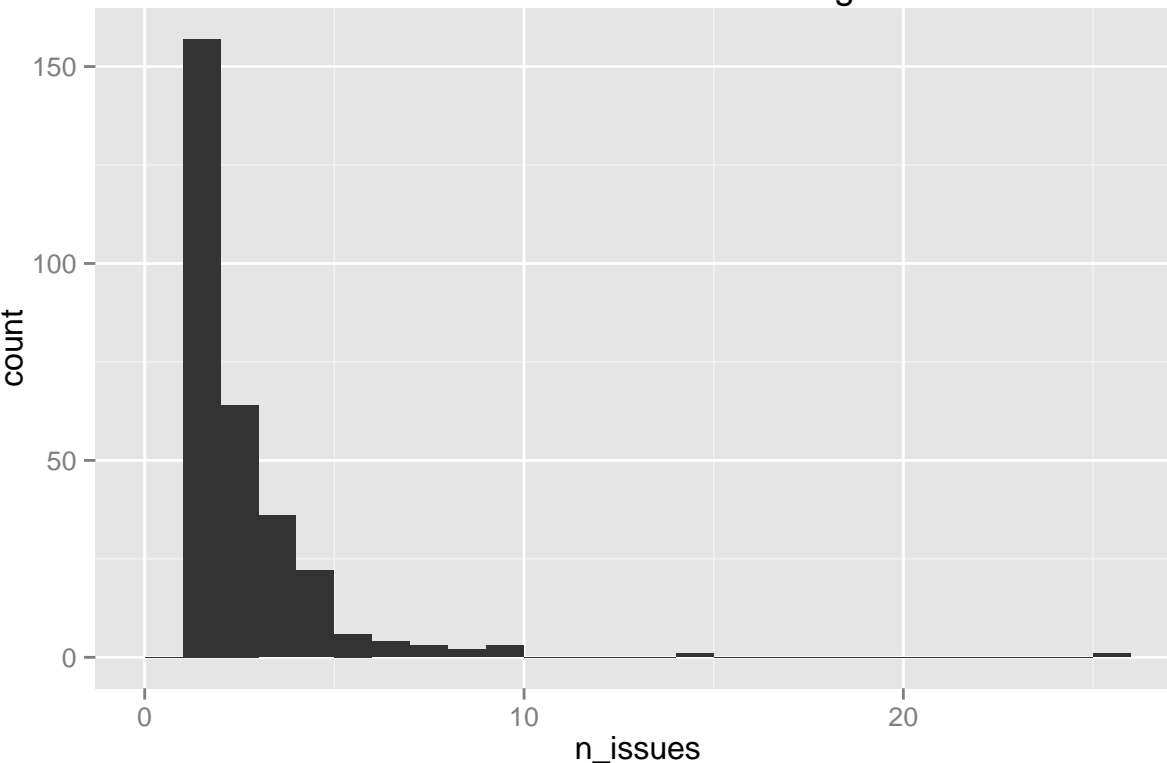
street_name	neighborhood	n_issues	street_length	issues_per_mile	request_type
Emerson Street	Amity	2	0.0346027	57.7989964	Public Space, Streets and Drains
Bradley Street	East Rock	2	0.0382562	52.2791273	Public Space, Streets and Drains
Spring Street	Hill	1	0.0237186	42.1609176	Public Space, Streets and Drains
Emerson Street	Westville	3	0.0744940	40.2716848	Public Space, Streets and Drains
Dayton Street	Amity	1	0.0301614	33.1549230	Public Space, Streets and Drains
Hallock Avenue	Long Wharf	1	0.0344343	29.0408458	Public Space, Streets and Drains
Anthony Drive	East Shore	1	0.0349872	28.5818625	Public Space, Streets and Drains
Roosevelt Street	Quinnipiac	2	0.0770411	25.9601860	Public Space, Streets and Drains
Townsend Street	Dixwell	1	0.0396589	25.2150208	Public Space, Streets and Drains
Clifton Street	Quinnipiac	1	0.0425857	23.4820467	Public Space, Streets and Drains
Goodyear Street	Newhallville	2	0.0872803	22.9146817	Public Space, Streets and Drains
Huntington Road	East Shore	1	0.0451659	22.1406167	Public Space, Streets and Drains
Greenwood Street	West River	2	0.0912420	21.9197282	Public Space, Streets and Drains
Harrison Street	Westville	2	0.0920679	21.7231064	Public Space, Streets and Drains
West Prospect Street	Amity	1	0.0511811	19.5384717	Public Space, Streets and Drains
Runo Terrace	Fair Haven Heights	1	0.0535262	18.6824482	Public Space, Streets and Drains
Eden Street	East Shore	2	0.1097586	18.2218022	Public Space, Streets and Drains
Church Street	Downtown	8	0.4395389	18.2008933	Public Space, Streets and Drains
Whitney Avenue	Prospect Hill	4	0.2216697	18.0448699	Public Space, Streets and Drains
Hawthorne Road	Quinnipiac	1	0.0593300	16.8548911	Public Space, Streets and Drains
Russell Street	Annex	1	0.0595369	16.7962961	Public Space, Streets and Drains
Arden Street	East Shore	2	0.1206380	16.5785229	Public Space, Streets and Drains
Mechanic Street	East Rock	3	0.1973588	15.2007405	Public Space, Streets and Drains
Elizabeth Ann Drive	East Shore	2	0.1353908	14.7720507	Public Space, Streets and Drains
Dixwell Avenue	Newhallville	4	0.2788937	14.3423840	Public Space, Streets and Drains
Foxon Street	Fair Haven Heights	2	0.1420720	14.0773654	Public Space, Streets and Drains
Oakley Street	Annex	2	0.1421289	14.0717328	Public Space, Streets and Drains
Hudson Street	Dixwell	1	0.0710989	14.0649082	Public Space, Streets and Drains
Lander Street	Newhallville	1	0.0732855	13.6452718	Public Space, Streets and Drains
Tyler Street	West River	1	0.0755413	13.2377838	Public Space, Streets and Drains
Mill River Street	Wooster Square/Mill River	1	0.0765550	13.0624998	Public Space, Streets and Drains
Birch Drive	Westville	1	0.0767624	13.0272081	Public Space, Streets and Drains
Tilton Street	Dixwell	2	0.1608027	12.4375987	Public Space, Streets and Drains
Upson Terrace	Annex	1	0.0804239	12.4341172	Public Space, Streets and Drains
Spencer Place	Westville	1	0.0806654	12.3968938	Public Space, Streets and Drains
Day Street	Dwight	1	0.0849743	11.7682695	Public Space, Streets and Drains
Plymouth Street	Hill	2	0.1755070	11.3955575	Public Space, Streets and Drains
Shepard Street	Newhallville	1	0.0877542	11.3954634	Public Space, Streets and Drains
Sherman Avenue	Dwight	2	0.1757774	11.3780285	Public Space, Streets and Drains

street_name	neighborhood	n_issues	street_length	issues_per_mile	request_type
Osborn Avenue	Beaver Hills	4	0.3592668	11.1337877	Public Space, Streets and Drains
Welcome Street	Fair Haven Heights	1	0.0917225	10.9024454	Public Space, Streets and Drains
Cabot Street	Annex	1	0.0918249	10.8902967	Public Space, Streets and Drains
Porter Street	West River	1	0.0951061	10.5145694	Public Space, Streets and Drains
College Street	Hill	1	0.0974500	10.2616725	Public Space, Streets and Drains
Rock Creek Road	Amity	4	0.3951398	10.1230002	Public Space, Streets and Drains
Asylum Street	Hill	1	0.0997058	10.0295081	Public Space, Streets and Drains
Chapel Street	West River	2	0.2004394	9.9780766	Public Space, Streets and Drains
Lloyd Street	Fair Haven	2	0.2019659	9.9026600	Public Space, Streets and Drains
Valley Street	West Rock	2	0.2039795	9.8049055	Public Space, Streets and Drains
Portland Street	Quinnipiac	1	0.1041879	9.5980452	Public Space, Streets and Drains
College Street	Downtown	4	0.4274058	9.3587873	Public Space, Streets and Drains
Doty Place	East Shore	1	0.1078126	9.2753510	Public Space, Streets and Drains
Yale Avenue	Westville	5	0.5402933	9.2542324	Public Space, Streets and Drains
Orchard Street	West River	1	0.1082599	9.2370263	Public Space, Streets and Drains
Dorman Street	Newhallville	2	0.2283221	8.7595552	Public Space, Streets and Drains
Revere Street	Fair Haven Heights	1	0.1153553	8.6688727	Public Space, Streets and Drains
Sherland Avenue	Fair Haven Heights	1	0.1156844	8.6442065	Public Space, Streets and Drains
Brewster Street	Newhallville	2	0.2337633	8.5556613	Public Space, Streets and Drains
Nash Street	East Rock	2	0.2373071	8.4278977	Public Space, Streets and Drains
Dickerman Street	Dixwell	2	0.2394817	8.3513673	Public Space, Streets and Drains
Tolli Terrace	East Shore	1	0.1216162	8.2225875	Public Space, Streets and Drains
Whitney Avenue	East Rock	3	0.3779844	7.9368350	Public Space, Streets and Drains
Davis Street	Amity	1	0.1265928	7.8993427	Public Space, Streets and Drains
Marvel Road	Westville	1	0.1276762	7.8323129	Public Space, Streets and Drains
Orange Street	East Rock	6	0.7671879	7.8207699	Public Space, Streets and Drains
Burwell Street	Annex	3	0.3840501	7.8114814	Public Space, Streets and Drains
Vista Terrace	Westville	1	0.1280661	7.8084654	Public Space, Streets and Drains
Townsend Avenue	East Shore	7	0.9019680	7.7608073	Public Space, Streets and Drains
Shelton Avenue	Newhallville	3	0.3973607	7.5498156	Public Space, Streets and Drains
Ellsworth Avenue	Edgewood	2	0.2692809	7.4271874	Public Space, Streets and Drains
Beers Street	Dwight	1	0.1368874	7.3052720	Public Space, Streets and Drains
Lawncrest Road	Amity	3	0.4109376	7.3003784	Public Space, Streets and Drains
Barnett Street	Westville	1	0.1385054	7.2199347	Public Space, Streets and Drains
Townsend Terrace	East Shore	3	0.4158746	7.2137126	Public Space, Streets and Drains
Quinnipiac Avenue	Fair Haven Heights	4	0.5547728	7.2101593	Public Space, Streets and Drains
Stevens Street	Hill	1	0.1393639	7.1754596	Public Space, Streets and Drains
Howe Street	Dwight	2	0.2791614	7.1643140	Public Space, Streets and Drains
Hyde Street	East Shore	1	0.1399378	7.1460343	Public Space, Streets and Drains
Dixwell Avenue	Dixwell	2	0.2801822	7.1382126	Public Space, Streets and Drains
Clinton Avenue	Fair Haven	2	0.2820954	7.0897989	Public Space, Streets and Drains
George Street	Downtown	6	0.8539665	7.0260371	Public Space, Streets and Drains
Hilltop Road	Amity	1	0.1426086	7.0121981	Public Space, Streets and Drains
Woodbridge Avenue	Westville	2	0.2858210	6.9973858	Public Space, Streets and Drains
Winthrop Avenue	West River	1	0.1448926	6.9016652	Public Space, Streets and Drains
Read Street	Newhallville	3	0.4366729	6.8701302	Public Space, Streets and Drains
Liberty Street	Hill	1	0.1466821	6.8174666	Public Space, Streets and Drains
Ramsdell Street	Amity	2	0.2945843	6.7892277	Public Space, Streets and Drains
Marvelwood Drive	Westville	2	0.3018278	6.6262948	Public Space, Streets and Drains
Arch Street	Hill	1	0.1525654	6.5545676	Public Space, Streets and Drains
Chapel Street	Downtown	7	1.0692090	6.5468958	Public Space, Streets and Drains
Colony Road	Beaver Hills	2	0.3082192	6.4888881	Public Space, Streets and Drains
Lilac Street	Newhallville	2	0.3101706	6.4480639	Public Space, Streets and Drains
East Street	Wooster Square/Mill River	2	0.3109830	6.4312195	Public Space, Streets and Drains
Dewitt Street	Hill	1	0.1568889	6.3739391	Public Space, Streets and Drains
Hemlock Road	Westville	2	0.3148510	6.3522107	Public Space, Streets and Drains
Bellevue Road	Beaver Hills	2	0.3176761	6.2957204	Public Space, Streets and Drains
State Street	East Rock	2	0.3186086	6.2772941	Public Space, Streets and Drains
Kingswood Drive	Fair Haven Heights	1	0.1600969	6.2462153	Public Space, Streets and Drains
Stimson Road	Beaver Hills	1	0.1601223	6.2452275	Public Space, Streets and Drains
Milton Street	Annex	1	0.1617583	6.1820647	Public Space, Streets and Drains
Lincoln Street	Downtown	1	0.1644848	6.0795878	Public Space, Streets and Drains
Concord Street	East Shore	3	0.4973774	6.0316368	Public Space, Streets and Drains
Hamilton Street	Wooster Square/Mill River	1	0.1671504	5.9826346	Public Space, Streets and Drains

street_name	neighborhood	n_issues	street_length	issues_per_mile	request_type
Sherman Avenue	West River	1	0.1714407	5.8329197	Public Space, Streets and Drains
Hallock Avenue	Hill	1	0.1719505	5.8156260	Public Space, Streets and Drains
Bailey Street	Fair Haven	2	0.3439334	5.8150787	Public Space, Streets and Drains
Terrace Street	Annex	1	0.1756267	5.6938952	Public Space, Streets and Drains
Tuttle Street	East Shore	1	0.1772491	5.6417768	Public Space, Streets and Drains
Eastern Street	Fair Haven Heights	2	0.3622149	5.5215844	Public Space, Streets and Drains
Whalley Avenue	Westville	3	0.5515371	5.4393437	Public Space, Streets and Drains
Winthrop Avenue	Edgewood	1	0.1845038	5.4199419	Public Space, Streets and Drains
Filmore Street	Fair Haven	1	0.1878707	5.3228112	Public Space, Streets and Drains
Webster Street	Dixwell	3	0.5700412	5.2627776	Public Space, Streets and Drains
Blatchley Avenue	Fair Haven	2	0.3811083	5.2478524	Public Space, Streets and Drains
West Hazel Street	Newhallville	1	0.1914355	5.2236928	Public Space, Streets and Drains
Orange Street	Downtown	3	0.5766699	5.2022832	Public Space, Streets and Drains
West Rock Avenue	Westville	2	0.4035379	4.9561640	Public Space, Streets and Drains
Orchard Street	Dwight	1	0.2057226	4.8609135	Public Space, Streets and Drains
Judith Terrace	Annex	1	0.2059384	4.8558213	Public Space, Streets and Drains
Pendleton Street	Edgewood	1	0.2065789	4.8407662	Public Space, Streets and Drains
Winchester Avenue	Prospect Hill	1	0.2070795	4.8290643	Public Space, Streets and Drains
Winchester Avenue	Dixwell	1	0.2075273	4.8186422	Public Space, Streets and Drains
Monroe Street	Fair Haven	1	0.2076276	4.8163157	Public Space, Streets and Drains
Union Avenue	Long Wharf	1	0.2096616	4.7695907	Public Space, Streets and Drains
Alden Avenue	Westville	2	0.4243344	4.7132642	Public Space, Streets and Drains
State Street	Downtown	3	0.6486321	4.6251180	Public Space, Streets and Drains
Hemingway Street	Fair Haven Heights	2	0.4424296	4.5204932	Public Space, Streets and Drains
Mountain Road	Amity	1	0.2216511	4.5115946	Public Space, Streets and Drains
Greenwich Avenue	Hill	1	0.2219064	4.5064055	Public Space, Streets and Drains
County Street	Dixwell	1	0.2289977	4.3668554	Public Space, Streets and Drains
Beverly Road	Amity	1	0.2312253	4.3247859	Public Space, Streets and Drains
William Street	Wooster Square/Mill River	1	0.2332586	4.2870879	Public Space, Streets and Drains
Irving Street	West River	1	0.2368298	4.2224418	Public Space, Streets and Drains
Stanley Street	Edgewood	1	0.2378528	4.2042815	Public Space, Streets and Drains
Hervey Street	East Shore	1	0.2409162	4.1508205	Public Space, Streets and Drains
Atwater Street	Fair Haven	1	0.2431367	4.1129127	Public Space, Streets and Drains
Central Avenue	Westville	2	0.4902698	4.0793866	Public Space, Streets and Drains
Kneeland Road	East Shore	1	0.2473367	4.0430721	Public Space, Streets and Drains
Oliver Road	Westville	2	0.4975069	4.0200450	Public Space, Streets and Drains
East Rock Road	Prospect Hill	2	0.5000661	3.9994715	Public Space, Streets and Drains
Ogden Street	Prospect Hill	2	0.5026422	3.9789732	Public Space, Streets and Drains
George Street	Dwight	1	0.2555403	3.9132773	Public Space, Streets and Drains
Newhall Street	Newhallville	1	0.2573993	3.8850143	Public Space, Streets and Drains
Division Street	Newhallville	2	0.5201737	3.8448693	Public Space, Streets and Drains
Truman Street	Hill	1	0.2601054	3.8445949	Public Space, Streets and Drains
Fountain Street	Amity	4	1.0550222	3.7913894	Public Space, Streets and Drains
Pond Street	Newhallville	1	0.2664687	3.7527860	Public Space, Streets and Drains
Morse Place	East Shore	1	0.2678499	3.7334339	Public Space, Streets and Drains
Pearl Street	East Rock	1	0.2708955	3.6914601	Public Space, Streets and Drains
Pope Street	East Shore	1	0.2720676	3.6755567	Public Space, Streets and Drains
Ivy Street	Newhallville	2	0.5532220	3.6151850	Public Space, Streets and Drains
Ferry Street	Fair Haven	2	0.5579110	3.5848009	Public Space, Streets and Drains
Everit Street	East Rock	1	0.2798885	3.5728517	Public Space, Streets and Drains
Whittier Road	Westville	1	0.2876263	3.4767340	Public Space, Streets and Drains
Dean Street	East Shore	1	0.2898090	3.4505481	Public Space, Streets and Drains
Crown Street	Downtown	3	0.8791276	3.4124739	Public Space, Streets and Drains
Knollwood Drive	Westville	1	0.2937009	3.4048246	Public Space, Streets and Drains
Chapel Street	Fair Haven	3	0.8931023	3.3590778	Public Space, Streets and Drains
Park Street	Downtown	1	0.3078484	3.2483524	Public Space, Streets and Drains
Wall Street	Downtown	2	0.6197135	3.2272978	Public Space, Streets and Drains
Temple Street	Downtown	2	0.6225582	3.2125510	Public Space, Streets and Drains
Valley Street	Amity	2	0.6360963	3.1441780	Public Space, Streets and Drains
Poplar Street	Fair Haven	1	0.3208611	3.1166137	Public Space, Streets and Drains
Myron Street	East Shore	1	0.3229276	3.0966697	Public Space, Streets and Drains
Bradley Street	Downtown	1	0.3305096	3.0256310	Public Space, Streets and Drains
Winthrop Avenue	Beaver Hills	1	0.3315126	3.0164769	Public Space, Streets and Drains
Carlisle Street	Hill	1	0.3322039	3.0101992	Public Space, Streets and Drains

street_name	neighborhood	n_issues	street_length	issues_per_mile	request_type
Dwight Street	Dwight	1	0.3353290	2.9821459	Public Space, Streets and Drains
Judson Avenue	West River	1	0.3439035	2.9077920	Public Space, Streets and Drains
Nicoll Street	East Rock	1	0.3493867	2.8621585	Public Space, Streets and Drains
State Street	Wooster Square/Mill River	1	0.3524380	2.8373787	Public Space, Streets and Drains
Highland Street	Prospect Hill	2	0.7115617	2.8107188	Public Space, Streets and Drains
High Street	Downtown	1	0.3592231	2.7837855	Public Space, Streets and Drains
Bristol Street	Dixwell	1	0.3610569	2.7696463	Public Space, Streets and Drains
Elm Street	Dwight	2	0.7384336	2.7084356	Public Space, Streets and Drains
Foxon Hill Road	Quinnipiac	1	0.3707466	2.6972601	Public Space, Streets and Drains
Howard Avenue	Hill	2	0.7518806	2.6599970	Public Space, Streets and Drains
Prospect Street	Prospect Hill	1	0.3842830	2.6022488	Public Space, Streets and Drains
Huntington Street	Newhallville	1	0.3980714	2.5121123	Public Space, Streets and Drains
Ray Road	Westville	1	0.4009101	2.4943248	Public Space, Streets and Drains
Middletown Avenue	Fair Haven	1	0.4019779	2.4876990	Public Space, Streets and Drains
York Street	Downtown	1	0.4029923	2.4814372	Public Space, Streets and Drains
Front Street	Fair Haven	2	0.8335743	2.3993062	Public Space, Streets and Drains
Sachem Street	Downtown	1	0.4251019	2.3523773	Public Space, Streets and Drains
Ellsworth Avenue	Beaver Hills	1	0.4252091	2.3517841	Public Space, Streets and Drains
State Street	Fair Haven	1	0.4260978	2.3468792	Public Space, Streets and Drains
Woolsey Street	Fair Haven	1	0.4261201	2.3467564	Public Space, Streets and Drains
Grand Avenue	Fair Haven	3	1.3560422	2.2123205	Public Space, Streets and Drains
Gilbert Avenue	West River	1	0.4632152	2.1588239	Public Space, Streets and Drains
Hall Street	East Shore	1	0.4851018	2.0614229	Public Space, Streets and Drains
Cleveland Road	Westville	1	0.4858063	2.0584335	Public Space, Streets and Drains
Cottage Street	East Rock	1	0.4867059	2.0546288	Public Space, Streets and Drains
Livingston Street	East Rock	1	0.5061122	1.9758464	Public Space, Streets and Drains
Linden Street	East Rock	1	0.5086579	1.9659581	Public Space, Streets and Drains
Russell Street	Fair Haven Heights	2	1.0493334	1.9059720	Public Space, Streets and Drains
Grafton Street	Fair Haven	1	0.5334183	1.8747013	Public Space, Streets and Drains
Trumbull Street	Downtown	1	0.5370371	1.8620687	Public Space, Streets and Drains
Tower Parkway	Downtown	1	0.5594571	1.7874470	Public Space, Streets and Drains
Weybosset Street	Quinnipiac	1	0.5705584	1.7526690	Public Space, Streets and Drains
Sylvan Avenue	Hill	1	0.5747179	1.7399840	Public Space, Streets and Drains
Hazel Street	Newhallville	1	0.5753380	1.7381088	Public Space, Streets and Drains
Woodward Avenue	East Shore	1	0.5838340	1.7128157	Public Space, Streets and Drains
Davenport Avenue	Hill	1	0.5847153	1.7102340	Public Space, Streets and Drains
Fountain Street	Westville	2	1.2172971	1.6429842	Public Space, Streets and Drains
Goffe Terrace	Beaver Hills	1	0.6295469	1.5884439	Public Space, Streets and Drains
Henry Street	Dixwell	1	0.6402459	1.5618998	Public Space, Streets and Drains
East Grand Avenue	Fair Haven Heights	1	0.6438653	1.5531198	Public Space, Streets and Drains
Maple Street	Edgewood	1	0.6464157	1.5469922	Public Space, Streets and Drains
River Street	Fair Haven	1	0.6485869	1.5418134	Public Space, Streets and Drains
Edwards Street	East Rock	1	0.6522110	1.5332461	Public Space, Streets and Drains
George Street	West River	1	0.6727236	1.4864947	Public Space, Streets and Drains
Wolcott Street	Fair Haven	1	0.6762547	1.4787329	Public Space, Streets and Drains
Saltonstall Avenue	Fair Haven	1	0.6818528	1.4665922	Public Space, Streets and Drains
Edgewood Avenue	Dwight	1	0.6831305	1.4638493	Public Space, Streets and Drains
Goffe Street	Dixwell	1	0.7134917	1.4015580	Public Space, Streets and Drains
Chatham Street	Fair Haven	1	0.7696219	1.2993393	Public Space, Streets and Drains
Clifton Street	Fair Haven Heights	1	0.7734665	1.2928809	Public Space, Streets and Drains
Edgewood Avenue	Edgewood	2	1.5831569	1.2632987	Public Space, Streets and Drains
Elm Street	Edgewood	1	0.8212605	1.2176405	Public Space, Streets and Drains
Elm Street	Downtown	1	0.8568449	1.1670723	Public Space, Streets and Drains
Pine Street	Fair Haven	1	0.8963490	1.1156369	Public Space, Streets and Drains
Exchange Street	Fair Haven	1	0.9840836	1.0161738	Public Space, Streets and Drains
Chapel Street	Wooster Square/Mill River	1	1.0136879	0.9864970	Public Space, Streets and Drains
Lombard Street	Fair Haven	1	1.1650639	0.8583220	Public Space, Streets and Drains
Quinnipiac Avenue	Quinnipiac	1	1.3831448	0.7229901	Public Space, Streets and Drains
Middletown Avenue	Quinnipiac	1	1.6784178	0.5957992	Public Space, Streets and Drains
Crescent Street	Newhallville	1	NA	NA	Public Space, Streets and Drains
Sea Street	Long Wharf	1	NA	NA	Public Space, Streets and Drains

# Sidewalks and Curb damage



street_name	neighborhood	n_issues	street_length	issues_per_mile	request_type
Dayton Street	Amity	4	0.0301614	132.6196919	Sidewalks and Curb damage
Anthony Drive	East Shore	4	0.0349872	114.3274502	Sidewalks and Curb damage
Academy Street	Wooster Square/Mill River	4	0.0387836	103.1364649	Sidewalks and Curb damage
Olive Street	Wooster Square/Mill River	2	0.0236420	84.5953489	Sidewalks and Curb damage
Whittlesey Avenue	Beaver Hills	6	0.1033689	58.0445278	Sidewalks and Curb damage
Church Street	Hill	1	0.0185821	53.8151346	Sidewalks and Curb damage
Pardee Street	Annex	4	0.0757384	52.8133833	Sidewalks and Curb damage
Stewart Street	East Shore	3	0.0608551	49.2974337	Sidewalks and Curb damage
Salem Street	Hill	3	0.0664864	45.1220066	Sidewalks and Curb damage
Spring Street	Hill	1	0.0237186	42.1609176	Sidewalks and Curb damage
West Prospect Street	Amity	2	0.0511811	39.0769433	Sidewalks and Curb damage
Lewis Street	Fair Haven	1	0.0293926	34.0221347	Sidewalks and Curb damage
Colonial Place	Westville	1	0.0299713	33.3652967	Sidewalks and Curb damage
Woodland Street	Dixwell	4	0.1331103	30.0502741	Sidewalks and Curb damage
Ellsworth Avenue	West River	2	0.0715905	27.9366542	Sidewalks and Curb damage
Lafayette Street	Hill	3	0.1112534	26.9654762	Sidewalks and Curb damage
Bradley Street	East Rock	1	0.0382562	26.1395637	Sidewalks and Curb damage
Huntington Avenue	Annex	3	0.1180665	25.4094010	Sidewalks and Curb damage
Bellevue Road	Beaver Hills	8	0.3176761	25.1828817	Sidewalks and Curb damage
Clinton Avenue	Fair Haven	7	0.2820954	24.8142962	Sidewalks and Curb damage
Hopkins Drive	East Shore	1	0.0405178	24.6804913	Sidewalks and Curb damage
Roydon Road	Beaver Hills	4	0.1686189	23.7221303	Sidewalks and Curb damage
Sperry Street	Dixwell	1	0.0421906	23.7019389	Sidewalks and Curb damage
Nelson Street	East Shore	3	0.1281936	23.4021057	Sidewalks and Curb damage
Chapel Street	Downtown	25	1.0692090	23.3817709	Sidewalks and Curb damage
Huntington Road	East Shore	1	0.0451659	22.1406167	Sidewalks and Curb damage
Wright Avenue	Amity	4	0.1820279	21.9746541	Sidewalks and Curb damage
Harrison Street	Westville	2	0.0920679	21.7231064	Sidewalks and Curb damage
Barnett Street	Westville	3	0.1385054	21.6598040	Sidewalks and Curb damage
Hyde Street	East Shore	3	0.1399378	21.4381030	Sidewalks and Curb damage
Ellsworth Avenue	Beaver Hills	9	0.4252091	21.1660570	Sidewalks and Curb damage
Elaine Terrace	Annex	2	0.0973232	20.5500807	Sidewalks and Curb damage
Orange Street	East Rock	14	0.7671879	18.2484630	Sidewalks and Curb damage
Morris Cove Road	East Shore	1	0.0550963	18.1500481	Sidewalks and Curb damage
University Place	Dwight	2	0.1104890	18.1013570	Sidewalks and Curb damage
Palmieri Avenue	Quinnipiac	2	0.1117958	17.8897583	Sidewalks and Curb damage
Whitney Avenue	Downtown	3	0.1703607	17.6096904	Sidewalks and Curb damage
East Pearl Street	Fair Haven	3	0.1705197	17.5932711	Sidewalks and Curb damage
Florence Avenue	East Shore	3	0.1747578	17.1666110	Sidewalks and Curb damage

street_name	neighborhood	n_issues	street_length	issues_per_mile	request_type
Terrace Street	Annex	3	0.1756267	17.0816855	Sidewalks and Curb damage
Ocean View Street	East Shore	2	0.1174109	17.0341898	Sidewalks and Curb damage
Edwards Street	Downtown	1	0.0590633	16.9309892	Sidewalks and Curb damage
Byron Place	Westville	2	0.1203152	16.6230093	Sidewalks and Curb damage
Mansion Street	East Shore	1	0.0602345	16.6017843	Sidewalks and Curb damage
Brownell Street	Edgewood	3	0.1814070	16.5374024	Sidewalks and Curb damage
Girard Avenue	East Shore	6	0.3667646	16.3592651	Sidewalks and Curb damage
Alston Avenue	Westville	4	0.2456260	16.2849222	Sidewalks and Curb damage
Winthrop Avenue	Edgewood	3	0.1845038	16.2598256	Sidewalks and Curb damage
Park Street	Downtown	5	0.3078484	16.2417619	Sidewalks and Curb damage
Kneeland Road	East Shore	4	0.2473367	16.1722886	Sidewalks and Curb damage
Vista Terrace	Westville	2	0.1280661	15.6169308	Sidewalks and Curb damage
Chestnut Street	Wooster Square/Mill River	1	0.0645434	15.4934467	Sidewalks and Curb damage
Pond Street	Newhallville	4	0.2664687	15.0111439	Sidewalks and Curb damage
West Rock Avenue	Westville	6	0.4035379	14.8684919	Sidewalks and Curb damage
Lowin Avenue	Westville	1	0.0683579	14.6288860	Sidewalks and Curb damage
Edgehill Road	Prospect Hill	2	0.1378383	14.5097523	Sidewalks and Curb damage
Everit Street	East Rock	4	0.2798885	14.2914069	Sidewalks and Curb damage
Hudson Street	Dixwell	1	0.0710989	14.0649082	Sidewalks and Curb damage
Gold Street	Hill	1	0.0714483	13.9961294	Sidewalks and Curb damage
Orange Street	Downtown	8	0.5766699	13.8727552	Sidewalks and Curb damage
Beecher Place	East Shore	2	0.1448896	13.8036113	Sidewalks and Curb damage
Englewood Drive	Westville	3	0.2216909	13.5323526	Sidewalks and Curb damage
Greenwich Avenue	Hill	3	0.2219064	13.5192165	Sidewalks and Curb damage
Emerson Street	Westville	1	0.0744940	13.4238949	Sidewalks and Curb damage
Rowe Street	Fair Haven	2	0.1500757	13.3266110	Sidewalks and Curb damage
Tyler Street	West River	1	0.0755413	13.2377838	Sidewalks and Curb damage
Mill River Street	Wooster Square/Mill River	1	0.0765550	13.0624998	Sidewalks and Curb damage
Anthony Street	Amity	2	0.1532072	13.0542180	Sidewalks and Curb damage
Birch Drive	Westville	1	0.0767624	13.0272081	Sidewalks and Curb damage
Fountain Terrace	Westville	2	0.1580052	12.6578137	Sidewalks and Curb damage
Spencer Place	Westville	1	0.0806654	12.3968938	Sidewalks and Curb damage
Hall Street	East Shore	6	0.4851018	12.3685373	Sidewalks and Curb damage
South Orange Street	Hill	1	0.0818041	12.2243243	Sidewalks and Curb damage
Sylvan Avenue	Hill	7	0.5747179	12.1798879	Sidewalks and Curb damage
Bright Street	Fair Haven	1	0.0828362	12.0720112	Sidewalks and Curb damage
Main Street	Fair Haven	1	0.0829057	12.0618930	Sidewalks and Curb damage
Hamilton Street	Wooster Square/Mill River	2	0.1671504	11.9652692	Sidewalks and Curb damage
Townsend Avenue	Annex	4	0.3407540	11.7386721	Sidewalks and Curb damage
Pleasant Street	East Rock	1	0.0862263	11.5973877	Sidewalks and Curb damage
Sherman Avenue	Dwight	2	0.1757774	11.3780285	Sidewalks and Curb damage
Church Street	Downtown	5	0.4395389	11.3755583	Sidewalks and Curb damage
Fiore Street	Quinnipiac	1	0.0896859	11.1500213	Sidewalks and Curb damage
John Williamson Drive	Fair Haven	1	0.0897477	11.1423432	Sidewalks and Curb damage
Rock Hill Road	Fair Haven Heights	1	0.0901047	11.0981986	Sidewalks and Curb damage
South Water Street	Hill	3	0.2730207	10.9881785	Sidewalks and Curb damage
Elm Street	Edgewood	9	0.8212605	10.9587643	Sidewalks and Curb damage
Welcome Street	Fair Haven Heights	1	0.0917225	10.9024454	Sidewalks and Curb damage
Young Street	Beaver Hills	1	0.0923668	10.8264041	Sidewalks and Curb damage
James Street	Fair Haven	4	0.3708896	10.7848817	Sidewalks and Curb damage
Loomis Place	Prospect Hill	1	0.0933225	10.7155245	Sidewalks and Curb damage
Fairmont Avenue	Annex	3	0.2844030	10.5484114	Sidewalks and Curb damage
Porter Street	West River	1	0.0951061	10.5145694	Sidewalks and Curb damage
Austin Street	West Rock	1	0.0969879	10.3105689	Sidewalks and Curb damage
Mechanic Street	East Rock	2	0.1973588	10.1338270	Sidewalks and Curb damage
6th Street	Hill	1	0.0987077	10.1309266	Sidewalks and Curb damage
Shelton Avenue	Newhallville	4	0.3973607	10.0664208	Sidewalks and Curb damage
Concord Street	East Shore	5	0.4973774	10.0527279	Sidewalks and Curb damage
Asylum Street	Hill	1	0.0997058	10.0295081	Sidewalks and Curb damage
Townsend Avenue	East Shore	9	0.9019680	9.9781808	Sidewalks and Curb damage
Hobart Street	Edgewood	2	0.2008622	9.9570775	Sidewalks and Curb damage
Lloyd Street	Fair Haven	2	0.2019659	9.9026600	Sidewalks and Curb damage
Roger White Drive	Beaver Hills	3	0.3109555	9.6476841	Sidewalks and Curb damage
Center Street	Downtown	1	0.1046627	9.5545017	Sidewalks and Curb damage

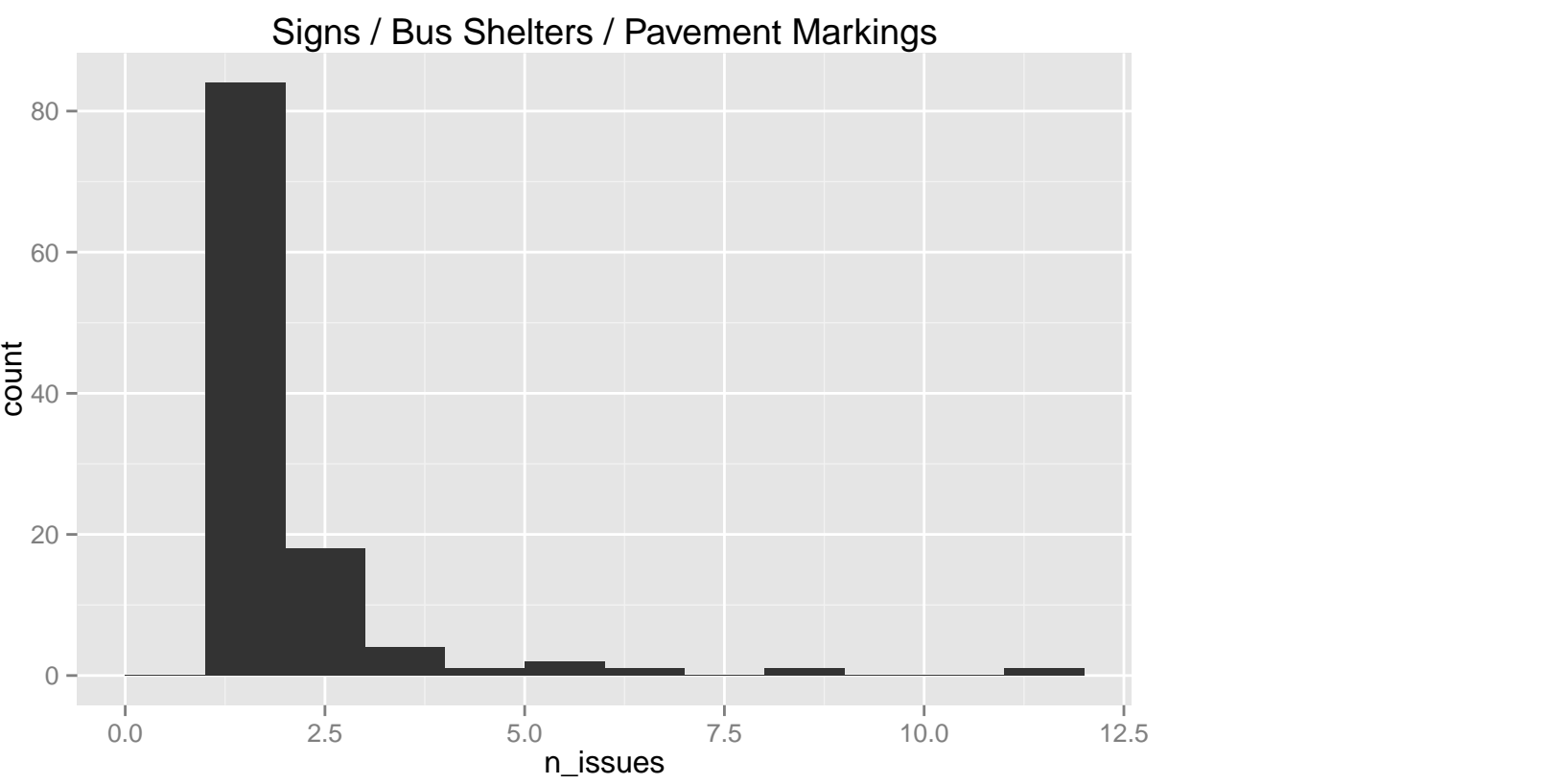


street_name	neighborhood	n_issues	street_length	issues_per_mile	request_type
Earl Street	Amity	1	0.1072484	9.3241460	Sidewalks and Curb damage
Woodward Avenue	Annex	4	0.4303357	9.2950680	Sidewalks and Curb damage
Doty Place	East Shore	1	0.1078126	9.2753510	Sidewalks and Curb damage
Orchard Street	West River	1	0.1082599	9.2370263	Sidewalks and Curb damage
Upton Terrace	East Shore	4	0.4403664	9.0833450	Sidewalks and Curb damage
Dover Street	Fair Haven	3	0.3421907	8.7670416	Sidewalks and Curb damage
Sherland Avenue	Fair Haven Heights	1	0.1156844	8.6442065	Sidewalks and Curb damage
Long Hill Terrace	Westville	1	0.1158467	8.6320957	Sidewalks and Curb damage
Tuttle Drive	East Shore	2	0.2358752	8.4790600	Sidewalks and Curb damage
Sheldon Terrace	Prospect Hill	1	0.1184801	8.4402347	Sidewalks and Curb damage
Eastern Street	Fair Haven Heights	3	0.3622149	8.2823766	Sidewalks and Curb damage
Cleveland Road	Westville	4	0.4858063	8.2337339	Sidewalks and Curb damage
Wooster Street	Wooster Square/Mill River	4	0.4859004	8.2321399	Sidewalks and Curb damage
Atwater Street	Fair Haven	2	0.2431367	8.2258254	Sidewalks and Curb damage
Central Avenue	Westville	4	0.4902698	8.1587732	Sidewalks and Curb damage
Clarendon Street	Annex	1	0.1227949	8.1436622	Sidewalks and Curb damage
Elliot Street	Hill	1	0.1242936	8.0454694	Sidewalks and Curb damage
Thorn Street	Hill	1	0.1245535	8.0286767	Sidewalks and Curb damage
Frederick Street	Amity	2	0.2507044	7.9775227	Sidewalks and Curb damage
Diamond Street	Beaver Hills	3	0.3817897	7.8577284	Sidewalks and Curb damage
Marvel Road	Westville	1	0.1276762	7.8323129	Sidewalks and Curb damage
Farren Avenue	Annex	1	0.1280419	7.8099446	Sidewalks and Curb damage
Prospect Street	Prospect Hill	3	0.3842830	7.8067464	Sidewalks and Curb damage
Newhall Street	Newhallville	2	0.2573993	7.7700287	Sidewalks and Curb damage
Audubon Street	Downtown	2	0.2578558	7.7562743	Sidewalks and Curb damage
Alfred Street	East Shore	1	0.1322927	7.5589978	Sidewalks and Curb damage
York Street	Downtown	3	0.4029923	7.4443117	Sidewalks and Curb damage
Summit Street	Fair Haven Heights	2	0.2704750	7.3944000	Sidewalks and Curb damage
Elizabeth Ann Drive	East Shore	1	0.1353908	7.3860253	Sidewalks and Curb damage
Harding Place	Newhallville	1	0.1355659	7.3764866	Sidewalks and Curb damage
Adeline Street	Hill	2	0.2741505	7.2952626	Sidewalks and Curb damage
Stevens Street	Hill	1	0.1393639	7.1754596	Sidewalks and Curb damage
Dixwell Avenue	Dixwell	2	0.2801822	7.1382126	Sidewalks and Curb damage
Mumford Road	Westville	1	0.1409902	7.0926903	Sidewalks and Curb damage
Alden Avenue	Westville	3	0.4243344	7.0698963	Sidewalks and Curb damage
Woodbridge Avenue	Westville	2	0.2858210	6.9973858	Sidewalks and Curb damage
Butler Street	Newhallville	1	0.1445040	6.9202230	Sidewalks and Curb damage
Winthrop Avenue	West River	1	0.1448926	6.9016652	Sidewalks and Curb damage
Ramsdell Street	Amity	2	0.2945843	6.7892277	Sidewalks and Curb damage
Whalley Avenue	Beaver Hills	3	0.4593522	6.5309371	Sidewalks and Curb damage
Colony Road	Beaver Hills	2	0.3082192	6.4888881	Sidewalks and Curb damage
Hubinger Street	Edgewood	1	0.1560082	6.4099175	Sidewalks and Curb damage
State Street	East Rock	2	0.3186086	6.2772941	Sidewalks and Curb damage
Victory Drive	Amity	1	0.1596160	6.2650344	Sidewalks and Curb damage
Stimson Road	Beaver Hills	1	0.1601223	6.2452275	Sidewalks and Curb damage
Grand Avenue	Downtown	1	0.1613423	6.1980042	Sidewalks and Curb damage
Avon Street	East Rock	2	0.3236677	6.1791765	Sidewalks and Curb damage
State Street	Downtown	4	0.6486321	6.1668241	Sidewalks and Curb damage
Ford Street	Newhallville	1	0.1625887	6.1504904	Sidewalks and Curb damage
Laurel Road	Westville	1	0.1630568	6.1328327	Sidewalks and Curb damage
Wallace Street	Wooster Square/Mill River	1	0.1633061	6.1234712	Sidewalks and Curb damage
Douglass Avenue	East Shore	1	0.1639597	6.0990590	Sidewalks and Curb damage
Beacon Avenue	Annex	1	0.1649036	6.0641489	Sidewalks and Curb damage
East Rock Road	Prospect Hill	3	0.5000661	5.9992073	Sidewalks and Curb damage
Dwight Street	Dwight	2	0.3353290	5.9642919	Sidewalks and Curb damage
Linden Street	East Rock	3	0.5086579	5.8978742	Sidewalks and Curb damage
Downing Street	Fair Haven	1	0.1697196	5.8920722	Sidewalks and Curb damage
George Street	Downtown	5	0.8539665	5.8550309	Sidewalks and Curb damage
Sherman Avenue	West River	1	0.1714407	5.8329197	Sidewalks and Curb damage
Nicoll Street	East Rock	2	0.3493867	5.7243171	Sidewalks and Curb damage
Crown Street	Downtown	5	0.8791276	5.6874565	Sidewalks and Curb damage
State Street	Wooster Square/Mill River	2	0.3524380	5.6747574	Sidewalks and Curb damage
Eld Street	Downtown	1	0.1776704	5.6284003	Sidewalks and Curb damage
Cold Spring Street	East Rock	2	0.3557521	5.6218922	Sidewalks and Curb damage

street_name	neighborhood	n_issues	street_length	issues_per_mile	request_type
High Street	Downtown	2	0.3592231	5.5675710	Sidewalks and Curb damage
Waterfront Street	Annex	1	0.1805362	5.5390555	Sidewalks and Curb damage
Oxford Street	Fair Haven Heights	1	0.1812281	5.5179075	Sidewalks and Curb damage
Quinnipiac Avenue	Fair Haven Heights	3	0.5547728	5.4076194	Sidewalks and Curb damage
4th Street	Hill	1	0.1878715	5.3227859	Sidewalks and Curb damage
Cranston Street	Quinnipiac	2	0.3765051	5.3120131	Sidewalks and Curb damage
Whitney Avenue	East Rock	2	0.3779844	5.2912233	Sidewalks and Curb damage
Stevenson Road	Westville	3	0.5723197	5.2418254	Sidewalks and Curb damage
Crescent Street	Beaver Hills	4	0.7721049	5.1806431	Sidewalks and Curb damage
Olive Street	Downtown	1	0.1956954	5.1099821	Sidewalks and Curb damage
Huntington Street	Newhallville	2	0.3980714	5.0242245	Sidewalks and Curb damage
Valley Street	West Rock	1	0.2039795	4.9024528	Sidewalks and Curb damage
Pendleton Street	Edgewood	1	0.2065789	4.8407662	Sidewalks and Curb damage
Howard Street	Fair Haven Heights	1	0.2066037	4.8401848	Sidewalks and Curb damage
Temple Street	Downtown	3	0.6225582	4.8188265	Sidewalks and Curb damage
Winchester Avenue	Dixwell	1	0.2075273	4.8186422	Sidewalks and Curb damage
Monroe Street	Fair Haven	1	0.2076276	4.8163157	Sidewalks and Curb damage
College Street	Downtown	2	0.4274058	4.6793936	Sidewalks and Curb damage
Eagle Street	East Rock	1	0.2153659	4.6432616	Sidewalks and Curb damage
Gibbs Street	Newhallville	1	0.2178462	4.5903955	Sidewalks and Curb damage
Read Street	Newhallville	2	0.4366729	4.5800868	Sidewalks and Curb damage
Elmwood Road	Westville	1	0.2258883	4.4269670	Sidewalks and Curb damage
Edgewood Avenue	Edgewood	7	1.5831569	4.4215455	Sidewalks and Curb damage
County Street	Dixwell	1	0.2289977	4.3668554	Sidewalks and Curb damage
Gilbert Avenue	West River	2	0.4632152	4.3176478	Sidewalks and Curb damage
Lombard Street	Fair Haven	5	1.1650639	4.2916100	Sidewalks and Curb damage
Nash Street	East Rock	1	0.2373071	4.2139488	Sidewalks and Curb damage
Prospect Street	Downtown	1	0.2393937	4.1772192	Sidewalks and Curb damage
Hervey Street	East Shore	1	0.2409162	4.1508205	Sidewalks and Curb damage
Rock Street	East Rock	1	0.2431253	4.1131056	Sidewalks and Curb damage
Howard Avenue	Hill	3	0.7518806	3.9899954	Sidewalks and Curb damage
Willis Street	Newhallville	1	0.2512949	3.9793884	Sidewalks and Curb damage
John W Murphy Drive	Fair Haven	1	0.2524125	3.9617687	Sidewalks and Curb damage
Parker Place	East Shore	1	0.2534893	3.9449391	Sidewalks and Curb damage
George Street	Dwight	1	0.2555403	3.9132773	Sidewalks and Curb damage
Harper Avenue	Amity	1	0.2555486	3.9131507	Sidewalks and Curb damage
Saint Ronan Street	Prospect Hill	1	0.2629210	3.8034246	Sidewalks and Curb damage
Admiral Street	Dixwell	1	0.2637342	3.7916967	Sidewalks and Curb damage
Blake Street	Beaver Hills	1	0.2650407	3.7730052	Sidewalks and Curb damage
Grafton Street	Fair Haven	2	0.5334183	3.7494026	Sidewalks and Curb damage
Humphrey Street	East Rock	2	0.5382259	3.7159120	Sidewalks and Curb damage
Ellsworth Avenue	Edgewood	1	0.2692809	3.7135937	Sidewalks and Curb damage
Yale Avenue	Westville	2	0.5402933	3.7016929	Sidewalks and Curb damage
Pearl Street	East Rock	1	0.2708955	3.6914601	Sidewalks and Curb damage
Starr Street	Prospect Hill	1	0.2714071	3.6845024	Sidewalks and Curb damage
Pope Street	East Shore	1	0.2720676	3.6755567	Sidewalks and Curb damage
Kohary Drive	Westville	1	0.2739793	3.6499103	Sidewalks and Curb damage
Whalley Avenue	Westville	2	0.5515371	3.6262291	Sidewalks and Curb damage
Front Street	Fair Haven	3	0.8335743	3.5989593	Sidewalks and Curb damage
Dixwell Avenue	Newhallville	1	0.2788937	3.5855960	Sidewalks and Curb damage
Westerleigh Road	Amity	1	0.2838442	3.5230600	Sidewalks and Curb damage
Ley Street	East Shore	1	0.2839210	3.5221067	Sidewalks and Curb damage
Dean Street	East Shore	1	0.2898090	3.4505481	Sidewalks and Curb damage
Woodward Avenue	East Shore	2	0.5838340	3.4256314	Sidewalks and Curb damage
Davenport Avenue	Hill	2	0.5847153	3.4204680	Sidewalks and Curb damage
Munson Street	Dixwell	2	0.5891622	3.3946510	Sidewalks and Curb damage
Saint John Street	Wooster Square/Mill River	1	0.2985548	3.3494691	Sidewalks and Curb damage
Lexington Avenue	Fair Haven Heights	2	0.5997140	3.3349232	Sidewalks and Curb damage
East Street	Wooster Square/Mill River	1	0.3109830	3.2156098	Sidewalks and Curb damage
Norton Parkway	Beaver Hills	3	0.9471054	3.1675460	Sidewalks and Curb damage
Maple Street	Edgewood	2	0.6464157	3.0939844	Sidewalks and Curb damage
East Rock Road	East Rock	1	0.3259498	3.0679572	Sidewalks and Curb damage
Edwards Street	East Rock	2	0.6522110	3.0664921	Sidewalks and Curb damage
Carlisle Street	Hill	1	0.3322039	3.0101992	Sidewalks and Curb damage

street_name	neighborhood	n_issues	street_length	issues_per_mile	request_type
George Street	West River	2	0.6727236	2.9729894	Sidewalks and Curb damage
English Street	Fair Haven	1	0.3424198	2.9203920	Sidewalks and Curb damage
Judson Avenue	West River	1	0.3439035	2.9077920	Sidewalks and Curb damage
Quinnipiac Avenue	Quinnipiac	4	1.3831448	2.8919603	Sidewalks and Curb damage
Market Street	Fair Haven	1	0.3474226	2.8783385	Sidewalks and Curb damage
Court Street	Downtown	1	0.3482619	2.8714022	Sidewalks and Curb damage
Glenview Terrace	Amity	1	0.3508537	2.8501906	Sidewalks and Curb damage
Parmelee Avenue	West River	1	0.3564732	2.8052597	Sidewalks and Curb damage
Goffe Street	Dixwell	2	0.7134917	2.8031161	Sidewalks and Curb damage
Osborn Avenue	Beaver Hills	1	0.3592668	2.7834469	Sidewalks and Curb damage
Foster Street	East Rock	1	0.3627332	2.7568473	Sidewalks and Curb damage
Cliff Street	Prospect Hill	1	0.3634294	2.7515658	Sidewalks and Curb damage
Foxon Hill Road	Quinnipiac	1	0.3707466	2.6972601	Sidewalks and Curb damage
Meadow View Road	East Shore	1	0.3738438	2.6749141	Sidewalks and Curb damage
Clifton Street	Fair Haven Heights	2	0.7734665	2.5857618	Sidewalks and Curb damage
Water Street	Downtown	1	0.3868025	2.5852984	Sidewalks and Curb damage
Ray Road	Westville	1	0.4009101	2.4943248	Sidewalks and Curb damage
Frank Street	Hill	1	0.4057516	2.4645622	Sidewalks and Curb damage
Townsend Terrace	East Shore	1	0.4158746	2.4045709	Sidewalks and Curb damage
Elm Street	Downtown	2	0.8568449	2.3341447	Sidewalks and Curb damage
Lenox Street	Fair Haven Heights	1	0.4395843	2.2748765	Sidewalks and Curb damage
Canner Street	Prospect Hill	1	0.4435559	2.2545071	Sidewalks and Curb damage
Portsea Street	Hill	1	0.4491265	2.2265440	Sidewalks and Curb damage
Columbus Avenue	Hill	3	1.3543179	2.2151373	Sidewalks and Curb damage
Grand Avenue	Fair Haven	3	1.3560422	2.2123205	Sidewalks and Curb damage
Whalley Avenue	Amity	2	0.9397124	2.1283108	Sidewalks and Curb damage
Westwood Road	Westville	1	0.4833635	2.0688366	Sidewalks and Curb damage
Oliver Road	Westville	1	0.4975069	2.0100225	Sidewalks and Curb damage
Chapel Street	Westville	2	1.0007034	1.9985941	Sidewalks and Curb damage
Livingston Street	East Rock	1	0.5061122	1.9758464	Sidewalks and Curb damage
Sea Street	Hill	1	0.5185995	1.9282704	Sidewalks and Curb damage
Willow Street	East Rock	2	1.0397909	1.9234636	Sidewalks and Curb damage
Division Street	Newhallville	1	0.5201737	1.9224347	Sidewalks and Curb damage
Cove Street	East Shore	1	0.5240122	1.9083524	Sidewalks and Curb damage
Russell Street	Fair Haven Heights	2	1.0493334	1.9059720	Sidewalks and Curb damage
Willard Street	Westville	1	0.5263154	1.9000014	Sidewalks and Curb damage
Glen Haven Road	Quinnipiac	1	0.5271026	1.8971640	Sidewalks and Curb damage
Ivy Street	Newhallville	1	0.5532220	1.8075925	Sidewalks and Curb damage
Webster Street	Dixwell	1	0.5700412	1.7542592	Sidewalks and Curb damage
Bishop Street	East Rock	1	0.5907038	1.6928959	Sidewalks and Curb damage
Chapel Street	Edgewood	1	0.5999659	1.6667615	Sidewalks and Curb damage
Fountain Street	Westville	2	1.2172971	1.6429842	Sidewalks and Curb damage
East Grand Avenue	Fair Haven Heights	1	0.6438653	1.5531198	Sidewalks and Curb damage
Lamberton Street	Hill	1	0.6740861	1.4834900	Sidewalks and Curb damage
Wolcott Street	Fair Haven	1	0.6762547	1.4787329	Sidewalks and Curb damage
Derby Avenue	West River	1	0.7036537	1.4211537	Sidewalks and Curb damage
West Elm Street	Westville	1	0.7095281	1.4093875	Sidewalks and Curb damage
Highland Street	Prospect Hill	1	0.7115617	1.4053594	Sidewalks and Curb damage
Elm Street	Dwight	1	0.7384336	1.3542178	Sidewalks and Curb damage
Dyer Street	Beaver Hills	1	0.7525483	1.3288183	Sidewalks and Curb damage
Chatham Street	Fair Haven	1	0.7696219	1.2993393	Sidewalks and Curb damage
Huntington Street	Prospect Hill	1	0.7780186	1.2853163	Sidewalks and Curb damage
Grand Avenue	Wooster Square/Mill River	1	0.7896551	1.2663756	Sidewalks and Curb damage
Washington Avenue	Hill	1	0.8682067	1.1517995	Sidewalks and Curb damage
Pine Street	Fair Haven	1	0.8963490	1.1156369	Sidewalks and Curb damage
Bassett Street	Newhallville	1	0.9234430	1.0829039	Sidewalks and Curb damage
Exchange Street	Fair Haven	1	0.9840836	1.0161738	Sidewalks and Curb damage
Chapel Street	Wooster Square/Mill River	1	1.0136879	0.9864970	Sidewalks and Curb damage
Peck Street	Fair Haven	1	1.0892966	0.9180236	Sidewalks and Curb damage
Congress Avenue	Hill	1	1.2573469	0.7953254	Sidewalks and Curb damage
Middletown Avenue	Quinnipiac	1	1.6784178	0.5957992	Sidewalks and Curb damage
Academy Street	Hill	1	NA	NA	Sidewalks and Curb damage
Bellevue Road	Hill	1	NA	NA	Sidewalks and Curb damage
Congress Avenue	Downtown	1	NA	NA	Sidewalks and Curb damage

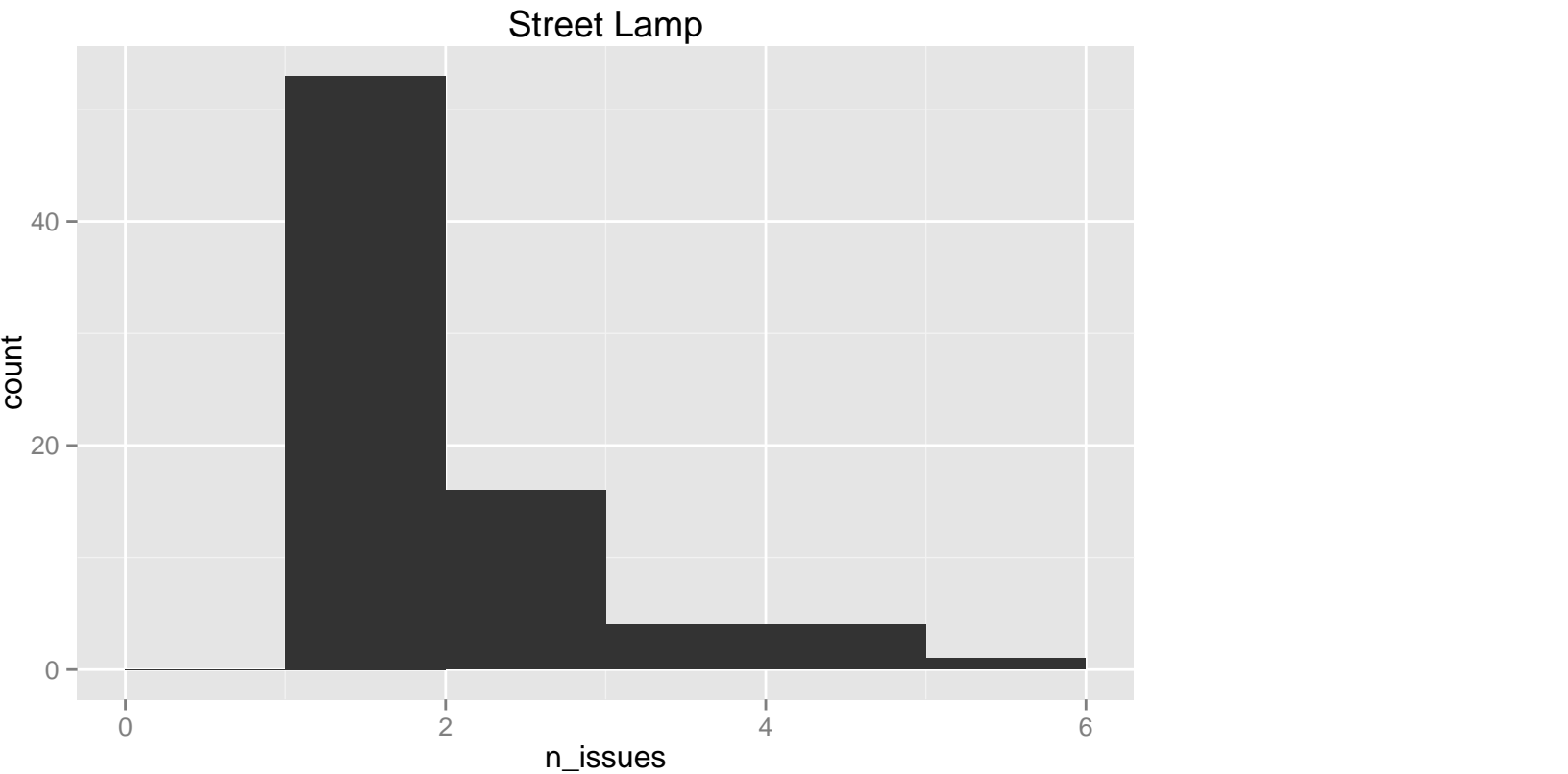
street_name	neighborhood	n_issues	street_length	issues_per_mile	request_type
Front Street	Hill	1	NA	NA	Sidewalks and Curb damage
Main Street	Annex	3	NA	NA	Sidewalks and Curb damage
State Street		2	NA	NA	Sidewalks and Curb damage
Willard Street	Hill	1	NA	NA	Sidewalks and Curb damage



street_name	neighborhood	n_issues	street_length	issues_per_mile	request_type
Beech Street	Wooster Square/Mill River	1	0.0409358	24.4285175	Signs / Bus Shelters / Pavement Markings
South Orange Street	Downtown	1	0.0510275	19.5972928	Signs / Bus Shelters / Pavement Markings
Poplar Street	Fair Haven	6	0.3208611	18.6996820	Signs / Bus Shelters / Pavement Markings
Chestnut Street	Wooster Square/Mill River	1	0.0645434	15.4934467	Signs / Bus Shelters / Pavement Markings
Hudson Street	Dixwell	1	0.0710989	14.0649082	Signs / Bus Shelters / Pavement Markings
Orange Street	Downtown	8	0.5766699	13.8727552	Signs / Bus Shelters / Pavement Markings
Hamilton Street	Wooster Square/Mill River	2	0.1671504	11.9652692	Signs / Bus Shelters / Pavement Markings
Hine Place	East Rock	1	0.0946126	10.5694141	Signs / Bus Shelters / Pavement Markings
Court Street	Wooster Square/Mill River	1	0.0963123	10.3828926	Signs / Bus Shelters / Pavement Markings
Austin Street	West Rock	1	0.0969879	10.3105689	Signs / Bus Shelters / Pavement Markings
Chapel Street	Downtown	11	1.0692090	10.2879792	Signs / Bus Shelters / Pavement Markings
College Street	Hill	1	0.0974500	10.2616725	Signs / Bus Shelters / Pavement Markings
Chapel Street	West River	2	0.2004394	9.9780766	Signs / Bus Shelters / Pavement Markings
Center Street	Downtown	1	0.1046627	9.5545017	Signs / Bus Shelters / Pavement Markings
Houston Street	Fair Haven	1	0.1052527	9.5009471	Signs / Bus Shelters / Pavement Markings
Page Street	Annex	1	0.1112455	8.9891279	Signs / Bus Shelters / Pavement Markings
Ferry Street	Fair Haven	5	0.5579110	8.9620021	Signs / Bus Shelters / Pavement Markings
Rosewood Avenue	Fair Haven Heights	1	0.1120488	8.9246829	Signs / Bus Shelters / Pavement Markings
Clarendon Street	Annex	1	0.1227949	8.1436622	Signs / Bus Shelters / Pavement Markings
Temple Street	Downtown	5	0.6225582	8.0313775	Signs / Bus Shelters / Pavement Markings
Clark Street	East Rock	2	0.2535524	7.8879151	Signs / Bus Shelters / Pavement Markings
Barnett Street	Westville	1	0.1385054	7.2199347	Signs / Bus Shelters / Pavement Markings
Assumption Street	Quinnipiac	1	0.1386947	7.2100803	Signs / Bus Shelters / Pavement Markings
Stevens Street	Hill	1	0.1393639	7.1754596	Signs / Bus Shelters / Pavement Markings
Winthrop Avenue	West River	1	0.1448926	6.9016652	Signs / Bus Shelters / Pavement Markings
Church Street	Downtown	3	0.4395389	6.8253350	Signs / Bus Shelters / Pavement Markings
Rowe Street	Fair Haven	1	0.1500757	6.6633055	Signs / Bus Shelters / Pavement Markings
Park Street	Downtown	2	0.3078484	6.4967048	Signs / Bus Shelters / Pavement Markings
Maple Street	Edgewood	4	0.6464157	6.1879688	Signs / Bus Shelters / Pavement Markings
Hemingway Place	Quinnipiac	1	0.1631046	6.1310350	Signs / Bus Shelters / Pavement Markings
Bradley Street	Downtown	2	0.3305096	6.0512619	Signs / Bus Shelters / Pavement Markings

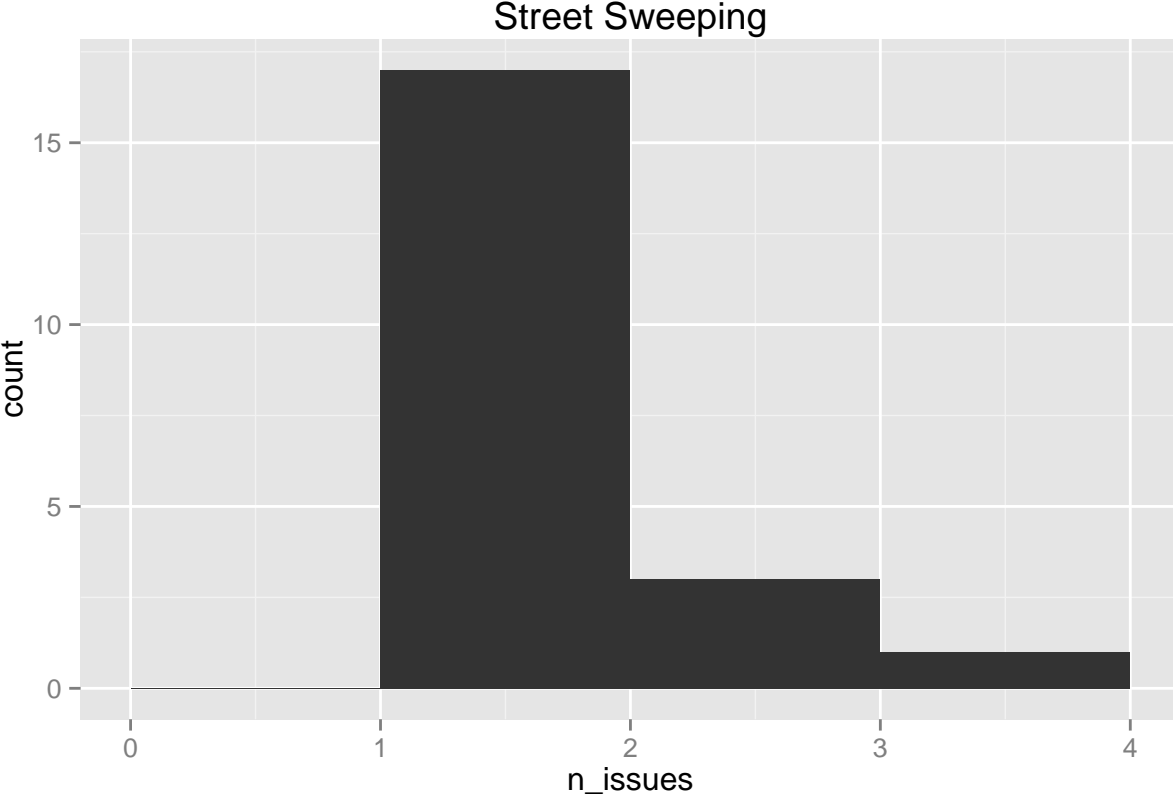
street_name	neighborhood	n_issues	street_length	issues_per_mile	request_type
Dwight Street	Dwight	2	0.3353290	5.9642919	Signs / Bus Shelters / Pavement Marking
Whitney Avenue	Downtown	1	0.1703607	5.8698968	Signs / Bus Shelters / Pavement Marking
Sherman Avenue	West River	1	0.1714407	5.8329197	Signs / Bus Shelters / Pavement Marking
Winchester Avenue	Newhallville	1	0.1883980	5.3079117	Signs / Bus Shelters / Pavement Marking
Prospect Street	Prospect Hill	2	0.3842830	5.2044976	Signs / Bus Shelters / Pavement Marking
Mechanic Street	East Rock	1	0.1973588	5.0669135	Signs / Bus Shelters / Pavement Marking
Valley Street	West Rock	1	0.2039795	4.9024528	Signs / Bus Shelters / Pavement Marking
Pendleton Street	Edgewood	1	0.2065789	4.8407662	Signs / Bus Shelters / Pavement Marking
Winchester Avenue	Dixwell	1	0.2075273	4.8186422	Signs / Bus Shelters / Pavement Marking
Union Avenue	Long Wharf	1	0.2096616	4.7695907	Signs / Bus Shelters / Pavement Marking
Valley Street	Amity	3	0.6360963	4.7162671	Signs / Bus Shelters / Pavement Marking
Irving Street	West River	1	0.2368298	4.2224418	Signs / Bus Shelters / Pavement Marking
Nash Street	East Rock	1	0.2373071	4.2139488	Signs / Bus Shelters / Pavement Marking
Chambers Street	Fair Haven	1	0.2399235	4.1679952	Signs / Bus Shelters / Pavement Marking
Hervey Street	East Shore	1	0.2409162	4.1508205	Signs / Bus Shelters / Pavement Marking
Central Avenue	Westville	2	0.4902698	4.0793866	Signs / Bus Shelters / Pavement Marking
Alston Avenue	Westville	1	0.2456260	4.0712305	Signs / Bus Shelters / Pavement Marking
Kneeland Road	East Shore	1	0.2473367	4.0430721	Signs / Bus Shelters / Pavement Marking
Ashmun Street	Dixwell	1	0.2479984	4.0322842	Signs / Bus Shelters / Pavement Marking
Parker Place	East Shore	1	0.2534893	3.9449391	Signs / Bus Shelters / Pavement Marking
Orange Street	East Rock	3	0.7671879	3.9103849	Signs / Bus Shelters / Pavement Marking
Audubon Street	Downtown	1	0.2578558	3.8781371	Signs / Bus Shelters / Pavement Marking
Amity Road	Amity	1	0.2659737	3.7597709	Signs / Bus Shelters / Pavement Marking
Pond Street	Newhallville	1	0.2664687	3.7527860	Signs / Bus Shelters / Pavement Marking
Yale Avenue	Westville	2	0.5402933	3.7016929	Signs / Bus Shelters / Pavement Marking
Whalley Avenue	Westville	2	0.5515371	3.6262291	Signs / Bus Shelters / Pavement Marking
Dixwell Avenue	Newhallville	1	0.2788937	3.5855960	Signs / Bus Shelters / Pavement Marking
Woodbridge Avenue	Westville	1	0.2858210	3.4986929	Signs / Bus Shelters / Pavement Marking
Knollwood Drive	Westville	1	0.2937009	3.4048246	Signs / Bus Shelters / Pavement Marking
Ramsdell Street	Amity	1	0.2945843	3.3946139	Signs / Bus Shelters / Pavement Marking
Chapel Street	Edgewood	2	0.5999659	3.3335229	Signs / Bus Shelters / Pavement Marking
East Street	Wooster Square/Mill River	1	0.3109830	3.2156098	Signs / Bus Shelters / Pavement Marking
Greene Street	Wooster Square/Mill River	1	0.3138814	3.1859167	Signs / Bus Shelters / Pavement Marking
State Street	Downtown	2	0.6486321	3.0834120	Signs / Bus Shelters / Pavement Marking
Townsend Avenue	Annex	1	0.3407540	2.9346680	Signs / Bus Shelters / Pavement Marking
Mitchell Drive	East Rock	1	0.3423740	2.9207828	Signs / Bus Shelters / Pavement Marking
Judson Avenue	West River	1	0.3439035	2.9077920	Signs / Bus Shelters / Pavement Marking
State Street	Wooster Square/Mill River	1	0.3524380	2.8373787	Signs / Bus Shelters / Pavement Marking
Cliff Street	Prospect Hill	1	0.3634294	2.7515658	Signs / Bus Shelters / Pavement Marking
James Street	Fair Haven	1	0.3708896	2.6962204	Signs / Bus Shelters / Pavement Marking
Cranston Street	Quinnipiac	1	0.3765051	2.6560066	Signs / Bus Shelters / Pavement Marking
Lawncrest Road	Amity	1	0.4109376	2.4334595	Signs / Bus Shelters / Pavement Marking
Front Street	Fair Haven	2	0.8335743	2.3993062	Signs / Bus Shelters / Pavement Marking
Sachem Street	Downtown	1	0.4251019	2.3523773	Signs / Bus Shelters / Pavement Marking
Ellsworth Avenue	Beaver Hills	1	0.4252091	2.3517841	Signs / Bus Shelters / Pavement Marking
Woodward Avenue	Annex	1	0.4303357	2.3237670	Signs / Bus Shelters / Pavement Marking
Humphrey Street	Wooster Square/Mill River	1	0.4534891	2.2051244	Signs / Bus Shelters / Pavement Marking
Wooster Street	Wooster Square/Mill River	1	0.4859004	2.0580350	Signs / Bus Shelters / Pavement Marking
East Rock Road	Prospect Hill	1	0.5000661	1.9997358	Signs / Bus Shelters / Pavement Marking
Chapel Street	Westville	2	1.0007034	1.9985941	Signs / Bus Shelters / Pavement Marking
Chapel Street	Wooster Square/Mill River	2	1.0136879	1.9729939	Signs / Bus Shelters / Pavement Marking
Willard Street	Westville	1	0.5263154	1.9000014	Signs / Bus Shelters / Pavement Marking
Edgewood Avenue	Edgewood	3	1.5831569	1.8949481	Signs / Bus Shelters / Pavement Marking
Trumbull Street	Downtown	1	0.5370371	1.8620687	Signs / Bus Shelters / Pavement Marking
Quinnipiac Avenue	Fair Haven Heights	1	0.5547728	1.8025398	Signs / Bus Shelters / Pavement Marking
Chapel Street	Dwight	1	0.5592869	1.7879911	Signs / Bus Shelters / Pavement Marking
Whalley Avenue	Edgewood	1	0.5833796	1.7141497	Signs / Bus Shelters / Pavement Marking
Bishop Street	East Rock	1	0.5907038	1.6928959	Signs / Bus Shelters / Pavement Marking
Judwin Avenue	Westville	1	0.5927162	1.6871480	Signs / Bus Shelters / Pavement Marking
Glen Road	Beaver Hills	1	0.5973037	1.6741902	Signs / Bus Shelters / Pavement Marking
Fountain Street	Westville	2	1.2172971	1.6429842	Signs / Bus Shelters / Pavement Marking
Wall Street	Downtown	1	0.6197135	1.6136489	Signs / Bus Shelters / Pavement Marking
Congress Avenue	Hill	2	1.2573469	1.5906509	Signs / Bus Shelters / Pavement Marking
Grove Street	Downtown	1	0.6299576	1.5874084	Signs / Bus Shelters / Pavement Marking

street_name	neighborhood	n_issues	street_length	issues_per_mile	request_type
East Grand Avenue	Fair Haven Heights	1	0.6438653	1.5531198	Signs / Bus Shelters / Pavement Marking
Grand Avenue	Fair Haven	2	1.3560422	1.4748804	Signs / Bus Shelters / Pavement Marking
Derby Avenue	West River	1	0.7036537	1.4211537	Signs / Bus Shelters / Pavement Marking
West Elm Street	Westville	1	0.7095281	1.4093875	Signs / Bus Shelters / Pavement Marking
Lawrence Street	East Rock	1	0.7099764	1.4084975	Signs / Bus Shelters / Pavement Marking
Howard Avenue	Hill	1	0.7518806	1.3299985	Signs / Bus Shelters / Pavement Marking
Clifton Street	Fair Haven Heights	1	0.7734665	1.2928809	Signs / Bus Shelters / Pavement Marking
Elm Street	Downtown	1	0.8568449	1.1670723	Signs / Bus Shelters / Pavement Marking
Crown Street	Downtown	1	0.8791276	1.1374913	Signs / Bus Shelters / Pavement Marking
Fairfield Street	Amity	1	0.8798249	1.1365898	Signs / Bus Shelters / Pavement Marking
Townsend Avenue	East Shore	1	0.9019680	1.1086868	Signs / Bus Shelters / Pavement Marking
Bassett Street	Newhallville	1	0.9234430	1.0829039	Signs / Bus Shelters / Pavement Marking
Willow Street	East Rock	1	1.0397909	0.9617318	Signs / Bus Shelters / Pavement Marking
Russell Street	Fair Haven Heights	1	1.0493334	0.9529860	Signs / Bus Shelters / Pavement Marking
Fountain Street	Amity	1	1.0550222	0.9478474	Signs / Bus Shelters / Pavement Marking
Lombard Street	Fair Haven	1	1.1650639	0.8583220	Signs / Bus Shelters / Pavement Marking
Dwight Street	Downtown	1	NA	NA	Signs / Bus Shelters / Pavement Marking



street_name	neighborhood	n_issues	street_length	issues_per_mile	request_type
Dixwell Avenue	Downtown	2	0.0170455	117.3329412	Street Lamp
Lincoln Street	East Rock	2	0.0429930	46.5191950	Street Lamp
Olive Street	Wooster Square/Mill River	1	0.0236420	42.2976744	Street Lamp
East Ferry Street	Annex	3	0.1105728	27.1314383	Street Lamp
Lynwood Place	Downtown	2	0.0741889	26.9582061	Street Lamp
Meadow Street	Hill	1	0.0400469	24.9707306	Street Lamp
Chapel Street	West River	5	0.2004394	24.9451916	Street Lamp
Union Street	Downtown	3	0.1261527	23.7807032	Street Lamp
Reservoir Street	Prospect Hill	1	0.0474208	21.0877969	Street Lamp
Ramsdell Place	Amity	1	0.0492755	20.2940477	Street Lamp
Hawthorne Road	Quinnipiac	1	0.0593300	16.8548911	Street Lamp
West Park Avenue	Edgewood	4	0.2679796	14.9265109	Street Lamp
King Place	Hill	1	0.0695949	14.3688782	Street Lamp
Clark Street	East Rock	3	0.2535524	11.8318726	Street Lamp
Hine Place	East Rock	1	0.0946126	10.5694141	Street Lamp
Greenwich Avenue	Hill	2	0.2219064	9.0128110	Street Lamp
View Street	East Rock	1	0.1120052	8.9281571	Street Lamp
Sheldon Terrace	Prospect Hill	1	0.1184801	8.4402347	Street Lamp

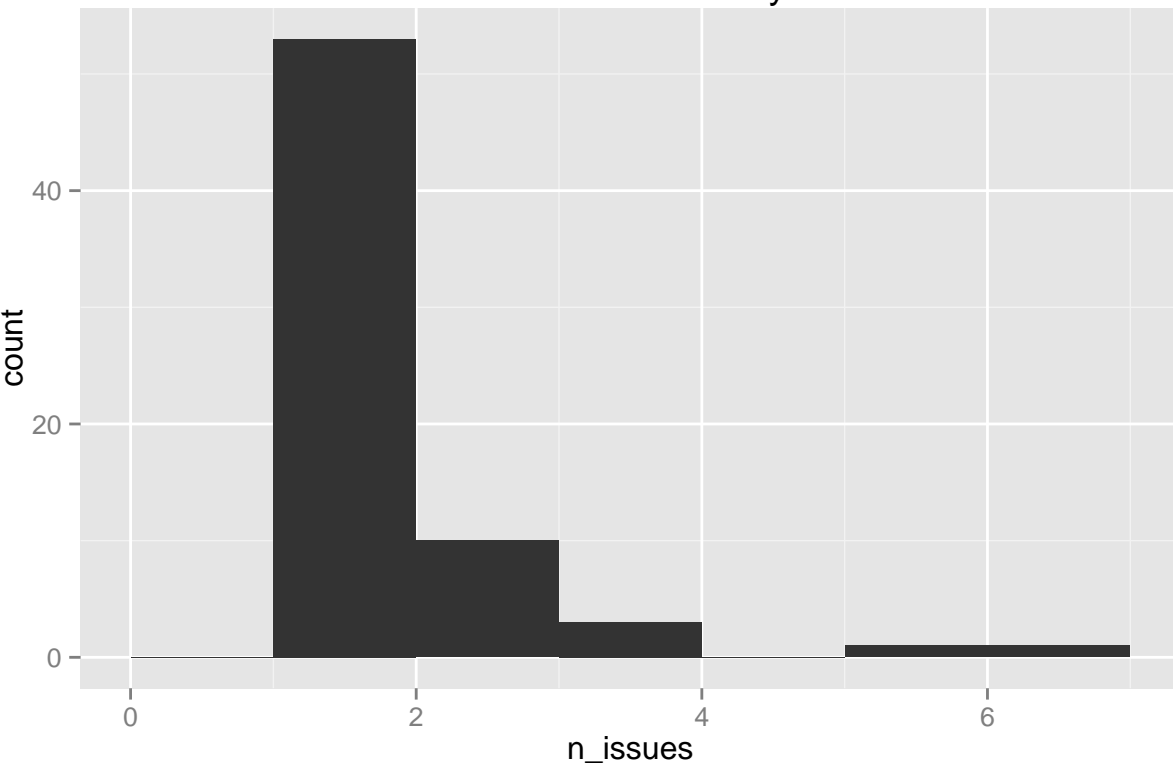
street_name	neighborhood	n_issues	street_length	issues_per_mile	request_type
South Water Street	Hill	2	0.2730207	7.3254523	Street Lamp
Winthrop Avenue	West River	1	0.1448926	6.9016652	Street Lamp
Temple Street	Downtown	4	0.6225582	6.4251020	Street Lamp
Greene Street	Wooster Square/Mill River	2	0.3138814	6.3718333	Street Lamp
Victory Drive	Amity	1	0.1596160	6.2650344	Street Lamp
East Grand Avenue	Fair Haven Heights	4	0.6438653	6.2124791	Street Lamp
Beacon Avenue	Annex	1	0.1649036	6.0641489	Street Lamp
Downing Street	Fair Haven	1	0.1697196	5.8920722	Street Lamp
Whitney Avenue	Downtown	1	0.1703607	5.8698968	Street Lamp
Hallock Avenue	Hill	1	0.1719505	5.8156260	Street Lamp
Whalley Avenue	Westville	3	0.5515371	5.4393437	Street Lamp
Olive Street	Downtown	1	0.1956954	5.1099821	Street Lamp
Pendleton Street	Edgewood	1	0.2065789	4.8407662	Street Lamp
Winchester Avenue	Prospect Hill	1	0.2070795	4.8290643	Street Lamp
Alden Avenue	Westville	2	0.4243344	4.7132642	Street Lamp
Sachem Street	Downtown	2	0.4251019	4.7047546	Street Lamp
Lenox Street	Fair Haven Heights	2	0.4395843	4.5497529	Street Lamp
Prospect Street	Downtown	1	0.2393937	4.1772192	Street Lamp
Chambers Street	Fair Haven	1	0.2399235	4.1679952	Street Lamp
Westwood Road	Westville	2	0.4833635	4.1376732	Street Lamp
Harper Avenue	Amity	1	0.2555486	3.9131507	Street Lamp
Audubon Street	Downtown	1	0.2578558	3.8781371	Street Lamp
Willard Street	Westville	2	0.5263154	3.8000027	Street Lamp
Chapel Street	Downtown	4	1.0692090	3.7410833	Street Lamp
Yale Avenue	Westville	2	0.5402933	3.7016929	Street Lamp
Kohary Drive	Westville	1	0.2739793	3.6499103	Street Lamp
Tower Parkway	Downtown	2	0.5594571	3.5748940	Street Lamp
Knollwood Drive	Westville	1	0.2937009	3.4048246	Street Lamp
Chapel Street	Edgewood	2	0.5999659	3.3335229	Street Lamp
State Street	East Rock	1	0.3186086	3.1386470	Street Lamp
State Street	Downtown	2	0.6486321	3.0834120	Street Lamp
Rock Creek Road	Amity	1	0.3951398	2.5307501	Street Lamp
York Street	Downtown	1	0.4029923	2.4814372	Street Lamp
Townsend Terrace	East Shore	1	0.4158746	2.4045709	Street Lamp
College Street	Downtown	1	0.4274058	2.3396968	Street Lamp
Elm Street	Downtown	2	0.8568449	2.3341447	Street Lamp
Church Street	Downtown	1	0.4395389	2.2751117	Street Lamp
Humphrey Street	Wooster Square/Mill River	1	0.4534891	2.2051244	Street Lamp
Cottage Street	East Rock	1	0.4867059	2.0546288	Street Lamp
Central Avenue	Westville	1	0.4902698	2.0396933	Street Lamp
Quinnipiac Avenue	Fair Haven Heights	1	0.5547728	1.8025398	Street Lamp
Orange Street	Downtown	1	0.5766699	1.7340944	Street Lamp
Judwin Avenue	Westville	1	0.5927162	1.6871480	Street Lamp
Lexington Avenue	Fair Haven Heights	1	0.5997140	1.6674616	Street Lamp
Wall Street	Downtown	1	0.6197135	1.6136489	Street Lamp
Canner Street	East Rock	1	0.6225430	1.6063146	Street Lamp
Valley Street	Amity	1	0.6360963	1.5720890	Street Lamp
George Street	West River	1	0.6727236	1.4864947	Street Lamp
Edgewood Avenue	Dwight	1	0.6831305	1.4638493	Street Lamp
West Elm Street	Westville	1	0.7095281	1.4093875	Street Lamp
Highland Street	Prospect Hill	1	0.7115617	1.4053594	Street Lamp
Howard Avenue	Hill	1	0.7518806	1.3299985	Street Lamp
Orange Street	East Rock	1	0.7671879	1.3034616	Street Lamp
Front Street	Fair Haven	1	0.8335743	1.1996531	Street Lamp
George Street	Downtown	1	0.8539665	1.1710062	Street Lamp
Chapel Street	Wooster Square/Mill River	1	1.0136879	0.9864970	Street Lamp
Fountain Street	Westville	1	1.2172971	0.8214921	Street Lamp
Congress Avenue	Hill	1	1.2573469	0.7953254	Street Lamp
Edgewood Avenue	Edgewood	1	1.5831569	0.6316494	Street Lamp
Middletown Avenue	Quinnipiac	1	1.6784178	0.5957992	Street Lamp



street_name	neighborhood	n_issues	street_length	issues_per_mile	request_type
Hudson Street	Dixwell	1	0.0710989	14.064908	Street Sweeping
Stone Street	West Rock	1	0.0731121	13.677621	Street Sweeping
Pleasant Street	East Rock	1	0.0862263	11.597388	Street Sweeping
Fox Street	Fair Haven	1	0.1067534	9.367387	Street Sweeping
Quinnipiac Avenue	Annex	2	0.2533323	7.894771	Street Sweeping
Victory Drive	Amity	1	0.1596160	6.265034	Street Sweeping
Stimson Road	Beaver Hills	1	0.1601223	6.245228	Street Sweeping
Humphrey Street	East Rock	3	0.5382259	5.573868	Street Sweeping
Beverly Road	Amity	1	0.2312253	4.324786	Street Sweeping
Anita Street	Beaver Hills	1	0.2326573	4.298167	Street Sweeping
Concord Street	East Shore	2	0.4973774	4.021091	Street Sweeping
Pearl Street	East Rock	1	0.2708955	3.691460	Street Sweeping
Temple Street	Downtown	2	0.6225582	3.212551	Street Sweeping
Kimberly Avenue	Hill	1	0.3958840	2.525992	Street Sweeping
Cottage Street	East Rock	1	0.4867059	2.054629	Street Sweeping
Livingston Street	East Rock	1	0.5061122	1.975846	Street Sweeping
Trumbull Street	Downtown	1	0.5370371	1.862069	Street Sweeping
Quinnipiac Avenue	Fair Haven Heights	1	0.5547728	1.802540	Street Sweeping
Stevenson Road	Westville	1	0.5723197	1.747275	Street Sweeping
West Elm Street	Westville	1	0.7095281	1.409388	Street Sweeping
Townsend Avenue	East Shore	1	0.9019680	1.108687	Street Sweeping

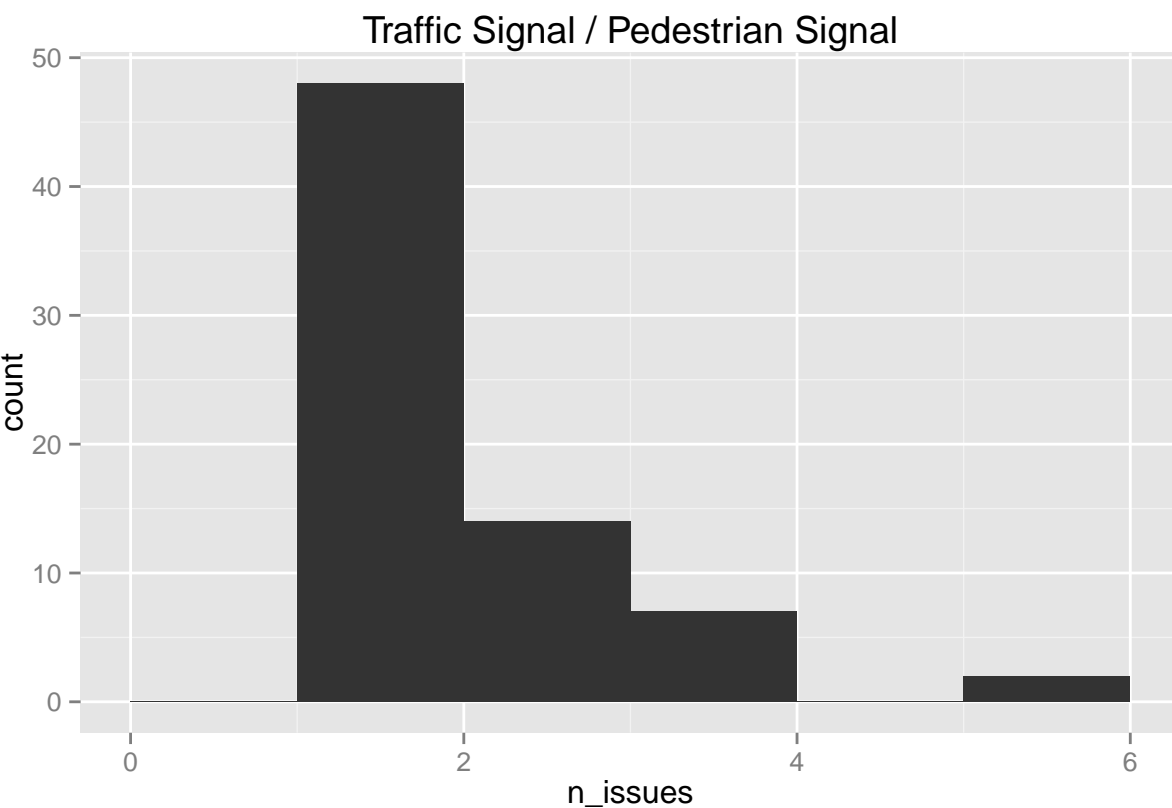


Traffic/Road Safety



street_name	neighborhood	n_issues	street_length	issues_per_mile	request_type
Lincoln Street	East Rock	2	0.0429930	46.5191950	Traffic/Road Safety
Dayton Street	Amity	1	0.0301614	33.1549230	Traffic/Road Safety
Pearl Street	Downtown	1	0.0473597	21.1149878	Traffic/Road Safety
Platt Street	Dwight	1	0.0771797	12.9567812	Traffic/Road Safety
Lexington Avenue	Fair Haven Heights	6	0.5997140	10.0047697	Traffic/Road Safety
Park Street	Hill	1	0.1057916	9.4525432	Traffic/Road Safety
Eden Street	East Shore	1	0.1097586	9.1109011	Traffic/Road Safety
Quinnipiac Avenue	Fair Haven Heights	5	0.5547728	9.0126991	Traffic/Road Safety
Rosewood Avenue	Fair Haven Heights	1	0.1120488	8.9246829	Traffic/Road Safety
Button Street	Hill	1	0.1170219	8.5454090	Traffic/Road Safety
Cold Spring Street	East Rock	3	0.3557521	8.4328382	Traffic/Road Safety
Barnett Street	Westville	1	0.1385054	7.2199347	Traffic/Road Safety
Blake Street	Westville	1	0.1393396	7.1767083	Traffic/Road Safety
Hillhouse Avenue	Downtown	1	0.1525345	6.5558937	Traffic/Road Safety
Lincoln Street	Downtown	1	0.1644848	6.0795878	Traffic/Road Safety
Downing Street	Fair Haven	1	0.1697196	5.8920722	Traffic/Road Safety
Whitney Avenue	Downtown	1	0.1703607	5.8698968	Traffic/Road Safety
Eld Street	Downtown	1	0.1776704	5.6284003	Traffic/Road Safety
Waterfront Street	Annex	1	0.1805362	5.5390555	Traffic/Road Safety
Chapel Street	West River	1	0.2004394	4.9890383	Traffic/Road Safety
College Street	Downtown	2	0.4274058	4.6793936	Traffic/Road Safety
Greenwich Avenue	Hill	1	0.2219064	4.5064055	Traffic/Road Safety
Norton Street	Edgewood	1	0.2352372	4.2510284	Traffic/Road Safety
Livingston Street	East Rock	2	0.5061122	3.9516929	Traffic/Road Safety
Orange Street	East Rock	3	0.7671879	3.9103849	Traffic/Road Safety
Saint Ronan Street	Prospect Hill	1	0.2629210	3.8034246	Traffic/Road Safety
Blake Street	Beaver Hills	1	0.2650407	3.7730052	Traffic/Road Safety
Trumbull Street	Downtown	2	0.5370371	3.7241375	Traffic/Road Safety
Lighthouse Road	East Shore	2	0.6076743	3.2912366	Traffic/Road Safety
Poplar Street	Fair Haven	1	0.3208611	3.1166137	Traffic/Road Safety
Edwards Street	East Rock	2	0.6522110	3.0664921	Traffic/Road Safety
Townsend Avenue	Annex	1	0.3407540	2.9346680	Traffic/Road Safety
Mitchell Drive	East Rock	1	0.3423740	2.9207828	Traffic/Road Safety
Willow Street	East Rock	3	1.0397909	2.8851955	Traffic/Road Safety
State Street	Wooster Square/Mill River	1	0.3524380	2.8373787	Traffic/Road Safety
Whitney Avenue	East Rock	1	0.3779844	2.6456117	Traffic/Road Safety
Blatchley Avenue	Fair Haven	1	0.3811083	2.6239262	Traffic/Road Safety
Burwell Street	Annex	1	0.3840501	2.6038271	Traffic/Road Safety
Prospect Street	Prospect Hill	1	0.3842830	2.6022488	Traffic/Road Safety

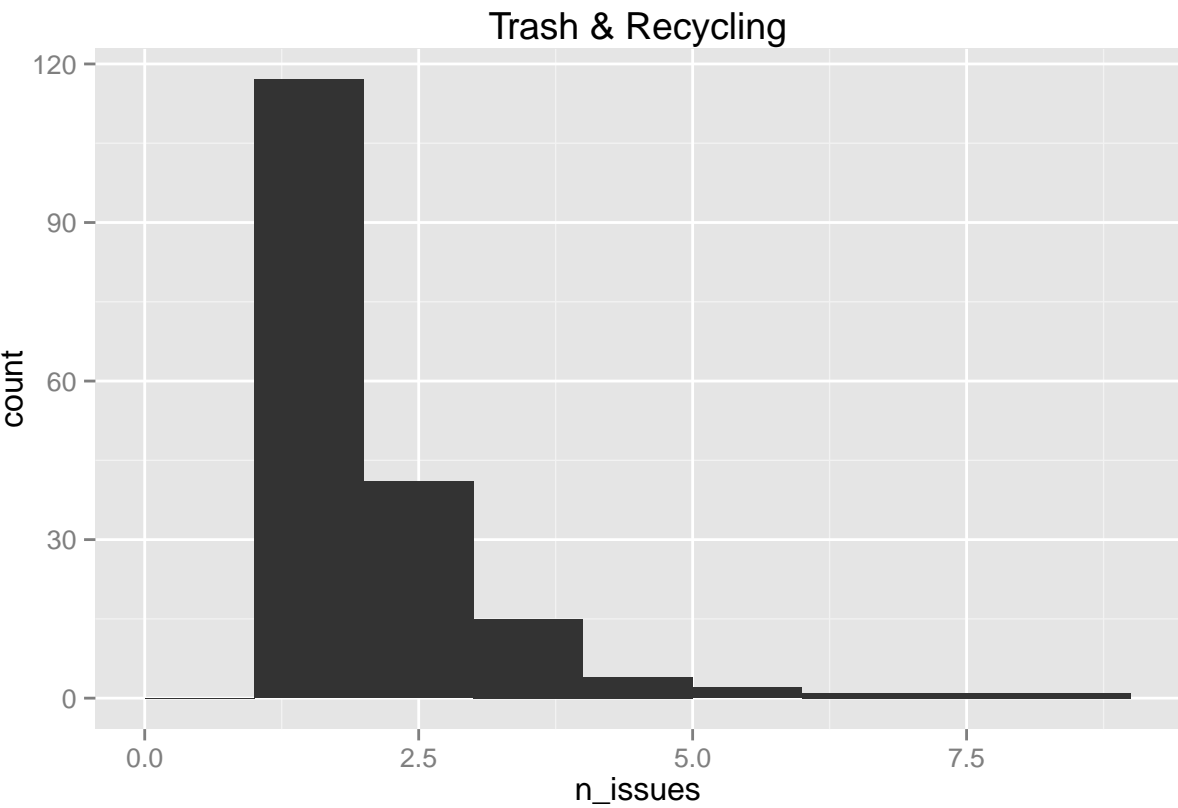
street_name	neighborhood	n_issues	street_length	issues_per_mile	request_type
Crescent Street	Beaver Hills	2	0.7721049	2.5903215	Traffic/Road Safety
West Rock Avenue	Westville	1	0.4035379	2.4780820	Traffic/Road Safety
Church Street	Downtown	1	0.4395389	2.2751117	Traffic/Road Safety
Lenox Street	Fair Haven Heights	1	0.4395843	2.2748765	Traffic/Road Safety
Wooster Street	Wooster Square/Mill River	1	0.4859004	2.0580350	Traffic/Road Safety
Fountain Street	Amity	2	1.0550222	1.8956947	Traffic/Road Safety
Chapel Street	Downtown	2	1.0692090	1.8705417	Traffic/Road Safety
Yale Avenue	Westville	1	0.5402933	1.8508465	Traffic/Road Safety
Whalley Avenue	Westville	1	0.5515371	1.8131146	Traffic/Road Safety
Ferry Street	Fair Haven	1	0.5579110	1.7924004	Traffic/Road Safety
Orange Street	Downtown	1	0.5766699	1.7340944	Traffic/Road Safety
Whalley Avenue	Edgewood	1	0.5833796	1.7141497	Traffic/Road Safety
Munson Street	Dixwell	1	0.5891622	1.6973255	Traffic/Road Safety
Bishop Street	East Rock	1	0.5907038	1.6928959	Traffic/Road Safety
Glen Road	Beaver Hills	1	0.5973037	1.6741902	Traffic/Road Safety
Long Wharf Drive	Long Wharf	2	1.2041590	1.6609102	Traffic/Road Safety
Edgewood Avenue	Dwight	1	0.6831305	1.4638493	Traffic/Road Safety
Fort Hale Road	East Shore	1	0.7290797	1.3715921	Traffic/Road Safety
Front Street	Fair Haven	1	0.8335743	1.1996531	Traffic/Road Safety
George Street	Downtown	1	0.8539665	1.1710062	Traffic/Road Safety
Pine Street	Fair Haven	1	0.8963490	1.1156369	Traffic/Road Safety
Townsend Avenue	East Shore	1	0.9019680	1.1086868	Traffic/Road Safety
Chapel Street	Wooster Square/Mill River	1	1.0136879	0.9864970	Traffic/Road Safety
Russell Street	Fair Haven Heights	1	1.0493334	0.9529860	Traffic/Road Safety
Fountain Street	Westville	1	1.2172971	0.8214921	Traffic/Road Safety
Grand Avenue	Fair Haven	1	1.3560422	0.7374402	Traffic/Road Safety
Forbes Avenue	Annex	1	1.4139329	0.7072471	Traffic/Road Safety
Middletown Avenue	Quinnipiac	1	1.6784178	0.5957992	Traffic/Road Safety
Main Street	Annex	1	NA	NA	Traffic/Road Safety



street_name	neighborhood	n_issues	street_length	issues_per_mile	request_type
Church Street	Hill	1	0.0185821	53.815135	Traffic Signal / Pedestrian Signal
Dayton Street	Amity	1	0.0301614	33.154923	Traffic Signal / Pedestrian Signal
College Street	Hill	3	0.0974500	30.785017	Traffic Signal / Pedestrian Signal
Jefferson Street	Wooster Square/Mill River	1	0.0527551	18.955528	Traffic Signal / Pedestrian Signal
Ferry Street	East Rock	1	0.0540303	18.508128	Traffic Signal / Pedestrian Signal
Chestnut Street	Wooster Square/Mill River	1	0.0645434	15.493447	Traffic Signal / Pedestrian Signal

street_name	neighborhood	n_issues	street_length	issues_per_mile	request_type
Winthrop Avenue	West River	2	0.1448926	13.803330	Traffic Signal / Pedestrian Signal
Whitney Avenue	Downtown	2	0.1703607	11.739794	Traffic Signal / Pedestrian Signal
Harrison Street	Westville	1	0.0920679	10.861553	Traffic Signal / Pedestrian Signal
Olive Street	Downtown	2	0.1956954	10.219964	Traffic Signal / Pedestrian Signal
Park Street	Hill	1	0.1057916	9.452543	Traffic Signal / Pedestrian Signal
Court Street	Downtown	3	0.3482619	8.614207	Traffic Signal / Pedestrian Signal
Whitney Avenue	East Rock	3	0.3779844	7.936835	Traffic Signal / Pedestrian Signal
Davis Street	Amity	1	0.1265928	7.899343	Traffic Signal / Pedestrian Signal
State Street	Downtown	5	0.6486321	7.708530	Traffic Signal / Pedestrian Signal
Blake Street	Westville	1	0.1393396	7.176708	Traffic Signal / Pedestrian Signal
Church Street	Downtown	3	0.4395389	6.825335	Traffic Signal / Pedestrian Signal
Orchard Street	Dixwell	2	0.3026640	6.607987	Traffic Signal / Pedestrian Signal
Winthrop Avenue	Edgewood	1	0.1845038	5.419942	Traffic Signal / Pedestrian Signal
James Street	Fair Haven	2	0.3708896	5.392441	Traffic Signal / Pedestrian Signal
Chapel Street	West River	1	0.2004394	4.989038	Traffic Signal / Pedestrian Signal
Valley Street	West Rock	1	0.2039795	4.902453	Traffic Signal / Pedestrian Signal
Temple Street	Downtown	3	0.6225582	4.818827	Traffic Signal / Pedestrian Signal
Union Avenue	Long Wharf	1	0.2096616	4.769591	Traffic Signal / Pedestrian Signal
College Street	Downtown	2	0.4274058	4.679394	Traffic Signal / Pedestrian Signal
Chapel Street	Downtown	5	1.0692090	4.676354	Traffic Signal / Pedestrian Signal
Whitney Avenue	Prospect Hill	1	0.2216697	4.511217	Traffic Signal / Pedestrian Signal
Greenwich Avenue	Hill	1	0.2219064	4.506405	Traffic Signal / Pedestrian Signal
Prospect Street	Downtown	1	0.2393937	4.177219	Traffic Signal / Pedestrian Signal
Fair Street	Downtown	1	0.2555148	3.913667	Traffic Signal / Pedestrian Signal
Audubon Street	Downtown	1	0.2578558	3.878137	Traffic Signal / Pedestrian Signal
Yale Avenue	Westville	2	0.5402933	3.701693	Traffic Signal / Pedestrian Signal
Quinnipiac Avenue	Fair Haven Heights	2	0.5547728	3.605080	Traffic Signal / Pedestrian Signal
Dixwell Avenue	Newhallville	1	0.2788937	3.585596	Traffic Signal / Pedestrian Signal
Dixwell Avenue	Dixwell	1	0.2801822	3.569106	Traffic Signal / Pedestrian Signal
George Street	Downtown	3	0.8539665	3.513018	Traffic Signal / Pedestrian Signal
Orange Street	Downtown	2	0.5766699	3.468189	Traffic Signal / Pedestrian Signal
Park Street	Downtown	1	0.3078484	3.248352	Traffic Signal / Pedestrian Signal
Division Street	Prospect Hill	1	0.3133297	3.191526	Traffic Signal / Pedestrian Signal
State Street	East Rock	1	0.3186086	3.138647	Traffic Signal / Pedestrian Signal
Dover Street	Fair Haven	1	0.3421907	2.922347	Traffic Signal / Pedestrian Signal
Mitchell Drive	East Rock	1	0.3423740	2.920783	Traffic Signal / Pedestrian Signal
Howard Avenue	Hill	2	0.7518806	2.659997	Traffic Signal / Pedestrian Signal
Huntington Street	Prospect Hill	2	0.7780186	2.570633	Traffic Signal / Pedestrian Signal
York Street	Downtown	1	0.4029923	2.481437	Traffic Signal / Pedestrian Signal
Fountain Street	Westville	3	1.2172971	2.464476	Traffic Signal / Pedestrian Signal
Forest Road	Westville	1	0.4252357	2.351637	Traffic Signal / Pedestrian Signal
Crown Street	Downtown	2	0.8791276	2.274983	Traffic Signal / Pedestrian Signal
Central Avenue	Westville	1	0.4902698	2.039693	Traffic Signal / Pedestrian Signal
Willow Street	East Rock	2	1.0397909	1.923464	Traffic Signal / Pedestrian Signal
Division Street	Newhallville	1	0.5201737	1.922435	Traffic Signal / Pedestrian Signal
Ferry Street	Fair Haven	1	0.5579110	1.792400	Traffic Signal / Pedestrian Signal
Sylvan Avenue	Hill	1	0.5747179	1.739984	Traffic Signal / Pedestrian Signal
Whalley Avenue	Edgewood	1	0.5833796	1.714150	Traffic Signal / Pedestrian Signal
Davenport Avenue	Hill	1	0.5847153	1.710234	Traffic Signal / Pedestrian Signal
Chapel Street	Edgewood	1	0.5999659	1.666762	Traffic Signal / Pedestrian Signal
Long Wharf Drive	Long Wharf	2	1.2041590	1.660910	Traffic Signal / Pedestrian Signal
Lighthouse Road	East Shore	1	0.6076743	1.645618	Traffic Signal / Pedestrian Signal
Whalley Avenue	Dwight	1	0.6390170	1.564904	Traffic Signal / Pedestrian Signal
Edgewood Avenue	Dwight	1	0.6831305	1.463849	Traffic Signal / Pedestrian Signal
South Frontage Road	Hill	1	0.7092947	1.409851	Traffic Signal / Pedestrian Signal
Goffe Street	Dixwell	1	0.7134917	1.401558	Traffic Signal / Pedestrian Signal
Grand Avenue	Wooster Square/Mill River	1	0.7896551	1.266376	Traffic Signal / Pedestrian Signal
Elm Street	Downtown	1	0.8568449	1.167072	Traffic Signal / Pedestrian Signal
Chapel Street	Fair Haven	1	0.8931023	1.119693	Traffic Signal / Pedestrian Signal
Townsend Avenue	East Shore	1	0.9019680	1.108687	Traffic Signal / Pedestrian Signal
Bassett Street	Newhallville	1	0.9234430	1.082904	Traffic Signal / Pedestrian Signal
Sargent Drive	Long Wharf	1	0.9633777	1.038015	Traffic Signal / Pedestrian Signal
Edwards Street		1	NA	NA	Traffic Signal / Pedestrian Signal
Sherman Avenue	Edgewood	1	NA	NA	Traffic Signal / Pedestrian Signal

street_name	neighborhood	n_issues	street_length	issues_per_mile	request_type
State Street		1	NA	NA	Traffic Signal / Pedestrian Signal

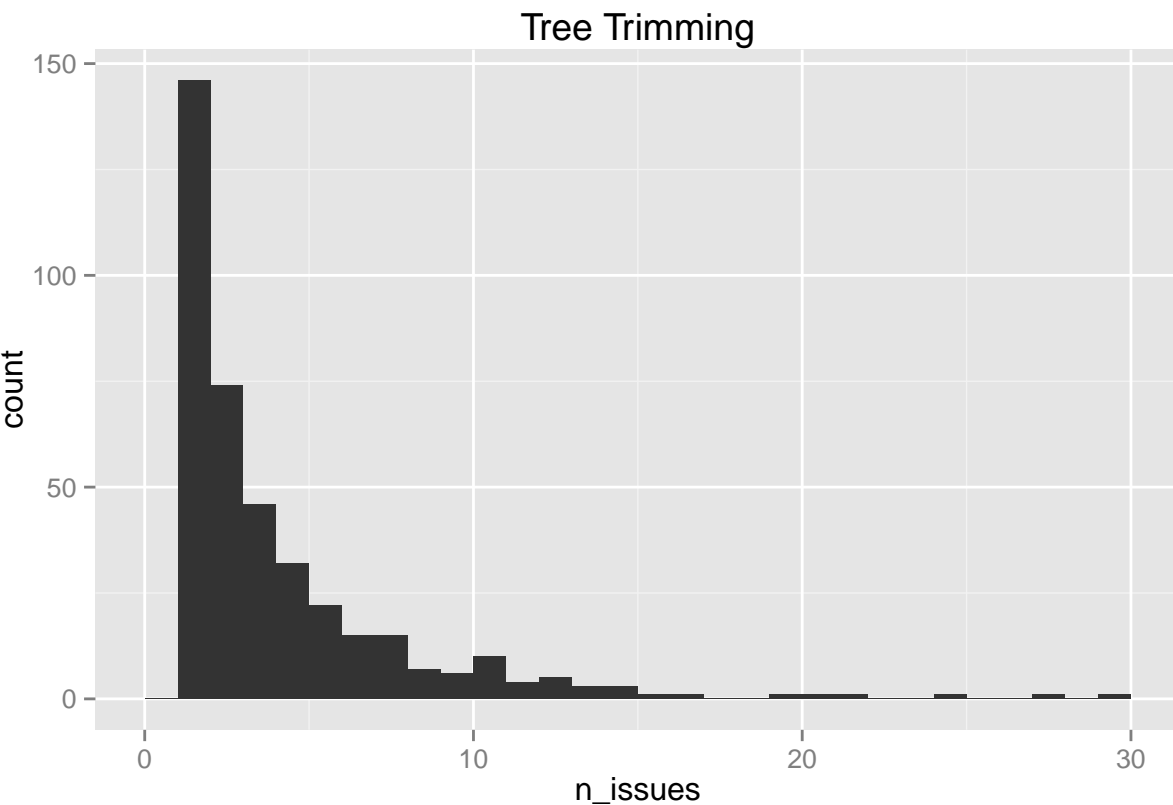


street_name	neighborhood	n_issues	street_length	issues_per_mile	request_type
Cherry Ann Street	Newhallville	1	0.0050746	197.0604644	Trash & Recycling
West Hills Road	Amity	1	0.0228917	43.6840037	Trash & Recycling
Dayton Street	Amity	1	0.0301614	33.1549230	Trash & Recycling
Young Street	Beaver Hills	3	0.0923668	32.4792124	Trash & Recycling
Maltby Place	Fair Haven	1	0.0377200	26.5111490	Trash & Recycling
Clifton Street	Quinnipiac	1	0.0425857	23.4820467	Trash & Recycling
Huntington Road	East Shore	1	0.0451659	22.1406167	Trash & Recycling
Dixwell Avenue	Newhallville	6	0.2788937	21.5135760	Trash & Recycling
Pearl Street	Downtown	1	0.0473597	21.1149878	Trash & Recycling
Hilltop Road	Amity	3	0.1426086	21.0365944	Trash & Recycling
Chapel Street	West River	4	0.2004394	19.9561533	Trash & Recycling
Hallock Street	Hill	4	0.2060594	19.4118791	Trash & Recycling
Pine Rock Road	Beaver Hills	2	0.1047157	19.0993399	Trash & Recycling
Jefferson Street	Wooster Square/Mill River	1	0.0527551	18.9555283	Trash & Recycling
Arthur Street	Hill	1	0.0578624	17.2823810	Trash & Recycling
Vista Terrace	Westville	2	0.1280661	15.6169308	Trash & Recycling
Salem Street	Hill	1	0.0664864	15.0406689	Trash & Recycling
Winchester Avenue	Dixwell	3	0.2075273	14.4559267	Trash & Recycling
Gilnock Drive	Westville	1	0.0693113	14.4276599	Trash & Recycling
Wooster Street	Wooster Square/Mill River	7	0.4859004	14.4062449	Trash & Recycling
Ellsworth Avenue	West River	1	0.0715905	13.9683271	Trash & Recycling
Lines Street	Hill	1	0.0736415	13.5792935	Trash & Recycling
Greenwich Avenue	Hill	3	0.2219064	13.5192165	Trash & Recycling
Lynwood Place	Downtown	1	0.0741889	13.4791030	Trash & Recycling
Norton Street	Beaver Hills	2	0.1578577	12.6696357	Trash & Recycling
Hemingway Place	Quinnipiac	2	0.1631046	12.2620700	Trash & Recycling
Judson Avenue	West River	4	0.3439035	11.6311681	Trash & Recycling
Lyon Street	Wooster Square/Mill River	2	0.1832697	10.9128771	Trash & Recycling
Howe Street	Dwight	3	0.2791614	10.7464710	Trash & Recycling
Oak Ridge Drive	Quinnipiac	1	0.0960753	10.4085066	Trash & Recycling
Wilcox Place	Fair Haven	1	0.0969035	10.3195453	Trash & Recycling
Elaine Terrace	Annex	1	0.0973232	10.2750404	Trash & Recycling
Mechanic Street	East Rock	2	0.1973588	10.1338270	Trash & Recycling
Concord Street	East Shore	5	0.4973774	10.0527279	Trash & Recycling

street_name	neighborhood	n_issues	street_length	issues_per_mile	request_type
Orchard Street	Dixwell	3	0.3026640	9.9119800	Trash & Recycling
Cedar Hill Avenue	East Rock	1	0.1098873	9.1002365	Trash & Recycling
Townsend Avenue	East Shore	8	0.9019680	8.8694941	Trash & Recycling
Revere Street	Fair Haven Heights	1	0.1153553	8.6688727	Trash & Recycling
Wellington Road	Beaver Hills	1	0.1168574	8.5574420	Trash & Recycling
Button Street	Hill	1	0.1170219	8.5454090	Trash & Recycling
Norton Street	Edgewood	2	0.2352372	8.5020568	Trash & Recycling
Harrington Avenue	Annex	1	0.1176195	8.5019912	Trash & Recycling
Huntington Avenue	Annex	1	0.1180665	8.4698003	Trash & Recycling
Morris Avenue	East Shore	1	0.1185613	8.4344554	Trash & Recycling
Arden Street	East Shore	1	0.1206380	8.2892615	Trash & Recycling
Redfield Street	Hill	1	0.1229751	8.1317283	Trash & Recycling
Elliot Street	Hill	1	0.1242936	8.0454694	Trash & Recycling
Willis Street	Newhallville	2	0.2512949	7.9587767	Trash & Recycling
Davis Street	Amity	1	0.1265928	7.8993427	Trash & Recycling
Hurlburt Street	Hill	1	0.1269610	7.8764362	Trash & Recycling
Nelson Street	East Shore	1	0.1281936	7.8007019	Trash & Recycling
Hard Street	West Rock	1	0.1307072	7.6506898	Trash & Recycling
West Rock Avenue	Westville	3	0.4035379	7.4342460	Trash & Recycling
Ellsworth Avenue	Edgewood	2	0.2692809	7.4271874	Trash & Recycling
Clinton Avenue	Fair Haven	2	0.2820954	7.0897989	Trash & Recycling
Ley Street	East Shore	2	0.2839210	7.0442134	Trash & Recycling
Oakley Street	Annex	1	0.1421289	7.0358664	Trash & Recycling
Anderson Street	East Rock	1	0.1429500	6.9954519	Trash & Recycling
Lexington Avenue	Fair Haven Heights	4	0.5997140	6.6698465	Trash & Recycling
Howard Avenue	Hill	5	0.7518806	6.6499924	Trash & Recycling
Curtis Drive	Westville	3	0.4545375	6.6001156	Trash & Recycling
Arch Street	Hill	1	0.1525654	6.5545676	Trash & Recycling
Vernon Street	Hill	1	0.1548000	6.4599501	Trash & Recycling
East Street	Wooster Square/Mill River	2	0.3109830	6.4312195	Trash & Recycling
Fountain Terrace	Westville	1	0.1580052	6.3289069	Trash & Recycling
Bellevue Road	Beaver Hills	2	0.3176761	6.2957204	Trash & Recycling
Stimson Road	Beaver Hills	1	0.1601223	6.2452275	Trash & Recycling
Tilton Street	Dixwell	1	0.1608027	6.2187994	Trash & Recycling
Winthrop Avenue	Beaver Hills	2	0.3315126	6.0329537	Trash & Recycling
Dwight Street	Dwight	2	0.3353290	5.9642919	Trash & Recycling
Roydon Road	Beaver Hills	1	0.1686189	5.9305326	Trash & Recycling
Melrose Drive	Quinnipiac	1	0.1694201	5.9024868	Trash & Recycling
Downing Street	Fair Haven	1	0.1697196	5.8920722	Trash & Recycling
Townsend Avenue	Annex	2	0.3407540	5.8693360	Trash & Recycling
Hallock Avenue	Hill	1	0.1719505	5.8156260	Trash & Recycling
Nicoll Street	East Rock	2	0.3493867	5.7243171	Trash & Recycling
Eastern Street	Fair Haven Heights	2	0.3622149	5.5215844	Trash & Recycling
Brownell Street	Edgewood	1	0.1814070	5.5124675	Trash & Recycling
Winthrop Avenue	Edgewood	1	0.1845038	5.4199419	Trash & Recycling
James Street	Fair Haven	2	0.3708896	5.3924408	Trash & Recycling
Bishop Street	East Rock	3	0.5907038	5.0786878	Trash & Recycling
Judwin Avenue	Westville	3	0.5927162	5.0614439	Trash & Recycling
Shelton Avenue	Newhallville	2	0.3973607	5.0332104	Trash & Recycling
Chapel Street	Edgewood	3	0.5999659	5.0002844	Trash & Recycling
Hobart Street	Edgewood	1	0.2008622	4.9785388	Trash & Recycling
Orchard Street	Dwight	1	0.2057226	4.8609135	Trash & Recycling
Parkside Drive	Amity	1	0.2059510	4.8555228	Trash & Recycling
Pendleton Street	Edgewood	1	0.2065789	4.8407662	Trash & Recycling
Monroe Street	Fair Haven	1	0.2076276	4.8163157	Trash & Recycling
Woodward Avenue	Annex	2	0.4303357	4.6475340	Trash & Recycling
Edwards Street	East Rock	3	0.6522110	4.5997382	Trash & Recycling
Read Street	Newhallville	2	0.4366729	4.5800868	Trash & Recycling
Springside Avenue	West Rock	2	0.4417680	4.5272629	Trash & Recycling
Mountain Road	Amity	1	0.2216511	4.5115946	Trash & Recycling
Whitney Avenue	Prospect Hill	1	0.2216697	4.5112175	Trash & Recycling
2nd Street	Hill	1	0.2257039	4.4305845	Trash & Recycling
Warwick Street	Annex	1	0.2263308	4.4183107	Trash & Recycling
Brewster Street	Newhallville	1	0.2337633	4.2778307	Trash & Recycling

street_name	neighborhood	n_issues	street_length	issues_per_mile	request_type
Nash Street	East Rock	1	0.2373071	4.2139488	Trash & Recycling
Stanley Street	Edgewood	1	0.2378528	4.2042815	Trash & Recycling
Rock Street	East Rock	1	0.2431253	4.1131056	Trash & Recycling
Cottage Street	East Rock	2	0.4867059	4.1092577	Trash & Recycling
Alston Avenue	Westville	1	0.2456260	4.0712305	Trash & Recycling
Clark Street	East Rock	1	0.2535524	3.9439575	Trash & Recycling
Seneca Road	Amity	1	0.2570471	3.8903380	Trash & Recycling
Sea Street	Hill	2	0.5185995	3.8565409	Trash & Recycling
Truman Street	Hill	1	0.2601054	3.8445949	Trash & Recycling
Admiral Street	Dixwell	1	0.2637342	3.7916967	Trash & Recycling
Summit Street	Fair Haven Heights	1	0.2704750	3.6972000	Trash & Recycling
Pearl Street	East Rock	1	0.2708955	3.6914601	Trash & Recycling
Pope Street	East Shore	1	0.2720676	3.6755567	Trash & Recycling
Kohary Drive	Westville	1	0.2739793	3.6499103	Trash & Recycling
Westerleigh Road	Amity	1	0.2838442	3.5230600	Trash & Recycling
Crown Street	Downtown	3	0.8791276	3.4124739	Trash & Recycling
Knollwood Drive	Westville	1	0.2937009	3.4048246	Trash & Recycling
Munson Street	Dixwell	2	0.5891622	3.3946510	Trash & Recycling
Saint John Street	Wooster Square/Mill River	1	0.2985548	3.3494691	Trash & Recycling
Essex Street	Fair Haven Heights	1	0.2987891	3.3468424	Trash & Recycling
Marvelwood Drive	Westville	1	0.3018278	3.3131474	Trash & Recycling
Park Street	Downtown	1	0.3078484	3.2483524	Trash & Recycling
Canner Street	East Rock	2	0.6225430	3.2126292	Trash & Recycling
Hemlock Road	Westville	1	0.3148510	3.1761054	Trash & Recycling
Valley Street	Amity	2	0.6360963	3.1441780	Trash & Recycling
State Street	East Rock	1	0.3186086	3.1386470	Trash & Recycling
Poplar Street	Fair Haven	1	0.3208611	3.1166137	Trash & Recycling
State Street	Downtown	2	0.6486321	3.0834120	Trash & Recycling
Exchange Street	Fair Haven	3	0.9840836	3.0485213	Trash & Recycling
Carlisle Street	Hill	1	0.3322039	3.0101992	Trash & Recycling
Sherman Avenue	Dixwell	1	0.3360421	2.9758180	Trash & Recycling
George Street	West River	2	0.6727236	2.9729894	Trash & Recycling
Peat Meadow Road	Annex	1	0.3410343	2.9322566	Trash & Recycling
Market Street	Fair Haven	1	0.3474226	2.8783385	Trash & Recycling
Court Street	Downtown	1	0.3482619	2.8714022	Trash & Recycling
State Street	Wooster Square/Mill River	1	0.3524380	2.8373787	Trash & Recycling
Lawrence Street	East Rock	2	0.7099764	2.8169950	Trash & Recycling
Cedar Street	Hill	1	0.3605580	2.7734790	Trash & Recycling
Kenny Drive	Quinnipiac	1	0.3701722	2.7014453	Trash & Recycling
Dyer Street	Beaver Hills	2	0.7525483	2.6576367	Trash & Recycling
Smith Avenue	Quinnipiac	1	0.3818222	2.6190199	Trash & Recycling
Orange Street	East Rock	2	0.7671879	2.6069233	Trash & Recycling
Prospect Street	Prospect Hill	1	0.3842830	2.6022488	Trash & Recycling
Rock Creek Road	Amity	1	0.3951398	2.5307501	Trash & Recycling
Ray Road	Westville	1	0.4009101	2.4943248	Trash & Recycling
Frank Street	Hill	1	0.4057516	2.4645622	Trash & Recycling
Elm Street	Edgewood	2	0.8212605	2.4352810	Trash & Recycling
Lenox Street	Fair Haven Heights	1	0.4395843	2.2748765	Trash & Recycling
Fairfield Street	Amity	2	0.8798249	2.2731797	Trash & Recycling
Hemingway Street	Fair Haven Heights	1	0.4424296	2.2602466	Trash & Recycling
Canner Street	Prospect Hill	1	0.4435559	2.2545071	Trash & Recycling
Barnes Avenue	Quinnipiac	1	0.4487888	2.2282196	Trash & Recycling
Portsea Street	Hill	1	0.4491265	2.2265440	Trash & Recycling
Quinnipiac Avenue	Quinnipiac	3	1.3831448	2.1689702	Trash & Recycling
Central Avenue	Westville	1	0.4902698	2.0396933	Trash & Recycling
Oliver Road	Westville	1	0.4975069	2.0100225	Trash & Recycling
Chapel Street	Westville	2	1.0007034	1.9985941	Trash & Recycling
Chapel Street	Wooster Square/Mill River	2	1.0136879	1.9729939	Trash & Recycling
Fountain Street	Amity	2	1.0550222	1.8956947	Trash & Recycling
Chapel Street	Dwight	1	0.5592869	1.7879911	Trash & Recycling
Weybosset Street	Quinnipiac	1	0.5705584	1.7526690	Trash & Recycling
Stevenson Road	Westville	1	0.5723197	1.7472751	Trash & Recycling
Hazel Street	Newhallville	1	0.5753380	1.7381088	Trash & Recycling
Fountain Street	Westville	2	1.2172971	1.6429842	Trash & Recycling

street_name	neighborhood	n_issues	street_length	issues_per_mile	request_type
Goffe Terrace	Beaver Hills	1	0.6295469	1.5884439	Trash & Recycling
Clay Street	Fair Haven	1	0.6344901	1.5760688	Trash & Recycling
Maple Street	Edgewood	1	0.6464157	1.5469922	Trash & Recycling
Columbus Avenue	Hill	2	1.3543179	1.4767582	Trash & Recycling
Grand Avenue	Fair Haven	2	1.3560422	1.4748804	Trash & Recycling
Saltonstall Avenue	Fair Haven	1	0.6818528	1.4665922	Trash & Recycling
Derby Avenue	West River	1	0.7036537	1.4211537	Trash & Recycling
West Elm Street	Westville	1	0.7095281	1.4093875	Trash & Recycling
Fort Hale Road	East Shore	1	0.7290797	1.3715921	Trash & Recycling
Grand Avenue	Wooster Square/Mill River	1	0.7896551	1.2663756	Trash & Recycling
Chapel Street	Fair Haven	1	0.8931023	1.1196926	Trash & Recycling
Pine Street	Fair Haven	1	0.8963490	1.1156369	Trash & Recycling
Edgewood Avenue	Westville	1	0.9198778	1.0871009	Trash & Recycling
Whalley Avenue	Amity	1	0.9397124	1.0641554	Trash & Recycling
Russell Street	Fair Haven Heights	1	1.0493334	0.9529860	Trash & Recycling
Chapel Street	Downtown	1	1.0692090	0.9352708	Trash & Recycling
Middletown Avenue	Quinnipiac	1	1.6784178	0.5957992	Trash & Recycling
Dyer Street	Downtown	1	NA	NA	Trash & Recycling
Warwick Street	Fair Haven Heights	1	NA	NA	Trash & Recycling
Whalley Avenue	Dixwell	1	NA	NA	Trash & Recycling



street_name	neighborhood	n_issues	street_length	issues_per_mile	request_type
Mansfield Street	Downtown	5	0.0006412	7798.095919	Tree Trimming
Spring Street	Hill	4	0.0237186	168.643671	Tree Trimming
West Prospect Street	Amity	7	0.0511811	136.769302	Tree Trimming
Shelton Avenue	Dixwell	1	0.0074493	134.241390	Tree Trimming
Hughes Place	Wooster Square/Mill River	3	0.0227045	132.132395	Tree Trimming
Willis Street	Newhallville	24	0.2512949	95.505320	Tree Trimming
Vine Street	Hill	2	0.0211825	94.417607	Tree Trimming
Greenwood Street	Hill	3	0.0320115	93.716179	Tree Trimming
Miller Street	West River	2	0.0258352	77.413716	Tree Trimming
Young Street	Beaver Hills	7	0.0923668	75.784829	Tree Trimming
Upton Terrace	Annex	6	0.0804239	74.604703	Tree Trimming
Farren Avenue	Annex	9	0.1280419	70.289501	Tree Trimming
Mansfield Street	Dixwell	7	0.1081169	64.744725	Tree Trimming
Pardee Place	Amity	1	0.0156728	63.804803	Tree Trimming
Nash Street	East Rock	14	0.2373071	58.995284	Tree Trimming

street_name	neighborhood	n_issues	street_length	issues_per_mile	request_type
Auburn Street	West River	2	0.0339810	58.856456	Tree Trimming
Whittlesey Avenue	Beaver Hills	6	0.1033689	58.044528	Tree Trimming
Nicoll Street	East Rock	20	0.3493867	57.243171	Tree Trimming
Hervey Street	East Shore	13	0.2409162	53.960667	Tree Trimming
Maltby Place	Fair Haven	2	0.0377200	53.022298	Tree Trimming
Barnett Street	Westville	7	0.1385054	50.539543	Tree Trimming
Clinton Avenue	Fair Haven	14	0.2820954	49.628592	Tree Trimming
Greenwich Avenue	Hill	11	0.2219064	49.570460	Tree Trimming
Atwater Street	Fair Haven	12	0.2431367	49.354953	Tree Trimming
Winchester Avenue	Dixwell	10	0.2075273	48.186422	Tree Trimming
County Street	Dixwell	11	0.2289977	48.035410	Tree Trimming
Shelton Avenue	Newhallville	19	0.3973607	47.815499	Tree Trimming
Elizabeth Ann Drive	East Shore	6	0.1353908	44.316152	Tree Trimming
Stimson Road	Beaver Hills	7	0.1601223	43.716592	Tree Trimming
Hyde Street	East Shore	6	0.1399378	42.876206	Tree Trimming
Olive Street	Wooster Square/Mill River	1	0.0236420	42.297674	Tree Trimming
Dickerman Street	Dixwell	10	0.2394817	41.756836	Tree Trimming
Poplar Street	Fair Haven	13	0.3208611	40.515978	Tree Trimming
Emerson Street	Westville	3	0.0744940	40.271685	Tree Trimming
Arch Street	Hill	6	0.1525654	39.327406	Tree Trimming
Carmel Street	Beaver Hills	5	0.1279147	39.088556	Tree Trimming
Pendleton Street	Edgewood	8	0.2065789	38.726129	Tree Trimming
Winchester Avenue	Prospect Hill	8	0.2070795	38.632514	Tree Trimming
Howard Avenue	Hill	29	0.7518806	38.569956	Tree Trimming
Perkins Street	Fair Haven	3	0.0789482	37.999607	Tree Trimming
Ellsworth Avenue	Beaver Hills	16	0.4252091	37.628546	Tree Trimming
Sheffield Avenue	Prospect Hill	7	0.1877586	37.281915	Tree Trimming
Howe Street	Downtown	2	0.0571212	35.013293	Tree Trimming
Revere Street	Fair Haven Heights	4	0.1153553	34.675491	Tree Trimming
Lewis Street	Fair Haven	1	0.0293926	34.022135	Tree Trimming
Huntington Avenue	Annex	4	0.1180665	33.879201	Tree Trimming
James Street	Fair Haven	12	0.3708896	32.354645	Tree Trimming
Dixwell Avenue	Newhallville	9	0.2788937	32.270364	Tree Trimming
Roger White Drive	Beaver Hills	10	0.3109555	32.158947	Tree Trimming
Whitney Avenue	East Rock	12	0.3779844	31.747340	Tree Trimming
Porter Street	West River	3	0.0951061	31.543708	Tree Trimming
Hotchkiss Street	Edgewood	2	0.0634358	31.527947	Tree Trimming
Hurlburt Street	Hill	4	0.1269610	31.505745	Tree Trimming
Winthrop Avenue	Beaver Hills	10	0.3315126	30.164769	Tree Trimming
Dwight Street	Dwight	10	0.3353290	29.821459	Tree Trimming
Norton Street	Edgewood	7	0.2352372	29.757199	Tree Trimming
Donna Drive	Quinnipiac	4	0.1401044	28.550132	Tree Trimming
Auburn Street	Hill	1	0.0350755	28.509931	Tree Trimming
Winthrop Avenue	West River	4	0.1448926	27.606661	Tree Trimming
Orange Street	East Rock	21	0.7671879	27.372695	Tree Trimming
Dwight Street	West River	1	0.0370083	27.020935	Tree Trimming
Lynwood Place	Downtown	2	0.0741889	26.958206	Tree Trimming
Ferry Street	Fair Haven	15	0.5579110	26.886006	Tree Trimming
Rosewood Avenue	Fair Haven Heights	3	0.1120488	26.774049	Tree Trimming
Academy Street	Wooster Square/Mill River	1	0.0387836	25.784116	Tree Trimming
Edgewood Avenue	Downtown	3	0.1173954	25.554669	Tree Trimming
Sheldon Terrace	Prospect Hill	3	0.1184801	25.320704	Tree Trimming
Victory Drive	Amity	4	0.1596160	25.060137	Tree Trimming
Dixwell Avenue	Dixwell	7	0.2801822	24.983744	Tree Trimming
Chapel Street	West River	5	0.2004394	24.945192	Tree Trimming
Hopkins Drive	East Shore	1	0.0405178	24.680491	Tree Trimming
Brown Street	Wooster Square/Mill River	1	0.0407280	24.553150	Tree Trimming
Main Street	Fair Haven	2	0.0829057	24.123786	Tree Trimming
Alden Avenue	Westville	10	0.4243344	23.566321	Tree Trimming
Vista Terrace	Westville	3	0.1280661	23.425396	Tree Trimming
College Street	Downtown	10	0.4274058	23.396968	Tree Trimming
Lombard Street	Fair Haven	27	1.1650639	23.174694	Tree Trimming
Shepard Street	Newhallville	2	0.0877542	22.790927	Tree Trimming
Colony Road	Beaver Hills	7	0.3082192	22.711109	Tree Trimming



street_name	neighborhood	n_issues	street_length	issues_per_mile	request_type
Huntington Road	East Shore	1	0.0451659	22.140617	Tree Trimming
Foster Street	East Rock	8	0.3627332	22.054778	Tree Trimming
Harrison Street	Westville	2	0.0920679	21.723106	Tree Trimming
Beverly Road	Amity	5	0.2312253	21.623929	Tree Trimming
Stevens Street	Hill	3	0.1393639	21.526379	Tree Trimming
Castle Street	Fair Haven	4	0.1871949	21.368107	Tree Trimming
Pearl Street	Downtown	1	0.0473597	21.114988	Tree Trimming
Fairmont Avenue	Annex	6	0.2844030	21.096823	Tree Trimming
Beecher Place	East Shore	3	0.1448896	20.705417	Tree Trimming
Kneeland Road	Annex	1	0.0486570	20.552043	Tree Trimming
Mechanic Street	East Rock	4	0.1973588	20.267654	Tree Trimming
Kneeland Road	East Shore	5	0.2473367	20.215361	Tree Trimming
Barnes Avenue	Quinnipiac	9	0.4487888	20.053977	Tree Trimming
Boston Avenue	Annex	1	0.0503483	19.861653	Tree Trimming
Ann Street	Hill	3	0.1514036	19.814588	Tree Trimming
Lloyd Street	Fair Haven	4	0.2019659	19.805320	Tree Trimming
Monroe Street	Fair Haven	4	0.2076276	19.265263	Tree Trimming
Fountain Terrace	Westville	3	0.1580052	18.986721	Tree Trimming
Davenport Avenue	Hill	11	0.5847153	18.812574	Tree Trimming
Summit Street	Fair Haven Heights	5	0.2704750	18.486000	Tree Trimming
Central Avenue	Westville	9	0.4902698	18.357240	Tree Trimming
Chatham Street	Fair Haven	14	0.7696219	18.190750	Tree Trimming
Palmieri Avenue	Quinnipiac	2	0.1117958	17.889758	Tree Trimming
Chapel Street	Dwight	10	0.5592869	17.879911	Tree Trimming
Everit Street	East Rock	5	0.2798885	17.864259	Tree Trimming
Level Street	West Rock	1	0.0560711	17.834501	Tree Trimming
Downing Street	Fair Haven	3	0.1697196	17.676217	Tree Trimming
Cora Street	East Shore	1	0.0566914	17.639373	Tree Trimming
Welton Street	East Rock	2	0.1136363	17.600005	Tree Trimming
Long Hill Terrace	Westville	2	0.1158467	17.264191	Tree Trimming
Lawncrest Road	Amity	7	0.4109376	17.034216	Tree Trimming
Eld Street	Downtown	3	0.1776704	16.885201	Tree Trimming
Stanley Street	Edgewood	4	0.2378528	16.817126	Tree Trimming
Genesee Street	Amity	1	0.0601193	16.633592	Tree Trimming
West Division Street	Newhallville	2	0.1204707	16.601553	Tree Trimming
Cottage Street	East Rock	8	0.4867059	16.437031	Tree Trimming
Alston Avenue	Westville	4	0.2456260	16.284922	Tree Trimming
Woodward Avenue	Annex	7	0.4303357	16.266369	Tree Trimming
Tour Avenue	Westville	1	0.0615012	16.259845	Tree Trimming
Autumn Street	Prospect Hill	2	0.1244107	16.075793	Tree Trimming
East Rock Road	Prospect Hill	8	0.5000661	15.997886	Tree Trimming
Livingston Street	East Rock	8	0.5061122	15.806771	Tree Trimming
Carroll Street	Fair Haven Heights	1	0.0639655	15.633428	Tree Trimming
Newhall Street	Newhallville	4	0.2573993	15.540057	Tree Trimming
Edwards Street	East Rock	10	0.6522110	15.332461	Tree Trimming
Bishop Street	East Rock	9	0.5907038	15.236063	Tree Trimming
Alfred Street	East Shore	2	0.1322927	15.117996	Tree Trimming
Crescent Street	Dixwell	1	0.0668454	14.959899	Tree Trimming
West Rock Avenue	Westville	6	0.4035379	14.868492	Tree Trimming
Ellsworth Avenue	Edgewood	4	0.2692809	14.854375	Tree Trimming
Dover Street	Fair Haven	5	0.3421907	14.611736	Tree Trimming
Elm Street	Edgewood	12	0.8212605	14.611686	Tree Trimming
Edgehill Road	Prospect Hill	2	0.1378383	14.509752	Tree Trimming
Hall Street	East Shore	7	0.4851018	14.429960	Tree Trimming
Townsend Avenue	East Shore	13	0.9019680	14.412928	Tree Trimming
Woolsey Street	Fair Haven	6	0.4261201	14.080538	Tree Trimming
Hudson Street	Dixwell	1	0.0710989	14.064908	Tree Trimming
Ellsworth Avenue	West River	1	0.0715905	13.968327	Tree Trimming
Girard Avenue	East Shore	5	0.3667646	13.632721	Tree Trimming
Lines Street	Hill	1	0.0736415	13.579294	Tree Trimming
Hillside Avenue	Annex	2	0.1500292	13.330736	Tree Trimming
Rowe Street	Fair Haven	2	0.1500757	13.326611	Tree Trimming
Tyler Street	West River	1	0.0755413	13.237784	Tree Trimming
Dorman Street	Newhallville	3	0.2283221	13.139333	Tree Trimming

street_name	neighborhood	n_issues	street_length	issues_per_mile	request_type
Anthony Street	Amity	2	0.1532072	13.054218	Tree Trimming
Roosevelt Street	Quinnipiac	1	0.0770411	12.980093	Tree Trimming
Hubinger Street	Edgewood	2	0.1560082	12.819835	Tree Trimming
Watson Street	Newhallville	1	0.0784900	12.740481	Tree Trimming
Irving Street	West River	3	0.2368298	12.667326	Tree Trimming
Kimberly Avenue	Hill	5	0.3958840	12.629961	Tree Trimming
Bellevue Road	Beaver Hills	4	0.3176761	12.591441	Tree Trimming
Myron Street	East Shore	4	0.3229276	12.386679	Tree Trimming
Lake Place	Dixwell	2	0.1629253	12.275564	Tree Trimming
Bright Street	Fair Haven	1	0.0828362	12.072011	Tree Trimming
Concord Street	East Shore	6	0.4973774	12.063273	Tree Trimming
Bassett Street	Newhallville	11	0.9234430	11.911943	Tree Trimming
East Pearl Street	Fair Haven	2	0.1705197	11.728847	Tree Trimming
Sherman Avenue	West River	2	0.1714407	11.665839	Tree Trimming
Goodyear Street	Newhallville	1	0.0872803	11.457341	Tree Trimming
Lake Place	Downtown	1	0.0874829	11.430801	Tree Trimming
Saint Ronan Street	Prospect Hill	3	0.2629210	11.410274	Tree Trimming
Willard Street	Westville	6	0.5263154	11.400008	Tree Trimming
Plymouth Street	Hill	2	0.1755070	11.395558	Tree Trimming
Sherman Avenue	Dwight	2	0.1757774	11.378028	Tree Trimming
Blake Street	Beaver Hills	3	0.2650407	11.319016	Tree Trimming
Springside Avenue	West Rock	5	0.4417680	11.318157	Tree Trimming
Chapel Street	Downtown	12	1.0692090	11.223250	Tree Trimming
West Park Avenue	Edgewood	3	0.2679796	11.194883	Tree Trimming
Marion Street	East Shore	1	0.0894947	11.173842	Tree Trimming
Humphrey Street	East Rock	6	0.5382259	11.147736	Tree Trimming
Osborn Avenue	Beaver Hills	4	0.3592668	11.133788	Tree Trimming
Valley Street	Amity	7	0.6360963	11.004623	Tree Trimming
Wright Avenue	Amity	2	0.1820279	10.987327	Tree Trimming
Greenwood Street	West River	1	0.0912420	10.959864	Tree Trimming
Winthrop Avenue	Edgewood	2	0.1845038	10.839884	Tree Trimming
Howe Street	Dwight	3	0.2791614	10.746471	Tree Trimming
West Ivy Street	Newhallville	2	0.1913715	10.450878	Tree Trimming
Elaine Terrace	Annex	1	0.0973232	10.275040	Tree Trimming
Asylum Street	Hill	1	0.0997058	10.029508	Tree Trimming
Lexington Avenue	Fair Haven Heights	6	0.5997140	10.004770	Tree Trimming
Norwood Road	Quinnipiac	1	0.1023418	9.771177	Tree Trimming
East Street	Wooster Square/Mill River	3	0.3109830	9.646829	Tree Trimming
Division Street	Newhallville	5	0.5201737	9.612173	Tree Trimming
Portland Street	Quinnipiac	1	0.1041879	9.598045	Tree Trimming
Division Street	Prospect Hill	3	0.3133297	9.574579	Tree Trimming
Scranton Street	West River	3	0.3139225	9.556500	Tree Trimming
Pine Rock Road	Beaver Hills	1	0.1047157	9.549670	Tree Trimming
Russell Street	Fair Haven Heights	10	1.0493334	9.529860	Tree Trimming
Field Street	Amity	1	0.1050174	9.522234	Tree Trimming
Houston Street	Fair Haven	1	0.1052527	9.500947	Tree Trimming
State Street	East Rock	3	0.3186086	9.415941	Tree Trimming
Elm Street	Downtown	8	0.8568449	9.336579	Tree Trimming
Earl Street	Amity	1	0.1072484	9.324146	Tree Trimming
East Grand Avenue	Fair Haven Heights	6	0.6438653	9.318719	Tree Trimming
Yale Avenue	Westville	5	0.5402933	9.254232	Tree Trimming
East Rock Road	East Rock	3	0.3259498	9.203872	Tree Trimming
Upton Terrace	East Shore	4	0.4403664	9.083345	Tree Trimming
University Place	Dwight	1	0.1104890	9.050679	Tree Trimming
Englewood Drive	Westville	2	0.2216909	9.021568	Tree Trimming
Elmwood Road	Westville	2	0.2258883	8.853934	Tree Trimming
Bank Street	Amity	1	0.1141008	8.764177	Tree Trimming
Valley Street	Westville	1	0.1141193	8.762759	Tree Trimming
Judson Avenue	West River	3	0.3439035	8.723376	Tree Trimming
Whalley Avenue	Beaver Hills	4	0.4593522	8.707916	Tree Trimming
Ruby Street	Beaver Hills	1	0.1155855	8.651602	Tree Trimming
Sherland Avenue	Fair Haven Heights	1	0.1156844	8.644206	Tree Trimming
Button Street	Hill	1	0.1170219	8.545409	Tree Trimming
Lawrence Street	East Rock	6	0.7099764	8.450985	Tree Trimming

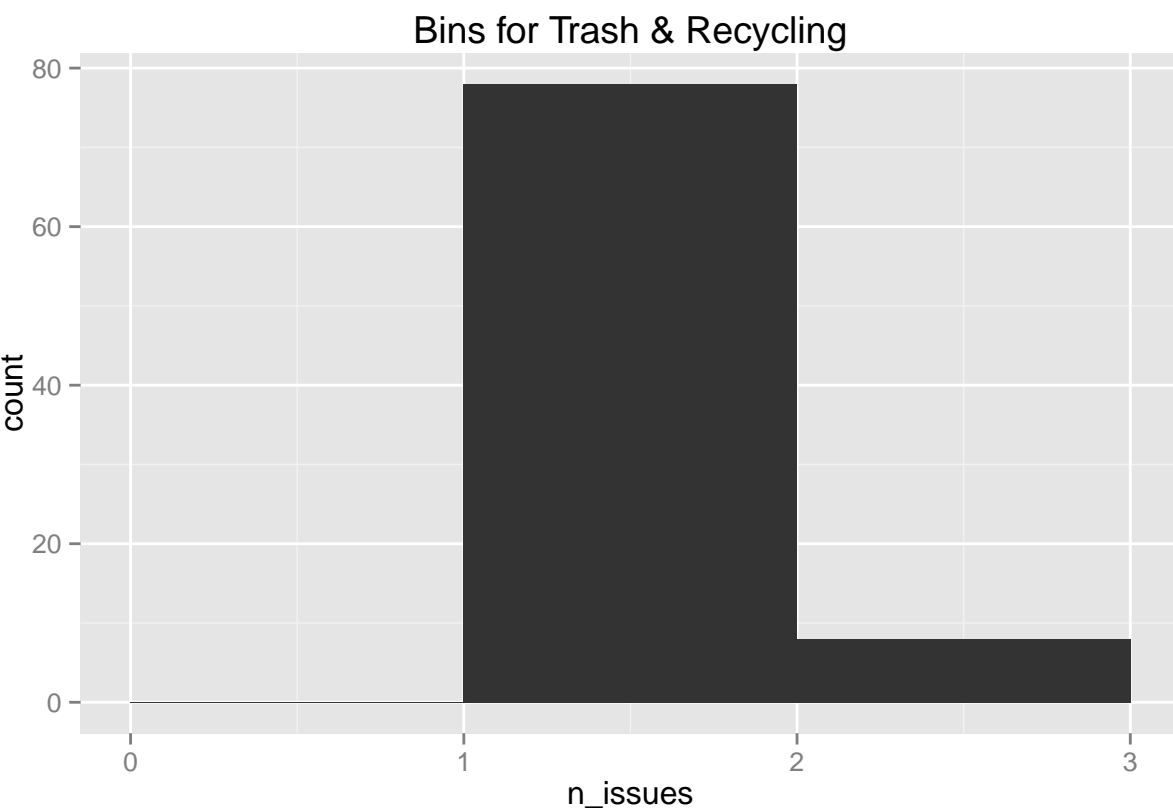
street_name	neighborhood	n_issues	street_length	issues_per_mile	request_type
High Street	Downtown	3	0.3592231	8.351356	Tree Trimming
Byron Place	Westville	1	0.1203152	8.311505	Tree Trimming
Arden Street	East Shore	1	0.1206380	8.289262	Tree Trimming
Eastern Street	Fair Haven Heights	3	0.3622149	8.282377	Tree Trimming
Wooster Street	Wooster Square/Mill River	4	0.4859004	8.232140	Tree Trimming
Clarendon Street	Annex	1	0.1227949	8.143662	Tree Trimming
Redfield Street	Hill	1	0.1229751	8.131728	Tree Trimming
Mansfield Street	Prospect Hill	2	0.2473215	8.086640	Tree Trimming
Ashmun Street	Dixwell	2	0.2479984	8.064568	Tree Trimming
Canner Street	East Rock	5	0.6225430	8.031573	Tree Trimming
Frederick Street	Amity	2	0.2507044	7.977523	Tree Trimming
Union Street	Downtown	1	0.1261527	7.926901	Tree Trimming
Davis Street	Amity	1	0.1265928	7.899343	Tree Trimming
Blatchley Avenue	Fair Haven	3	0.3811083	7.871779	Tree Trimming
Linden Street	East Rock	4	0.5086579	7.863832	Tree Trimming
Diamond Street	Beaver Hills	3	0.3817897	7.857728	Tree Trimming
Pine Street	Fair Haven	7	0.8963490	7.809458	Tree Trimming
Nelson Street	East Shore	1	0.1281936	7.800702	Tree Trimming
Audubon Street	Downtown	2	0.2578558	7.756274	Tree Trimming
Sea Street	Hill	4	0.5185995	7.713082	Tree Trimming
Truman Street	Hill	2	0.2601054	7.689190	Tree Trimming
Admiral Street	Dixwell	2	0.2637342	7.583393	Tree Trimming
Woodland Street	Dixwell	1	0.1331103	7.512569	Tree Trimming
York Street	Downtown	3	0.4029923	7.444312	Tree Trimming
Pearl Street	East Rock	2	0.2708955	7.382920	Tree Trimming
Adeline Street	Hill	2	0.2741505	7.295263	Tree Trimming
Whalley Avenue	Westville	4	0.5515371	7.252458	Tree Trimming
1st Avenue	Fair Haven Heights	1	0.1381223	7.239959	Tree Trimming
Assumption Street	Quinnipiac	1	0.1386947	7.210080	Tree Trimming
Blake Street	Westville	1	0.1393396	7.176708	Tree Trimming
Foxon Street	Fair Haven Heights	1	0.1420720	7.038683	Tree Trimming
Allen Place	Annex	1	0.1425128	7.016914	Tree Trimming
Hilltop Road	Amity	1	0.1426086	7.012198	Tree Trimming
Whittier Road	Westville	2	0.2876263	6.953468	Tree Trimming
Orange Street	Downtown	4	0.5766699	6.936378	Tree Trimming
Dean Street	East Shore	2	0.2898090	6.901096	Tree Trimming
Read Street	Newhallville	3	0.4366729	6.870130	Tree Trimming
Fort Hale Road	East Shore	5	0.7290797	6.857961	Tree Trimming
Woodward Avenue	East Shore	4	0.5838340	6.851263	Tree Trimming
Lenox Street	Fair Haven Heights	3	0.4395843	6.824629	Tree Trimming
Liberty Street	Hill	1	0.1466821	6.817467	Tree Trimming
Ramsdell Street	Amity	2	0.2945843	6.789228	Tree Trimming
Hemingway Street	Fair Haven Heights	3	0.4424296	6.780740	Tree Trimming
Elm Street	Dwight	5	0.7384336	6.771089	Tree Trimming
Quinnipiac Avenue	Quinnipiac	9	1.3831448	6.506911	Tree Trimming
Park Street	Downtown	2	0.3078484	6.496705	Tree Trimming
Munson Street	Newhallville	2	0.3089743	6.473029	Tree Trimming
Vernon Street	Hill	1	0.1548000	6.459950	Tree Trimming
Pierpont Street	Fair Haven	2	0.3100685	6.450188	Tree Trimming
Huntington Street	Prospect Hill	5	0.7780186	6.426582	Tree Trimming
Norton Parkway	Beaver Hills	6	0.9471054	6.335092	Tree Trimming
Frances Hunter Drive	Dixwell	1	0.1585803	6.305954	Tree Trimming
Whalley Avenue	Dwight	4	0.6390170	6.259615	Tree Trimming
Westwood Road	Westville	3	0.4833635	6.206510	Tree Trimming
Maple Street	Edgewood	4	0.6464157	6.187969	Tree Trimming
Cleveland Road	Westville	3	0.4858063	6.175300	Tree Trimming
Hemingway Place	Quinnipiac	1	0.1631046	6.131035	Tree Trimming
Wallace Street	Wooster Square/Mill River	1	0.1633061	6.123471	Tree Trimming
Douglass Avenue	East Shore	1	0.1639597	6.099059	Tree Trimming
Beacon Avenue	Annex	1	0.1649036	6.064149	Tree Trimming
Bradley Street	Downtown	2	0.3305096	6.051262	Tree Trimming
Roydon Road	Beaver Hills	1	0.1686189	5.930533	Tree Trimming
Whitney Avenue	Downtown	1	0.1703607	5.869897	Tree Trimming
Edgewood Avenue	Dwight	4	0.6831305	5.855397	Tree Trimming

street_name	neighborhood	n_issues	street_length	issues_per_mile	request_type
English Street	Fair Haven	2	0.3424198	5.840784	Tree Trimming
Hallock Avenue	Hill	1	0.1719505	5.815626	Tree Trimming
Burton Street	Westville	1	0.1730150	5.779847	Tree Trimming
Market Street	Fair Haven	2	0.3474226	5.756677	Tree Trimming
Florence Avenue	East Shore	1	0.1747578	5.722204	Tree Trimming
Foote Street	Dixwell	2	0.3498312	5.717043	Tree Trimming
Glenview Terrace	Amity	2	0.3508537	5.700381	Tree Trimming
Terrace Street	Annex	1	0.1756267	5.693895	Tree Trimming
Tuttle Street	East Shore	1	0.1772491	5.641777	Tree Trimming
Cliff Street	Prospect Hill	2	0.3634294	5.503132	Tree Trimming
Rosette Street	Hill	3	0.5461249	5.493249	Tree Trimming
Lyon Street	Wooster Square/Mill River	1	0.1832697	5.456439	Tree Trimming
Quinnipiac Avenue	Fair Haven Heights	3	0.5547728	5.407619	Tree Trimming
Foxon Hill Road	Quinnipiac	2	0.3707466	5.394520	Tree Trimming
4th Street	Hill	1	0.1878715	5.322786	Tree Trimming
Winchester Avenue	Newhallville	1	0.1883980	5.307912	Tree Trimming
Stevenson Road	Westville	3	0.5723197	5.241825	Tree Trimming
Prospect Street	Prospect Hill	2	0.3842830	5.204498	Tree Trimming
Columbus Avenue	Hill	7	1.3543179	5.168654	Tree Trimming
Whalley Avenue	Edgewood	3	0.5833796	5.142449	Tree Trimming
Exchange Street	Fair Haven	5	0.9840836	5.080869	Tree Trimming
Rock Creek Road	Amity	2	0.3951398	5.061500	Tree Trimming
Ray Road	Westville	2	0.4009101	4.988650	Tree Trimming
Stuyvesant Avenue	East Shore	2	0.4115464	4.859719	Tree Trimming
Howard Street	Fair Haven Heights	1	0.2066037	4.840185	Tree Trimming
Townsend Terrace	East Shore	2	0.4158746	4.809142	Tree Trimming
Willow Street	East Rock	5	1.0397909	4.808659	Tree Trimming
Union Avenue	Long Wharf	1	0.2096616	4.769591	Tree Trimming
Clay Street	Fair Haven	3	0.6344901	4.728206	Tree Trimming
Green Hill Terrace	Amity	1	0.2174093	4.599620	Tree Trimming
Peck Street	Fair Haven	5	1.0892966	4.590118	Tree Trimming
Fairfield Street	Amity	4	0.8798249	4.546359	Tree Trimming
Whitney Avenue	Prospect Hill	1	0.2216697	4.511217	Tree Trimming
George Street	West River	3	0.6727236	4.459484	Tree Trimming
Barclay Street	Hill	1	0.2268349	4.408492	Tree Trimming
Brewster Street	Newhallville	1	0.2337633	4.277831	Tree Trimming
Prospect Street	Downtown	1	0.2393937	4.177219	Tree Trimming
Chambers Street	Fair Haven	1	0.2399235	4.167995	Tree Trimming
Rock Street	East Rock	1	0.2431253	4.113106	Tree Trimming
Burr Street	East Shore	3	0.7299805	4.109699	Tree Trimming
Edwards Street	Prospect Hill	1	0.2442891	4.093510	Tree Trimming
Lancraft Street	Annex	1	0.2463691	4.058950	Tree Trimming
Westminster Street	Quinnipiac	1	0.2470325	4.048051	Tree Trimming
Chapel Street	Westville	4	1.0007034	3.997188	Tree Trimming
Quinnipiac Avenue	Annex	1	0.2533323	3.947385	Tree Trimming
Chester Street	Annex	1	0.2551335	3.919516	Tree Trimming
George Street	Dwight	1	0.2555403	3.913277	Tree Trimming
Harper Avenue	Amity	1	0.2555486	3.913151	Tree Trimming
Seneca Road	Amity	1	0.2570471	3.890338	Tree Trimming
Glen Haven Road	Quinnipiac	2	0.5271026	3.794328	Tree Trimming
Cooper Place	Westville	1	0.2697198	3.707551	Tree Trimming
Fowler Street	Amity	1	0.2711998	3.687318	Tree Trimming
Grand Avenue	Fair Haven	5	1.3560422	3.687201	Tree Trimming
South Water Street	Hill	1	0.2730207	3.662726	Tree Trimming
Kohary Drive	Westville	1	0.2739793	3.649910	Tree Trimming
East Ramsdell Street	Amity	1	0.2837564	3.524149	Tree Trimming
Westerleigh Road	Amity	1	0.2838442	3.523060	Tree Trimming
Ley Street	East Shore	1	0.2839210	3.522107	Tree Trimming
Webster Street	Dixwell	2	0.5700412	3.508518	Tree Trimming
Woodbridge Avenue	Westville	1	0.2858210	3.498693	Tree Trimming
Sylvan Avenue	Hill	2	0.5747179	3.479968	Tree Trimming
Hazel Street	Newhallville	2	0.5753380	3.476218	Tree Trimming
Farnham Avenue	West Rock	1	0.2881945	3.469879	Tree Trimming
Knollwood Drive	Westville	1	0.2937009	3.404825	Tree Trimming

street_name	neighborhood	n_issues	street_length	issues_per_mile	request_type
Saint John Street	Wooster Square/Mill River	1	0.2985548	3.349469	Tree Trimming
Glen Road	Beaver Hills	2	0.5973037	3.348380	Tree Trimming
Ashland Place	Annex	1	0.3010779	3.321400	Tree Trimming
Marvelwood Drive	Westville	1	0.3018278	3.313147	Tree Trimming
Orchard Street	Dixwell	1	0.3026640	3.303993	Tree Trimming
Edgewood Avenue	Westville	3	0.9198778	3.261303	Tree Trimming
Temple Street	Downtown	2	0.6225582	3.212551	Tree Trimming
Irvington Street	Annex	1	0.3137160	3.187596	Tree Trimming
Hemlock Road	Westville	1	0.3148510	3.176105	Tree Trimming
Sherman Avenue	Newhallville	1	0.3258840	3.068577	Tree Trimming
Sherman Avenue	Dixwell	1	0.3360421	2.975818	Tree Trimming
Townsend Avenue	Annex	1	0.3407540	2.934668	Tree Trimming
Saltonstall Avenue	Fair Haven	2	0.6818528	2.933184	Tree Trimming
Peat Meadow Road	Annex	1	0.3410343	2.932257	Tree Trimming
Mitchell Drive	East Rock	1	0.3423740	2.920783	Tree Trimming
State Street	Wooster Square/Mill River	1	0.3524380	2.837379	Tree Trimming
Highland Street	Prospect Hill	2	0.7115617	2.810719	Tree Trimming
Goffe Street	Dixwell	2	0.7134917	2.803116	Tree Trimming
Cedar Street	Hill	1	0.3605580	2.773479	Tree Trimming
Burwell Street	Annex	1	0.3840501	2.603827	Tree Trimming
Grand Avenue	Wooster Square/Mill River	2	0.7896551	2.532751	Tree Trimming
Edgewood Avenue	Edgewood	4	1.5831569	2.526597	Tree Trimming
Huntington Street	Newhallville	1	0.3980714	2.512112	Tree Trimming
Frank Street	Hill	1	0.4057516	2.464562	Tree Trimming
Front Street	Fair Haven	2	0.8335743	2.399306	Tree Trimming
Forest Road	Westville	1	0.4252357	2.351637	Tree Trimming
Starr Street	Newhallville	1	0.4301960	2.324522	Tree Trimming
Crown Street	Downtown	2	0.8791276	2.274983	Tree Trimming
Canner Street	Prospect Hill	1	0.4435559	2.254507	Tree Trimming
Chapel Street	Fair Haven	2	0.8931023	2.239385	Tree Trimming
Gilbert Avenue	West River	1	0.4632152	2.158824	Tree Trimming
Whalley Avenue	Amity	2	0.9397124	2.128311	Tree Trimming
Oliver Road	Westville	1	0.4975069	2.010022	Tree Trimming
Cove Street	East Shore	1	0.5240122	1.908352	Tree Trimming
Grafton Street	Fair Haven	1	0.5334183	1.874701	Tree Trimming
Trumbull Street	Downtown	1	0.5370371	1.862069	Tree Trimming
Weybosset Street	Quinnipiac	1	0.5705584	1.752669	Tree Trimming
Chapel Street	Edgewood	1	0.5999659	1.666762	Tree Trimming
Lighthouse Road	East Shore	1	0.6076743	1.645618	Tree Trimming
Congress Avenue	Hill	2	1.2573469	1.590651	Tree Trimming
Grove Street	Downtown	1	0.6299576	1.587408	Tree Trimming
Henry Street	Dixwell	1	0.6402459	1.561900	Tree Trimming
River Street	Fair Haven	1	0.6485869	1.541813	Tree Trimming
State Street	Downtown	1	0.6486321	1.541706	Tree Trimming
Lamberton Street	Hill	1	0.6740861	1.483490	Tree Trimming
Wolcott Street	Fair Haven	1	0.6762547	1.478733	Tree Trimming
Derby Avenue	West River	1	0.7036537	1.421154	Tree Trimming
West Elm Street	Westville	1	0.7095281	1.409388	Tree Trimming
Dyer Street	Beaver Hills	1	0.7525483	1.328818	Tree Trimming
Crescent Street	Beaver Hills	1	0.7721049	1.295161	Tree Trimming
Clifton Street	Fair Haven Heights	1	0.7734665	1.292881	Tree Trimming
George Street	Downtown	1	0.8539665	1.171006	Tree Trimming
Chapel Street	Wooster Square/Mill River	1	1.0136879	0.986497	Tree Trimming
Crescent Street	Newhallville	1	NA	NA	Tree Trimming
Emerson Street	Long Wharf	1	NA	NA	Tree Trimming
Howard Avenue	Long Wharf	3	NA	NA	Tree Trimming
Main Street	Annex	5	NA	NA	Tree Trimming
Marvel Road	West River	1	NA	NA	Tree Trimming
Sea Street	Long Wharf	1	NA	NA	Tree Trimming
Sherman Avenue	Edgewood	2	NA	NA	Tree Trimming
Whalley Avenue	Dixwell	2	NA	NA	Tree Trimming

# All Issues

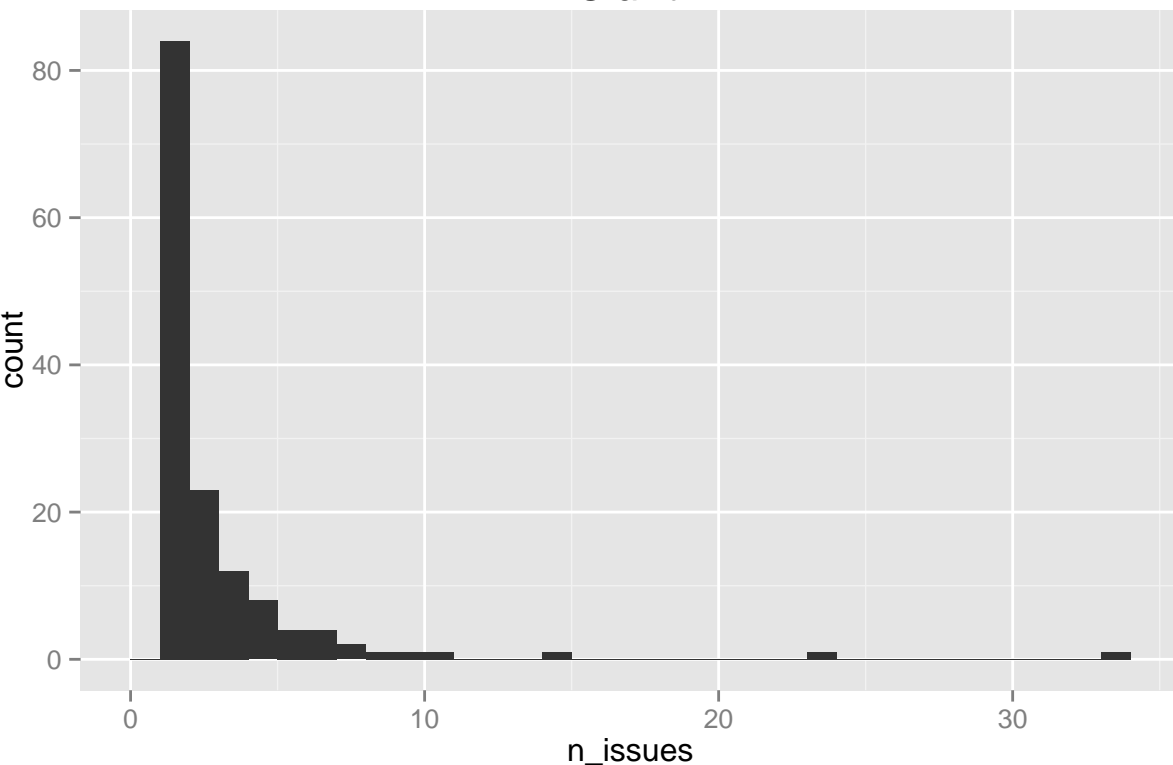
## Street Rankings by Request Type and Neighborhood:



street_name	neighborhood	n_issues	street_length	issues_per_mile	request_type
Academy Street	Wooster Square/Mill River	2	0.0387836	51.5682325	Bins for Trash & Recycling
Lewis Street	Fair Haven	1	0.0293926	34.0221347	Bins for Trash & Recycling
King Place	Hill	2	0.0695949	28.7377565	Bins for Trash & Recycling
Ira Street	East Shore	1	0.0490369	20.3928155	Bins for Trash & Recycling
Stevens Street	Hill	2	0.1393639	14.3509191	Bins for Trash & Recycling
Ellsworth Avenue	West River	1	0.0715905	13.9683271	Bins for Trash & Recycling
Shepard Street	Newhallville	1	0.0877542	11.3954634	Bins for Trash & Recycling
Houston Street	Fair Haven	1	0.1052527	9.5009471	Bins for Trash & Recycling
Earl Street	Amity	1	0.1072484	9.3241460	Bins for Trash & Recycling
Norton Street	Edgewood	2	0.2352372	8.5020568	Bins for Trash & Recycling
Hurlburt Street	Hill	1	0.1269610	7.8764362	Bins for Trash & Recycling
Barnett Street	Westville	1	0.1385054	7.2199347	Bins for Trash & Recycling
Barnett Street	Westville	1	0.1385054	7.2199347	Bins for Trash & Recycling
Orchard Street	Hill	1	0.1466833	6.8174103	Bins for Trash & Recycling
Anthony Street	Amity	1	0.1532072	6.5271090	Bins for Trash & Recycling
Tilton Street	Dixwell	1	0.1608027	6.2187994	Bins for Trash & Recycling
Lincoln Street	Downtown	1	0.1644848	6.0795878	Bins for Trash & Recycling
Wright Avenue	Amity	1	0.1820279	5.4936635	Bins for Trash & Recycling
Lyon Street	Wooster Square/Mill River	1	0.1832697	5.4564386	Bins for Trash & Recycling
Chapel Street	West River	1	0.2004394	4.9890383	Bins for Trash & Recycling
Hobart Street	Edgewood	1	0.2008622	4.9785388	Bins for Trash & Recycling
Lloyd Street	Fair Haven	1	0.2019659	4.9513300	Bins for Trash & Recycling
Parkside Drive	Amity	1	0.2059510	4.8555228	Bins for Trash & Recycling
Hallock Street	Hill	1	0.2060594	4.8529698	Bins for Trash & Recycling
Howard Street	Fair Haven Heights	1	0.2066037	4.8401848	Bins for Trash & Recycling
Winchester Avenue	Prospect Hill	1	0.2070795	4.8290643	Bins for Trash & Recycling
County Street	Dixwell	1	0.2289977	4.3668554	Bins for Trash & Recycling
Prospect Street	Downtown	1	0.2393937	4.1772192	Bins for Trash & Recycling
Prospect Street	Downtown	1	0.2393937	4.1772192	Bins for Trash & Recycling
Dickerman Street	Dixwell	1	0.2394817	4.1756837	Bins for Trash & Recycling
Seneca Road	Amity	1	0.2570471	3.8903380	Bins for Trash & Recycling
Newhall Street	Newhallville	1	0.2573993	3.8850143	Bins for Trash & Recycling
Truman Street	Hill	1	0.2601054	3.8445949	Bins for Trash & Recycling
Pond Street	Newhallville	1	0.2664687	3.7527860	Bins for Trash & Recycling

street_name	neighborhood	n_issues	street_length	issues_per_mile	request_type
Ellsworth Avenue	Edgewood	1	0.2692809	3.7135937	Bins for Trash & Recycling
Adeline Street	Hill	1	0.2741505	3.6476313	Bins for Trash & Recycling
Dixwell Avenue	Newhallville	1	0.2788937	3.5855960	Bins for Trash & Recycling
Everit Street	East Rock	1	0.2798885	3.5728517	Bins for Trash & Recycling
Fairmont Avenue	Annex	1	0.2844030	3.5161371	Bins for Trash & Recycling
Greene Street	Wooster Square/Mill River	1	0.3138814	3.1859167	Bins for Trash & Recycling
Poplar Street	Fair Haven	1	0.3208611	3.1166137	Bins for Trash & Recycling
Edwards Street	East Rock	2	0.6522110	3.0664921	Bins for Trash & Recycling
Townsend Avenue	Annex	1	0.3407540	2.9346680	Bins for Trash & Recycling
Townsend Avenue	Annex	1	0.3407540	2.9346680	Bins for Trash & Recycling
Judson Avenue	West River	1	0.3439035	2.9077920	Bins for Trash & Recycling
Nicoll Street	East Rock	1	0.3493867	2.8621585	Bins for Trash & Recycling
Eastern Street	Fair Haven Heights	1	0.3622149	2.7607922	Bins for Trash & Recycling
Kenny Drive	Quinnipiac	1	0.3701722	2.7014453	Bins for Trash & Recycling
Orange Street	East Rock	2	0.7671879	2.6069233	Bins for Trash & Recycling
Rock Creek Road	Amity	1	0.3951398	2.5307501	Bins for Trash & Recycling
West Rock Avenue	Westville	1	0.4035379	2.4780820	Bins for Trash & Recycling
Frank Street	Hill	1	0.4057516	2.4645622	Bins for Trash & Recycling
Lawncrest Road	Amity	1	0.4109376	2.4334595	Bins for Trash & Recycling
Ellsworth Avenue	Beaver Hills	1	0.4252091	2.3517841	Bins for Trash & Recycling
Forest Road	Westville	1	0.4252357	2.3516370	Bins for Trash & Recycling
Putnam Street	Hill	1	0.4254057	2.3506974	Bins for Trash & Recycling
Humphrey Street	Wooster Square/Mill River	1	0.4534891	2.2051244	Bins for Trash & Recycling
Gilbert Avenue	West River	1	0.4632152	2.1588239	Bins for Trash & Recycling
Wooster Street	Wooster Square/Mill River	1	0.4859004	2.0580350	Bins for Trash & Recycling
Chapel Street	Wooster Square/Mill River	2	1.0136879	1.9729939	Bins for Trash & Recycling
Cove Street	East Shore	1	0.5240122	1.9083524	Bins for Trash & Recycling
Cove Street	East Shore	1	0.5240122	1.9083524	Bins for Trash & Recycling
Willard Street	Westville	1	0.5263154	1.9000014	Bins for Trash & Recycling
Chapel Street	Downtown	2	1.0692090	1.8705417	Bins for Trash & Recycling
Whalley Avenue	Edgewood	1	0.5833796	1.7141497	Bins for Trash & Recycling
Munson Street	Dixwell	1	0.5891622	1.6973255	Bins for Trash & Recycling
Wall Street	Downtown	1	0.6197135	1.6136489	Bins for Trash & Recycling
Clay Street	Fair Haven	1	0.6344901	1.5760688	Bins for Trash & Recycling
Saltonstall Avenue	Fair Haven	1	0.6818528	1.4665922	Bins for Trash & Recycling
Lawrence Street	East Rock	1	0.7099764	1.4084975	Bins for Trash & Recycling
Dyer Street	Beaver Hills	1	0.7525483	1.3288183	Bins for Trash & Recycling
Orange Street	East Rock	1	0.7671879	1.3034616	Bins for Trash & Recycling
Elm Street	Edgewood	1	0.8212605	1.2176405	Bins for Trash & Recycling
Front Street	Fair Haven	1	0.8335743	1.1996531	Bins for Trash & Recycling
Townsend Avenue	East Shore	1	0.9019680	1.1086868	Bins for Trash & Recycling
Norton Parkway	Beaver Hills	1	0.9471054	1.0558487	Bins for Trash & Recycling
Chapel Street	Downtown	1	1.0692090	0.9352708	Bins for Trash & Recycling
Peck Street	Fair Haven	1	1.0892966	0.9180236	Bins for Trash & Recycling
Quinnipiac Avenue	Quinnipiac	1	1.3831448	0.7229901	Bins for Trash & Recycling
Edgewood Avenue	Edgewood	1	1.5831569	0.6316494	Bins for Trash & Recycling
Middletown Avenue	Quinnipiac	1	1.6784178	0.5957992	Bins for Trash & Recycling
Bellevue Road	Hill	1	NA	NA	Bins for Trash & Recycling
Hazel Street	Edgewood	1	NA	NA	Bins for Trash & Recycling
Main Street	Annex	1	NA	NA	Bins for Trash & Recycling
Sherman Avenue	Beaver Hills	1	NA	NA	Bins for Trash & Recycling
Whalley Avenue	Hill	1	NA	NA	Bins for Trash & Recycling

Graffiti



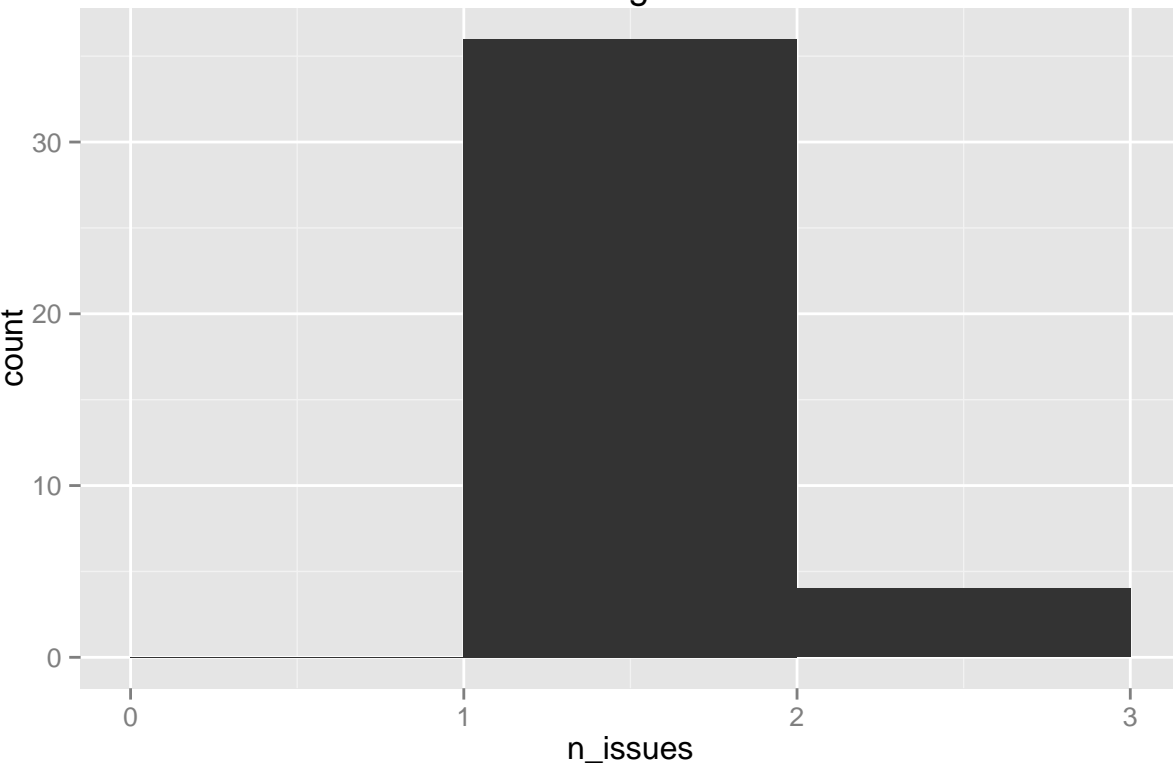
street_name	neighborhood	n_issues	street_length	issues_per_mile	request_type
East Grand Avenue	Quinnpiac	1	0.0076975	129.9126074	Graffiti
Dixwell Avenue	Downtown	1	0.0170455	58.6664706	Graffiti
Church Street	Hill	1	0.0185821	53.8151346	Graffiti
State Street	Downtown	33	0.6486321	50.8762985	Graffiti
Pitkin Street	Downtown	1	0.0244776	40.8537046	Graffiti
Pitkin Street	Downtown	1	0.0244776	40.8537046	Graffiti
Jefferson Street	Wooster Square/Mill River	2	0.0527551	37.9110565	Graffiti
Cedar Street	Long Wharf	1	0.0269238	37.1418374	Graffiti
Ferry Street	East Rock	2	0.0540303	37.0162566	Graffiti
Dayton Street	Amity	1	0.0301614	33.1549230	Graffiti
Blake Street	Westville	4	0.1393396	28.7068332	Graffiti
State Street	Wooster Square/Mill River	10	0.3524380	28.3737869	Graffiti
Orange Street	Downtown	14	0.5766699	24.2773217	Graffiti
Chapel Street	Downtown	23	1.0692090	21.5112292	Graffiti
Olive Street	Downtown	4	0.1956954	20.4399283	Graffiti
Orchard Street	Dwight	4	0.2057226	19.4436540	Graffiti
Jefferson Street	Wooster Square/Mill River	1	0.0527551	18.9555283	Graffiti
State Street	East Rock	6	0.3186086	18.8318823	Graffiti
Grand Avenue	Downtown	3	0.1613423	18.5940126	Graffiti
Howe Street	Downtown	1	0.0571212	17.5066464	Graffiti
Court Street	Downtown	6	0.3482619	17.2284132	Graffiti
College Street	Downtown	7	0.4274058	16.3778777	Graffiti
Lyon Street	Wooster Square/Mill River	3	0.1832697	16.3693157	Graffiti
East Street	Wooster Square/Mill River	5	0.3109830	16.0780488	Graffiti
Hotchkiss Street	Edgewood	1	0.0634358	15.7639734	Graffiti
Chestnut Street	Wooster Square/Mill River	1	0.0645434	15.4934467	Graffiti
Humphrey Street	Wooster Square/Mill River	7	0.4534891	15.4358710	Graffiti
Mead Street	West River	1	0.0682377	14.6546617	Graffiti
Mead Street	West River	1	0.0682377	14.6546617	Graffiti
Temple Street	Downtown	9	0.6225582	14.4564794	Graffiti
Lynwood Place	Downtown	1	0.0741889	13.4791030	Graffiti
Park Street	Downtown	4	0.3078484	12.9934095	Graffiti
Lincoln Street	Downtown	2	0.1644848	12.1591757	Graffiti
Clark Street	East Rock	3	0.2535524	11.8318726	Graffiti
Whitney Avenue	Downtown	2	0.1703607	11.7397936	Graffiti
Lake Place	Downtown	1	0.0874829	11.4308015	Graffiti
Mechanic Street	East Rock	2	0.1973588	10.1338270	Graffiti
Chapel Street	Edgewood	6	0.5999659	10.0005688	Graffiti
Chapel Street	West River	2	0.2004394	9.9780766	Graffiti



street_name	neighborhood	n_issues	street_length	issues_per_mile	request_type
Humphrey Street	Fair Haven	1	0.1040214	9.6134040	Graffiti
Center Street	Downtown	1	0.1046627	9.5545017	Graffiti
Crown Street	Downtown	8	0.8791276	9.0999304	Graffiti
Bradley Street	Downtown	3	0.3305096	9.0768929	Graffiti
William Street	Wooster Square/Mill River	2	0.2332586	8.5741758	Graffiti
Davis Street	Amity	1	0.1265928	7.8993427	Graffiti
George Street	Dwight	2	0.2555403	7.8265546	Graffiti
Newhall Street	Newhallville	2	0.2573993	7.7700287	Graffiti
Humphrey Street	East Rock	4	0.5382259	7.4318240	Graffiti
Chapel Street	Dwight	4	0.5592869	7.1519643	Graffiti
Clinton Avenue	Fair Haven	2	0.2820954	7.0897989	Graffiti
Winthrop Avenue	West River	1	0.1448926	6.9016652	Graffiti
Church Street	Downtown	3	0.4395389	6.8253350	Graffiti
Ramsdell Street	Amity	2	0.2945843	6.7892277	Graffiti
Wall Street	Downtown	4	0.6197135	6.4545956	Graffiti
Grove Street	Downtown	4	0.6299576	6.3496337	Graffiti
Norton Street	Beaver Hills	1	0.1578577	6.3348179	Graffiti
Grand Avenue	Downtown	1	0.1613423	6.1980042	Graffiti
Dwight Street	Dwight	2	0.3353290	5.9642919	Graffiti
Elm Street	Downtown	5	0.8568449	5.8353617	Graffiti
Hallock Avenue	Hill	1	0.1719505	5.8156260	Graffiti
Eld Street	Downtown	1	0.1776704	5.6284003	Graffiti
Chapel Street	Downtown	6	1.0692090	5.6116250	Graffiti
Brownell Street	Edgewood	1	0.1814070	5.5124675	Graffiti
Whalley Avenue	Westville	3	0.5515371	5.4393437	Graffiti
Olive Street	Downtown	1	0.1956954	5.1099821	Graffiti
Chapel Street	Edgewood	3	0.5999659	5.0002844	Graffiti
Chapel Street	Edgewood	3	0.5999659	5.0002844	Graffiti
York Street	Downtown	2	0.4029923	4.9628745	Graffiti
Lloyd Street	Fair Haven	1	0.2019659	4.9513300	Graffiti
Winchester Avenue	Dixwell	1	0.2075273	4.8186422	Graffiti
State Street	Downtown	3	0.6486321	4.6251180	Graffiti
Humphrey Street	Wooster Square/Mill River	2	0.4534891	4.4102489	Graffiti
Edgewood Avenue	Dwight	3	0.6831305	4.3915478	Graffiti
Stanley Street	Edgewood	1	0.2378528	4.2042815	Graffiti
Atwater Street	Fair Haven	1	0.2431367	4.1129127	Graffiti
Elm Street	Dwight	3	0.7384336	4.0626535	Graffiti
Mansfield Street	Prospect Hill	1	0.2473215	4.0433198	Graffiti
Fair Street	Downtown	1	0.2555148	3.9136674	Graffiti
Fair Street	Downtown	1	0.2555148	3.9136674	Graffiti
Orange Street	East Rock	3	0.7671879	3.9103849	Graffiti
Audubon Street	Downtown	1	0.2578558	3.8781371	Graffiti
Saint Ronan Street	Prospect Hill	1	0.2629210	3.8034246	Graffiti
Trumbull Street	Downtown	2	0.5370371	3.7241375	Graffiti
Ellsworth Avenue	Edgewood	1	0.2692809	3.7135937	Graffiti
Grand Avenue	Fair Haven	5	1.3560422	3.6872009	Graffiti
Everit Street	East Rock	1	0.2798885	3.5728517	Graffiti
Dixwell Avenue	Dixwell	1	0.2801822	3.5691063	Graffiti
Orange Street	Downtown	2	0.5766699	3.4681888	Graffiti
Glen Road	Beaver Hills	2	0.5973037	3.3483804	Graffiti
Park Street	Downtown	1	0.3078484	3.2483524	Graffiti
Colony Road	Beaver Hills	1	0.3082192	3.2444441	Graffiti
East Street	Wooster Square/Mill River	1	0.3109830	3.2156098	Graffiti
Greene Street	Wooster Square/Mill River	1	0.3138814	3.1859167	Graffiti
Hemlock Road	Westville	1	0.3148510	3.1761054	Graffiti
Edgewood Avenue	Edgewood	5	1.5831569	3.1582468	Graffiti
State Street	East Rock	1	0.3186086	3.1386470	Graffiti
Winthrop Avenue	Beaver Hills	1	0.3315126	3.0164769	Graffiti
Dwight Street	Dwight	1	0.3353290	2.9821459	Graffiti
Sherman Avenue	Dixwell	1	0.3360421	2.9758180	Graffiti
Mitchell Drive	East Rock	1	0.3423740	2.9207828	Graffiti
Bailey Street	Fair Haven	1	0.3439334	2.9075393	Graffiti
Nicoll Street	East Rock	1	0.3493867	2.8621585	Graffiti
Blake Street	West Rock	1	0.3511233	2.8480028	Graffiti

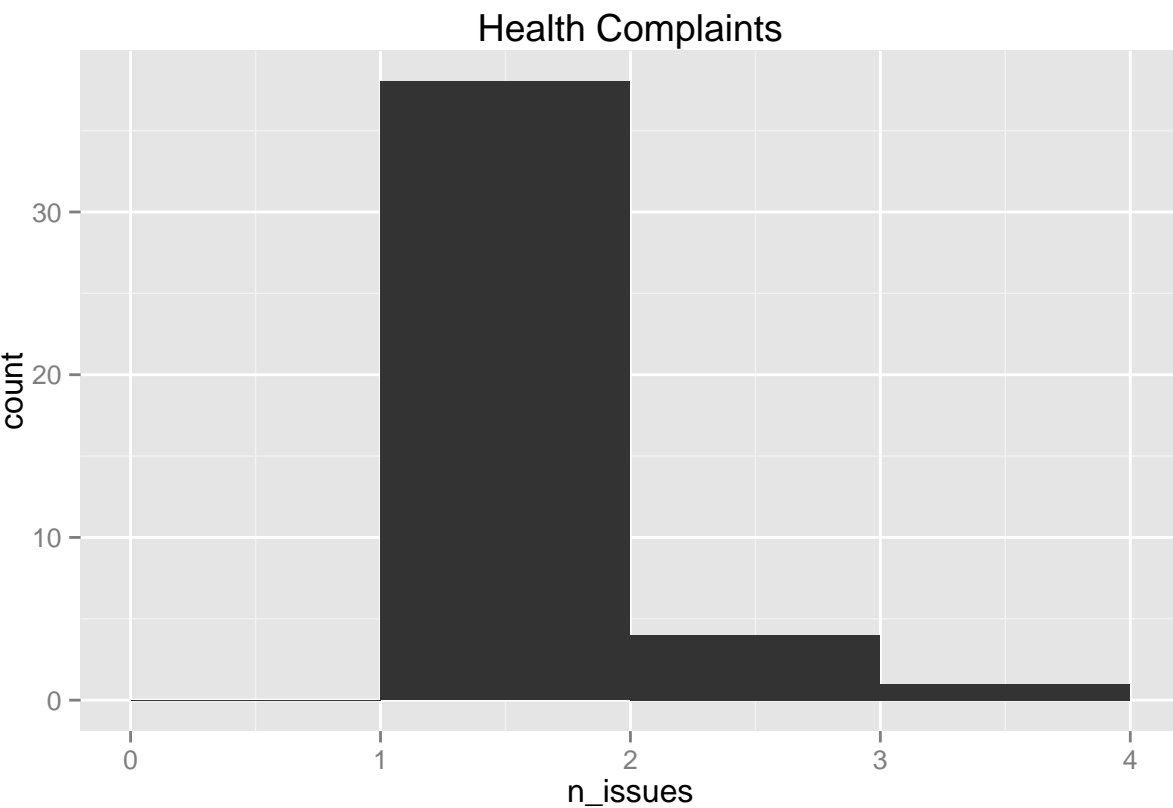
street_name	neighborhood	n_issues	street_length	issues_per_mile	request_type
State Street	Wooster Square/Mill River	1	0.3524380	2.8373787	Graffiti
Cedar Street	Hill	1	0.3605580	2.7734790	Graffiti
Foster Street	East Rock	1	0.3627332	2.7568473	Graffiti
Blatchley Avenue	Fair Haven	1	0.3811083	2.6239262	Graffiti
Blatchley Avenue	Fair Haven	1	0.3811083	2.6239262	Graffiti
Grand Avenue	Wooster Square/Mill River	2	0.7896551	2.5327512	Graffiti
Elm Street	Edgewood	2	0.8212605	2.4352810	Graffiti
Lenox Street	Fair Haven Heights	1	0.4395843	2.2748765	Graffiti
Chapel Street	Fair Haven	2	0.8931023	2.2393852	Graffiti
Whalley Avenue	Beaver Hills	1	0.4593522	2.1769790	Graffiti
Edgewood Avenue	Westville	2	0.9198778	2.1742017	Graffiti
Livingston Street	East Rock	1	0.5061122	1.9758464	Graffiti
Yale Avenue	Westville	1	0.5402933	1.8508465	Graffiti
Quinnipiac Avenue	Fair Haven Heights	1	0.5547728	1.8025398	Graffiti
Ferry Street	Fair Haven	1	0.5579110	1.7924004	Graffiti
Chapel Street	Dwight	1	0.5592869	1.7879911	Graffiti
Tower Parkway	Downtown	1	0.5594571	1.7874470	Graffiti
Webster Street	Dixwell	1	0.5700412	1.7542592	Graffiti
Whalley Avenue	Edgewood	1	0.5833796	1.7141497	Graffiti
Whalley Avenue	Edgewood	1	0.5833796	1.7141497	Graffiti
Bishop Street	East Rock	1	0.5907038	1.6928959	Graffiti
Fountain Street	Westville	2	1.2172971	1.6429842	Graffiti
Wall Street	Downtown	1	0.6197135	1.6136489	Graffiti
Goffe Terrace	Beaver Hills	1	0.6295469	1.5884439	Graffiti
Whalley Avenue	Dwight	1	0.6390170	1.5649037	Graffiti
River Street	Fair Haven	1	0.6485869	1.5418134	Graffiti
West Elm Street	Westville	1	0.7095281	1.4093875	Graffiti
Highland Street	Prospect Hill	1	0.7115617	1.4053594	Graffiti
Front Street	Fair Haven	1	0.8335743	1.1996531	Graffiti
Front Street	Fair Haven	1	0.8335743	1.1996531	Graffiti
George Street	Downtown	1	0.8539665	1.1710062	Graffiti
Townsend Avenue	East Shore	1	0.9019680	1.1086868	Graffiti
Whalley Avenue	Amity	1	0.9397124	1.0641554	Graffiti
Chapel Street	Downtown	1	1.0692090	0.9352708	Graffiti
Lombard Street	Fair Haven	1	1.1650639	0.8583220	Graffiti
Fountain Street	Westville	1	1.2172971	0.8214921	Graffiti
Edgewood Avenue	Edgewood	1	1.5831569	0.6316494	Graffiti
Cherry Ann Street	Hill	1	NA	NA	Graffiti
State Street		1	NA	NA	Graffiti
Whalley Avenue	Dixwell	2	NA	NA	Graffiti

# Hangers



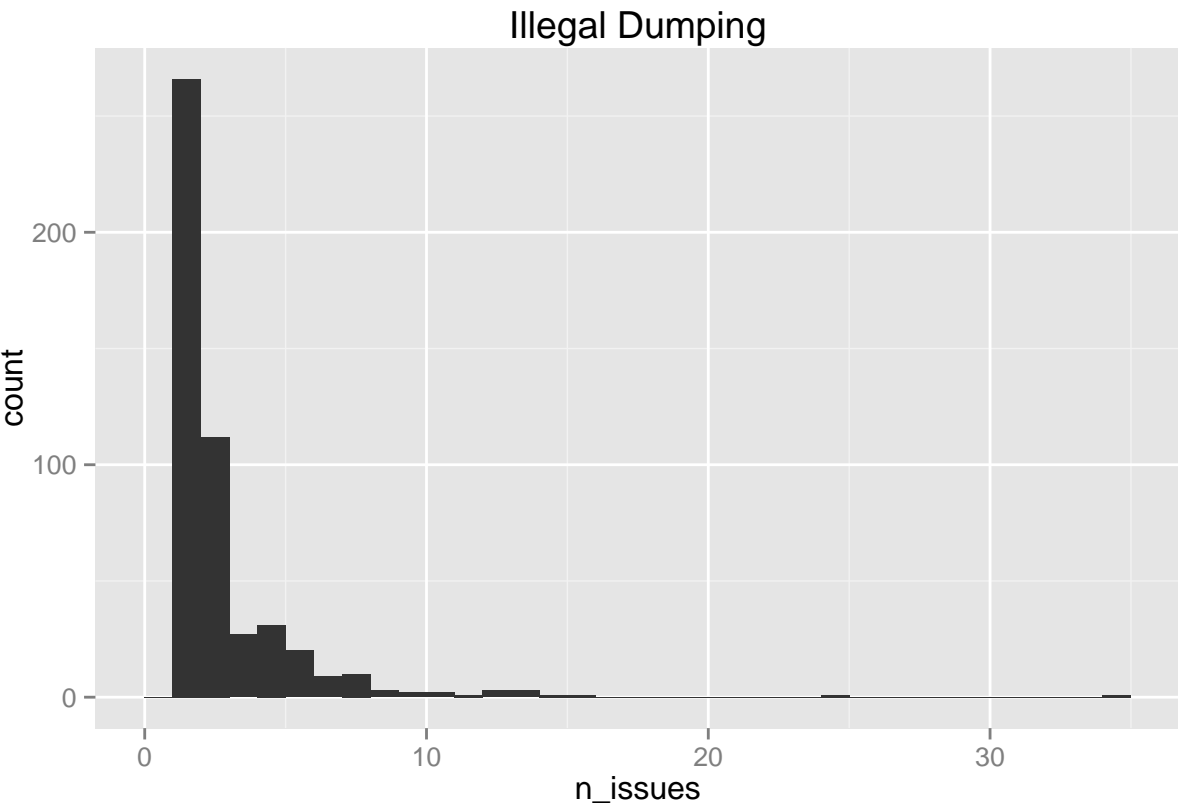
street_name	neighborhood	n_issues	street_length	issues_per_mile	request_type
Academy Street	Wooster Square/Mill River	2	0.0387836	51.5682325	Hangers
Vine Street	Hill	1	0.0211825	47.2088033	Hangers
Batter Terrace	West River	1	0.0400610	24.9619075	Hangers
West Prospect Street	Amity	1	0.0511811	19.5384717	Hangers
Harrison Street	Westville	1	0.0920679	10.8615532	Hangers
Houston Street	Fair Haven	1	0.1052527	9.5009471	Hangers
University Place	Dwight	1	0.1104890	9.0506785	Hangers
Ocean View Street	East Shore	1	0.1174109	8.5170949	Hangers
Morris Avenue	East Shore	1	0.1185613	8.4344554	Hangers
Edgehill Road	Prospect Hill	1	0.1378383	7.2548761	Hangers
Anderson Street	East Rock	1	0.1429500	6.9954519	Hangers
Vernon Street	Hill	1	0.1548000	6.4599501	Hangers
Stimson Road	Beaver Hills	1	0.1601223	6.2452275	Hangers
York Street	Downtown	2	0.4029923	4.9628745	Hangers
Pendleton Street	Edgewood	1	0.2065789	4.8407662	Hangers
Mountain Road	Amity	1	0.2216511	4.5115946	Hangers
Barnes Avenue	Quinnipiac	2	0.4487888	4.4564392	Hangers
Alston Avenue	Westville	1	0.2456260	4.0712305	Hangers
Ashmun Street	Dixwell	1	0.2479984	4.0322842	Hangers
Fair Street	Downtown	1	0.2555148	3.9136674	Hangers
Newhall Street	Newhallville	1	0.2573993	3.8850143	Hangers
Dixwell Avenue	Newhallville	1	0.2788937	3.5855960	Hangers
Woodward Avenue	East Shore	2	0.5838340	3.4256314	Hangers
Colony Road	Beaver Hills	1	0.3082192	3.2444441	Hangers
Colony Road	Beaver Hills	1	0.3082192	3.2444441	Hangers
Bellevue Road	Beaver Hills	1	0.3176761	3.1478602	Hangers
Osborn Avenue	Beaver Hills	1	0.3592668	2.7834469	Hangers
Townsend Terrace	East Shore	1	0.4158746	2.4045709	Hangers
Quinnipiac Avenue	Fair Haven Heights	1	0.5547728	1.8025398	Hangers
Ferry Street	Fair Haven	1	0.5579110	1.7924004	Hangers
Stevenson Road	Westville	1	0.5723197	1.7472751	Hangers
Woodward Avenue	East Shore	1	0.5838340	1.7128157	Hangers
Canner Street	East Rock	1	0.6225430	1.6063146	Hangers
West Elm Street	Westville	1	0.7095281	1.4093875	Hangers
Howard Avenue	Hill	1	0.7518806	1.3299985	Hangers
Bassett Street	Newhallville	1	0.9234430	1.0829039	Hangers
Norton Parkway	Beaver Hills	1	0.9471054	1.0558487	Hangers
Chapel Street	Westville	1	1.0007034	0.9992971	Hangers
Russell Street	Fair Haven Heights	1	1.0493334	0.9529860	Hangers

street_name	neighborhood	n_issues	street_length	issues_per_mile	request_type
Whalley Avenue	Dixwell	1	NA	NA	Hangers



street_name	neighborhood	n_issues	street_length	issues_per_mile	request_type
Garden Street	Dwight	1	0.0539010	18.552529	Health Complaints
Eden Street	East Shore	1	0.1097586	9.110901	Health Complaints
York Street	Hill	1	0.1138096	8.786608	Health Complaints
Sherland Avenue	Fair Haven Heights	1	0.1156844	8.644206	Health Complaints
Woodland Street	Dixwell	1	0.1331103	7.512569	Health Complaints
Whitney Avenue	Downtown	1	0.1703607	5.869897	Health Complaints
Florence Avenue	East Shore	1	0.1747578	5.722204	Health Complaints
Mechanic Street	East Rock	1	0.1973588	5.066914	Health Complaints
Lloyd Street	Fair Haven	1	0.2019659	4.951330	Health Complaints
Temple Street	Downtown	3	0.6225582	4.818827	Health Complaints
Dorman Street	Newhallville	1	0.2283221	4.379778	Health Complaints
Cottage Street	East Rock	2	0.4867059	4.109258	Health Complaints
Ives Place	Wooster Square/Mill River	1	0.2664626	3.752872	Health Complaints
Lexington Avenue	Fair Haven Heights	2	0.5997140	3.334923	Health Complaints
East Street	Wooster Square/Mill River	1	0.3109830	3.215610	Health Complaints
East Street	Wooster Square/Mill River	1	0.3109830	3.215610	Health Complaints
Hemlock Road	Westville	1	0.3148510	3.176105	Health Complaints
Poplar Street	Fair Haven	1	0.3208611	3.116614	Health Complaints
Dwight Street	Dwight	1	0.3353290	2.982146	Health Complaints
Sherman Avenue	Dixwell	1	0.3360421	2.975818	Health Complaints
Judson Avenue	West River	1	0.3439035	2.907792	Health Complaints
Eastern Street	Fair Haven Heights	1	0.3622149	2.760792	Health Complaints
Girard Avenue	East Shore	1	0.3667646	2.726544	Health Complaints
Forest Road	Westville	1	0.4252357	2.351637	Health Complaints
College Street	Downtown	1	0.4274058	2.339697	Health Complaints
Church Street	Downtown	1	0.4395389	2.275112	Health Complaints
Central Avenue	Westville	1	0.4902698	2.039693	Health Complaints
Livingston Street	East Rock	1	0.5061122	1.975846	Health Complaints
Russell Street	Fair Haven Heights	2	1.0493334	1.905972	Health Complaints
Chapel Street	Downtown	2	1.0692090	1.870542	Health Complaints
Humphrey Street	East Rock	1	0.5382259	1.857956	Health Complaints
Quinnipiac Avenue	Fair Haven Heights	1	0.5547728	1.802540	Health Complaints
Orange Street	Downtown	1	0.5766699	1.734094	Health Complaints
River Street	Fair Haven	1	0.6485869	1.541813	Health Complaints

street_name	neighborhood	n_issues	street_length	issues_per_mile	request_type
State Street	Downtown	1	0.6486321	1.541706	Health Complaints
Edgewood Avenue	Dwight	1	0.6831305	1.463849	Health Complaints
Lawrence Street	East Rock	1	0.7099764	1.408497	Health Complaints
Burr Street	East Shore	1	0.7299805	1.369900	Health Complaints
Howard Avenue	Hill	1	0.7518806	1.329999	Health Complaints
Grand Avenue	Wooster Square/Mill River	1	0.7896551	1.266376	Health Complaints
Crown Street	Downtown	1	0.8791276	1.137491	Health Complaints
Chapel Street	Wooster Square/Mill River	1	1.0136879	0.986497	Health Complaints
Chapel Street	Wooster Square/Mill River	1	1.0136879	0.986497	Health Complaints



street_name	neighborhood	n_issues	street_length	issues_per_mile	request_type
Hallock Avenue	Long Wharf	13	0.0344343	377.5309960	Illegal Dumping
Olive Street	Wooster Square/Mill River	5	0.0236420	211.4883722	Illegal Dumping
Auburn Street	Hill	5	0.0350755	142.5496545	Illegal Dumping
Academy Street	Wooster Square/Mill River	5	0.0387836	128.9205811	Illegal Dumping
Lamberton Street	Long Wharf	3	0.0249943	120.0272471	Illegal Dumping
Wilson Street	Hill	5	0.0601915	83.0681678	Illegal Dumping
Cedar Street	Long Wharf	2	0.0269238	74.2836748	Illegal Dumping
Button Street	Hill	8	0.1170219	68.3632716	Illegal Dumping
Russell Street	Annex	4	0.0595369	67.1851842	Illegal Dumping
Pearl Street	Downtown	3	0.0473597	63.3449633	Illegal Dumping
Lloyd Street	Fair Haven	12	0.2019659	59.4159600	Illegal Dumping
Hallock Avenue	Long Wharf	2	0.0344343	58.0816917	Illegal Dumping
Springside Avenue	West Rock	24	0.4417680	54.3271554	Illegal Dumping
Edgar Street	Hill	2	0.0368576	54.2628489	Illegal Dumping
Lynwood Place	Downtown	4	0.0741889	53.9164121	Illegal Dumping
Pearl Street	East Rock	14	0.2708955	51.6804417	Illegal Dumping
Batter Terrace	West River	2	0.0400610	49.9238151	Illegal Dumping
Brown Street	Wooster Square/Mill River	2	0.0407280	49.1063002	Illegal Dumping
Spring Street	Hill	1	0.0237186	42.1609176	Illegal Dumping
Court Street	Wooster Square/Mill River	4	0.0963123	41.5315703	Illegal Dumping
Liberty Street	Hill	6	0.1466821	40.9047996	Illegal Dumping
Mill Street	Fair Haven	2	0.0493048	40.5640096	Illegal Dumping
Miller Street	West River	1	0.0258352	38.7068580	Illegal Dumping
Miller Street	West River	1	0.0258352	38.7068580	Illegal Dumping
Blake Street	Edgewood	1	0.0259454	38.5424065	Illegal Dumping
Perkins Street	Fair Haven	3	0.0789482	37.9996071	Illegal Dumping

street_name	neighborhood	n_issues	street_length	issues_per_mile	request_type
State Street	East Rock	12	0.3186086	37.6637646	Illegal Dumping
Mechanic Street	East Rock	7	0.1973588	35.4683944	Illegal Dumping
Daggett Street	Hill	6	0.1712316	35.0402614	Illegal Dumping
Lewis Street	Fair Haven	1	0.0293926	34.0221347	Illegal Dumping
Huntington Avenue	Annex	4	0.1180665	33.8792013	Illegal Dumping
Dayton Street	Amity	1	0.0301614	33.1549230	Illegal Dumping
Union Street	Downtown	4	0.1261527	31.7076042	Illegal Dumping
Farren Avenue	Annex	4	0.1280419	31.2397783	Illegal Dumping
Chestnut Street	Wooster Square/Mill River	2	0.0645434	30.9868935	Illegal Dumping
Barclay Street	Hill	7	0.2268349	30.8594443	Illegal Dumping
Asylum Street	Hill	3	0.0997058	30.0885242	Illegal Dumping
Legion Avenue	Hill	1	0.0332885	30.0404188	Illegal Dumping
Stanley Street	Edgewood	7	0.2378528	29.4299705	Illegal Dumping
Hallock Avenue	Hill	5	0.1719505	29.0781299	Illegal Dumping
Emerson Street	Amity	1	0.0346027	28.8994982	Illegal Dumping
Rock Street	East Rock	7	0.2431253	28.7917391	Illegal Dumping
King Place	Hill	2	0.0695949	28.7377565	Illegal Dumping
Houston Street	Fair Haven	3	0.1052527	28.5028412	Illegal Dumping
Winthrop Avenue	Edgewood	5	0.1845038	27.0997094	Illegal Dumping
Truman Street	Hill	7	0.2601054	26.9121645	Illegal Dumping
Emerson Street	Westville	2	0.0744940	26.8477899	Illegal Dumping
Shelter Street	Fair Haven	1	0.0375900	26.6027993	Illegal Dumping
Downes Street	Hill	1	0.0378231	26.4388648	Illegal Dumping
Sheldon Terrace	Prospect Hill	3	0.1184801	25.3207041	Illegal Dumping
Fairmont Avenue	Annex	7	0.2844030	24.6129600	Illegal Dumping
Brown Street	Wooster Square/Mill River	1	0.0407280	24.5531501	Illegal Dumping
Main Street	Fair Haven	2	0.0829057	24.1237859	Illegal Dumping
Bradley Street	Wooster Square/Mill River	1	0.0420887	23.7593646	Illegal Dumping
Davis Street	Amity	3	0.1265928	23.6980280	Illegal Dumping
Downing Street	Fair Haven	4	0.1697196	23.5682889	Illegal Dumping
Goodyear Street	Newhallville	2	0.0872803	22.9146817	Illegal Dumping
Greenwich Avenue	Hill	5	0.2219064	22.5320274	Illegal Dumping
6th Street	Long Wharf	2	0.0893230	22.3906502	Illegal Dumping
Adeline Street	Hill	6	0.2741505	21.8857877	Illegal Dumping
Lexington Avenue	Fair Haven Heights	13	0.5997140	21.6770010	Illegal Dumping
Young Street	Beaver Hills	2	0.0923668	21.6528082	Illegal Dumping
West Street	Hill	8	0.3710308	21.5615546	Illegal Dumping
Edgewood Avenue	Edgewood	34	1.5831569	21.4760780	Illegal Dumping
Winthrop Avenue	West River	3	0.1448926	20.7049956	Illegal Dumping
Eddy Street	Hill	2	0.0999355	20.0129171	Illegal Dumping
John W Murphy Drive	Fair Haven	5	0.2524125	19.8088436	Illegal Dumping
Orange Street	East Rock	15	0.7671879	19.5519247	Illegal Dumping
West Prospect Street	Amity	1	0.0511811	19.5384717	Illegal Dumping
Hallock Street	Hill	4	0.2060594	19.4118791	Illegal Dumping
Prospect Avenue	Annex	1	0.0517134	19.3373446	Illegal Dumping
Prospect Avenue	Annex	1	0.0517134	19.3373446	Illegal Dumping
Humphrey Street	Fair Haven	2	0.1040214	19.2268080	Illegal Dumping
Norton Street	Beaver Hills	3	0.1578577	19.0044536	Illegal Dumping
Jefferson Street	Wooster Square/Mill River	1	0.0527551	18.9555283	Illegal Dumping
Poplar Street	Fair Haven	6	0.3208611	18.6996820	Illegal Dumping
Garden Street	Dwight	1	0.0539010	18.5525285	Illegal Dumping
Mansfield Street	Dixwell	2	0.1081169	18.4984928	Illegal Dumping
Chapel Street	Edgewood	11	0.5999659	18.3343762	Illegal Dumping
Morris Cove Road	East Shore	1	0.0550963	18.1500481	Illegal Dumping
Warwick Street	Annex	4	0.2263308	17.6732427	Illegal Dumping
Bank Street	Amity	2	0.1141008	17.5283532	Illegal Dumping
Howe Street	Downtown	1	0.0571212	17.5066464	Illegal Dumping
Revere Street	Fair Haven Heights	2	0.1153553	17.3377455	Illegal Dumping
Arthur Street	Hill	1	0.0578624	17.2823810	Illegal Dumping
Hamilton Street	Long Wharf	1	0.0585804	17.0705666	Illegal Dumping
1st Street	Hill	4	0.2346230	17.0486292	Illegal Dumping
Huntington Avenue	Annex	2	0.1180665	16.9396007	Illegal Dumping
Nash Street	East Rock	4	0.2373071	16.8557953	Illegal Dumping
Russell Street	Annex	1	0.0595369	16.7962961	Illegal Dumping

street_name	neighborhood	n_issues	street_length	issues_per_mile	request_type
Onyx Street	Beaver Hills	1	0.0599089	16.6920041	Illegal Dumping
West Division Street	Newhallville	2	0.1204707	16.6015530	Illegal Dumping
Howard Avenue	Hill	12	0.7518806	15.9599817	Illegal Dumping
Lenox Street	Fair Haven Heights	7	0.4395843	15.9241352	Illegal Dumping
Hotchkiss Street	Edgewood	1	0.0634358	15.7639734	Illegal Dumping
Winthrop Avenue	Hill	4	0.2556894	15.6439796	Illegal Dumping
Vista Terrace	Westville	2	0.1280661	15.6169308	Illegal Dumping
Bishop Street	East Rock	9	0.5907038	15.2360633	Illegal Dumping
Winthrop Avenue	Beaver Hills	5	0.3315126	15.0823844	Illegal Dumping
Alton Street	Fair Haven	2	0.1357114	14.7371532	Illegal Dumping
Old Foxon Road	Fair Haven Heights	1	0.0681113	14.6818539	Illegal Dumping
West Hills Road	West Rock	1	0.0702095	14.2430814	Illegal Dumping
Ellsworth Avenue	Beaver Hills	6	0.4252091	14.1107047	Illegal Dumping
Oakley Street	Annex	2	0.1421289	14.0717328	Illegal Dumping
Hudson Street	Dixwell	1	0.0710989	14.0649082	Illegal Dumping
Stone Street	West Rock	1	0.0731121	13.6776206	Illegal Dumping
Stone Street	West Rock	1	0.0731121	13.6776206	Illegal Dumping
Lines Street	Hill	1	0.0736415	13.5792935	Illegal Dumping
Lynwood Place	Downtown	1	0.0741889	13.4791030	Illegal Dumping
Strong Street	Amity	1	0.0743265	13.4541506	Illegal Dumping
Emerson Street	Westville	1	0.0744940	13.4238949	Illegal Dumping
Arch Street	Hill	2	0.1525654	13.1091352	Illegal Dumping
Mill River Street	Wooster Square/Mill River	1	0.0765550	13.0624998	Illegal Dumping
Chapel Street	Wooster Square/Mill River	13	1.0136879	12.8244605	Illegal Dumping
Hubinger Street	Edgewood	2	0.1560082	12.8198349	Illegal Dumping
Quinnipiac Avenue	Fair Haven Heights	7	0.5547728	12.6177787	Illegal Dumping
State Street	East Rock	4	0.3186086	12.5545882	Illegal Dumping
Wallace Street	Wooster Square/Mill River	2	0.1633061	12.2469424	Illegal Dumping
Central Avenue	Westville	6	0.4902698	12.2381598	Illegal Dumping
Beacon Avenue	Annex	2	0.1649036	12.1282977	Illegal Dumping
Main Street	Fair Haven	1	0.0829057	12.0618930	Illegal Dumping
Dwight Street	Dwight	4	0.3353290	11.9285838	Illegal Dumping
Goodyear Street	Newhallville	1	0.0872803	11.4573409	Illegal Dumping
Nicoll Street	East Rock	4	0.3493867	11.4486342	Illegal Dumping
Plymouth Street	Hill	2	0.1755070	11.3955575	Illegal Dumping
Sherman Avenue	Dwight	2	0.1757774	11.3780285	Illegal Dumping
Springside Avenue	West Rock	5	0.4417680	11.3181574	Illegal Dumping
Eld Street	Downtown	2	0.1776704	11.2568006	Illegal Dumping
Fiore Street	Quinnipiac	1	0.0896859	11.1500213	Illegal Dumping
Rock Hill Road	Fair Haven Heights	1	0.0901047	11.0981986	Illegal Dumping
Humphrey Street	Wooster Square/Mill River	5	0.4534891	11.0256221	Illegal Dumping
Ward Street	Hill	2	0.1817997	11.0011165	Illegal Dumping
Edgewood Avenue	Westville	10	0.9198778	10.8710087	Illegal Dumping
Jewell Street	Beaver Hills	2	0.1851202	10.8037902	Illegal Dumping
Robertson Street	Fair Haven Heights	1	0.0935506	10.6894016	Illegal Dumping
Winchester Avenue	Newhallville	2	0.1883980	10.6158234	Illegal Dumping
Winchester Avenue	Newhallville	2	0.1883980	10.6158234	Illegal Dumping
Porter Street	West River	1	0.0951061	10.5145694	Illegal Dumping
Haven Street	Fair Haven	1	0.0959963	10.4170697	Illegal Dumping
Oak Ridge Drive	Quinnipiac	1	0.0960753	10.4085066	Illegal Dumping
Oak Ridge Drive	Quinnipiac	1	0.0960753	10.4085066	Illegal Dumping
6th Street	Hill	1	0.0987077	10.1309266	Illegal Dumping
Saint John Street	Wooster Square/Mill River	3	0.2985548	10.0484072	Illegal Dumping
Asylum Street	Hill	1	0.0997058	10.0295081	Illegal Dumping
Fournier Street	Newhallville	1	0.1000247	9.9975345	Illegal Dumping
Chapel Street	West River	2	0.2004394	9.9780766	Illegal Dumping
Frank Street	Hill	4	0.4057516	9.8582490	Illegal Dumping
Kossuth Street	Hill	1	0.1016035	9.8421823	Illegal Dumping
Kossuth Street	Hill	1	0.1016035	9.8421823	Illegal Dumping
Linden Street	East Rock	5	0.5086579	9.8297903	Illegal Dumping
Munson Street	Newhallville	3	0.3089743	9.7095439	Illegal Dumping
Pendleton Street	Edgewood	2	0.2065789	9.6815323	Illegal Dumping
Monroe Street	Fair Haven	2	0.2076276	9.6326314	Illegal Dumping
Willow Street	East Rock	10	1.0397909	9.6173182	Illegal Dumping

street_name	neighborhood	n_issues	street_length	issues_per_mile	request_type
Alden Avenue	Westville	4	0.4243344	9.4265284	Illegal Dumping
Plant Street	Amity	1	0.1075060	9.3018034	Illegal Dumping
State Street	Downtown	6	0.6486321	9.2502361	Illegal Dumping
Mansfield Street	Dixwell	1	0.1081169	9.2492464	Illegal Dumping
Ridge Street	East Rock	1	0.1081251	9.2485468	Illegal Dumping
Rosette Street	Hill	5	0.5461249	9.1554147	Illegal Dumping
Fairfield Street	Amity	8	0.8798249	9.0927187	Illegal Dumping
Springside Avenue	West Rock	4	0.4417680	9.0545259	Illegal Dumping
Winter Street	Dixwell	1	0.1115701	8.9629777	Illegal Dumping
Fitch Street	West Rock	2	0.2247947	8.8970082	Illegal Dumping
Moreland Road	Beaver Hills	3	0.3408103	8.8025518	Illegal Dumping
Valley Street	Westville	1	0.1141193	8.7627594	Illegal Dumping
Mitchell Drive	East Rock	3	0.3423740	8.7623485	Illegal Dumping
County Street	Dixwell	2	0.2289977	8.7337109	Illegal Dumping
Revere Street	Fair Haven Heights	1	0.1153553	8.6688727	Illegal Dumping
Revere Street	Fair Haven Heights	1	0.1153553	8.6688727	Illegal Dumping
Ruby Street	Beaver Hills	1	0.1155855	8.6516021	Illegal Dumping
Sherland Avenue	Fair Haven Heights	1	0.1156844	8.6442065	Illegal Dumping
Button Street	Hill	1	0.1170219	8.5454090	Illegal Dumping
Clinton Place	Fair Haven	1	0.1170499	8.5433658	Illegal Dumping
Harrington Avenue	Annex	1	0.1176195	8.5019912	Illegal Dumping
Munson Street	Dixwell	5	0.5891622	8.4866276	Illegal Dumping
Front Street	Fair Haven	7	0.8335743	8.3975718	Illegal Dumping
Dickerman Street	Dixwell	2	0.2394817	8.3513673	Illegal Dumping
Wooster Street	Wooster Square/Mill River	4	0.4859004	8.2321399	Illegal Dumping
Lancraft Street	Annex	2	0.2463691	8.1179003	Illegal Dumping
Mansfield Street	Prospect Hill	2	0.2473215	8.0866397	Illegal Dumping
Elliot Street	Hill	1	0.1242936	8.0454694	Illegal Dumping
Quinnipiac Avenue	Annex	2	0.2533323	7.8947706	Illegal Dumping
Clark Street	East Rock	2	0.2535524	7.8879151	Illegal Dumping
Hurlburt Street	Hill	1	0.1269610	7.8764362	Illegal Dumping
Blatchley Avenue	Fair Haven	3	0.3811083	7.8717787	Illegal Dumping
East Grand Avenue	Fair Haven Heights	5	0.6438653	7.7655988	Illegal Dumping
Kensington Street	Dwight	1	0.1297747	7.7056615	Illegal Dumping
Kensington Street	Dwight	1	0.1297747	7.7056615	Illegal Dumping
Edwards Street	East Rock	5	0.6522110	7.6662303	Illegal Dumping
Franklin Street	Wooster Square/Mill River	2	0.2633092	7.5956315	Illegal Dumping
Kimberly Avenue	Hill	3	0.3958840	7.5779766	Illegal Dumping
Blake Street	Beaver Hills	2	0.2650407	7.5460104	Illegal Dumping
Woodland Street	Dixwell	1	0.1331103	7.5125685	Illegal Dumping
West Park Avenue	Edgewood	2	0.2679796	7.4632555	Illegal Dumping
Lamberton Street	Hill	5	0.6740861	7.4174500	Illegal Dumping
Fountain Street	Westville	9	1.2172971	7.3934290	Illegal Dumping
Elizabeth Ann Drive	East Shore	1	0.1353908	7.3860253	Illegal Dumping
Pearl Street	East Rock	2	0.2708955	7.3829202	Illegal Dumping
Beers Street	Dwight	1	0.1368874	7.3052720	Illegal Dumping
Barnett Street	Westville	1	0.1385054	7.2199347	Illegal Dumping
Ferry Street	Fair Haven	4	0.5579110	7.1696017	Illegal Dumping
Mumford Road	Westville	1	0.1409902	7.0926903	Illegal Dumping
Clinton Avenue	Fair Haven	2	0.2820954	7.0897989	Illegal Dumping
Hilltop Road	Amity	1	0.1426086	7.0121981	Illegal Dumping
Anderson Street	East Rock	1	0.1429500	6.9954519	Illegal Dumping
Hazel Street	Newhallville	4	0.5753380	6.9524350	Illegal Dumping
Beecher Place	East Shore	1	0.1448896	6.9018056	Illegal Dumping
Winthrop Avenue	West River	1	0.1448926	6.9016652	Illegal Dumping
Cassius Street	Hill	1	0.1461879	6.8405120	Illegal Dumping
Liberty Street	Hill	1	0.1466821	6.8174666	Illegal Dumping
Ramsdell Street	Amity	2	0.2945843	6.7892277	Illegal Dumping
Hemingway Street	Fair Haven Heights	3	0.4424296	6.7807398	Illegal Dumping
Laura Street	Annex	1	0.1494845	6.6896589	Illegal Dumping
Anthony Street	Amity	1	0.1532072	6.5271090	Illegal Dumping
Pierpont Street	Fair Haven	2	0.3100685	6.4501881	Illegal Dumping
Lilac Street	Newhallville	2	0.3101706	6.4480639	Illegal Dumping
East Street	Wooster Square/Mill River	2	0.3109830	6.4312195	Illegal Dumping



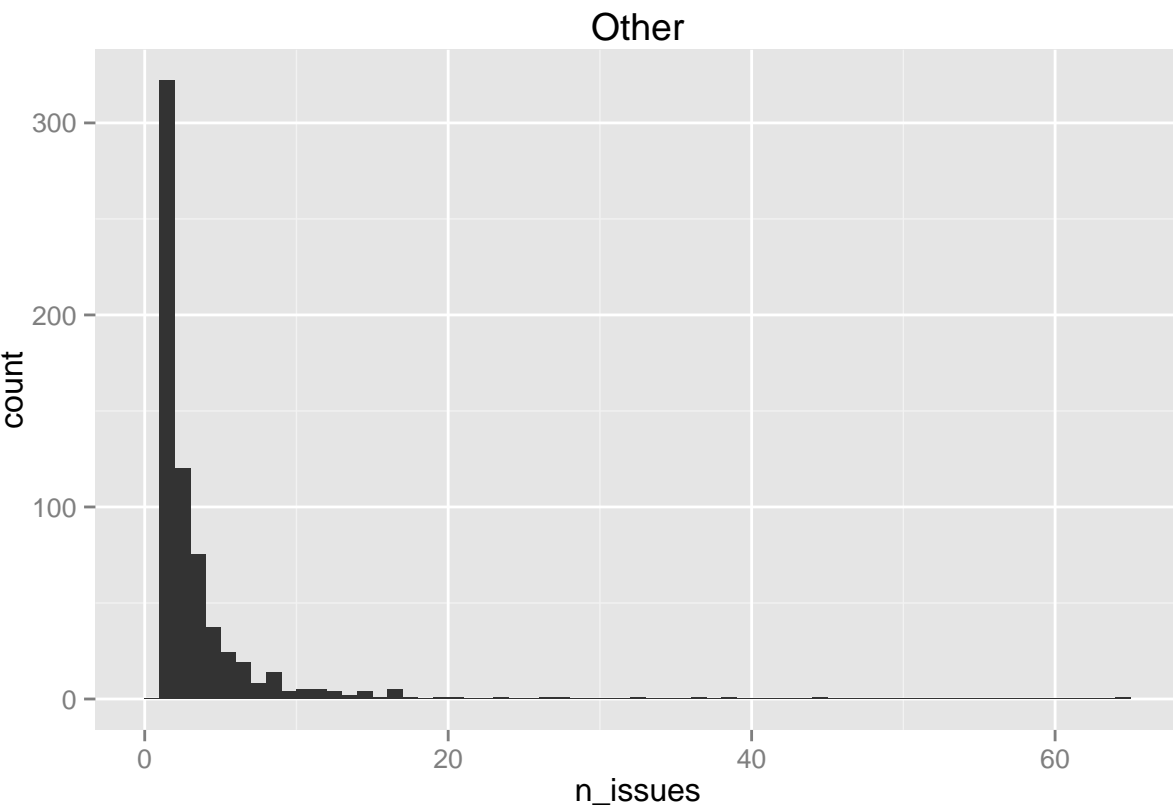
street_name	neighborhood	n_issues	street_length	issues_per_mile	request_type
Hemlock Road	Westville	2	0.3148510	6.3522107	Illegal Dumping
Victory Drive	Amity	1	0.1596160	6.2650344	Illegal Dumping
Stimson Road	Beaver Hills	1	0.1601223	6.2452275	Illegal Dumping
Poplar Street	Fair Haven	2	0.3208611	6.2332273	Illegal Dumping
Avon Street	East Rock	2	0.3236677	6.1791765	Illegal Dumping
Lake Place	Dixwell	1	0.1629253	6.1377822	Illegal Dumping
Exchange Street	Fair Haven	6	0.9840836	6.0970427	Illegal Dumping
Lombard Street	Fair Haven	7	1.1650639	6.0082540	Illegal Dumping
Melrose Drive	Quinnipiac	1	0.1694201	5.9024868	Illegal Dumping
Fournier Street	Beaver Hills	1	0.1696728	5.8936949	Illegal Dumping
East Pearl Street	Fair Haven	1	0.1705197	5.8644237	Illegal Dumping
Edgewood Avenue	Dwight	4	0.6831305	5.8553970	Illegal Dumping
Dover Street	Fair Haven	2	0.3421907	5.8446944	Illegal Dumping
Dover Street	Fair Haven	2	0.3421907	5.8446944	Illegal Dumping
Market Street	Fair Haven	2	0.3474226	5.7566771	Illegal Dumping
Plymouth Street	Hill	1	0.1755070	5.6977787	Illegal Dumping
Sherman Avenue	Dwight	1	0.1757774	5.6890142	Illegal Dumping
Fountain Street	Amity	6	1.0550222	5.6870841	Illegal Dumping
State Street	Wooster Square/Mill River	2	0.3524380	5.6747574	Illegal Dumping
Lawrence Street	East Rock	4	0.7099764	5.6339899	Illegal Dumping
Warren Place	East Rock	1	0.1787128	5.5955687	Illegal Dumping
Yale Avenue	Westville	3	0.5402933	5.5525394	Illegal Dumping
Cedar Street	Hill	2	0.3605580	5.5469581	Illegal Dumping
Eastern Street	Fair Haven Heights	2	0.3622149	5.5215844	Illegal Dumping
Oxford Street	Fair Haven Heights	1	0.1812281	5.5179075	Illegal Dumping
Oxford Street	Fair Haven Heights	1	0.1812281	5.5179075	Illegal Dumping
Foster Street	East Rock	2	0.3627332	5.5136945	Illegal Dumping
Lyon Street	Wooster Square/Mill River	1	0.1832697	5.4564386	Illegal Dumping
Aner Street	Fair Haven Heights	1	0.1834746	5.4503453	Illegal Dumping
James Street	Fair Haven	2	0.3708896	5.3924408	Illegal Dumping
Sheffield Avenue	Prospect Hill	1	0.1877586	5.3259878	Illegal Dumping
Howard Avenue	Hill	4	0.7518806	5.3199939	Illegal Dumping
Sylvan Avenue	Hill	3	0.5747179	5.2199519	Illegal Dumping
Morris Street	Hill	1	0.1949966	5.1282938	Illegal Dumping
Bishop Street	East Rock	3	0.5907038	5.0786878	Illegal Dumping
Mechanic Street	East Rock	1	0.1973588	5.0669135	Illegal Dumping
Middletown Avenue	Fair Haven	2	0.4019779	4.9753980	Illegal Dumping
Lloyd Street	Fair Haven	1	0.2019659	4.9513300	Illegal Dumping
Lloyd Street	Fair Haven	1	0.2019659	4.9513300	Illegal Dumping
Valley Street	West Rock	1	0.2039795	4.9024528	Illegal Dumping
Judith Terrace	Annex	1	0.2059384	4.8558213	Illegal Dumping
Hallock Street	Hill	1	0.2060594	4.8529698	Illegal Dumping
Howard Street	Fair Haven Heights	1	0.2066037	4.8401848	Illegal Dumping
Monroe Street	Fair Haven	1	0.2076276	4.8163157	Illegal Dumping
Union Avenue	Long Wharf	1	0.2096616	4.7695907	Illegal Dumping
Grant Street	Hill	1	0.2103279	4.7544815	Illegal Dumping
Valley Street	Amity	3	0.6360963	4.7162671	Illegal Dumping
Ellsworth Avenue	Beaver Hills	2	0.4252091	4.7035682	Illegal Dumping
Forest Road	Westville	2	0.4252357	4.7032739	Illegal Dumping
Putnam Street	Hill	2	0.4254057	4.7013949	Illegal Dumping
Chapel Street	Downtown	5	1.0692090	4.6763542	Illegal Dumping
Chapel Street	Downtown	5	1.0692090	4.6763542	Illegal Dumping
Eagle Street	East Rock	1	0.2153659	4.6432616	Illegal Dumping
State Street	Downtown	3	0.6486321	4.6251180	Illegal Dumping
Church Street	Downtown	2	0.4395389	4.5502233	Illegal Dumping
Crown Street	Downtown	4	0.8791276	4.5499652	Illegal Dumping
Whitney Avenue	Prospect Hill	1	0.2216697	4.5112175	Illegal Dumping
Greenwich Avenue	Hill	1	0.2219064	4.5064055	Illegal Dumping
Pine Street	Fair Haven	4	0.8963490	4.4625475	Illegal Dumping
Portsea Street	Hill	2	0.4491265	4.4530880	Illegal Dumping
Warwick Street	Annex	1	0.2263308	4.4183107	Illegal Dumping
Warwick Street	Annex	1	0.2263308	4.4183107	Illegal Dumping
Edgewood Avenue	Dwight	3	0.6831305	4.3915478	Illegal Dumping
Dorman Street	Newhallville	1	0.2283221	4.3797776	Illegal Dumping

street_name	neighborhood	n_issues	street_length	issues_per_mile	request_type
Whalley Avenue	Beaver Hills	2	0.4593522	4.3539581	Illegal Dumping
Gilbert Avenue	West River	2	0.4632152	4.3176478	Illegal Dumping
Emily Road	Quinnipiac	1	0.2318818	4.3125428	Illegal Dumping
Anita Street	Beaver Hills	1	0.2326573	4.2981668	Illegal Dumping
William Street	Wooster Square/Mill River	1	0.2332586	4.2870879	Illegal Dumping
Norton Street	Edgewood	1	0.2352372	4.2510284	Illegal Dumping
Norton Parkway	Beaver Hills	4	0.9471054	4.2233947	Illegal Dumping
Dickerman Street	Dixwell	1	0.2394817	4.1756837	Illegal Dumping
Chambers Street	Fair Haven	1	0.2399235	4.1679952	Illegal Dumping
Chambers Street	Fair Haven	1	0.2399235	4.1679952	Illegal Dumping
Rock Street	East Rock	1	0.2431253	4.1131056	Illegal Dumping
Atwater Street	Fair Haven	1	0.2431367	4.1129127	Illegal Dumping
Atwater Street	Fair Haven	1	0.2431367	4.1129127	Illegal Dumping
Central Avenue	Westville	2	0.4902698	4.0793866	Illegal Dumping
Elm Street	Dwight	3	0.7384336	4.0626535	Illegal Dumping
Kneeland Road	East Shore	1	0.2473367	4.0430721	Illegal Dumping
East Rock Road	Prospect Hill	2	0.5000661	3.9994715	Illegal Dumping
John W Murphy Drive	Fair Haven	1	0.2524125	3.9617687	Illegal Dumping
John W Murphy Drive	Fair Haven	1	0.2524125	3.9617687	Illegal Dumping
Quinnipiac Avenue	Annex	1	0.2533323	3.9473853	Illegal Dumping
Chapel Street	Wooster Square/Mill River	4	1.0136879	3.9459878	Illegal Dumping
Clark Street	East Rock	1	0.2535524	3.9439575	Illegal Dumping
Harper Avenue	Amity	1	0.2555486	3.9131507	Illegal Dumping
Orange Street	East Rock	3	0.7671879	3.9103849	Illegal Dumping
Seneca Road	Amity	1	0.2570471	3.8903380	Illegal Dumping
Newhall Street	Newhallville	1	0.2573993	3.8850143	Illegal Dumping
Sea Street	Hill	2	0.5185995	3.8565409	Illegal Dumping
Russell Street	Fair Haven Heights	4	1.0493334	3.8119439	Illegal Dumping
Admiral Street	Dixwell	1	0.2637342	3.7916967	Illegal Dumping
Humphrey Street	East Rock	2	0.5382259	3.7159120	Illegal Dumping
Ellsworth Avenue	Edgewood	1	0.2692809	3.7135937	Illegal Dumping
Yale Avenue	Westville	2	0.5402933	3.7016929	Illegal Dumping
Pearl Street	East Rock	1	0.2708955	3.6914601	Illegal Dumping
Fowler Street	Amity	1	0.2711998	3.6873179	Illegal Dumping
Starr Street	Prospect Hill	1	0.2714071	3.6845024	Illegal Dumping
South Water Street	Hill	1	0.2730207	3.6627262	Illegal Dumping
Adeline Street	Hill	1	0.2741505	3.6476313	Illegal Dumping
Dixwell Avenue	Newhallville	1	0.2788937	3.5855960	Illegal Dumping
Howe Street	Dwight	1	0.2791614	3.5821570	Illegal Dumping
Everit Street	East Rock	1	0.2798885	3.5728517	Illegal Dumping
Clinton Avenue	Fair Haven	1	0.2820954	3.5448995	Illegal Dumping
Fairmont Avenue	Annex	1	0.2844030	3.5161371	Illegal Dumping
Fairmont Avenue	Annex	1	0.2844030	3.5161371	Illegal Dumping
Orange Street	Downtown	2	0.5766699	3.4681888	Illegal Dumping
Glen Road	Beaver Hills	2	0.5973037	3.3483804	Illegal Dumping
Chapel Street	Edgewood	2	0.5999659	3.3335229	Illegal Dumping
Chapel Street	Edgewood	2	0.5999659	3.3335229	Illegal Dumping
Marvelwood Drive	Westville	1	0.3018278	3.3131474	Illegal Dumping
Orchard Street	Dixwell	1	0.3026640	3.3039933	Illegal Dumping
Orchard Street	Dixwell	1	0.3026640	3.3039933	Illegal Dumping
Colony Road	Beaver Hills	1	0.3082192	3.2444441	Illegal Dumping
Colony Road	Beaver Hills	1	0.3082192	3.2444441	Illegal Dumping
Pierpont Street	Fair Haven	1	0.3100685	3.2250940	Illegal Dumping
Pierpont Street	Fair Haven	1	0.3100685	3.2250940	Illegal Dumping
Roger White Drive	Beaver Hills	1	0.3109555	3.2158947	Illegal Dumping
East Street	Wooster Square/Mill River	1	0.3109830	3.2156098	Illegal Dumping
Canner Street	East Rock	2	0.6225430	3.2126292	Illegal Dumping
Temple Street	Downtown	2	0.6225582	3.2125510	Illegal Dumping
Greene Street	Wooster Square/Mill River	1	0.3138814	3.1859167	Illegal Dumping
Goffe Terrace	Beaver Hills	2	0.6295469	3.1768879	Illegal Dumping
Goffe Terrace	Beaver Hills	2	0.6295469	3.1768879	Illegal Dumping
Bellevue Road	Beaver Hills	1	0.3176761	3.1478602	Illegal Dumping
Henry Street	Dixwell	2	0.6402459	3.1237997	Illegal Dumping
East Grand Avenue	Fair Haven Heights	2	0.6438653	3.1062395	Illegal Dumping

street_name	neighborhood	n_issues	street_length	issues_per_mile	request_type
Maple Street	Edgewood	2	0.6464157	3.0939844	Illegal Dumping
River Street	Fair Haven	2	0.6485869	3.0836268	Illegal Dumping
East Rock Road	East Rock	1	0.3259498	3.0679572	Illegal Dumping
Bradley Street	Downtown	1	0.3305096	3.0256310	Illegal Dumping
Winthrop Avenue	Beaver Hills	1	0.3315126	3.0164769	Illegal Dumping
Chapel Street	Westville	3	1.0007034	2.9978912	Illegal Dumping
Kendall Street	Annex	1	0.3344871	2.9896516	Illegal Dumping
Sherman Avenue	Dixwell	1	0.3360421	2.9758180	Illegal Dumping
George Street	West River	2	0.6727236	2.9729894	Illegal Dumping
Townsend Avenue	Annex	1	0.3407540	2.9346680	Illegal Dumping
Townsend Avenue	Annex	1	0.3407540	2.9346680	Illegal Dumping
Peat Meadow Road	Annex	1	0.3410343	2.9322566	Illegal Dumping
Dover Street	Fair Haven	1	0.3421907	2.9223472	Illegal Dumping
English Street	Fair Haven	1	0.3424198	2.9203920	Illegal Dumping
Bailey Street	Fair Haven	1	0.3439334	2.9075393	Illegal Dumping
Wintergreen Avenue	West Rock	4	1.3965765	2.8641468	Illegal Dumping
Nicoll Street	East Rock	1	0.3493867	2.8621585	Illegal Dumping
Nicoll Street	East Rock	1	0.3493867	2.8621585	Illegal Dumping
Glenview Terrace	Amity	1	0.3508537	2.8501906	Illegal Dumping
Blake Street	West Rock	1	0.3511233	2.8480028	Illegal Dumping
West Elm Street	Westville	2	0.7095281	2.8187749	Illegal Dumping
Cold Spring Street	East Rock	1	0.3557521	2.8109461	Illegal Dumping
Parmelee Avenue	West River	1	0.3564732	2.8052597	Illegal Dumping
Osborn Avenue	Beaver Hills	1	0.3592668	2.7834469	Illegal Dumping
Cedar Street	Hill	1	0.3605580	2.7734790	Illegal Dumping
Eastern Street	Fair Haven Heights	1	0.3622149	2.7607922	Illegal Dumping
Eastern Street	Fair Haven Heights	1	0.3622149	2.7607922	Illegal Dumping
Gando Drive	Quinnipiac	1	0.3689871	2.7101218	Illegal Dumping
Kenny Drive	Quinnipiac	1	0.3701722	2.7014453	Illegal Dumping
James Street	Fair Haven	1	0.3708896	2.6962204	Illegal Dumping
Dyer Street	Beaver Hills	2	0.7525483	2.6576367	Illegal Dumping
Whitney Avenue	East Rock	1	0.3779844	2.6456117	Illegal Dumping
Whitney Avenue	East Rock	1	0.3779844	2.6456117	Illegal Dumping
Diamond Street	Beaver Hills	1	0.3817897	2.6192428	Illegal Dumping
Water Street	Long Wharf	1	0.3823129	2.6156585	Illegal Dumping
Wayfarer Street	West Rock	1	0.3838217	2.6053763	Illegal Dumping
Wayfarer Street	West Rock	1	0.3838217	2.6053763	Illegal Dumping
Chatham Street	Fair Haven	2	0.7696219	2.5986786	Illegal Dumping
Clifton Street	Fair Haven Heights	2	0.7734665	2.5857618	Illegal Dumping
Grand Avenue	Wooster Square/Mill River	2	0.7896551	2.5327512	Illegal Dumping
Edgewood Avenue	Edgewood	4	1.5831569	2.5265974	Illegal Dumping
Shelton Avenue	Newhallville	1	0.3973607	2.5166052	Illegal Dumping
Ray Road	Westville	1	0.4009101	2.4943248	Illegal Dumping
West Rock Avenue	Westville	1	0.4035379	2.4780820	Illegal Dumping
West Rock Avenue	Westville	1	0.4035379	2.4780820	Illegal Dumping
Elm Street	Edgewood	2	0.8212605	2.4352810	Illegal Dumping
Lawncrest Road	Amity	1	0.4109376	2.4334595	Illegal Dumping
Front Street	Fair Haven	2	0.8335743	2.3993062	Illegal Dumping
Front Street	Fair Haven	2	0.8335743	2.3993062	Illegal Dumping
Front Street	Fair Haven	2	0.8335743	2.3993062	Illegal Dumping
Forest Road	Westville	1	0.4252357	2.3516370	Illegal Dumping
Woolsey Street	Fair Haven	1	0.4261201	2.3467564	Illegal Dumping
Elm Street	Downtown	2	0.8568449	2.3341447	Illegal Dumping
Starr Street	Newhallville	1	0.4301960	2.3245218	Illegal Dumping
Woodward Avenue	Annex	1	0.4303357	2.3237670	Illegal Dumping
Washington Avenue	Hill	2	0.8682067	2.3035989	Illegal Dumping
Church Street	Downtown	1	0.4395389	2.2751117	Illegal Dumping
Crown Street	Downtown	2	0.8791276	2.2749826	Illegal Dumping
Chapel Street	Fair Haven	2	0.8931023	2.2393852	Illegal Dumping
Pine Street	Fair Haven	2	0.8963490	2.2312738	Illegal Dumping
Curtis Drive	Westville	1	0.4545375	2.2000385	Illegal Dumping
Whalley Avenue	Beaver Hills	1	0.4593522	2.1769790	Illegal Dumping
Edgewood Avenue	Westville	2	0.9198778	2.1742017	Illegal Dumping
Fulton Street	Annex	1	0.4629776	2.1599319	Illegal Dumping

street_name	neighborhood	n_issues	street_length	issues_per_mile	request_type
Fulton Street	Annex	1	0.4629776	2.1599319	Illegal Dumping
Westwood Road	Westville	1	0.4833635	2.0688366	Illegal Dumping
Wooster Street	Wooster Square/Mill River	1	0.4859004	2.0580350	Illegal Dumping
Wooster Street	Wooster Square/Mill River	1	0.4859004	2.0580350	Illegal Dumping
Cottage Street	East Rock	1	0.4867059	2.0546288	Illegal Dumping
Central Avenue	Westville	1	0.4902698	2.0396933	Illegal Dumping
Exchange Street	Fair Haven	2	0.9840836	2.0323476	Illegal Dumping
Livingston Street	East Rock	1	0.5061122	1.9758464	Illegal Dumping
Sea Street	Hill	1	0.5185995	1.9282704	Illegal Dumping
Cove Street	East Shore	1	0.5240122	1.9083524	Illegal Dumping
Grafton Street	Fair Haven	1	0.5334183	1.8747013	Illegal Dumping
Trumbull Street	Downtown	1	0.5370371	1.8620687	Illegal Dumping
Humphrey Street	East Rock	1	0.5382259	1.8579560	Illegal Dumping
Thompson Street	Newhallville	1	0.5397572	1.8526847	Illegal Dumping
Peck Street	Fair Haven	2	1.0892966	1.8360473	Illegal Dumping
Ivy Street	Newhallville	1	0.5532220	1.8075925	Illegal Dumping
Ferry Street	Fair Haven	1	0.5579110	1.7924004	Illegal Dumping
Middletown Avenue	Quinnipiac	3	1.6784178	1.7873977	Illegal Dumping
Stevenson Road	Westville	1	0.5723197	1.7472751	Illegal Dumping
Spring Avenue	Hill	1	0.5782223	1.7294387	Illegal Dumping
Spring Avenue	Hill	1	0.5782223	1.7294387	Illegal Dumping
Lombard Street	Fair Haven	2	1.1650639	1.7166440	Illegal Dumping
Whalley Avenue	Edgewood	1	0.5833796	1.7141497	Illegal Dumping
Woodward Avenue	East Shore	1	0.5838340	1.7128157	Illegal Dumping
Davenport Avenue	Hill	1	0.5847153	1.7102340	Illegal Dumping
Munson Street	Dixwell	1	0.5891622	1.6973255	Illegal Dumping
Munson Street	Dixwell	1	0.5891622	1.6973255	Illegal Dumping
Lexington Avenue	Fair Haven Heights	1	0.5997140	1.6674616	Illegal Dumping
Temple Street	Downtown	1	0.6225582	1.6062755	Illegal Dumping
Goffe Terrace	Beaver Hills	1	0.6295469	1.5884439	Illegal Dumping
Clay Street	Fair Haven	1	0.6344901	1.5760688	Illegal Dumping
East Grand Avenue	Fair Haven Heights	1	0.6438653	1.5531198	Illegal Dumping
River Street	Fair Haven	1	0.6485869	1.5418134	Illegal Dumping
River Street	Fair Haven	1	0.6485869	1.5418134	Illegal Dumping
Grand Avenue	Fair Haven	2	1.3560422	1.4748804	Illegal Dumping
Saltonstall Avenue	Fair Haven	1	0.6818528	1.4665922	Illegal Dumping
Quinnipiac Avenue	Quinnipiac	2	1.3831448	1.4459802	Illegal Dumping
Derby Avenue	West River	1	0.7036537	1.4211537	Illegal Dumping
Lawrence Street	East Rock	1	0.7099764	1.4084975	Illegal Dumping
Highland Street	Prospect Hill	1	0.7115617	1.4053594	Illegal Dumping
Conrad Drive	Westville	1	0.7235530	1.3820688	Illegal Dumping
Elm Street	Dwight	1	0.7384336	1.3542178	Illegal Dumping
Dyer Street	Beaver Hills	1	0.7525483	1.3288183	Illegal Dumping
Orange Street	East Rock	1	0.7671879	1.3034616	Illegal Dumping
Crescent Street	Beaver Hills	1	0.7721049	1.2951608	Illegal Dumping
Crescent Street	Beaver Hills	1	0.7721049	1.2951608	Illegal Dumping
Huntington Street	Prospect Hill	1	0.7780186	1.2853163	Illegal Dumping
Huntington Street	Prospect Hill	1	0.7780186	1.2853163	Illegal Dumping
Grand Avenue	Wooster Square/Mill River	1	0.7896551	1.2663756	Illegal Dumping
Grand Avenue	Wooster Square/Mill River	1	0.7896551	1.2663756	Illegal Dumping
Edgewood Avenue	Edgewood	2	1.5831569	1.2632987	Illegal Dumping
George Street	Downtown	1	0.8539665	1.1710062	Illegal Dumping
Chapel Street	Fair Haven	1	0.8931023	1.1196926	Illegal Dumping
Townsend Avenue	East Shore	1	0.9019680	1.1086868	Illegal Dumping
Edgewood Avenue	Westville	1	0.9198778	1.0871009	Illegal Dumping
Bassett Street	Newhallville	1	0.9234430	1.0829039	Illegal Dumping
Whalley Avenue	Amity	1	0.9397124	1.0641554	Illegal Dumping
Norton Parkway	Beaver Hills	1	0.9471054	1.0558487	Illegal Dumping
Sargent Drive	Long Wharf	1	0.9633777	1.0380145	Illegal Dumping
Chapel Street	Westville	1	1.0007034	0.9992971	Illegal Dumping
Chapel Street	Wooster Square/Mill River	1	1.0136879	0.9864970	Illegal Dumping
Chapel Street	Wooster Square/Mill River	1	1.0136879	0.9864970	Illegal Dumping
Chapel Street	Downtown	1	1.0692090	0.9352708	Illegal Dumping
Lombard Street	Fair Haven	1	1.1650639	0.8583220	Illegal Dumping

street_name	neighborhood	n_issues	street_length	issues_per_mile	request_type
Long Wharf Drive	Long Wharf	1	1.2041590	0.8304551	Illegal Dumping
Fountain Street	Westville	1	1.2172971	0.8214921	Illegal Dumping
Quinnipiac Avenue	Quinnipiac	1	1.3831448	0.7229901	Illegal Dumping
Forbes Avenue	Annex	1	1.4139329	0.7072471	Illegal Dumping
Chapel Street	Annex	1	NA	NA	Illegal Dumping
Chapel Street	Hill	1	NA	NA	Illegal Dumping
Crescent Street	Newhallville	2	NA	NA	Illegal Dumping
Ferry Street	Fair Haven Heights	1	NA	NA	Illegal Dumping
Fountain Street	Hill	1	NA	NA	Illegal Dumping
Greenwood Street	Long Wharf	1	NA	NA	Illegal Dumping
Main Street	Annex	1	NA	NA	Illegal Dumping
Main Street	Annex	5	NA	NA	Illegal Dumping
Middletown Avenue	Downtown	1	NA	NA	Illegal Dumping
Norton Parkway	West River	1	NA	NA	Illegal Dumping
Sheffield Avenue	Newhallville	1	NA	NA	Illegal Dumping
Sherman Avenue	Edgewood	3	NA	NA	Illegal Dumping
State Street		1	NA	NA	Illegal Dumping
Terrace Street	East Shore	1	NA	NA	Illegal Dumping
West Rock Avenue	Edgewood	1	NA	NA	Illegal Dumping



street_name	neighborhood	n_issues	street_length	issues_per_mile	request_type
Olive Street	Wooster Square/Mill River	8	0.0236420	338.3813955	Other
East Grand Avenue	Quinnipiac	2	0.0076975	259.8252149	Other
Pardee Place	Amity	4	0.0156728	255.2192109	Other
Academy Street	Wooster Square/Mill River	8	0.0387836	206.2729298	Other
Church Street	Hill	3	0.0185821	161.4454039	Other
Howe Street	Downtown	8	0.0571212	140.0531713	Other
East Grand Avenue	Quinnipiac	1	0.0076975	129.9126074	Other
Wooster Place	Wooster Square/Mill River	5	0.0389794	128.2727871	Other
Court Street	Wooster Square/Mill River	10	0.0963123	103.8289258	Other
Dayton Street	Amity	3	0.0301614	99.4647689	Other
Hughes Place	Wooster Square/Mill River	2	0.0227045	88.0882633	Other
Hallock Avenue	Long Wharf	3	0.0344343	87.1225375	Other
State Street	East Rock	27	0.3186086	84.7434703	Other
Pearl Street	Downtown	4	0.0473597	84.4599511	Other
Eld Street	Downtown	14	0.1776704	78.7976045	Other
Ferry Street	Annex	1	0.0128029	78.1074460	Other

street_name	neighborhood	n_issues	street_length	issues_per_mile	request_type
Meadow Street	Hill	3	0.0400469	74.9121919	Other
State Street	Wooster Square/Mill River	26	0.3524380	73.7718458	Other
Church Street	Downtown	32	0.4395389	72.8035733	Other
Union Street	Downtown	9	0.1261527	71.3421095	Other
Lincoln Street	East Rock	3	0.0429930	69.7787925	Other
Nash Street	East Rock	16	0.2373071	67.4231812	Other
Colonial Place	Westville	2	0.0299713	66.7305935	Other
Orange Street	Downtown	38	0.5766699	65.8955874	Other
Roosevelt Street	Quinnipiac	5	0.0770411	64.9004651	Other
Warren Street	Wooster Square/Mill River	4	0.0626054	63.8922717	Other
Mechanic Street	East Rock	12	0.1973588	60.8029619	Other
Chapel Street	Downtown	64	1.0692090	59.8573334	Other
Dixwell Avenue	Downtown	1	0.0170455	58.6664706	Other
Blake Street	Westville	8	0.1393396	57.4136664	Other
Orange Street	East Rock	44	0.7671879	57.3523124	Other
Goodyear Street	Newhallville	5	0.0872803	57.2867043	Other
Runo Terrace	Fair Haven Heights	3	0.0535262	56.0473447	Other
State Street	Downtown	36	0.6486321	55.5014165	Other
Lyon Street	Wooster Square/Mill River	10	0.1832697	54.5643855	Other
Dwight Street	West River	2	0.0370083	54.0418704	Other
Lynwood Place	Downtown	4	0.0741889	53.9164121	Other
Church Street	Hill	1	0.0185821	53.8151346	Other
Union Avenue	Long Wharf	11	0.2096616	52.4654978	Other
Platt Street	Dwight	4	0.0771797	51.8271247	Other
1st Avenue	Fair Haven Heights	7	0.1381223	50.6797128	Other
Batter Terrace	West River	2	0.0400610	49.9238151	Other
Clifton Street	Quinnipiac	2	0.0425857	46.9640935	Other
Mansfield Street	Dixwell	5	0.1081169	46.2462320	Other
Goodyear Street	Newhallville	4	0.0872803	45.8293634	Other
Leroy Terrace	East Shore	1	0.0230094	43.4604748	Other
Harrison Street	Westville	4	0.0920679	43.4462128	Other
Barnett Street	Westville	6	0.1385054	43.3196081	Other
Court Street	Wooster Square/Mill River	4	0.0963123	41.5315703	Other
Pequot Street	Fair Haven Heights	1	0.0241239	41.4526343	Other
Compton Street	Dixwell	4	0.0967958	41.3240946	Other
Downing Street	Fair Haven	7	0.1697196	41.2445056	Other
James Street	Wooster Square/Mill River	1	0.0243232	41.1129753	Other
Pearl Street	East Rock	11	0.2708955	40.6060614	Other
Emerson Street	Westville	3	0.0744940	40.2716848	Other
Lamberton Street	Long Wharf	1	0.0249943	40.0090824	Other
Bishop Street	East Rock	23	0.5907038	38.9366063	Other
Perkins Street	Fair Haven	3	0.0789482	37.9996071	Other
Alden Avenue	Westville	16	0.4243344	37.7061136	Other
Woodland Street	Dixwell	5	0.1331103	37.5628426	Other
College Street	Downtown	16	0.4274058	37.4351490	Other
Runo Terrace	Fair Haven Heights	2	0.0535262	37.3648965	Other
Nicoll Street	East Rock	13	0.3493867	37.2080610	Other
Cedar Street	Long Wharf	1	0.0269238	37.1418374	Other
Whitney Avenue	East Rock	14	0.3779844	37.0385634	Other
Ashmun Street	Downtown	2	0.0540948	36.9721398	Other
Quinnipiac Avenue	Fair Haven Heights	20	0.5547728	36.0507963	Other
Hyde Street	East Shore	5	0.1399378	35.7301717	Other
Whitney Avenue	Downtown	6	0.1703607	35.2193808	Other
Fitch Street	Westville	4	0.1139112	35.1150746	Other
Pleasant Street	East Rock	3	0.0862263	34.7921630	Other
William Street	Wooster Square/Mill River	8	0.2332586	34.2967033	Other
Lewis Street	Fair Haven	1	0.0293926	34.0221347	Other
Norton Street	Beaver Hills	5	0.1578577	31.6740893	Other
Clark Street	East Rock	8	0.2535524	31.5516603	Other
Hotchkiss Street	Edgewood	2	0.0634358	31.5279468	Other
Salem Street	Hill	2	0.0664864	30.0813377	Other
Legion Avenue	Hill	1	0.0332885	30.0404188	Other
Fitch Street	Edgewood	1	0.0334435	29.9011662	Other
Auburn Street	West River	1	0.0339810	29.4282278	Other

street_name	neighborhood	n_issues	street_length	issues_per_mile	request_type
Lowin Avenue	Westville	2	0.0683579	29.2577721	Other
Central Avenue	Westville	14	0.4902698	28.5557062	Other
Auburn Street	Hill	1	0.0350755	28.5099309	Other
Winthrop Avenue	West River	4	0.1448926	27.6066608	Other
Eden Street	East Shore	3	0.1097586	27.3327033	Other
University Place	Dwight	3	0.1104890	27.1520355	Other
View Street	East Rock	3	0.1120052	26.7844713	Other
Hillside Avenue	Annex	4	0.1500292	26.6614714	Other
Academy Street	Wooster Square/Mill River	1	0.0387836	25.7841162	Other
Temple Street	Downtown	16	0.6225582	25.7004079	Other
Wooster Place	Wooster Square/Mill River	1	0.0389794	25.6545574	Other
Watson Street	Newhallville	2	0.0784900	25.4809623	Other
Perkins Street	Fair Haven	2	0.0789482	25.3330714	Other
Townsend Street	Dixwell	1	0.0396589	25.2150208	Other
Batter Terrace	West River	1	0.0400610	24.9619075	Other
Hervey Street	East Shore	6	0.2409162	24.9049232	Other
Arden Street	East Shore	3	0.1206380	24.8677844	Other
Clinton Avenue	Fair Haven	7	0.2820954	24.8142962	Other
Beacon Avenue	Annex	4	0.1649036	24.2565954	Other
Autumn Street	Prospect Hill	3	0.1244107	24.1136890	Other
Bradley Street	Wooster Square/Mill River	1	0.0420887	23.7593646	Other
Livingston Street	East Rock	12	0.5061122	23.7101572	Other
Lenox Street	Fair Haven Heights	10	0.4395843	22.7487645	Other
Whitney Avenue	Prospect Hill	5	0.2216697	22.5560874	Other
Trumbull Street	Downtown	12	0.5370371	22.3448249	Other
High Street	Downtown	8	0.3592231	22.2702841	Other
Summit Street	Fair Haven Heights	6	0.2704750	22.1832001	Other
Huntington Road	Annex	1	0.0451659	22.1406167	Other
Foster Street	East Rock	8	0.3627332	22.0547780	Other
Robertson Street	Fair Haven Heights	2	0.0935506	21.3788032	Other
Pearl Street	Downtown	1	0.0473597	21.1149878	Other
Reservoir Street	Prospect Hill	1	0.0474208	21.0877969	Other
Dwight Street	Dwight	7	0.3353290	20.8750216	Other
Waverly Street	West River	1	0.0479484	20.8557356	Other
Mitchell Drive	East Rock	7	0.3423740	20.4454797	Other
Olive Street	Downtown	4	0.1956954	20.4399283	Other
Woodside Terrace	Westville	1	0.0493074	20.2809457	Other
Woodside Terrace	Westville	1	0.0493074	20.2809457	Other
Boston Avenue	Annex	1	0.0503483	19.8616528	Other
John W Murphy Drive	Fair Haven	5	0.2524125	19.8088436	Other
Park Street	Downtown	6	0.3078484	19.4901143	Other
Winchester Avenue	Dixwell	4	0.2075273	19.2745690	Other
Hubinger Street	Edgewood	3	0.1560082	19.2297524	Other
Humphrey Street	Fair Haven	2	0.1040214	19.2268080	Other
Greene Street	Wooster Square/Mill River	6	0.3138814	19.1155000	Other
Lawrence Street	Prospect Hill	2	0.1057091	18.9198398	Other
Park Street	Hill	2	0.1057916	18.9050863	Other
Forest Road	Westville	8	0.4252357	18.8130957	Other
Chapel Street	Wooster Square/Mill River	19	1.0136879	18.7434422	Other
Tilton Street	Dixwell	3	0.1608027	18.6563981	Other
Garden Street	Dwight	1	0.0539010	18.5525285	Other
Cottage Street	East Rock	9	0.4867059	18.4916595	Other
Argonne Street	Edgewood	2	0.1081750	18.4885519	Other
Lexington Avenue	Fair Haven Heights	11	0.5997140	18.3420778	Other
Lincoln Street	Downtown	3	0.1644848	18.2387635	Other
Bradley Street	Downtown	6	0.3305096	18.1537858	Other
Greenwich Avenue	Hill	4	0.2219064	18.0256219	Other
Minor Street	Hill	3	0.1664457	18.0239002	Other
Rosewood Avenue	Fair Haven Heights	2	0.1120488	17.8493657	Other
Roydon Road	Beaver Hills	3	0.1686189	17.7915977	Other
East Pearl Street	Fair Haven	3	0.1705197	17.5932711	Other
Howe Street	Downtown	1	0.0571212	17.5066464	Other
Elm Street	Downtown	15	0.8568449	17.5060852	Other
Burton Street	Westville	3	0.1730150	17.3395405	Other

street_name	neighborhood	n_issues	street_length	issues_per_mile	request_type
Revere Street	Fair Haven Heights	2	0.1153553	17.3377455	Other
Sherland Avenue	Fair Haven Heights	2	0.1156844	17.2884130	Other
Russo Terrace	Fair Haven Heights	1	0.0578559	17.2843239	Other
Arthur Street	Hill	1	0.0578624	17.2823810	Other
Arthur Street	Hill	1	0.0578624	17.2823810	Other
Norton Street	Edgewood	4	0.2352372	17.0041136	Other
Huntington Avenue	Annex	2	0.1180665	16.9396007	Other
Sheldon Terrace	Prospect Hill	2	0.1184801	16.8804694	Other
Russell Street	Annex	1	0.0595369	16.7962961	Other
Wilson Street	Hill	1	0.0601915	16.6136336	Other
Tour Avenue	Westville	1	0.0615012	16.2598449	Other
East Street	Wooster Square/Mill River	5	0.3109830	16.0780488	Other
Frederick Street	Amity	4	0.2507044	15.9550455	Other
Crown Street	Downtown	14	0.8791276	15.9248782	Other
Quinnipiac Avenue	Annex	4	0.2533323	15.7895411	Other
Canner Street	Prospect Hill	7	0.4435559	15.7815500	Other
Blatchley Avenue	Fair Haven	6	0.3811083	15.7435573	Other
State Street	East Rock	5	0.3186086	15.6932352	Other
Prospect Street	Prospect Hill	6	0.3842830	15.6134929	Other
Front Street	Fair Haven	13	0.8335743	15.5954904	Other
Audubon Street	Downtown	4	0.2578558	15.5125485	Other
Lawrence Street	East Rock	11	0.7099764	15.4934723	Other
Chestnut Street	Wooster Square/Mill River	1	0.0645434	15.4934467	Other
Artizan Street	Downtown	1	0.0650558	15.3714217	Other
Edwards Street	East Rock	10	0.6522110	15.3324606	Other
Mechanic Street	East Rock	3	0.1973588	15.2007405	Other
Salem Street	Hill	1	0.0664864	15.0406689	Other
West Rock Avenue	Westville	6	0.4035379	14.8684919	Other
Lowin Avenue	Westville	1	0.0683579	14.6288860	Other
Wooster Street	Wooster Square/Mill River	7	0.4859004	14.4062449	Other
King Place	Hill	1	0.0695949	14.3688782	Other
King Place	Hill	1	0.0695949	14.3688782	Other
Court Street	Downtown	5	0.3482619	14.3570110	Other
Dixwell Avenue	Newhallville	4	0.2788937	14.3423840	Other
Woodbridge Avenue	Westville	4	0.2858210	13.9947715	Other
Anderson Street	East Rock	2	0.1429500	13.9909038	Other
Eastern Street	Fair Haven Heights	5	0.3622149	13.8039610	Other
Lines Street	Hill	1	0.0736415	13.5792935	Other
East Street	Long Wharf	1	0.0746010	13.4046496	Other
Chamberlain Place	Annex	1	0.0748297	13.3636733	Other
Warwick Street	Annex	3	0.2263308	13.2549320	Other
Arch Street	Hill	2	0.1525654	13.1091352	Other
Grove Street	Downtown	8	0.6299576	12.6992675	Other
Irving Street	West River	3	0.2368298	12.6673255	Other
Fountain Terrace	Westville	2	0.1580052	12.6578137	Other
Frances Hunter Drive	Dixwell	2	0.1585803	12.6119088	Other
Bellevue Road	Beaver Hills	4	0.3176761	12.5914409	Other
Prospect Street	Downtown	3	0.2393937	12.5316575	Other
Marlin Drive	Westville	1	0.0798312	12.5264235	Other
Lighthouse Point Terrace	East Shore	1	0.0800617	12.4903696	Other
Poplar Street	Fair Haven	4	0.3208611	12.4664547	Other
York Street	Downtown	5	0.4029923	12.4071862	Other
Milton Street	Annex	2	0.1617583	12.3641293	Other
State Street	Downtown	8	0.6486321	12.3336481	Other
Quinnipiac Avenue	Quinnipiac	17	1.3831448	12.2908313	Other
Woodward Avenue	East Shore	7	0.5838340	11.9897099	Other
Downing Street	Fair Haven	2	0.1697196	11.7841445	Other
Day Street	Dwight	1	0.0849743	11.7682695	Other
Whitney Avenue	Downtown	2	0.1703607	11.7397936	Other
Newhall Street	Newhallville	3	0.2573993	11.6550430	Other
Willow Street	East Rock	12	1.0397909	11.5407819	Other
Truman Street	Hill	3	0.2601054	11.5337848	Other
Crofton Street	Annex	2	0.1744649	11.4636262	Other
Lake Place	Downtown	1	0.0874829	11.4308015	Other



street_name	neighborhood	n_issues	street_length	issues_per_mile	request_type
Willard Street	Westville	6	0.5263154	11.4000082	Other
Shepard Street	Newhallville	1	0.0877542	11.3954634	Other
Pond Street	Newhallville	3	0.2664687	11.2583579	Other
Eld Street	Downtown	2	0.1776704	11.2568006	Other
West Park Avenue	Edgewood	3	0.2679796	11.1948832	Other
Humphrey Street	East Rock	6	0.5382259	11.1477360	Other
Ellsworth Avenue	Edgewood	3	0.2692809	11.1407811	Other
Townsend Avenue	East Shore	10	0.9019680	11.0868676	Other
Pope Street	East Shore	3	0.2720676	11.0266700	Other
Welcome Street	Fair Haven Heights	1	0.0917225	10.9024454	Other
Winthrop Avenue	Edgewood	2	0.1845038	10.8398838	Other
Loomis Place	Prospect Hill	1	0.0933225	10.7155245	Other
Clinton Avenue	Fair Haven	3	0.2820954	10.6346984	Other
Winchester Avenue	Newhallville	2	0.1883980	10.6158234	Other
Hine Place	East Rock	1	0.0946126	10.5694141	Other
Porter Street	West River	1	0.0951061	10.5145694	Other
Haven Street	Fair Haven	1	0.0959963	10.4170697	Other
Prospect Street	Prospect Hill	4	0.3842830	10.4089952	Other
Oak Ridge Drive	Quinnipiac	1	0.0960753	10.4085066	Other
Court Street	Wooster Square/Mill River	1	0.0963123	10.3828926	Other
Clifton Street	Fair Haven Heights	8	0.7734665	10.3430470	Other
Austin Street	West Rock	1	0.0969879	10.3105689	Other
Union Avenue	Hill	2	0.1949188	10.2606841	Other
Olive Street	Downtown	2	0.1956954	10.2199641	Other
Mechanic Street	East Rock	2	0.1973588	10.1338270	Other
6th Street	Hill	1	0.0987077	10.1309266	Other
Edgewood Avenue	Edgewood	16	1.5831569	10.1063896	Other
Asylum Street	Hill	1	0.0997058	10.0295081	Other
Chapel Street	Edgewood	6	0.5999659	10.0005688	Other
Fournier Street	Newhallville	1	0.1000247	9.9975345	Other
Chapel Street	West River	2	0.2004394	9.9780766	Other
Hobart Street	Edgewood	2	0.2008622	9.9570775	Other
Marvelwood Drive	Westville	3	0.3018278	9.9394423	Other
Lloyd Street	Fair Haven	2	0.2019659	9.9026600	Other
Kossuth Street	Hill	1	0.1016035	9.8421823	Other
Linden Street	East Rock	5	0.5086579	9.8297903	Other
Edgewood Avenue	Westville	9	0.9198778	9.7839078	Other
Middletown Avenue	East Rock	1	0.1029544	9.7130362	Other
Wall Street	Downtown	6	0.6197135	9.6818934	Other
Lilac Street	Newhallville	3	0.3101706	9.6720958	Other
Winchester Avenue	Prospect Hill	2	0.2070795	9.6581286	Other
Center Street	Downtown	1	0.1046627	9.5545017	Other
Alden Street	East Shore	1	0.1047700	9.5447132	Other
Plant Street	Amity	1	0.1075060	9.3018034	Other
Woodward Avenue	Annex	4	0.4303357	9.2950680	Other
Burns Street	East Rock	1	0.1078643	9.2709082	Other
Burns Street	East Rock	1	0.1078643	9.2709082	Other
Mansfield Street	Dixwell	1	0.1081169	9.2492464	Other
Ridge Street	East Rock	1	0.1081251	9.2485468	Other
Richmond Avenue	Westville	1	0.1094124	9.1397321	Other
Fountain Street	Westville	11	1.2172971	9.0364132	Other
Greenwich Avenue	Hill	2	0.2219064	9.0128110	Other
Ferry Street	Fair Haven	5	0.5579110	8.9620021	Other
Limerick Street	Fair Haven	1	0.1117970	8.9447820	Other
Chapel Street	Dwight	5	0.5592869	8.9399553	Other
View Street	East Rock	1	0.1120052	8.9281571	Other
Rosewood Avenue	Fair Haven Heights	1	0.1120488	8.9246829	Other
Humphrey Street	Wooster Square/Mill River	4	0.4534891	8.8204977	Other
Townsend Avenue	Annex	3	0.3407540	8.8040041	Other
Welton Street	East Rock	1	0.1136363	8.8000023	Other
York Street	Hill	1	0.1138096	8.7866085	Other
Edgewood Avenue	Dwight	6	0.6831305	8.7830955	Other
Dover Street	Fair Haven	3	0.3421907	8.7670416	Other
Valley Street	Westville	1	0.1141193	8.7627594	Other

street_name	neighborhood	n_issues	street_length	issues_per_mile	request_type
Dorman Street	Newhallville	2	0.2283221	8.7595552	Other
Orange Street	Downtown	5	0.5766699	8.6704720	Other
Ruby Street	Beaver Hills	1	0.1155855	8.6516021	Other
Long Hill Terrace	Westville	1	0.1158467	8.6320957	Other
Button Street	Hill	1	0.1170219	8.5454090	Other
Button Street	Hill	1	0.1170219	8.5454090	Other
Blake Street	West Rock	3	0.3511233	8.5440084	Other
1st Street	Hill	2	0.2346230	8.5243146	Other
Edgewood Avenue	Downtown	1	0.1173954	8.5182231	Other
Ocean View Street	East Shore	1	0.1174109	8.5170949	Other
Harrington Avenue	Annex	1	0.1176195	8.5019912	Other
Cold Spring Street	East Rock	3	0.3557521	8.4328382	Other
Stanley Street	Edgewood	2	0.2378528	8.4085630	Other
Dickerman Street	Dixwell	2	0.2394817	8.3513673	Other
Hall Street	East Shore	4	0.4851018	8.2456915	Other
Atwater Street	Fair Haven	2	0.2431367	8.2258254	Other
Atwater Street	Fair Haven	2	0.2431367	8.2258254	Other
Alston Avenue	Westville	2	0.2456260	8.1424611	Other
Elliot Street	Hill	1	0.1242936	8.0454694	Other
Canner Street	East Rock	5	0.6225430	8.0315731	Other
East Rock Road	Prospect Hill	4	0.5000661	7.9989430	Other
Howard Avenue	Hill	6	0.7518806	7.9799909	Other
Willis Street	Newhallville	2	0.2512949	7.9587767	Other
Whitney Avenue	East Rock	3	0.3779844	7.9368350	Other
Union Street	Downtown	1	0.1261527	7.9269011	Other
Davis Street	Amity	1	0.1265928	7.8993427	Other
Clark Street	East Rock	2	0.2535524	7.8879151	Other
Hurlburt Street	Hill	1	0.1269610	7.8764362	Other
Diamond Street	Beaver Hills	3	0.3817897	7.8577284	Other
Chester Street	Annex	2	0.2551335	7.8390331	Other
Chester Street	Annex	2	0.2551335	7.8390331	Other
Marvel Road	Westville	1	0.1276762	7.8323129	Other
Carmel Street	Beaver Hills	1	0.1279147	7.8177111	Other
Burwell Street	Annex	3	0.3840501	7.8114814	Other
Vista Terrace	Westville	1	0.1280661	7.8084654	Other
East Grand Avenue	Fair Haven Heights	5	0.6438653	7.7655988	Other
Water Street	Downtown	3	0.3868025	7.7558953	Other
Kensington Street	Dwight	1	0.1297747	7.7056615	Other
Hard Street	West Rock	1	0.1307072	7.6506898	Other
Franklin Street	Wooster Square/Mill River	2	0.2633092	7.5956315	Other
Fountain Street	Amity	8	1.0550222	7.5827788	Other
Alfred Street	East Shore	1	0.1322927	7.5589978	Other
Cooper Place	Westville	2	0.2697198	7.4151018	Other
Elizabeth Ann Drive	East Shore	1	0.1353908	7.3860253	Other
Clover Place	Hill	1	0.1354510	7.3827445	Other
Harding Place	Newhallville	1	0.1355659	7.3764866	Other
Elm Street	Edgewood	6	0.8212605	7.3058429	Other
Beers Street	Dwight	1	0.1368874	7.3052720	Other
Blake Street	Westville	1	0.1393396	7.1767083	Other
Stevens Street	Hill	1	0.1393639	7.1754596	Other
Everit Street	East Rock	2	0.2798885	7.1457034	Other
Alden Avenue	Westville	3	0.4243344	7.0698963	Other
Forest Road	Westville	3	0.4252357	7.0549109	Other
Westerleigh Road	Amity	2	0.2838442	7.0461199	Other
Foxon Street	Fair Haven Heights	1	0.1420720	7.0386827	Other
Oakley Street	Annex	1	0.1421289	7.0358664	Other
Cassius Street	Hill	1	0.1461879	6.8405120	Other
Orchard Street	Hill	1	0.1466833	6.8174103	Other
Bishop Street	East Rock	4	0.5907038	6.7715837	Other
Judwin Avenue	Westville	4	0.5927162	6.7485919	Other
Saint John Street	Wooster Square/Mill River	2	0.2985548	6.6989381	Other
Hillside Place	Downtown	1	0.1492864	6.6985353	Other
Glen Road	Beaver Hills	4	0.5973037	6.6967608	Other
Chapel Street	Edgewood	4	0.5999659	6.6670459	Other

street_name	neighborhood	n_issues	street_length	issues_per_mile	request_type
Hillside Avenue	Annex	1	0.1500292	6.6653678	Other
Grand Avenue	Fair Haven	9	1.3560422	6.6369616	Other
Hillhouse Avenue	Downtown	1	0.1525345	6.5558937	Other
Hillhouse Avenue	Downtown	1	0.1525345	6.5558937	Other
Whalley Avenue	Beaver Hills	3	0.4593522	6.5309371	Other
Anthony Street	Amity	1	0.1532072	6.5271090	Other
Anthony Street	Amity	1	0.1532072	6.5271090	Other
Orange Street	East Rock	5	0.7671879	6.5173082	Other
Colony Road	Beaver Hills	2	0.3082192	6.4888881	Other
Hubinger Street	Edgewood	1	0.1560082	6.4099175	Other
Stimson Road	Beaver Hills	1	0.1601223	6.2452275	Other
Sargent Drive	Long Wharf	6	0.9633777	6.2280871	Other
Tilton Street	Dixwell	1	0.1608027	6.2187994	Other
Westwood Road	Westville	3	0.4833635	6.2065097	Other
Grand Avenue	Downtown	1	0.1613423	6.1980042	Other
Grand Avenue	Downtown	1	0.1613423	6.1980042	Other
Cleveland Road	Westville	3	0.4858063	6.1753004	Other
Douglass Avenue	East Shore	1	0.1639597	6.0990590	Other
Bradley Street	Downtown	2	0.3305096	6.0512619	Other
Carlisle Street	Hill	2	0.3322039	6.0203983	Other
Minor Street	Hill	1	0.1664457	6.0079667	Other
Dwight Street	Dwight	2	0.3353290	5.9642919	Other
Livingston Street	East Rock	3	0.5061122	5.9275393	Other
Townsend Avenue	Annex	2	0.3407540	5.8693360	Other
George Street	Downtown	5	0.8539665	5.8550309	Other
English Street	Fair Haven	2	0.3424198	5.8407839	Other
Daggett Street	Hill	1	0.1712316	5.8400436	Other
Sherman Avenue	West River	1	0.1714407	5.8329197	Other
Hallock Avenue	Hill	1	0.1719505	5.8156260	Other
Hallock Avenue	Hill	1	0.1719505	5.8156260	Other
Judson Avenue	West River	2	0.3439035	5.8155841	Other
Court Street	Downtown	2	0.3482619	5.7428044	Other
Florence Avenue	East Shore	1	0.1747578	5.7222037	Other
Derby Avenue	West River	4	0.7036537	5.6846147	Other
Fairfield Street	Amity	5	0.8798249	5.6829492	Other
State Street	Wooster Square/Mill River	2	0.3524380	5.6747574	Other
Chapel Street	Downtown	6	1.0692090	5.6116250	Other
Osborn Avenue	Beaver Hills	2	0.3592668	5.5668939	Other
Bristol Street	Dixwell	2	0.3610569	5.5392927	Other
Waterfront Street	Annex	1	0.1805362	5.5390555	Other
Oxford Street	Fair Haven Heights	1	0.1812281	5.5179075	Other
Ward Street	Hill	1	0.1817997	5.5005582	Other
Lyon Street	Wooster Square/Mill River	1	0.1832697	5.4564386	Other
South End Road	East Shore	1	0.1836495	5.4451562	Other
Whalley Avenue	Westville	3	0.5515371	5.4393437	Other
Winthrop Avenue	Edgewood	1	0.1845038	5.4199419	Other
James Street	Fair Haven	2	0.3708896	5.3924408	Other
Cranston Street	Quinnipiac	2	0.3765051	5.3120131	Other
Winchester Avenue	Newhallville	1	0.1883980	5.3079117	Other
Hazel Street	Newhallville	3	0.5753380	5.2143263	Other
Whalley Avenue	Edgewood	3	0.5833796	5.1424492	Other
Davenport Avenue	Hill	3	0.5847153	5.1307021	Other
Union Avenue	Hill	1	0.1949188	5.1303421	Other
Munson Street	Dixwell	3	0.5891622	5.0919765	Other
Mechanic Street	East Rock	1	0.1973588	5.0669135	Other
Grand Avenue	Wooster Square/Mill River	4	0.7896551	5.0655024	Other
Rock Creek Road	Amity	2	0.3951398	5.0615001	Other
Edgewood Avenue	Edgewood	8	1.5831569	5.0531948	Other
Chapel Street	West River	1	0.2004394	4.9890383	Other
Hobart Street	Edgewood	1	0.2008622	4.9785388	Other
Lighthouse Road	East Shore	3	0.6076743	4.9368549	Other
Valley Street	West Rock	1	0.2039795	4.9024528	Other
Stuyvesant Avenue	East Shore	2	0.4115464	4.8597192	Other
Judith Terrace	Annex	1	0.2059384	4.8558213	Other

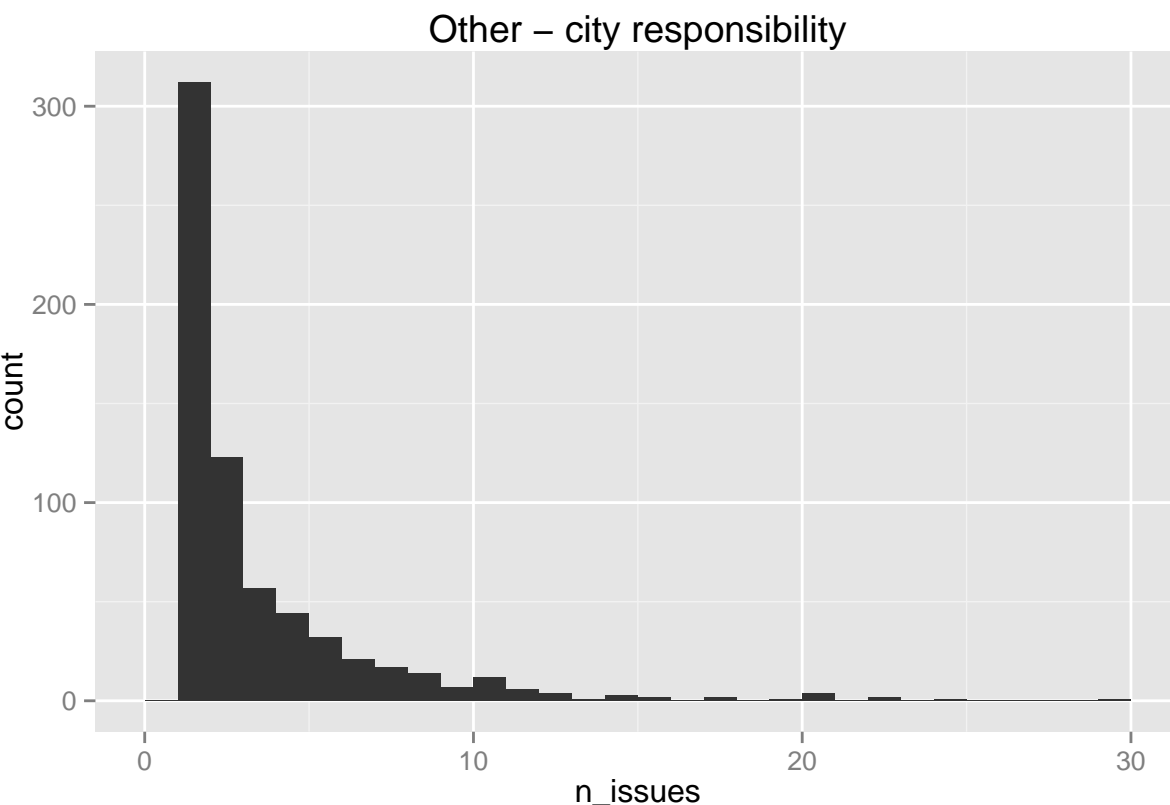
street_name	neighborhood	n_issues	street_length	issues_per_mile	request_type
Hallock Street	Hill	1	0.2060594	4.8529698	Other
Pendleton Street	Edgewood	1	0.2065789	4.8407662	Other
Canner Street	East Rock	3	0.6225430	4.8189439	Other
Temple Street	Downtown	3	0.6225582	4.8188265	Other
Winchester Avenue	Dixwell	1	0.2075273	4.8186422	Other
Monroe Street	Fair Haven	1	0.2076276	4.8163157	Other
Daniel Drive	Quinnipiac	1	0.2079802	4.8081500	Other
Union Avenue	Long Wharf	1	0.2096616	4.7695907	Other
Alden Avenue	Westville	2	0.4243344	4.7132642	Other
Ellsworth Avenue	Beaver Hills	2	0.4252091	4.7035682	Other
Whalley Avenue	Dwight	3	0.6390170	4.6947111	Other
State Street	Fair Haven	2	0.4260978	4.6937584	Other
College Street	Downtown	2	0.4274058	4.6793936	Other
Chapel Street	Downtown	5	1.0692090	4.6763542	Other
Starr Street	Newhallville	2	0.4301960	4.6490437	Other
Eagle Street	East Rock	1	0.2153659	4.6432616	Other
Eagle Street	East Rock	1	0.2153659	4.6432616	Other
Washington Avenue	Hill	4	0.8682067	4.6071979	Other
Chamberlain Street	Annex	1	0.2173346	4.6012010	Other
Church Street	Downtown	2	0.4395389	4.5502233	Other
Church Street	Downtown	2	0.4395389	4.5502233	Other
Hemingway Street	Fair Haven Heights	2	0.4424296	4.5204932	Other
Whitney Avenue	Prospect Hill	1	0.2216697	4.5112175	Other
Barnes Avenue	Quinnipiac	2	0.4487888	4.4564392	Other
2nd Street	Hill	1	0.2257039	4.4305845	Other
Elmwood Road	Westville	1	0.2258883	4.4269670	Other
Elmwood Road	Westville	1	0.2258883	4.4269670	Other
Humphrey Street	Wooster Square/Mill River	2	0.4534891	4.4102489	Other
Barclay Street	Hill	1	0.2268349	4.4084920	Other
Saltonstall Avenue	Fair Haven	3	0.6818528	4.3997765	Other
Whalley Avenue	Beaver Hills	2	0.4593522	4.3539581	Other
Beverly Road	Amity	1	0.2312253	4.3247859	Other
Emily Road	Quinnipiac	1	0.2318818	4.3125428	Other
Emily Road	Quinnipiac	1	0.2318818	4.3125428	Other
Brewster Street	Newhallville	1	0.2337633	4.2778307	Other
Tuttle Drive	East Shore	1	0.2358752	4.2395300	Other
Highland Street	Prospect Hill	3	0.7115617	4.2160783	Other
Nash Street	East Rock	1	0.2373071	4.2139488	Other
Chambers Street	Fair Haven	1	0.2399235	4.1679952	Other
Wooster Street	Wooster Square/Mill River	2	0.4859004	4.1160700	Other
Rock Street	East Rock	1	0.2431253	4.1131056	Other
Cottage Street	East Rock	2	0.4867059	4.1092577	Other
Alston Avenue	Westville	1	0.2456260	4.0712305	Other
Elm Street	Dwight	3	0.7384336	4.0626535	Other
Lancraft Street	Annex	1	0.2463691	4.0589501	Other
Mansfield Street	Prospect Hill	1	0.2473215	4.0433198	Other
Ashmun Street	Dixwell	1	0.2479984	4.0322842	Other
Concord Street	East Shore	2	0.4973774	4.0210912	Other
John W Murphy Drive	Fair Haven	1	0.2524125	3.9617687	Other
Harper Avenue	Amity	1	0.2555486	3.9131507	Other
Seneca Road	Amity	1	0.2570471	3.8903380	Other
Truman Street	Hill	1	0.2601054	3.8445949	Other
Cove Street	East Shore	2	0.5240122	3.8167048	Other
Saint Ronan Street	Prospect Hill	1	0.2629210	3.8034246	Other
Elizabeth Street	Newhallville	1	0.2659132	3.7606258	Other
Morse Place	East Shore	1	0.2678499	3.7334339	Other
West Park Avenue	Edgewood	1	0.2679796	3.7316277	Other
Cooper Place	Westville	1	0.2697198	3.7075509	Other
Yale Avenue	Westville	2	0.5402933	3.7016929	Other
Yale Avenue	Westville	2	0.5402933	3.7016929	Other
Pope Street	East Shore	1	0.2720676	3.6755567	Other
Quinnipiac Avenue	Fair Haven Heights	2	0.5547728	3.6050796	Other
Front Street	Fair Haven	3	0.8335743	3.5989593	Other
Tower Parkway	Downtown	2	0.5594571	3.5748940	Other

street_name	neighborhood	n_issues	street_length	issues_per_mile	request_type
Everit Street	East Rock	1	0.2798885	3.5728517	Other
Brewery Street	Long Wharf	2	0.5629973	3.5524150	Other
Clinton Avenue	Fair Haven	1	0.2820954	3.5448995	Other
Westerleigh Road	Amity	1	0.2838442	3.5230600	Other
Fairmont Avenue	Annex	1	0.2844030	3.5161371	Other
Stevenson Road	Westville	2	0.5723197	3.4945502	Other
Farnham Avenue	West Rock	1	0.2881945	3.4698790	Other
Dean Street	East Shore	1	0.2898090	3.4505481	Other
Crown Street	Downtown	3	0.8791276	3.4124739	Other
Knollwood Drive	Westville	1	0.2937009	3.4048246	Other
Ramsdell Street	Amity	1	0.2945843	3.3946139	Other
Bishop Street	East Rock	2	0.5907038	3.3857919	Other
Chapel Street	Fair Haven	3	0.8931023	3.3590778	Other
Saint John Street	Wooster Square/Mill River	1	0.2985548	3.3494691	Other
Saint John Street	Wooster Square/Mill River	1	0.2985548	3.3494691	Other
Pine Street	Fair Haven	3	0.8963490	3.3469107	Other
Essex Street	Fair Haven Heights	1	0.2987891	3.3468424	Other
Townsend Avenue	East Shore	3	0.9019680	3.3260603	Other
Long Wharf Drive	Long Wharf	4	1.2041590	3.3218205	Other
Marvelwood Drive	Westville	1	0.3018278	3.3131474	Other
Edgewood Avenue	Westville	3	0.9198778	3.2613026	Other
Bassett Street	Newhallville	3	0.9234430	3.2487117	Other
Park Street	Downtown	1	0.3078484	3.2483524	Other
Colony Road	Beaver Hills	1	0.3082192	3.2444441	Other
Wall Street	Downtown	2	0.6197135	3.2272978	Other
Pierpont Street	Fair Haven	1	0.3100685	3.2250940	Other
East Street	Wooster Square/Mill River	1	0.3109830	3.2156098	Other
Division Street	Prospect Hill	1	0.3133297	3.1915263	Other
Goffe Terrace	Beaver Hills	2	0.6295469	3.1768879	Other
Clay Street	Fair Haven	2	0.6344901	3.1521375	Other
State Street	East Rock	1	0.3186086	3.1386470	Other
Henry Street	Dixwell	2	0.6402459	3.1237997	Other
Maple Street	Edgewood	2	0.6464157	3.0939844	Other
Avon Street	East Rock	1	0.3236677	3.0895883	Other
State Street	Downtown	2	0.6486321	3.0834120	Other
Exchange Street	Fair Haven	3	0.9840836	3.0485213	Other
Winthrop Avenue	Beaver Hills	1	0.3315126	3.0164769	Other
Winthrop Avenue	Beaver Hills	1	0.3315126	3.0164769	Other
George Street	West River	2	0.6727236	2.9729894	Other
Chapel Street	Wooster Square/Mill River	3	1.0136879	2.9594909	Other
Wolcott Street	Fair Haven	2	0.6762547	2.9574658	Other
Dover Street	Fair Haven	1	0.3421907	2.9223472	Other
Nicoll Street	East Rock	1	0.3493867	2.8621585	Other
Russell Street	Fair Haven Heights	3	1.0493334	2.8589580	Other
Foote Street	Dixwell	1	0.3498312	2.8585216	Other
Derby Avenue	West River	2	0.7036537	2.8423074	Other
State Street	Wooster Square/Mill River	1	0.3524380	2.8373787	Other
West Elm Street	Westville	2	0.7095281	2.8187749	Other
Lawrence Street	East Rock	2	0.7099764	2.8169950	Other
Goffe Street	Dixwell	2	0.7134917	2.8031161	Other
High Street	Downtown	1	0.3592231	2.7837855	Other
Cedar Street	Hill	1	0.3605580	2.7734790	Other
Conrad Drive	Westville	2	0.7235530	2.7641376	Other
Eastern Street	Fair Haven Heights	1	0.3622149	2.7607922	Other
Cliff Street	Prospect Hill	1	0.3634294	2.7515658	Other
Burr Street	East Shore	2	0.7299805	2.7397994	Other
Girard Avenue	East Shore	1	0.3667646	2.7265442	Other
Kenny Drive	Quinnipiac	1	0.3701722	2.7014453	Other
West Street	Hill	1	0.3710308	2.6951943	Other
Blatchley Avenue	Fair Haven	1	0.3811083	2.6239262	Other
Orange Street	East Rock	2	0.7671879	2.6069233	Other
Burwell Street	Annex	1	0.3840501	2.6038271	Other
Prospect Street	Prospect Hill	1	0.3842830	2.6022488	Other
Chatham Street	Fair Haven	2	0.7696219	2.5986786	Other

street_name	neighborhood	n_issues	street_length	issues_per_mile	request_type
Crescent Street	Beaver Hills	2	0.7721049	2.5903215	Other
Water Street	Downtown	1	0.3868025	2.5852984	Other
Grand Avenue	Wooster Square/Mill River	2	0.7896551	2.5327512	Other
Kimberly Avenue	Hill	1	0.3958840	2.5259922	Other
Shelton Avenue	Newhallville	1	0.3973607	2.5166052	Other
Shelton Avenue	Newhallville	1	0.3973607	2.5166052	Other
York Street	Downtown	1	0.4029923	2.4814372	Other
York Street	Downtown	1	0.4029923	2.4814372	Other
Frank Street	Hill	1	0.4057516	2.4645622	Other
Lawncrest Road	Amity	1	0.4109376	2.4334595	Other
Stuyvesant Avenue	East Shore	1	0.4115464	2.4298596	Other
Sachem Street	Downtown	1	0.4251019	2.3523773	Other
Sachem Street	Downtown	1	0.4251019	2.3523773	Other
Ellsworth Avenue	Beaver Hills	1	0.4252091	2.3517841	Other
State Street	Fair Haven	1	0.4260978	2.3468792	Other
Woolsey Street	Fair Haven	1	0.4261201	2.3467564	Other
Woolsey Street	Fair Haven	1	0.4261201	2.3467564	Other
College Street	Downtown	1	0.4274058	2.3396968	Other
Elm Street	Downtown	2	0.8568449	2.3341447	Other
Read Street	Newhallville	1	0.4366729	2.2900434	Other
Lenox Street	Fair Haven Heights	1	0.4395843	2.2748765	Other
Lenox Street	Fair Haven Heights	1	0.4395843	2.2748765	Other
Upson Terrace	East Shore	1	0.4403664	2.2708363	Other
Springside Avenue	West Rock	1	0.4417680	2.2636315	Other
Canner Street	Prospect Hill	1	0.4435559	2.2545071	Other
Barnes Avenue	Quinnipiac	1	0.4487888	2.2282196	Other
Grand Avenue	Fair Haven	3	1.3560422	2.2123205	Other
Whalley Avenue	Beaver Hills	1	0.4593522	2.1769790	Other
Whalley Avenue	Amity	2	0.9397124	2.1283108	Other
Westwood Road	Westville	1	0.4833635	2.0688366	Other
Cleveland Road	Westville	1	0.4858063	2.0584335	Other
Cottage Street	East Rock	1	0.4867059	2.0546288	Other
Central Avenue	Westville	1	0.4902698	2.0396933	Other
Central Avenue	Westville	1	0.4902698	2.0396933	Other
Concord Street	East Shore	1	0.4973774	2.0105456	Other
Water Street	Wooster Square/Mill River	1	0.5003431	1.9986285	Other
Chapel Street	Westville	2	1.0007034	1.9985941	Other
Ogden Street	Prospect Hill	1	0.5026422	1.9894866	Other
Livingston Street	East Rock	1	0.5061122	1.9758464	Other
Linden Street	East Rock	1	0.5086579	1.9659581	Other
Sea Street	Hill	1	0.5185995	1.9282704	Other
Sea Street	Hill	1	0.5185995	1.9282704	Other
Willard Street	Westville	1	0.5263154	1.9000014	Other
Grafton Street	Fair Haven	1	0.5334183	1.8747013	Other
Yale Avenue	Westville	1	0.5402933	1.8508465	Other
Quinnipiac Avenue	Fair Haven Heights	1	0.5547728	1.8025398	Other
Webster Street	Dixwell	1	0.5700412	1.7542592	Other
Weybosset Street	Quinnipiac	1	0.5705584	1.7526690	Other
Stevenson Road	Westville	1	0.5723197	1.7472751	Other
Sylvan Avenue	Hill	1	0.5747179	1.7399840	Other
Orange Street	Downtown	1	0.5766699	1.7340944	Other
Lombard Street	Fair Haven	2	1.1650639	1.7166440	Other
Whalley Avenue	Edgewood	1	0.5833796	1.7141497	Other
Whalley Avenue	Edgewood	1	0.5833796	1.7141497	Other
Glen Road	Beaver Hills	1	0.5973037	1.6741902	Other
Lexington Avenue	Fair Haven Heights	1	0.5997140	1.6674616	Other
Chapel Street	Edgewood	1	0.5999659	1.6667615	Other
Canner Street	East Rock	1	0.6225430	1.6063146	Other
Congress Avenue	Hill	2	1.2573469	1.5906509	Other
Grove Street	Downtown	1	0.6299576	1.5874084	Other
Fitch Street	Beaver Hills	1	0.6306368	1.5856987	Other
Valley Street	Amity	1	0.6360963	1.5720890	Other
Valley Street	Amity	1	0.6360963	1.5720890	Other
East Grand Avenue	Fair Haven Heights	1	0.6438653	1.5531198	Other

street_name	neighborhood	n_issues	street_length	issues_per_mile	request_type
River Street	Fair Haven	1	0.6485869	1.5418134	Other
State Street	Downtown	1	0.6486321	1.5417060	Other
Edwards Street	East Rock	1	0.6522110	1.5332461	Other
Lamberton Street	Hill	1	0.6740861	1.4834900	Other
Wolcott Street	Fair Haven	1	0.6762547	1.4787329	Other
Edgewood Avenue	Dwight	1	0.6831305	1.4638493	Other
Derby Avenue	West River	1	0.7036537	1.4211537	Other
Derby Avenue	West River	1	0.7036537	1.4211537	Other
South Frontage Road	Hill	1	0.7092947	1.4098511	Other
Highland Street	Prospect Hill	1	0.7115617	1.4053594	Other
Fort Hale Road	East Shore	1	0.7290797	1.3715921	Other
Burr Street	East Shore	1	0.7299805	1.3698997	Other
Elm Street	Dwight	1	0.7384336	1.3542178	Other
Elm Street	Dwight	1	0.7384336	1.3542178	Other
Howard Avenue	Hill	1	0.7518806	1.3299985	Other
Chatham Street	Fair Haven	1	0.7696219	1.2993393	Other
Clifton Street	Fair Haven Heights	1	0.7734665	1.2928809	Other
Huntington Street	Prospect Hill	1	0.7780186	1.2853163	Other
Elm Street	Downtown	1	0.8568449	1.1670723	Other
Fairfield Street	Amity	1	0.8798249	1.1365898	Other
Pine Street	Fair Haven	1	0.8963490	1.1156369	Other
Legion Avenue	West River	1	0.9213382	1.0853778	Other
Exchange Street	Fair Haven	1	0.9840836	1.0161738	Other
Chapel Street	Westville	1	1.0007034	0.9992971	Other
Chapel Street	Wooster Square/Mill River	1	1.0136879	0.9864970	Other
Willow Street	East Rock	1	1.0397909	0.9617318	Other
Chapel Street	Downtown	1	1.0692090	0.9352708	Other
Peck Street	Fair Haven	1	1.0892966	0.9180236	Other
Long Wharf Drive	Long Wharf	1	1.2041590	0.8304551	Other
Fountain Street	Westville	1	1.2172971	0.8214921	Other
Columbus Avenue	Hill	1	1.3543179	0.7383791	Other
Columbus Avenue	Hill	1	1.3543179	0.7383791	Other
Wintergreen Avenue	West Rock	1	1.3965765	0.7160367	Other
Middletown Avenue	Quinnipiac	1	1.6784178	0.5957992	Other
Alden Avenue	Dwight	1	NA	NA	Other
Avon Street	Prospect Hill	1	NA	NA	Other
Beers Street	Hill	1	NA	NA	Other
Clinton Avenue	Quinnipiac	1	NA	NA	Other
Cottage Street	Downtown	1	NA	NA	Other
East Pearl Street	Hill	1	NA	NA	Other
Elliot Street	Downtown	1	NA	NA	Other
Everit Street	Quinnipiac	1	NA	NA	Other
Forbes Avenue		2	NA	NA	Other
Front Street	Downtown	1	NA	NA	Other
Glen Road	Hill	1	NA	NA	Other
Hilltop Road	Hill	1	NA	NA	Other
Howard Avenue	Long Wharf	1	NA	NA	Other
Lighthouse Road	Hill	1	NA	NA	Other
Main Street	Annex	1	NA	NA	Other
Marvelwood Drive	Fair Haven Heights	1	NA	NA	Other
Massachusetts Avenue	Annex	1	NA	NA	Other
Middletown Avenue	Fair Haven Heights	1	NA	NA	Other
Middletown Avenue	Hill	1	NA	NA	Other
Quinnipiac Avenue		1	NA	NA	Other
Quinnipiac Avenue	Downtown	1	NA	NA	Other
Quinnipiac Avenue	Hill	1	NA	NA	Other
Sea Street	Long Wharf	3	NA	NA	Other
Sherman Avenue	Beaver Hills	1	NA	NA	Other
Sherman Avenue	Edgewood	3	NA	NA	Other
Sherman Avenue	Edgewood	1	NA	NA	Other
Springside Avenue	Amity	1	NA	NA	Other
State Street		3	NA	NA	Other
State Street		2	NA	NA	Other
Union Avenue	Downtown	1	NA	NA	Other

street_name	neighborhood	n_issues	street_length	issues_per_mile	request_type
Whalley Avenue	Dixwell	3	NA	NA	Other
Whalley Avenue	Dixwell	1	NA	NA	Other
Whitney Avenue		1	NA	NA	Other
Young Street	Annex	1	NA	NA	Other



street_name	neighborhood	n_issues	street_length	issues_per_mile	request_type
Mansfield Street	Downtown	1	0.0006412	1559.6191838	Other - city responsibility
Olive Street	Wooster Square/Mill River	5	0.0236420	211.4883722	Other - city responsibility
Spring Street	Hill	5	0.0237186	210.8045881	Other - city responsibility
Cherry Ann Street	Newhallville	1	0.0050746	197.0604644	Other - city responsibility
Shelton Avenue	Dixwell	1	0.0074493	134.2413902	Other - city responsibility
Church Street	Hill	2	0.0185821	107.6302693	Other - city responsibility
Lincoln Street	East Rock	4	0.0429930	93.0383900	Other - city responsibility
Anthony Drive	East Shore	3	0.0349872	85.7455876	Other - city responsibility
Olive Street	Wooster Square/Mill River	2	0.0236420	84.5953489	Other - city responsibility
Pardee Place	Amity	1	0.0156728	63.8048027	Other - city responsibility
Winchester Avenue	Newhallville	12	0.1883980	63.6949403	Other - city responsibility
Hallock Avenue	Long Wharf	2	0.0344343	58.0816917	Other - city responsibility
Church Street	Downtown	24	0.4395389	54.6026800	Other - city responsibility
Church Street	Hill	1	0.0185821	53.8151346	Other - city responsibility
State Street	East Rock	17	0.3186086	53.3569998	Other - city responsibility
Howe Street	Downtown	3	0.0571212	52.5199392	Other - city responsibility
Whitney Avenue	East Rock	19	0.3779844	50.2666218	Other - city responsibility
Meadow Street	Hill	2	0.0400469	49.9414613	Other - city responsibility
Brown Street	Wooster Square/Mill River	2	0.0407280	49.1063002	Other - city responsibility
Main Street	Fair Haven	4	0.0829057	48.2475718	Other - city responsibility
Vine Street	Hill	1	0.0211825	47.2088033	Other - city responsibility
Farren Avenue	Annex	6	0.1280419	46.8596674	Other - city responsibility
Waterfront Street	Annex	8	0.1805362	44.3124440	Other - city responsibility
Old Foxon Road	Fair Haven Heights	3	0.0681113	44.0455618	Other - city responsibility
West Hills Road	Amity	1	0.0228917	43.6840037	Other - city responsibility
Leroy Terrace	East Shore	1	0.0230094	43.4604748	Other - city responsibility
Leroy Terrace	East Shore	1	0.0230094	43.4604748	Other - city responsibility
Dixwell Avenue	Newhallville	12	0.2788937	43.0271520	Other - city responsibility
Whitney Avenue	Downtown	7	0.1703607	41.0892775	Other - city responsibility
East Street	Long Wharf	3	0.0746010	40.2139487	Other - city responsibility
Quinnipiac Avenue	Fair Haven Heights	22	0.5547728	39.6558759	Other - city responsibility



street_name	neighborhood	n_issues	street_length	issues_per_mile	request_type
Dixwell Avenue	Dixwell	11	0.2801822	39.2601695	Other - city responsibility
West Prospect Street	Amity	2	0.0511811	39.0769433	Other - city responsibility
Prospect Street	Prospect Hill	15	0.3842830	39.0337322	Other - city responsibility
Miller Street	West River	1	0.0258352	38.7068580	Other - city responsibility
Winchester Avenue	Prospect Hill	8	0.2070795	38.6325144	Other - city responsibility
James Street	Fair Haven	14	0.3708896	37.7470858	Other - city responsibility
Cedar Street	Long Wharf	1	0.0269238	37.1418374	Other - city responsibility
Orchard Street	West River	4	0.1082599	36.9481051	Other - city responsibility
Edgehill Road	Prospect Hill	5	0.1378383	36.2743807	Other - city responsibility
Orange Street	Downtown	20	0.5766699	34.6818881	Other - city responsibility
Huntington Avenue	Annex	4	0.1180665	33.8792013	Other - city responsibility
Loomis Place	Prospect Hill	3	0.0933225	32.1465736	Other - city responsibility
Greenwood Street	Hill	1	0.0320115	31.2387264	Other - city responsibility
Newhall Street	Newhallville	8	0.2573993	31.0801147	Other - city responsibility
Mechanic Street	East Rock	6	0.1973588	30.4014809	Other - city responsibility
Beacon Avenue	Annex	5	0.1649036	30.3207443	Other - city responsibility
Hamilton Street	Wooster Square/Mill River	5	0.1671504	29.9131730	Other - city responsibility
Nash Street	East Rock	7	0.2373071	29.4976418	Other - city responsibility
Downing Street	Fair Haven	5	0.1697196	29.4603612	Other - city responsibility
Sherman Avenue	West River	5	0.1714407	29.1645983	Other - city responsibility
Winchester Avenue	Dixwell	6	0.2075273	28.9118534	Other - city responsibility
Atwater Street	Fair Haven	7	0.2431367	28.7903890	Other - city responsibility
Anthony Drive	East Shore	1	0.0349872	28.5818625	Other - city responsibility
College Street	Downtown	12	0.4274058	28.0763618	Other - city responsibility
Benton Street	Amity	2	0.0723354	27.6489927	Other - city responsibility
Eastern Street	Fair Haven Heights	10	0.3622149	27.6079219	Other - city responsibility
Cedar Hill Avenue	East Rock	3	0.1098873	27.3007094	Other - city responsibility
Chapel Street	Downtown	29	1.0692090	27.1228542	Other - city responsibility
Greenwich Avenue	Hill	6	0.2219064	27.0384329	Other - city responsibility
Sheffield Avenue	Prospect Hill	5	0.1877586	26.6299390	Other - city responsibility
Shelter Street	Fair Haven	1	0.0375900	26.6027993	Other - city responsibility
Howard Avenue	Hill	20	0.7518806	26.5999695	Other - city responsibility
Maltby Place	Fair Haven	1	0.0377200	26.5111490	Other - city responsibility
Blake Street	Beaver Hills	7	0.2650407	26.4110366	Other - city responsibility
Pardee Street	Annex	2	0.0757384	26.4066916	Other - city responsibility
Orange Street	East Rock	20	0.7671879	26.0692329	Other - city responsibility
Roosevelt Street	Quinnipiac	2	0.0770411	25.9601860	Other - city responsibility
Academy Street	Wooster Square/Mill River	1	0.0387836	25.7841162	Other - city responsibility
Academy Street	Wooster Square/Mill River	1	0.0387836	25.7841162	Other - city responsibility
East Street	Wooster Square/Mill River	8	0.3109830	25.7248780	Other - city responsibility
Wooster Place	Wooster Square/Mill River	1	0.0389794	25.6545574	Other - city responsibility
Wooster Place	Wooster Square/Mill River	1	0.0389794	25.6545574	Other - city responsibility
State Street	Wooster Square/Mill River	9	0.3524380	25.5364082	Other - city responsibility
Poplar Street	Fair Haven	8	0.3208611	24.9329093	Other - city responsibility
Clinton Avenue	East Rock	1	0.0404880	24.6987019	Other - city responsibility
Hopkins Drive	East Shore	1	0.0405178	24.6804913	Other - city responsibility
Fairmont Avenue	Annex	7	0.2844030	24.6129600	Other - city responsibility
Townsend Avenue	East Shore	22	0.9019680	24.3911087	Other - city responsibility
Bright Street	Fair Haven	2	0.0828362	24.1440225	Other - city responsibility
Alden Avenue	Westville	10	0.4243344	23.5663210	Other - city responsibility
Horsley Avenue	East Shore	1	0.0430220	23.2439137	Other - city responsibility
State Street	Downtown	15	0.6486321	23.1255902	Other - city responsibility
Kensington Street	Dwight	3	0.1297747	23.1169846	Other - city responsibility
Springside Avenue	West Rock	10	0.4417680	22.6363147	Other - city responsibility
Amity Road	Amity	6	0.2659737	22.5586256	Other - city responsibility
Huntington Road	East Shore	1	0.0451659	22.1406167	Other - city responsibility
Lyon Street	Wooster Square/Mill River	4	0.1832697	21.8257542	Other - city responsibility
Whalley Avenue	Beaver Hills	10	0.4593522	21.7697903	Other - city responsibility
Whalley Avenue	Westville	12	0.5515371	21.7573749	Other - city responsibility
Winthrop Avenue	Edgewood	4	0.1845038	21.6797675	Other - city responsibility
Hyde Street	East Shore	3	0.1399378	21.4381030	Other - city responsibility
Oakley Street	Annex	3	0.1421289	21.1075993	Other - city responsibility
Woodward Avenue	Annex	9	0.4303357	20.9139030	Other - city responsibility
Oak Ridge Drive	Quinnipiac	2	0.0960753	20.8170131	Other - city responsibility

street_name	neighborhood	n_issues	street_length	issues_per_mile	request_type
Butler Street	Newhallville	3	0.1445040	20.7606690	Other - city responsibility
Compton Street	Dixwell	2	0.0967958	20.6620473	Other - city responsibility
Kneeland Road	Annex	1	0.0486570	20.5520434	Other - city responsibility
Townsend Avenue	Annex	7	0.3407540	20.5426761	Other - city responsibility
Olive Street	Downtown	4	0.1956954	20.4399283	Other - city responsibility
Central Avenue	Westville	10	0.4902698	20.3969330	Other - city responsibility
Ira Street	East Shore	1	0.0490369	20.3928155	Other - city responsibility
Chapel Street	West River	4	0.2004394	19.9561533	Other - city responsibility
Boston Avenue	Annex	1	0.0503483	19.8616528	Other - city responsibility
York Street	Downtown	8	0.4029923	19.8514980	Other - city responsibility
Elm Street	Downtown	17	0.8568449	19.8402298	Other - city responsibility
West Rock Avenue	Westville	8	0.4035379	19.8246559	Other - city responsibility
Livingston Street	East Rock	10	0.5061122	19.7584644	Other - city responsibility
Quinnipiac Avenue	Annex	5	0.2533323	19.7369264	Other - city responsibility
Kossuth Street	Hill	2	0.1016035	19.6843646	Other - city responsibility
Hillhouse Avenue	Downtown	3	0.1525345	19.6676812	Other - city responsibility
South Orange Street	Downtown	1	0.0510275	19.5972928	Other - city responsibility
Middletown Avenue	East Rock	2	0.1029544	19.4260725	Other - city responsibility
Prospect Avenue	Annex	1	0.0517134	19.3373446	Other - city responsibility
Truman Street	Hill	5	0.2601054	19.2229746	Other - city responsibility
Dewitt Street	Hill	3	0.1568889	19.1218174	Other - city responsibility
Maltby Street	Fair Haven	2	0.1048278	19.0789126	Other - city responsibility
Saint Ronan Street	Prospect Hill	5	0.2629210	19.0171228	Other - city responsibility
Jefferson Street	Wooster Square/Mill River	1	0.0527551	18.9555283	Other - city responsibility
Park Street	Hill	2	0.1057916	18.9050863	Other - city responsibility
Ellsworth Avenue	Beaver Hills	8	0.4252091	18.8142729	Other - city responsibility
Forest Road	Westville	8	0.4252357	18.8130957	Other - city responsibility
State Street	Fair Haven	8	0.4260978	18.7750337	Other - city responsibility
Runo Terrace	Fair Haven Heights	1	0.0535262	18.6824482	Other - city responsibility
Garden Street	Dwight	1	0.0539010	18.5525285	Other - city responsibility
Mansfield Street	Dixwell	2	0.1081169	18.4984928	Other - city responsibility
Summit Street	Fair Haven Heights	5	0.2704750	18.4860001	Other - city responsibility
Blatchley Avenue	Fair Haven	7	0.3811083	18.3674835	Other - city responsibility
Lexington Avenue	Fair Haven Heights	11	0.5997140	18.3420778	Other - city responsibility
Eden Street	East Shore	2	0.1097586	18.2218022	Other - city responsibility
Lenox Street	Fair Haven Heights	8	0.4395843	18.1990116	Other - city responsibility
Morris Cove Road	East Shore	1	0.0550963	18.1500481	Other - city responsibility
University Place	Dwight	2	0.1104890	18.1013570	Other - city responsibility
Ferry Street	Fair Haven	10	0.5579110	17.9240043	Other - city responsibility
View Street	East Rock	2	0.1120052	17.8563142	Other - city responsibility
Rosewood Avenue	Fair Haven Heights	2	0.1120488	17.8493657	Other - city responsibility
Level Street	West Rock	1	0.0560711	17.8345014	Other - city responsibility
Clinton Avenue	Fair Haven	5	0.2820954	17.7244973	Other - city responsibility
Kimberly Avenue	Hill	7	0.3958840	17.6819454	Other - city responsibility
Shelton Avenue	Newhallville	7	0.3973607	17.6162364	Other - city responsibility
East Pearl Street	Fair Haven	3	0.1705197	17.5932711	Other - city responsibility
Arthur Street	Hill	1	0.0578624	17.2823810	Other - city responsibility
Hamilton Street	Long Wharf	1	0.0585804	17.0705666	Other - city responsibility
Ocean View Street	East Shore	2	0.1174109	17.0341898	Other - city responsibility
Edwards Street	Downtown	1	0.0590633	16.9309892	Other - city responsibility
Morris Avenue	East Shore	2	0.1185613	16.8689109	Other - city responsibility
Hawthorne Road	Quinnipiac	1	0.0593300	16.8548911	Other - city responsibility
Saint John Street	Wooster Square/Mill River	5	0.2985548	16.7473453	Other - city responsibility
Prospect Street	Downtown	4	0.2393937	16.7088767	Other - city responsibility
Genesee Street	Amity	1	0.0601193	16.6335915	Other - city responsibility
Byron Place	Westville	2	0.1203152	16.6230093	Other - city responsibility
Wilson Street	Hill	1	0.0601915	16.6136336	Other - city responsibility
Foster Street	East Rock	6	0.3627332	16.5410835	Other - city responsibility
Orchard Street	Dixwell	5	0.3026640	16.5199667	Other - city responsibility
Stewart Street	East Shore	1	0.0608551	16.4324779	Other - city responsibility
Alston Avenue	Westville	4	0.2456260	16.2849222	Other - city responsibility
Redfield Street	Hill	2	0.1229751	16.2634566	Other - city responsibility
Park Street	Downtown	5	0.3078484	16.2417619	Other - city responsibility
Kneeland Road	East Shore	4	0.2473367	16.1722886	Other - city responsibility

street_name	neighborhood	n_issues	street_length	issues_per_mile	request_type
Ashmun Street	Dixwell	4	0.2479984	16.1291366	Other - city responsibility
Thorn Street	Hill	2	0.1245535	16.0573533	Other - city responsibility
Marvel Road	Westville	2	0.1276762	15.6646258	Other - city responsibility
Carmel Street	Beaver Hills	2	0.1279147	15.6354223	Other - city responsibility
Audubon Street	Downtown	4	0.2578558	15.5125485	Other - city responsibility
Chestnut Street	Wooster Square/Mill River	1	0.0645434	15.4934467	Other - city responsibility
Chestnut Street	Wooster Square/Mill River	1	0.0645434	15.4934467	Other - city responsibility
Chestnut Street	Wooster Square/Mill River	1	0.0645434	15.4934467	Other - city responsibility
Day Street	West River	1	0.0647112	15.4532780	Other - city responsibility
Ellis Street	Quinnipiac	1	0.0647885	15.4348265	Other - city responsibility
Union Avenue	Hill	3	0.1949188	15.3910262	Other - city responsibility
Morris Street	Hill	3	0.1949966	15.3848815	Other - city responsibility
Artizan Street	Downtown	1	0.0650558	15.3714217	Other - city responsibility
Hard Street	West Rock	2	0.1307072	15.3013795	Other - city responsibility
Franklin Street	Wooster Square/Mill River	4	0.2633092	15.1912630	Other - city responsibility
Salem Street	Hill	1	0.0664864	15.0406689	Other - city responsibility
West Park Avenue	Edgewood	4	0.2679796	14.9265109	Other - city responsibility
Dwight Street	Dwight	5	0.3353290	14.9107297	Other - city responsibility
Lloyd Street	Fair Haven	3	0.2019659	14.8539900	Other - city responsibility
Elizabeth Ann Drive	East Shore	2	0.1353908	14.7720507	Other - city responsibility
Grand Avenue	Fair Haven	20	1.3560422	14.7488037	Other - city responsibility
Mead Street	West River	1	0.0682377	14.6546617	Other - city responsibility
South Water Street	Hill	4	0.2730207	14.6509046	Other - city responsibility
New Street	Wooster Square/Mill River	1	0.0688105	14.5326691	Other - city responsibility
Monroe Street	Fair Haven	3	0.2076276	14.4489471	Other - city responsibility
Barnett Street	Westville	2	0.1385054	14.4398694	Other - city responsibility
Chapel Street	Dwight	8	0.5592869	14.3039286	Other - city responsibility
Everit Street	East Rock	4	0.2798885	14.2914069	Other - city responsibility
Blake Street	West Rock	5	0.3511233	14.2400140	Other - city responsibility
Canal Street	Dixwell	2	0.1408431	14.2001985	Other - city responsibility
Mumford Road	Westville	2	0.1409902	14.1853806	Other - city responsibility
Foxon Street	Fair Haven Heights	2	0.1420720	14.0773654	Other - city responsibility
Ellsworth Avenue	West River	1	0.0715905	13.9683271	Other - city responsibility
Chapel Street	Wooster Square/Mill River	14	1.0136879	13.8109574	Other - city responsibility
Winthrop Avenue	West River	2	0.1448926	13.8033304	Other - city responsibility
Stone Street	West Rock	1	0.0731121	13.6776206	Other - city responsibility
Liberty Street	Hill	2	0.1466821	13.6349332	Other - city responsibility
Maplewood Road	Westville	1	0.0734031	13.6233993	Other - city responsibility
Walnut Street	Wooster Square/Mill River	2	0.1474215	13.5665410	Other - city responsibility
Whitney Avenue	Prospect Hill	3	0.2216697	13.5336524	Other - city responsibility
Foxon Hill Road	Quinnipiac	5	0.3707466	13.4863005	Other - city responsibility
Emerson Street	Westville	1	0.0744940	13.4238949	Other - city responsibility
County Street	Dixwell	3	0.2289977	13.1005663	Other - city responsibility
Mill River Street	Wooster Square/Mill River	1	0.0765550	13.0624998	Other - city responsibility
Trumbull Street	Downtown	7	0.5370371	13.0344812	Other - city responsibility
Colony Road	Beaver Hills	4	0.3082192	12.9777763	Other - city responsibility
Platt Street	Dwight	1	0.0771797	12.9567812	Other - city responsibility
Vernon Street	Hill	2	0.1548000	12.9199002	Other - city responsibility
William Street	Wooster Square/Mill River	3	0.2332586	12.8612637	Other - city responsibility
Rosette Street	Hill	7	0.5461249	12.8175806	Other - city responsibility
Norton Street	Edgewood	3	0.2352372	12.7530852	Other - city responsibility
Greene Street	Wooster Square/Mill River	4	0.3138814	12.7436667	Other - city responsibility
Norton Street	Beaver Hills	2	0.1578577	12.6696357	Other - city responsibility
Perkins Street	Fair Haven	1	0.0789482	12.6665357	Other - city responsibility
Grand Avenue	Wooster Square/Mill River	10	0.7896551	12.6637560	Other - city responsibility
Marlin Drive	Westville	1	0.0798312	12.5264235	Other - city responsibility
Crown Street	Downtown	11	0.8791276	12.5124043	Other - city responsibility
Kingswood Drive	Fair Haven Heights	2	0.1600969	12.4924307	Other - city responsibility
Stimson Road	Beaver Hills	2	0.1601223	12.4904550	Other - city responsibility
Eastern Street	Quinnipiac	1	0.0802482	12.4613391	Other - city responsibility
Grand Avenue	Downtown	2	0.1613423	12.3960084	Other - city responsibility
Russell Street	Fair Haven Heights	13	1.0493334	12.3888178	Other - city responsibility
Frank Street	Hill	5	0.4057516	12.3228112	Other - city responsibility
Lake Place	Dixwell	2	0.1629253	12.2755644	Other - city responsibility

street_name	neighborhood	n_issues	street_length	issues_per_mile	request_type
Brookside Avenue	West Rock	6	0.4897232	12.2518190	Other - city responsibility
Wallace Street	Wooster Square/Mill River	2	0.1633061	12.2469424	Other - city responsibility
Bradley Street	Downtown	4	0.3305096	12.1025238	Other - city responsibility
Winthrop Avenue	Beaver Hills	4	0.3315126	12.0659075	Other - city responsibility
Concord Street	East Shore	6	0.4973774	12.0632735	Other - city responsibility
Front Street	Fair Haven	10	0.8335743	11.9965311	Other - city responsibility
Water Street	Wooster Square/Mill River	6	0.5003431	11.9917713	Other - city responsibility
Frederick Street	Amity	3	0.2507044	11.9662841	Other - city responsibility
Roydon Road	Beaver Hills	2	0.1686189	11.8610651	Other - city responsibility
Daggett Street	Hill	2	0.1712316	11.6800871	Other - city responsibility
Goodyear Street	Newhallville	1	0.0872803	11.4573409	Other - city responsibility
Goodyear Street	Newhallville	1	0.0872803	11.4573409	Other - city responsibility
Plymouth Street	Hill	2	0.1755070	11.3955575	Other - city responsibility
Shepard Street	Newhallville	1	0.0877542	11.3954634	Other - city responsibility
Shepard Street	Newhallville	1	0.0877542	11.3954634	Other - city responsibility
Church Street	Downtown	5	0.4395389	11.3755583	Other - city responsibility
Eld Street	Downtown	2	0.1776704	11.2568006	Other - city responsibility
Temple Street	Downtown	7	0.6225582	11.2439284	Other - city responsibility
Marion Street	East Shore	1	0.0894947	11.1738423	Other - city responsibility
Ellsworth Avenue	Edgewood	3	0.2692809	11.1407811	Other - city responsibility
High Street	Downtown	4	0.3592231	11.1351420	Other - city responsibility
Congress Avenue	Hill	14	1.2573469	11.1345561	Other - city responsibility
Portsea Street	Hill	5	0.4491265	11.1327200	Other - city responsibility
Rock Hill Road	Fair Haven Heights	1	0.0901047	11.0981986	Other - city responsibility
Rock Hill Road	Fair Haven Heights	1	0.0901047	11.0981986	Other - city responsibility
Cedar Street	Hill	4	0.3605580	11.0939162	Other - city responsibility
Valley Street	Amity	7	0.6360963	11.0046232	Other - city responsibility
Ward Street	Hill	2	0.1817997	11.0011165	Other - city responsibility
South Water Street	Hill	3	0.2730207	10.9881785	Other - city responsibility
Greenwood Street	West River	1	0.0912420	10.9598641	Other - city responsibility
Kohary Drive	Westville	3	0.2739793	10.9497310	Other - city responsibility
Adeline Street	Hill	3	0.2741505	10.9428939	Other - city responsibility
Harrison Street	Westville	1	0.0920679	10.8615532	Other - city responsibility
Harrison Street	Westville	1	0.0920679	10.8615532	Other - city responsibility
Gando Drive	Quinnipiac	4	0.3689871	10.8404872	Other - city responsibility
Jewell Street	Beaver Hills	2	0.1851202	10.8037902	Other - city responsibility
West Street	Hill	4	0.3710308	10.7807773	Other - city responsibility
Robertson Street	Fair Haven Heights	1	0.0935506	10.6894016	Other - city responsibility
Whalley Avenue	Amity	10	0.9397124	10.6415539	Other - city responsibility
Webster Street	Dixwell	6	0.5700412	10.5255552	Other - city responsibility
Porter Street	West River	1	0.0951061	10.5145694	Other - city responsibility
Stevenson Road	Westville	6	0.5723197	10.4836507	Other - city responsibility
Sylvan Avenue	Hill	6	0.5747179	10.4399039	Other - city responsibility
Fountain Street	Amity	11	1.0550222	10.4263209	Other - city responsibility
Haven Street	Fair Haven	1	0.0959963	10.4170697	Other - city responsibility
Dean Street	East Shore	3	0.2898090	10.3516444	Other - city responsibility
Dodge Avenue	East Shore	1	0.0966073	10.3511850	Other - city responsibility
Compton Street	Dixwell	1	0.0967958	10.3310236	Other - city responsibility
Wilcox Place	Fair Haven	1	0.0969035	10.3195453	Other - city responsibility
Wooster Street	Wooster Square/Mill River	5	0.4859004	10.2901749	Other - city responsibility
Woodward Avenue	East Shore	6	0.5838340	10.2768942	Other - city responsibility
College Street	Hill	1	0.0974500	10.2616725	Other - city responsibility
Chapel Street	Fair Haven	9	0.8931023	10.0772335	Other - city responsibility
Asylum Street	Hill	1	0.0997058	10.0295081	Other - city responsibility
Taylor Avenue	Amity	1	0.0997098	10.0291044	Other - city responsibility
Eddy Street	Hill	1	0.0999355	10.0064585	Other - city responsibility
Lexington Avenue	Fair Haven Heights	6	0.5997140	10.0047697	Other - city responsibility
Marvelwood Drive	Westville	3	0.3018278	9.9394423	Other - city responsibility
Providence Street	Quinnipiac	1	0.1016090	9.8416450	Other - city responsibility
Norwood Road	Quinnipiac	1	0.1023418	9.7711771	Other - city responsibility
Hallock Street	Hill	2	0.2060594	9.7059395	Other - city responsibility
Pendleton Street	Edgewood	2	0.2065789	9.6815323	Other - city responsibility
Whittlesey Avenue	Beaver Hills	1	0.1033689	9.6740880	Other - city responsibility
Portland Street	Quinnipiac	1	0.1041879	9.5980452	Other - city responsibility

street_name	neighborhood	n_issues	street_length	issues_per_mile	request_type
Baldwin Street	Hill	1	0.1043321	9.5847796	Other - city responsibility
Pine Rock Road	Beaver Hills	1	0.1047157	9.5496699	Other - city responsibility
Lawrence Street	Prospect Hill	1	0.1057091	9.4599199	Other - city responsibility
Bellevue Road	Beaver Hills	3	0.3176761	9.4435806	Other - city responsibility
Putnam Street	Hill	4	0.4254057	9.4027897	Other - city responsibility
Fox Street	Fair Haven	1	0.1067534	9.3673870	Other - city responsibility
Earl Street	Amity	1	0.1072484	9.3241460	Other - city responsibility
Plant Street	Amity	1	0.1075060	9.3018034	Other - city responsibility
Burns Street	East Rock	1	0.1078643	9.2709082	Other - city responsibility
Ridge Street	East Rock	1	0.1081251	9.2485468	Other - city responsibility
Washington Avenue	Hill	8	0.8682067	9.2143957	Other - city responsibility
Chamberlain Street	Annex	2	0.2173346	9.2024021	Other - city responsibility
Richmond Avenue	Westville	1	0.1094124	9.1397321	Other - city responsibility
Eden Street	East Shore	1	0.1097586	9.1109011	Other - city responsibility
Englewood Drive	Westville	2	0.2216909	9.0215684	Other - city responsibility
Raynham Road	East Shore	2	0.2223489	8.9948730	Other - city responsibility
Page Street	Annex	1	0.1112455	8.9891279	Other - city responsibility
Grace Street	East Rock	1	0.1112883	8.9856719	Other - city responsibility
Grace Street	East Rock	1	0.1112883	8.9856719	Other - city responsibility
Winter Street	Dixwell	1	0.1115701	8.9629777	Other - city responsibility
Palmieri Avenue	Quinnipiac	1	0.1117958	8.9448791	Other - city responsibility
Palmieri Avenue	Quinnipiac	1	0.1117958	8.9448791	Other - city responsibility
Lamberton Street	Hill	6	0.6740861	8.9009401	Other - city responsibility
Warwick Street	Annex	2	0.2263308	8.8366213	Other - city responsibility
Welton Street	East Rock	1	0.1136363	8.8000023	Other - city responsibility
York Street	Hill	1	0.1138096	8.7866085	Other - city responsibility
English Street	Fair Haven	3	0.3424198	8.7611759	Other - city responsibility
Dorman Street	Newhallville	2	0.2283221	8.7595552	Other - city responsibility
Revere Street	Fair Haven Heights	1	0.1153553	8.6688727	Other - city responsibility
Ruby Street	Beaver Hills	1	0.1155855	8.6516021	Other - city responsibility
Sherland Avenue	Fair Haven Heights	1	0.1156844	8.6442065	Other - city responsibility
Nicoll Street	East Rock	3	0.3493867	8.5864756	Other - city responsibility
Lombard Street	Fair Haven	10	1.1650639	8.5832200	Other - city responsibility
Wellington Road	Beaver Hills	1	0.1168574	8.5574420	Other - city responsibility
Button Street	Hill	1	0.1170219	8.5454090	Other - city responsibility
Derby Avenue	West River	6	0.7036537	8.5269221	Other - city responsibility
Edgewood Avenue	Downtown	1	0.1173954	8.5182231	Other - city responsibility
Edgewood Avenue	Downtown	1	0.1173954	8.5182231	Other - city responsibility
Harrington Avenue	Annex	1	0.1176195	8.5019912	Other - city responsibility
Sheldon Terrace	Prospect Hill	1	0.1184801	8.4402347	Other - city responsibility
Judwin Avenue	Westville	5	0.5927162	8.4357399	Other - city responsibility
Prospect Street	Downtown	2	0.2393937	8.3544383	Other - city responsibility
Hervey Street	East Shore	2	0.2409162	8.3016411	Other - city responsibility
West Division Street	Newhallville	1	0.1204707	8.3007765	Other - city responsibility
Hall Street	East Shore	4	0.4851018	8.2456915	Other - city responsibility
Cleveland Road	Westville	4	0.4858063	8.2337339	Other - city responsibility
Cottage Street	East Rock	4	0.4867059	8.2185153	Other - city responsibility
George Street	Downtown	7	0.8539665	8.1970433	Other - city responsibility
Edwards Street	Prospect Hill	2	0.2442891	8.1870203	Other - city responsibility
Clarendon Street	Annex	1	0.1227949	8.1436622	Other - city responsibility
Columbus Avenue	Hill	11	1.3543179	8.1221700	Other - city responsibility
Kenny Drive	Quinnipiac	3	0.3701722	8.1043358	Other - city responsibility
Mansfield Street	Prospect Hill	2	0.2473215	8.0866397	Other - city responsibility
Elliot Street	Hill	1	0.1242936	8.0454694	Other - city responsibility
Autumn Street	Prospect Hill	1	0.1244107	8.0378963	Other - city responsibility
Connecticut Avenue	Annex	1	0.1252586	7.9834845	Other - city responsibility
Willis Street	Newhallville	2	0.2512949	7.9587767	Other - city responsibility
Quinnipiac Avenue	Quinnipiac	11	1.3831448	7.9528908	Other - city responsibility
Fitch Street	Beaver Hills	5	0.6306368	7.9284936	Other - city responsibility
Union Street	Downtown	1	0.1261527	7.9269011	Other - city responsibility
Davis Street	Amity	1	0.1265928	7.8993427	Other - city responsibility
Clark Street	East Rock	2	0.2535524	7.8879151	Other - city responsibility
Hurlburt Street	Hill	1	0.1269610	7.8764362	Other - city responsibility
Smith Avenue	Quinnipiac	3	0.3818222	7.8570597	Other - city responsibility

street_name	neighborhood	n_issues	street_length	issues_per_mile	request_type
Vista Terrace	Westville	1	0.1280661	7.8084654	Other - city responsibility
Nelson Street	East Shore	1	0.1281936	7.8007019	Other - city responsibility
Seneca Road	Amity	2	0.2570471	7.7806760	Other - city responsibility
East Grand Avenue	Fair Haven Heights	5	0.6438653	7.7655988	Other - city responsibility
Pawtucket Street	Quinnipiac	1	0.1297521	7.7070048	Other - city responsibility
Willow Street	East Rock	8	1.0397909	7.6938546	Other - city responsibility
Edwards Street	East Rock	5	0.6522110	7.6662303	Other - city responsibility
Cove Street	East Shore	4	0.5240122	7.6334097	Other - city responsibility
Admiral Street	Dixwell	2	0.2637342	7.5833934	Other - city responsibility
Alfred Street	East Shore	1	0.1322927	7.5589978	Other - city responsibility
Elizabeth Street	Newhallville	2	0.2659132	7.5212517	Other - city responsibility
Ives Place	Wooster Square/Mill River	2	0.2664626	7.5057446	Other - city responsibility
Pond Street	Newhallville	2	0.2664687	7.5055720	Other - city responsibility
Long Wharf Drive	Long Wharf	9	1.2041590	7.4740960	Other - city responsibility
Humphrey Street	East Rock	4	0.5382259	7.4318240	Other - city responsibility
Ellsworth Avenue	Edgewood	2	0.2692809	7.4271874	Other - city responsibility
Cooper Place	Westville	2	0.2697198	7.4151018	Other - city responsibility
Fountain Street	Westville	9	1.2172971	7.3934290	Other - city responsibility
Pearl Street	East Rock	2	0.2708955	7.3829202	Other - city responsibility
Pearl Street	East Rock	2	0.2708955	7.3829202	Other - city responsibility
Harding Place	Newhallville	1	0.1355659	7.3764866	Other - city responsibility
Pope Street	East Shore	2	0.2720676	7.3511133	Other - city responsibility
Edgewood Avenue	Dwight	5	0.6831305	7.3192463	Other - city responsibility
Elm Street	Edgewood	6	0.8212605	7.3058429	Other - city responsibility
Beers Street	Dwight	1	0.1368874	7.3052720	Other - city responsibility
Lawncrest Road	Amity	3	0.4109376	7.3003784	Other - city responsibility
White Street	Hill	1	0.1377638	7.2588018	Other - city responsibility
Assumption Street	Quinnipiac	1	0.1386947	7.2100803	Other - city responsibility
Stevens Street	Hill	1	0.1393639	7.1754596	Other - city responsibility
Donna Drive	Quinnipiac	1	0.1401044	7.1375329	Other - city responsibility
West Read Street	Newhallville	1	0.1405527	7.1147691	Other - city responsibility
Clinton Avenue	Fair Haven	2	0.2820954	7.0897989	Other - city responsibility
Forbes Avenue	Annex	10	1.4139329	7.0724715	Other - city responsibility
Orchard Place	Dixwell	1	0.1419223	7.0461111	Other - city responsibility
Allen Place	Annex	1	0.1425128	7.0169142	Other - city responsibility
Weybosset Street	Quinnipiac	4	0.5705584	7.0106761	Other - city responsibility
Goffe Street	Dixwell	5	0.7134917	7.0077902	Other - city responsibility
Chapel Street	Westville	7	1.0007034	6.9950794	Other - city responsibility
Orange Street	Downtown	4	0.5766699	6.9363776	Other - city responsibility
Beecher Place	East Shore	1	0.1448896	6.9018056	Other - city responsibility
Read Street	Newhallville	3	0.4366729	6.8701302	Other - city responsibility
Whalley Avenue	Edgewood	4	0.5833796	6.8565989	Other - city responsibility
Davenport Avenue	Hill	4	0.5847153	6.8409361	Other - city responsibility
Orchard Street	Hill	1	0.1466833	6.8174103	Other - city responsibility
Ramsdell Street	Amity	2	0.2945843	6.7892277	Other - city responsibility
Hemingway Street	Fair Haven Heights	3	0.4424296	6.7807398	Other - city responsibility
Bishop Street	East Rock	4	0.5907038	6.7715837	Other - city responsibility
Elm Street	Dwight	5	0.7384336	6.7710891	Other - city responsibility
Canner Street	Prospect Hill	3	0.4435559	6.7635214	Other - city responsibility
Laura Street	Annex	1	0.1494845	6.6896589	Other - city responsibility
Barnes Avenue	Quinnipiac	3	0.4487888	6.6846589	Other - city responsibility
Hillside Avenue	Annex	1	0.1500292	6.6653678	Other - city responsibility
Rowe Street	Fair Haven	1	0.1500757	6.6633055	Other - city responsibility
Rowe Street	Fair Haven	1	0.1500757	6.6633055	Other - city responsibility
Davenport Avenue	West River	2	0.3005193	6.6551459	Other - city responsibility
Ashland Place	Annex	2	0.3010779	6.6427991	Other - city responsibility
Ann Street	Hill	1	0.1514036	6.6048627	Other - city responsibility
Curtis Drive	Westville	3	0.4545375	6.6001156	Other - city responsibility
Lighthouse Road	East Shore	4	0.6076743	6.5824732	Other - city responsibility
Arch Street	Hill	1	0.1525654	6.5545676	Other - city responsibility
Chapel Street	Downtown	7	1.0692090	6.5468958	Other - city responsibility
Anthony Street	Amity	1	0.1532072	6.5271090	Other - city responsibility
Anthony Street	Amity	1	0.1532072	6.5271090	Other - city responsibility
Edgewood Avenue	Westville	6	0.9198778	6.5226052	Other - city responsibility

street_name	neighborhood	n_issues	street_length	issues_per_mile	request_type
Bassett Street	Newhallville	6	0.9234430	6.4974234	Other - city responsibility
Munson Street	Newhallville	2	0.3089743	6.4730293	Other - city responsibility
Roger White Drive	Beaver Hills	2	0.3109555	6.4317894	Other - city responsibility
Canner Street	East Rock	4	0.6225430	6.4252585	Other - city responsibility
Stiles Street	Annex	1	0.1556412	6.4250330	Other - city responsibility
Hubinger Street	Edgewood	1	0.1560082	6.4099175	Other - city responsibility
Irvington Street	Annex	2	0.3137160	6.3751919	Other - city responsibility
Grove Street	Downtown	4	0.6299576	6.3496337	Other - city responsibility
Victory Drive	Amity	1	0.1596160	6.2650344	Other - city responsibility
Lakeview Terrace	Westville	1	0.1600388	6.2484843	Other - city responsibility
Henry Street	Dixwell	4	0.6402459	6.2475994	Other - city responsibility
Sargent Drive	Long Wharf	6	0.9633777	6.2280871	Other - city responsibility
Avon Street	East Rock	2	0.3236677	6.1791765	Other - city responsibility
River Street	Fair Haven	4	0.6485869	6.1672536	Other - city responsibility
Laurel Road	Westville	1	0.1630568	6.1328327	Other - city responsibility
Douglass Avenue	East Shore	1	0.1639597	6.0990590	Other - city responsibility
Beacon Avenue	Annex	1	0.1649036	6.0641489	Other - city responsibility
Winthrop Avenue	Beaver Hills	2	0.3315126	6.0329537	Other - city responsibility
Oliver Road	Westville	3	0.4975069	6.0300676	Other - city responsibility
George Street	West River	4	0.6727236	5.9459788	Other - city responsibility
Melrose Drive	Quinnipiac	1	0.1694201	5.9024868	Other - city responsibility
Linden Street	East Rock	3	0.5086579	5.8978742	Other - city responsibility
Downing Street	Fair Haven	1	0.1697196	5.8920722	Other - city responsibility
Whitney Avenue	Downtown	1	0.1703607	5.8698968	Other - city responsibility
Dover Street	Fair Haven	2	0.3421907	5.8446944	Other - city responsibility
Mitchell Drive	East Rock	2	0.3423740	5.8415656	Other - city responsibility
Hallock Avenue	Hill	1	0.1719505	5.8156260	Other - city responsibility
Judson Avenue	West River	2	0.3439035	5.8155841	Other - city responsibility
Division Street	Newhallville	3	0.5201737	5.7673040	Other - city responsibility
Crofton Street	Annex	1	0.1744649	5.7318131	Other - city responsibility
Goodwin Street	Annex	1	0.1753589	5.7025890	Other - city responsibility
Plymouth Street	Hill	1	0.1755070	5.6977787	Other - city responsibility
Terrace Street	Annex	1	0.1756267	5.6938952	Other - city responsibility
Sherman Avenue	Dwight	1	0.1757774	5.6890142	Other - city responsibility
Edgewood Avenue	Edgewood	9	1.5831569	5.6848442	Other - city responsibility
Tuttle Street	East Shore	1	0.1772491	5.6417768	Other - city responsibility
Cold Spring Street	East Rock	2	0.3557521	5.6218922	Other - city responsibility
Highland Street	Prospect Hill	4	0.7115617	5.6214377	Other - city responsibility
Parmelee Avenue	West River	2	0.3564732	5.6105193	Other - city responsibility
Wheeler Street	Annex	1	0.1791556	5.5817391	Other - city responsibility
Pine Street	Fair Haven	5	0.8963490	5.5781844	Other - city responsibility
Shepard Avenue	East Shore	1	0.1794553	5.5724183	Other - city responsibility
Osborn Avenue	Beaver Hills	2	0.3592668	5.5668939	Other - city responsibility
Peck Street	Fair Haven	6	1.0892966	5.5081418	Other - city responsibility
Cliff Street	Prospect Hill	2	0.3634294	5.5031315	Other - city responsibility
Wright Avenue	Amity	1	0.1820279	5.4936635	Other - city responsibility
Winthrop Avenue	Edgewood	1	0.1845038	5.4199419	Other - city responsibility
Quinnipiac Avenue	Fair Haven Heights	3	0.5547728	5.4076194	Other - city responsibility
Middletown Avenue	Quinnipiac	9	1.6784178	5.3621930	Other - city responsibility
Diamond Street	Beaver Hills	2	0.3817897	5.2384856	Other - city responsibility
West Ivy Street	Newhallville	1	0.1913715	5.2254388	Other - city responsibility
West Hazel Street	Newhallville	1	0.1914355	5.2236928	Other - city responsibility
West Hazel Street	Newhallville	1	0.1914355	5.2236928	Other - city responsibility
Burwell Street	Annex	2	0.3840501	5.2076543	Other - city responsibility
Charles Street	Dixwell	1	0.1972455	5.0698248	Other - city responsibility
Rock Creek Road	Amity	2	0.3951398	5.0615001	Other - city responsibility
Huntington Street	Newhallville	2	0.3980714	5.0242245	Other - city responsibility
Chapel Street	Edgewood	3	0.5999659	5.0002844	Other - city responsibility
Hobart Street	Edgewood	1	0.2008622	4.9785388	Other - city responsibility
Middletown Avenue	Fair Haven	2	0.4019779	4.9753980	Other - city responsibility
West Rock Avenue	Westville	2	0.4035379	4.9561640	Other - city responsibility
Valley Street	West Rock	1	0.2039795	4.9024528	Other - city responsibility
Orchard Street	Dwight	1	0.2057226	4.8609135	Other - city responsibility
Orchard Street	Dwight	1	0.2057226	4.8609135	Other - city responsibility

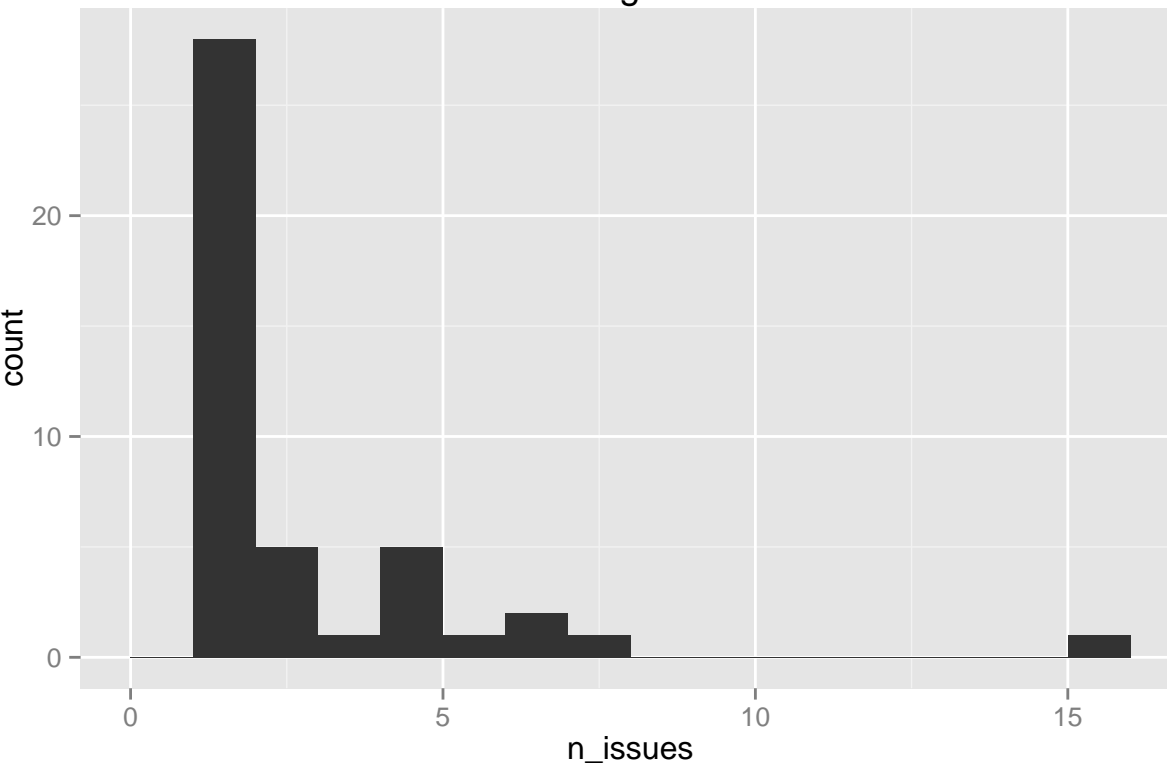
street_name	neighborhood	n_issues	street_length	issues_per_mile	request_type
Parkside Drive	Amity	1	0.2059510	4.8555228	Other - city responsibility
Wall Street	Downtown	3	0.6197135	4.8409467	Other - city responsibility
Howard Street	Fair Haven Heights	1	0.2066037	4.8401848	Other - city responsibility
Winchester Avenue	Prospect Hill	1	0.2070795	4.8290643	Other - city responsibility
Daniel Drive	Quinnipiac	1	0.2079802	4.8081500	Other - city responsibility
Grant Street	Hill	1	0.2103279	4.7544815	Other - city responsibility
Sachem Street	Downtown	2	0.4251019	4.7047546	Other - city responsibility
Whalley Avenue	Dwight	3	0.6390170	4.6947111	Other - city responsibility
College Street	Downtown	2	0.4274058	4.6793936	Other - city responsibility
Maple Street	Edgewood	3	0.6464157	4.6409766	Other - city responsibility
Gibbs Street	Newhallville	1	0.2178462	4.5903955	Other - city responsibility
Mountain Road	Amity	1	0.2216511	4.5115946	Other - city responsibility
Whitney Avenue	Prospect Hill	1	0.2216697	4.5112175	Other - city responsibility
Wolcott Street	Fair Haven	3	0.6762547	4.4361987	Other - city responsibility
Warwick Street	Annex	1	0.2263308	4.4183107	Other - city responsibility
Warwick Street	Annex	1	0.2263308	4.4183107	Other - city responsibility
Barclay Street	Hill	1	0.2268349	4.4084920	Other - city responsibility
Saltonstall Avenue	Fair Haven	3	0.6818528	4.3997765	Other - city responsibility
Beverly Road	Amity	1	0.2312253	4.3247859	Other - city responsibility
Fulton Street	Annex	2	0.4629776	4.3198638	Other - city responsibility
Gilbert Avenue	West River	2	0.4632152	4.3176478	Other - city responsibility
Emily Road	Quinnipiac	1	0.2318818	4.3125428	Other - city responsibility
Anita Street	Beaver Hills	1	0.2326573	4.2981668	Other - city responsibility
Brewster Street	Newhallville	1	0.2337633	4.2778307	Other - city responsibility
Tuttle Drive	East Shore	1	0.2358752	4.2395300	Other - city responsibility
Irving Street	West River	1	0.2368298	4.2224418	Other - city responsibility
Dickerman Street	Dixwell	1	0.2394817	4.1756837	Other - city responsibility
Chambers Street	Fair Haven	1	0.2399235	4.1679952	Other - city responsibility
Fort Hale Road	East Shore	3	0.7290797	4.1147764	Other - city responsibility
Burr Street	East Shore	3	0.7299805	4.1096991	Other - city responsibility
Westminster Street	Quinnipiac	1	0.2470325	4.0480505	Other - city responsibility
Kneeland Road	East Shore	1	0.2473367	4.0430721	Other - city responsibility
Concord Street	East Shore	2	0.4973774	4.0210912	Other - city responsibility
East Rock Road	Prospect Hill	2	0.5000661	3.9994715	Other - city responsibility
Howard Avenue	Hill	3	0.7518806	3.9899954	Other - city responsibility
Ogden Street	Prospect Hill	2	0.5026422	3.9789732	Other - city responsibility
John W Murphy Drive	Fair Haven	1	0.2524125	3.9617687	Other - city responsibility
Parker Place	East Shore	1	0.2534893	3.9449391	Other - city responsibility
Fair Street	Downtown	1	0.2555148	3.9136674	Other - city responsibility
George Street	Dwight	1	0.2555403	3.9132773	Other - city responsibility
Harper Avenue	Amity	1	0.2555486	3.9131507	Other - city responsibility
Winthrop Avenue	Hill	1	0.2556894	3.9109949	Other - city responsibility
Clifton Street	Fair Haven Heights	3	0.7734665	3.8786426	Other - city responsibility
Sea Street	Hill	2	0.5185995	3.8565409	Other - city responsibility
Willard Street	Westville	2	0.5263154	3.8000027	Other - city responsibility
Glen Haven Road	Quinnipiac	2	0.5271026	3.7943280	Other - city responsibility
Morse Place	East Shore	1	0.2678499	3.7334339	Other - city responsibility
Yale Avenue	Westville	2	0.5402933	3.7016929	Other - city responsibility
Summit Street	Fair Haven Heights	1	0.2704750	3.6972000	Other - city responsibility
Fowler Street	Amity	1	0.2711998	3.6873179	Other - city responsibility
Ivy Street	Newhallville	2	0.5532220	3.6151850	Other - city responsibility
Front Street	Fair Haven	3	0.8335743	3.5989593	Other - city responsibility
Howe Street	Dwight	1	0.2791614	3.5821570	Other - city responsibility
Howe Street	Dwight	1	0.2791614	3.5821570	Other - city responsibility
Brewery Street	Long Wharf	2	0.5629973	3.5524150	Other - city responsibility
Westerleigh Road	Amity	1	0.2838442	3.5230600	Other - city responsibility
Ley Street	East Shore	1	0.2839210	3.5221067	Other - city responsibility
Woodbridge Avenue	Westville	1	0.2858210	3.4986929	Other - city responsibility
Whittier Road	Westville	1	0.2876263	3.4767340	Other - city responsibility
Hazel Street	Newhallville	2	0.5753380	3.4762175	Other - city responsibility
Farnham Avenue	West Rock	1	0.2881945	3.4698790	Other - city responsibility
Knollwood Drive	Westville	1	0.2937009	3.4048246	Other - city responsibility
Saint John Street	Wooster Square/Mill River	1	0.2985548	3.3494691	Other - city responsibility
Glen Road	Beaver Hills	2	0.5973037	3.3483804	Other - city responsibility



street_name	neighborhood	n_issues	street_length	issues_per_mile	request_type
Colony Road	Beaver Hills	1	0.3082192	3.2444441	Other - city responsibility
Pond Lily Avenue	Amity	1	0.3099553	3.2262714	Other - city responsibility
Pierpont Street	Fair Haven	1	0.3100685	3.2250940	Other - city responsibility
Canner Street	East Rock	2	0.6225430	3.2126292	Other - city responsibility
Hemlock Road	Westville	1	0.3148510	3.1761054	Other - city responsibility
Avon Street	East Rock	1	0.3236677	3.0895883	Other - city responsibility
River Street	Fair Haven	2	0.6485869	3.0836268	Other - city responsibility
Sherman Avenue	Newhallville	1	0.3258840	3.0685766	Other - city responsibility
Bradley Street	Downtown	1	0.3305096	3.0256310	Other - city responsibility
Bradley Street	Downtown	1	0.3305096	3.0256310	Other - city responsibility
Dwight Street	Dwight	1	0.3353290	2.9821459	Other - city responsibility
Dwight Street	Dwight	1	0.3353290	2.9821459	Other - city responsibility
Sherman Avenue	Dixwell	1	0.3360421	2.9758180	Other - city responsibility
Sherman Avenue	Dixwell	1	0.3360421	2.9758180	Other - city responsibility
Chapel Street	Wooster Square/Mill River	3	1.0136879	2.9594909	Other - city responsibility
Grand Avenue	Fair Haven	4	1.3560422	2.9497607	Other - city responsibility
Mitchell Drive	East Rock	1	0.3423740	2.9207828	Other - city responsibility
Bailey Street	Fair Haven	1	0.3439334	2.9075393	Other - city responsibility
Market Street	Fair Haven	1	0.3474226	2.8783385	Other - city responsibility
Court Street	Downtown	1	0.3482619	2.8714022	Other - city responsibility
Court Street	Downtown	1	0.3482619	2.8714022	Other - city responsibility
Blake Street	West Rock	1	0.3511233	2.8480028	Other - city responsibility
Lawrence Street	East Rock	2	0.7099764	2.8169950	Other - city responsibility
Goffe Street	Dixwell	2	0.7134917	2.8031161	Other - city responsibility
High Street	Downtown	1	0.3592231	2.7837855	Other - city responsibility
Bristol Street	Dixwell	1	0.3610569	2.7696463	Other - city responsibility
Bristol Street	Dixwell	1	0.3610569	2.7696463	Other - city responsibility
James Street	Fair Haven	1	0.3708896	2.6962204	Other - city responsibility
Cranston Street	Quinnipiac	1	0.3765051	2.6560066	Other - city responsibility
Whitney Avenue	East Rock	1	0.3779844	2.6456117	Other - city responsibility
Water Street	Long Wharf	1	0.3823129	2.6156585	Other - city responsibility
Wayfarer Street	West Rock	1	0.3838217	2.6053763	Other - city responsibility
Burwell Street	Annex	1	0.3840501	2.6038271	Other - city responsibility
Chatham Street	Fair Haven	2	0.7696219	2.5986786	Other - city responsibility
Crescent Street	Beaver Hills	2	0.7721049	2.5903215	Other - city responsibility
Water Street	Downtown	1	0.3868025	2.5852984	Other - city responsibility
Huntington Street	Prospect Hill	2	0.7780186	2.5706327	Other - city responsibility
Kimberly Avenue	Hill	1	0.3958840	2.5259922	Other - city responsibility
Shelton Avenue	Newhallville	1	0.3973607	2.5166052	Other - city responsibility
Ray Road	Westville	1	0.4009101	2.4943248	Other - city responsibility
Ray Road	Westville	1	0.4009101	2.4943248	Other - city responsibility
Middletown Avenue	Fair Haven	1	0.4019779	2.4876990	Other - city responsibility
York Street	Downtown	1	0.4029923	2.4814372	Other - city responsibility
West Rock Avenue	Westville	1	0.4035379	2.4780820	Other - city responsibility
Stuyvesant Avenue	East Shore	1	0.4115464	2.4298596	Other - city responsibility
Stuyvesant Avenue	East Shore	1	0.4115464	2.4298596	Other - city responsibility
Alabama Street	Annex	1	0.4190056	2.3866032	Other - city responsibility
North Frontage Road	Downtown	1	0.4225329	2.3666795	Other - city responsibility
Ellsworth Avenue	Beaver Hills	1	0.4252091	2.3517841	Other - city responsibility
Ellsworth Avenue	Beaver Hills	1	0.4252091	2.3517841	Other - city responsibility
Woolsey Street	Fair Haven	1	0.4261201	2.3467564	Other - city responsibility
Starr Street	Newhallville	1	0.4301960	2.3245218	Other - city responsibility
Starr Street	Newhallville	1	0.4301960	2.3245218	Other - city responsibility
Church Street	Downtown	1	0.4395389	2.2751117	Other - city responsibility
Lenox Street	Fair Haven Heights	1	0.4395843	2.2748765	Other - city responsibility
Fairfield Street	Amity	2	0.8798249	2.2731797	Other - city responsibility
Springside Avenue	West Rock	1	0.4417680	2.2636315	Other - city responsibility
Canner Street	Prospect Hill	1	0.4435559	2.2545071	Other - city responsibility
Townsend Avenue	East Shore	2	0.9019680	2.2173735	Other - city responsibility
Humphrey Street	Wooster Square/Mill River	1	0.4534891	2.2051244	Other - city responsibility
Whalley Avenue	Beaver Hills	1	0.4593522	2.1769790	Other - city responsibility
Westwood Road	Westville	1	0.4833635	2.0688366	Other - city responsibility
Wooster Street	Wooster Square/Mill River	1	0.4859004	2.0580350	Other - city responsibility
Cottage Street	East Rock	1	0.4867059	2.0546288	Other - city responsibility

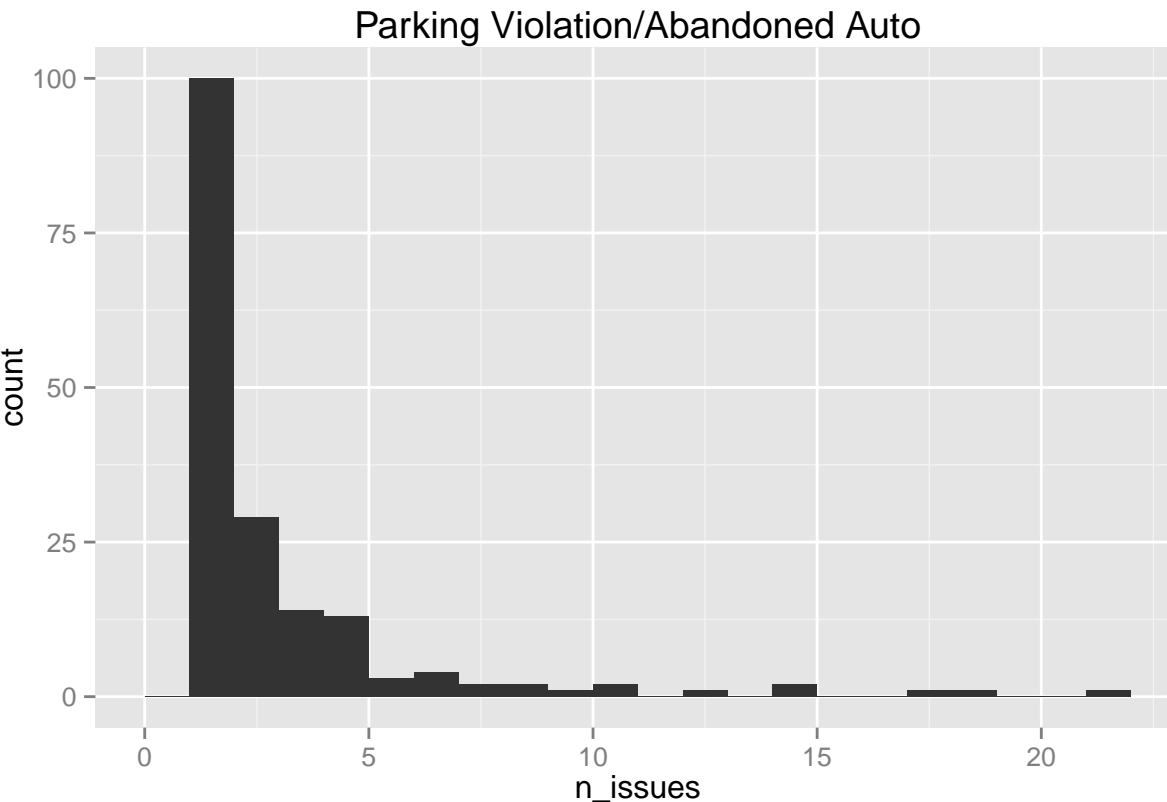
street_name	neighborhood	n_issues	street_length	issues_per_mile	request_type
Grafton Street	Fair Haven	1	0.5334183	1.8747013	Other - city responsibility
Grafton Street	Fair Haven	1	0.5334183	1.8747013	Other - city responsibility
Chapel Street	Downtown	2	1.0692090	1.8705417	Other - city responsibility
Trumbull Street	Downtown	1	0.5370371	1.8620687	Other - city responsibility
Humphrey Street	East Rock	1	0.5382259	1.8579560	Other - city responsibility
Thompson Street	Newhallville	1	0.5397572	1.8526847	Other - city responsibility
Whalley Avenue	Westville	1	0.5515371	1.8131146	Other - city responsibility
Chapel Street	Dwight	1	0.5592869	1.7879911	Other - city responsibility
Orange Street	Downtown	1	0.5766699	1.7340944	Other - city responsibility
Whalley Avenue	Edgewood	1	0.5833796	1.7141497	Other - city responsibility
Munson Street	Dixwell	1	0.5891622	1.6973255	Other - city responsibility
Bishop Street	East Rock	1	0.5907038	1.6928959	Other - city responsibility
Bishop Street	East Rock	1	0.5907038	1.6928959	Other - city responsibility
Lighthouse Road	East Shore	1	0.6076743	1.6456183	Other - city responsibility
Clay Street	Fair Haven	1	0.6344901	1.5760688	Other - city responsibility
East Grand Avenue	Fair Haven	1	0.6438653	1.5531198	Other - city responsibility
State Street	Downtown	1	0.6486321	1.5417060	Other - city responsibility
Edgewood Avenue	Dwight	1	0.6831305	1.4638493	Other - city responsibility
Wintergreen Avenue	West Rock	2	1.3965765	1.4320734	Other - city responsibility
South Frontage Road	Hill	1	0.7092947	1.4098511	Other - city responsibility
South Frontage Road	Hill	1	0.7092947	1.4098511	Other - city responsibility
West Elm Street	Westville	1	0.7095281	1.4093875	Other - city responsibility
West Elm Street	Westville	1	0.7095281	1.4093875	Other - city responsibility
Highland Street	Prospect Hill	1	0.7115617	1.4053594	Other - city responsibility
Conrad Drive	Westville	1	0.7235530	1.3820688	Other - city responsibility
Elm Street	Dwight	1	0.7384336	1.3542178	Other - city responsibility
Orange Street	East Rock	1	0.7671879	1.3034616	Other - city responsibility
Chatham Street	Fair Haven	1	0.7696219	1.2993393	Other - city responsibility
Crescent Street	Beaver Hills	1	0.7721049	1.2951608	Other - city responsibility
Huntington Street	Prospect Hill	1	0.7780186	1.2853163	Other - city responsibility
Grand Avenue	Wooster Square/Mill River	1	0.7896551	1.2663756	Other - city responsibility
Edgewood Avenue	Edgewood	2	1.5831569	1.2632987	Other - city responsibility
Fairfield Street	Amity	1	0.8798249	1.1365898	Other - city responsibility
Edgewood Avenue	Westville	1	0.9198778	1.0871009	Other - city responsibility
Legion Avenue	West River	1	0.9213382	1.0853778	Other - city responsibility
Whalley Avenue	Amity	1	0.9397124	1.0641554	Other - city responsibility
Norton Parkway	Beaver Hills	1	0.9471054	1.0558487	Other - city responsibility
Norton Parkway	Beaver Hills	1	0.9471054	1.0558487	Other - city responsibility
Exchange Street	Fair Haven	1	0.9840836	1.0161738	Other - city responsibility
Exchange Street	Fair Haven	1	0.9840836	1.0161738	Other - city responsibility
Willow Street	East Rock	1	1.0397909	0.9617318	Other - city responsibility
Willow Street	East Rock	1	1.0397909	0.9617318	Other - city responsibility
Fountain Street	Amity	1	1.0550222	0.9478474	Other - city responsibility
Long Wharf Drive	Long Wharf	1	1.2041590	0.8304551	Other - city responsibility
Congress Avenue	Hill	1	1.2573469	0.7953254	Other - city responsibility
Grand Avenue	Fair Haven	1	1.3560422	0.7374402	Other - city responsibility
Middletown Avenue	Quinnipiac	1	1.6784178	0.5957992	Other - city responsibility
Artizan Street	Dwight	1	NA	NA	Other - city responsibility
Clark Street	Hill	1	NA	NA	Other - city responsibility
Elliot Street	Downtown	1	NA	NA	Other - city responsibility
Forbes Avenue		1	NA	NA	Other - city responsibility
Main Street	Annex	3	NA	NA	Other - city responsibility
Peck Street	Downtown	1	NA	NA	Other - city responsibility
Ruby Street	Annex	1	NA	NA	Other - city responsibility
Sachem Street	Dixwell	2	NA	NA	Other - city responsibility
Sea Street	Long Wharf	1	NA	NA	Other - city responsibility
Sea Street	Long Wharf	3	NA	NA	Other - city responsibility
Sherman Avenue	Edgewood	5	NA	NA	Other - city responsibility
Whalley Avenue	Dixwell	7	NA	NA	Other - city responsibility

Parking Meter



street_name	neighborhood	n_issues	street_length	issues_per_mile	request_type
Church Street	Hill	1	0.0185821	53.815135	Parking Meter
Hughes Place	Wooster Square/Mill River	1	0.0227045	44.044132	Parking Meter
Prospect Street	Downtown	5	0.2393937	20.886096	Parking Meter
Ashmun Street	Downtown	1	0.0540948	18.486070	Parking Meter
Howe Street	Downtown	1	0.0571212	17.506646	Parking Meter
Audubon Street	Downtown	4	0.2578558	15.512548	Parking Meter
Chapel Street	Downtown	15	1.0692090	14.029063	Parking Meter
Lynwood Place	Downtown	1	0.0741889	13.479103	Parking Meter
Hillhouse Avenue	Downtown	2	0.1525345	13.111788	Parking Meter
Orange Street	Downtown	7	0.5766699	12.138661	Parking Meter
Whitney Avenue	Downtown	2	0.1703607	11.739794	Parking Meter
College Street	Hill	1	0.0974500	10.261672	Parking Meter
College Street	Hill	1	0.0974500	10.261672	Parking Meter
Center Street	Downtown	1	0.1046627	9.554502	Parking Meter
Park Street	Hill	1	0.1057916	9.452543	Parking Meter
College Street	Downtown	4	0.4274058	9.358787	Parking Meter
Gilbert Street	Hill	1	0.1170367	8.544329	Parking Meter
Crown Street	Downtown	6	0.8791276	6.824948	Parking Meter
Temple Street	Downtown	4	0.6225582	6.425102	Parking Meter
State Street	Downtown	4	0.6486321	6.166824	Parking Meter
Chapel Street	Downtown	6	1.0692090	5.611625	Parking Meter
Grove Street	Downtown	3	0.6299576	4.762225	Parking Meter
College Street	Downtown	2	0.4274058	4.679394	Parking Meter
Elm Street	Downtown	4	0.8568449	4.668289	Parking Meter
Trumbull Street	Downtown	2	0.5370371	3.724137	Parking Meter
Howe Street	Dwight	1	0.2791614	3.582157	Parking Meter
Grove Street	Downtown	2	0.6299576	3.174817	Parking Meter
Bradley Street	Downtown	1	0.3305096	3.025631	Parking Meter
Court Street	Downtown	1	0.3482619	2.871402	Parking Meter
State Street	Wooster Square/Mill River	1	0.3524380	2.837379	Parking Meter
High Street	Downtown	1	0.3592231	2.783786	Parking Meter
York Street	Downtown	1	0.4029923	2.481437	Parking Meter
York Street	Downtown	1	0.4029923	2.481437	Parking Meter
Church Street	Downtown	1	0.4395389	2.275112	Parking Meter
Church Street	Downtown	1	0.4395389	2.275112	Parking Meter
Whalley Avenue	Westville	1	0.5515371	1.813115	Parking Meter
Tower Parkway	Downtown	1	0.5594571	1.787447	Parking Meter
Webster Street	Dixwell	1	0.5700412	1.754259	Parking Meter
Wall Street	Downtown	1	0.6197135	1.613649	Parking Meter

street_name	neighborhood	n_issues	street_length	issues_per_mile	request_type
Temple Street	Downtown	1	0.6225582	1.606275	Parking Meter
State Street	Downtown	1	0.6486321	1.541706	Parking Meter
Chapel Street	Wooster Square/Mill River	1	1.0136879	0.986497	Parking Meter
Eastern Street	Downtown	1	NA	NA	Parking Meter
Sherman Avenue	Edgewood	1	NA	NA	Parking Meter

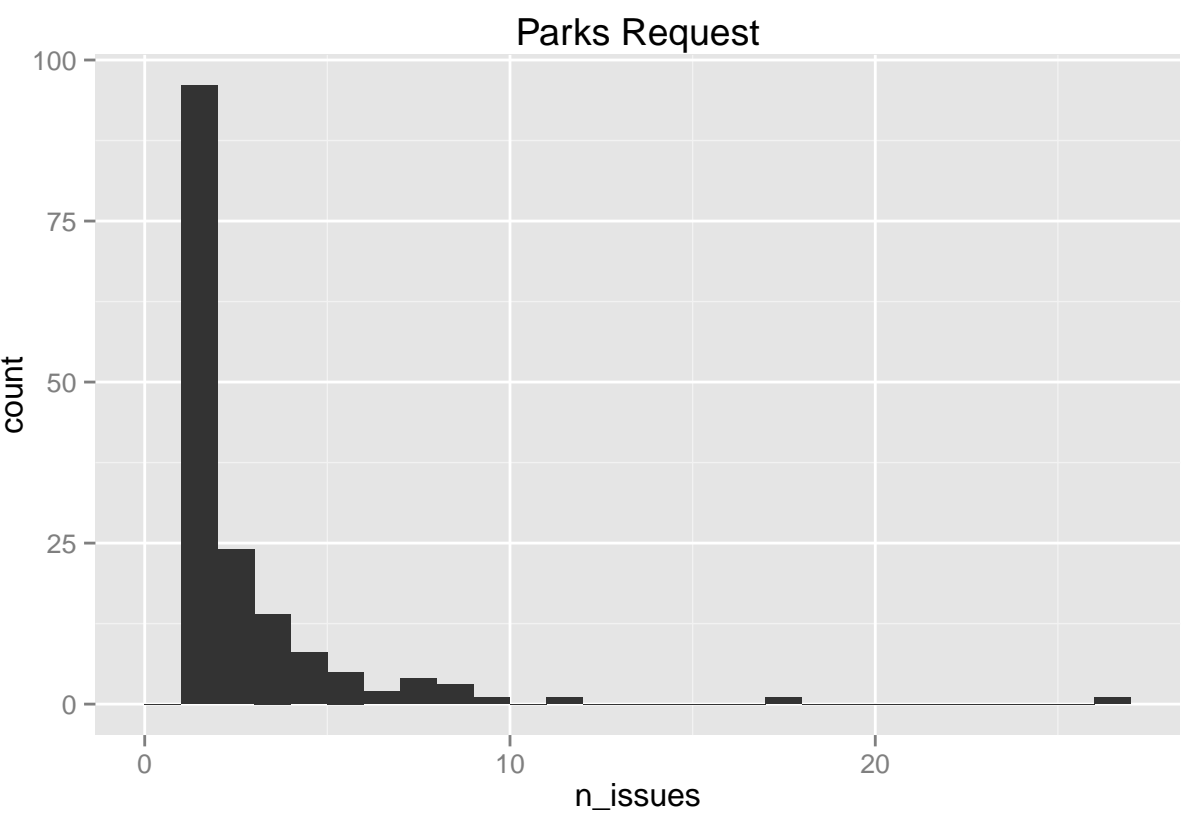


street_name	neighborhood	n_issues	street_length	issues_per_mile	request_type
Mansfield Street	Downtown	1	0.0006412	1559.6191838	Parking Violation/Abandoned Auto
King Place	Hill	14	0.0695949	201.1642952	Parking Violation/Abandoned Auto
Court Street	Wooster Square/Mill River	18	0.0963123	186.8920664	Parking Violation/Abandoned Auto
Academy Street	Wooster Square/Mill River	5	0.0387836	128.9205811	Parking Violation/Abandoned Auto
Truman Street	Hill	21	0.2601054	80.7364934	Parking Violation/Abandoned Auto
Mansfield Street	Dixwell	8	0.1081169	73.9939713	Parking Violation/Abandoned Auto
Woodland Street	Dixwell	7	0.1331103	52.5879797	Parking Violation/Abandoned Auto
Russell Street	Annex	3	0.0595369	50.3888882	Parking Violation/Abandoned Auto
Lincoln Street	East Rock	2	0.0429930	46.5191950	Parking Violation/Abandoned Auto
Bradley Street	Downtown	14	0.3305096	42.3588334	Parking Violation/Abandoned Auto
Olive Street	Wooster Square/Mill River	1	0.0236420	42.2976744	Parking Violation/Abandoned Auto
James Street	Wooster Square/Mill River	1	0.0243232	41.1129753	Parking Violation/Abandoned Auto
Prospect Avenue	Annex	2	0.0517134	38.6746893	Parking Violation/Abandoned Auto
Howe Street	Downtown	2	0.0571212	35.0132928	Parking Violation/Abandoned Auto
Eld Street	Downtown	6	0.1776704	33.7704019	Parking Violation/Abandoned Auto
Autumn Street	Prospect Hill	4	0.1244107	32.1515854	Parking Violation/Abandoned Auto
Chestnut Street	Wooster Square/Mill River	2	0.0645434	30.9868935	Parking Violation/Abandoned Auto
Winchester Avenue	Dixwell	6	0.2075273	28.9118534	Parking Violation/Abandoned Auto
Lynwood Place	Downtown	2	0.0741889	26.9582061	Parking Violation/Abandoned Auto
Wooster Place	Wooster Square/Mill River	1	0.0389794	25.6545574	Parking Violation/Abandoned Auto
Davis Street	Amity	3	0.1265928	23.6980280	Parking Violation/Abandoned Auto
Rock Hill Road	Fair Haven Heights	2	0.0901047	22.1963972	Parking Violation/Abandoned Auto
Orange Street	East Rock	17	0.7671879	22.1588480	Parking Violation/Abandoned Auto
Lyon Street	Wooster Square/Mill River	4	0.1832697	21.8257542	Parking Violation/Abandoned Auto
Nash Street	East Rock	5	0.2373071	21.0697441	Parking Violation/Abandoned Auto
West Prospect Street	Amity	1	0.0511811	19.5384717	Parking Violation/Abandoned Auto
Runo Terrace	Fair Haven Heights	1	0.0535262	18.6824482	Parking Violation/Abandoned Auto
Garden Street	Dwight	1	0.0539010	18.5525285	Parking Violation/Abandoned Auto
Wooster Street	Wooster Square/Mill River	9	0.4859004	18.5223148	Parking Violation/Abandoned Auto
Quinnipiac Avenue	Annex	4	0.2533323	15.7895411	Parking Violation/Abandoned Auto

street_name	neighborhood	n_issues	street_length	issues_per_mile	request_type
Blake Street	Beaver Hills	4	0.2650407	15.0920209	Parking Violation/Abandoned Auto
Pearl Street	East Rock	4	0.2708955	14.7658405	Parking Violation/Abandoned Auto
Clover Place	Hill	2	0.1354510	14.7654889	Parking Violation/Abandoned Auto
Orange Street	Downtown	8	0.5766699	13.8727552	Parking Violation/Abandoned Auto
Stone Street	West Rock	1	0.0731121	13.6776206	Parking Violation/Abandoned Auto
Anthony Street	Amity	2	0.1532072	13.0542180	Parking Violation/Abandoned Auto
Humphrey Street	East Rock	7	0.5382259	13.0056920	Parking Violation/Abandoned Auto
Marlin Drive	Westville	1	0.0798312	12.5264235	Parking Violation/Abandoned Auto
Clark Street	East Rock	3	0.2535524	11.8318726	Parking Violation/Abandoned Auto
George Street	Downtown	10	0.8539665	11.7100618	Parking Violation/Abandoned Auto
Nicoll Street	East Rock	4	0.3493867	11.4486342	Parking Violation/Abandoned Auto
South Water Street	Hill	3	0.2730207	10.9881785	Parking Violation/Abandoned Auto
Hine Place	East Rock	1	0.0946126	10.5694141	Parking Violation/Abandoned Auto
Court Street	Wooster Square/Mill River	1	0.0963123	10.3828926	Parking Violation/Abandoned Auto
Mechanic Street	East Rock	2	0.1973588	10.1338270	Parking Violation/Abandoned Auto
Saint John Street	Wooster Square/Mill River	3	0.2985548	10.0484072	Parking Violation/Abandoned Auto
Winchester Avenue	Prospect Hill	2	0.2070795	9.6581286	Parking Violation/Abandoned Auto
Willow Street	East Rock	10	1.0397909	9.6173182	Parking Violation/Abandoned Auto
Goffe Terrace	Beaver Hills	6	0.6295469	9.5306637	Parking Violation/Abandoned Auto
College Street	Downtown	4	0.4274058	9.3587873	Parking Violation/Abandoned Auto
Mansfield Street	Dixwell	1	0.1081169	9.2492464	Parking Violation/Abandoned Auto
Mansfield Street	Dixwell	1	0.1081169	9.2492464	Parking Violation/Abandoned Auto
Richmond Avenue	Westville	1	0.1094124	9.1397321	Parking Violation/Abandoned Auto
Cedar Hill Avenue	East Rock	1	0.1098873	9.1002365	Parking Violation/Abandoned Auto
University Place	Dwight	1	0.1104890	9.0506785	Parking Violation/Abandoned Auto
Rosewood Avenue	Fair Haven Heights	1	0.1120488	8.9246829	Parking Violation/Abandoned Auto
Welton Street	East Rock	1	0.1136363	8.8000023	Parking Violation/Abandoned Auto
York Street	Hill	1	0.1138096	8.7866085	Parking Violation/Abandoned Auto
Sherland Avenue	Fair Haven Heights	1	0.1156844	8.6442065	Parking Violation/Abandoned Auto
Woodward Avenue	East Shore	5	0.5838340	8.5640785	Parking Violation/Abandoned Auto
Edgewood Avenue	Downtown	1	0.1173954	8.5182231	Parking Violation/Abandoned Auto
Sheldon Terrace	Prospect Hill	1	0.1184801	8.4402347	Parking Violation/Abandoned Auto
Central Avenue	Westville	4	0.4902698	8.1587732	Parking Violation/Abandoned Auto
Davis Street	Amity	1	0.1265928	7.8993427	Parking Violation/Abandoned Auto
Linden Street	East Rock	4	0.5086579	7.8638322	Parking Violation/Abandoned Auto
Marvel Road	Westville	1	0.1276762	7.8323129	Parking Violation/Abandoned Auto
Saint Ronan Street	Prospect Hill	2	0.2629210	7.6068491	Parking Violation/Abandoned Auto
Edgewood Avenue	Edgewood	12	1.5831569	7.5797922	Parking Violation/Abandoned Auto
Trumbull Street	Downtown	4	0.5370371	7.4482750	Parking Violation/Abandoned Auto
West Rock Avenue	Westville	3	0.4035379	7.4342460	Parking Violation/Abandoned Auto
Fowler Street	Amity	2	0.2711998	7.3746358	Parking Violation/Abandoned Auto
Barnett Street	Westville	1	0.1385054	7.2199347	Parking Violation/Abandoned Auto
Oakley Street	Annex	1	0.1421289	7.0358664	Parking Violation/Abandoned Auto
Lenox Street	Fair Haven Heights	3	0.4395843	6.8246294	Parking Violation/Abandoned Auto
Bishop Street	East Rock	4	0.5907038	6.7715837	Parking Violation/Abandoned Auto
Canner Street	East Rock	4	0.6225430	6.4252585	Parking Violation/Abandoned Auto
Fountain Terrace	Westville	1	0.1580052	6.3289069	Parking Violation/Abandoned Auto
Tilton Street	Dixwell	1	0.1608027	6.2187994	Parking Violation/Abandoned Auto
Hemingway Place	Quinnipiac	1	0.1631046	6.1310350	Parking Violation/Abandoned Auto
Wallace Street	Wooster Square/Mill River	1	0.1633061	6.1234712	Parking Violation/Abandoned Auto
Lincoln Street	Downtown	1	0.1644848	6.0795878	Parking Violation/Abandoned Auto
Livingston Street	East Rock	3	0.5061122	5.9275393	Parking Violation/Abandoned Auto
Whitney Avenue	Downtown	1	0.1703607	5.8698968	Parking Violation/Abandoned Auto
Whitney Avenue	Downtown	1	0.1703607	5.8698968	Parking Violation/Abandoned Auto
Townsend Avenue	Annex	2	0.3407540	5.8693360	Parking Violation/Abandoned Auto
Peat Meadow Road	Annex	2	0.3410343	5.8645132	Parking Violation/Abandoned Auto
Daggett Street	Hill	1	0.1712316	5.8400436	Parking Violation/Abandoned Auto
State Street	Wooster Square/Mill River	2	0.3524380	5.6747574	Parking Violation/Abandoned Auto
Cold Spring Street	East Rock	2	0.3557521	5.6218922	Parking Violation/Abandoned Auto
Chapel Street	Downtown	6	1.0692090	5.6116250	Parking Violation/Abandoned Auto
Foster Street	East Rock	2	0.3627332	5.5136945	Parking Violation/Abandoned Auto
Winthrop Avenue	Edgewood	1	0.1845038	5.4199419	Parking Violation/Abandoned Auto
Winchester Avenue	Newhallville	1	0.1883980	5.3079117	Parking Violation/Abandoned Auto
Whitney Avenue	East Rock	2	0.3779844	5.2912233	Parking Violation/Abandoned Auto

street_name	neighborhood	n_issues	street_length	issues_per_mile	request_type
York Street	Downtown	2	0.4029923	4.9628745	Parking Violation/Abandoned Auto
Frank Street	Hill	2	0.4057516	4.9291245	Parking Violation/Abandoned Auto
Valley Street	West Rock	1	0.2039795	4.9024528	Parking Violation/Abandoned Auto
Parkside Drive	Amity	1	0.2059510	4.8555228	Parking Violation/Abandoned Auto
Parkside Drive	Amity	1	0.2059510	4.8555228	Parking Violation/Abandoned Auto
Winchester Avenue	Dixwell	1	0.2075273	4.8186422	Parking Violation/Abandoned Auto
Alden Avenue	Westville	2	0.4243344	4.7132642	Parking Violation/Abandoned Auto
Maple Street	Edgewood	3	0.6464157	4.6409766	Parking Violation/Abandoned Auto
State Street	Downtown	3	0.6486321	4.6251180	Parking Violation/Abandoned Auto
Edwards Street	East Rock	3	0.6522110	4.5997382	Parking Violation/Abandoned Auto
Church Street	Downtown	2	0.4395389	4.5502233	Parking Violation/Abandoned Auto
Englewood Drive	Westville	1	0.2216909	4.5107842	Parking Violation/Abandoned Auto
County Street	Dixwell	1	0.2289977	4.3668554	Parking Violation/Abandoned Auto
Anita Street	Beaver Hills	1	0.2326573	4.2981668	Parking Violation/Abandoned Auto
William Street	Wooster Square/Mill River	1	0.2332586	4.2870879	Parking Violation/Abandoned Auto
1st Street	Hill	1	0.2346230	4.2621573	Parking Violation/Abandoned Auto
South Frontage Road	Hill	3	0.7092947	4.2295534	Parking Violation/Abandoned Auto
Lancraft Street	Annex	1	0.2463691	4.0589501	Parking Violation/Abandoned Auto
Chester Street	Annex	1	0.2551335	3.9195165	Parking Violation/Abandoned Auto
George Street	Dwight	1	0.2555403	3.9132773	Parking Violation/Abandoned Auto
Winthrop Avenue	Hill	1	0.2556894	3.9109949	Parking Violation/Abandoned Auto
Newhall Street	Newhallville	1	0.2573993	3.8850143	Parking Violation/Abandoned Auto
Audubon Street	Downtown	1	0.2578558	3.8781371	Parking Violation/Abandoned Auto
Truman Street	Hill	1	0.2601054	3.8445949	Parking Violation/Abandoned Auto
Russell Street	Fair Haven Heights	4	1.0493334	3.8119439	Parking Violation/Abandoned Auto
Willard Street	Westville	2	0.5263154	3.8000027	Parking Violation/Abandoned Auto
Pond Street	Newhallville	1	0.2664687	3.7527860	Parking Violation/Abandoned Auto
Summit Street	Fair Haven Heights	1	0.2704750	3.6972000	Parking Violation/Abandoned Auto
Adeline Street	Hill	1	0.2741505	3.6476313	Parking Violation/Abandoned Auto
Knollwood Drive	Westville	1	0.2937009	3.4048246	Parking Violation/Abandoned Auto
Chapel Street	Edgewood	2	0.5999659	3.3335229	Parking Violation/Abandoned Auto
East Street	Wooster Square/Mill River	1	0.3109830	3.2156098	Parking Violation/Abandoned Auto
Temple Street	Downtown	2	0.6225582	3.2125510	Parking Violation/Abandoned Auto
Greene Street	Wooster Square/Mill River	1	0.3138814	3.1859167	Parking Violation/Abandoned Auto
Hemlock Road	Westville	1	0.3148510	3.1761054	Parking Violation/Abandoned Auto
Bellevue Road	Beaver Hills	1	0.3176761	3.1478602	Parking Violation/Abandoned Auto
Avon Street	East Rock	1	0.3236677	3.0895883	Parking Violation/Abandoned Auto
Sherman Avenue	Dixwell	1	0.3360421	2.9758180	Parking Violation/Abandoned Auto
Court Street	Downtown	1	0.3482619	2.8714022	Parking Violation/Abandoned Auto
Cedar Street	Hill	1	0.3605580	2.7734790	Parking Violation/Abandoned Auto
Eastern Street	Fair Haven Heights	1	0.3622149	2.7607922	Parking Violation/Abandoned Auto
Cliff Street	Prospect Hill	1	0.3634294	2.7515658	Parking Violation/Abandoned Auto
Prospect Street	Prospect Hill	1	0.3842830	2.6022488	Parking Violation/Abandoned Auto
Putnam Street	Hill	1	0.4254057	2.3506974	Parking Violation/Abandoned Auto
Putnam Street	Hill	1	0.4254057	2.3506974	Parking Violation/Abandoned Auto
Woodward Avenue	Annex	1	0.4303357	2.3237670	Parking Violation/Abandoned Auto
Upson Terrace	East Shore	1	0.4403664	2.2708363	Parking Violation/Abandoned Auto
Springside Avenue	West Rock	1	0.4417680	2.2636315	Parking Violation/Abandoned Auto
Whalley Avenue	Beaver Hills	1	0.4593522	2.1769790	Parking Violation/Abandoned Auto
Edgewood Avenue	Westville	2	0.9198778	2.1742017	Parking Violation/Abandoned Auto
Quinnipiac Avenue	Quinnipiac	3	1.3831448	2.1689702	Parking Violation/Abandoned Auto
Fulton Street	Annex	1	0.4629776	2.1599319	Parking Violation/Abandoned Auto
Gilbert Avenue	West River	1	0.4632152	2.1588239	Parking Violation/Abandoned Auto
Hall Street	East Shore	1	0.4851018	2.0614229	Parking Violation/Abandoned Auto
Chapel Street	Westville	2	1.0007034	1.9985941	Parking Violation/Abandoned Auto
Sea Street	Hill	1	0.5185995	1.9282704	Parking Violation/Abandoned Auto
Yale Avenue	Westville	1	0.5402933	1.8508465	Parking Violation/Abandoned Auto
Whalley Avenue	Westville	1	0.5515371	1.8131146	Parking Violation/Abandoned Auto
Quinnipiac Avenue	Fair Haven Heights	1	0.5547728	1.8025398	Parking Violation/Abandoned Auto
Chapel Street	Dwight	1	0.5592869	1.7879911	Parking Violation/Abandoned Auto
Davenport Avenue	Hill	1	0.5847153	1.7102340	Parking Violation/Abandoned Auto
Judwin Avenue	Westville	1	0.5927162	1.6871480	Parking Violation/Abandoned Auto
Lexington Avenue	Fair Haven Heights	1	0.5997140	1.6674616	Parking Violation/Abandoned Auto
Fountain Street	Westville	2	1.2172971	1.6429842	Parking Violation/Abandoned Auto

street_name	neighborhood	n_issues	street_length	issues_per_mile	request_type
Grove Street	Downtown	1	0.6299576	1.5874084	Parking Violation/Abandoned Auto
East Grand Avenue	Fair Haven Heights	1	0.6438653	1.5531198	Parking Violation/Abandoned Auto
Fort Hale Road	East Shore	1	0.7290797	1.3715921	Parking Violation/Abandoned Auto
Chatham Street	Fair Haven	1	0.7696219	1.2993393	Parking Violation/Abandoned Auto
Elm Street	Downtown	1	0.8568449	1.1670723	Parking Violation/Abandoned Auto
Crown Street	Downtown	1	0.8791276	1.1374913	Parking Violation/Abandoned Auto
Chapel Street	Fair Haven	1	0.8931023	1.1196926	Parking Violation/Abandoned Auto
Whalley Avenue	Amity	1	0.9397124	1.0641554	Parking Violation/Abandoned Auto
Chapel Street	Wooster Square/Mill River	1	1.0136879	0.9864970	Parking Violation/Abandoned Auto
Chapel Street	Downtown	1	1.0692090	0.9352708	Parking Violation/Abandoned Auto
Lombard Street	Fair Haven	1	1.1650639	0.8583220	Parking Violation/Abandoned Auto
Grand Avenue	Fair Haven	1	1.3560422	0.7374402	Parking Violation/Abandoned Auto
Grand Avenue	Fair Haven	1	1.3560422	0.7374402	Parking Violation/Abandoned Auto
Forbes Avenue		1	NA	NA	Parking Violation/Abandoned Auto
Front Street	Quinnipiac	1	NA	NA	Parking Violation/Abandoned Auto
Goffe Street	Beaver Hills	3	NA	NA	Parking Violation/Abandoned Auto
Prospect Avenue	East Shore	2	NA	NA	Parking Violation/Abandoned Auto
Rock Creek Road	Hill	1	NA	NA	Parking Violation/Abandoned Auto



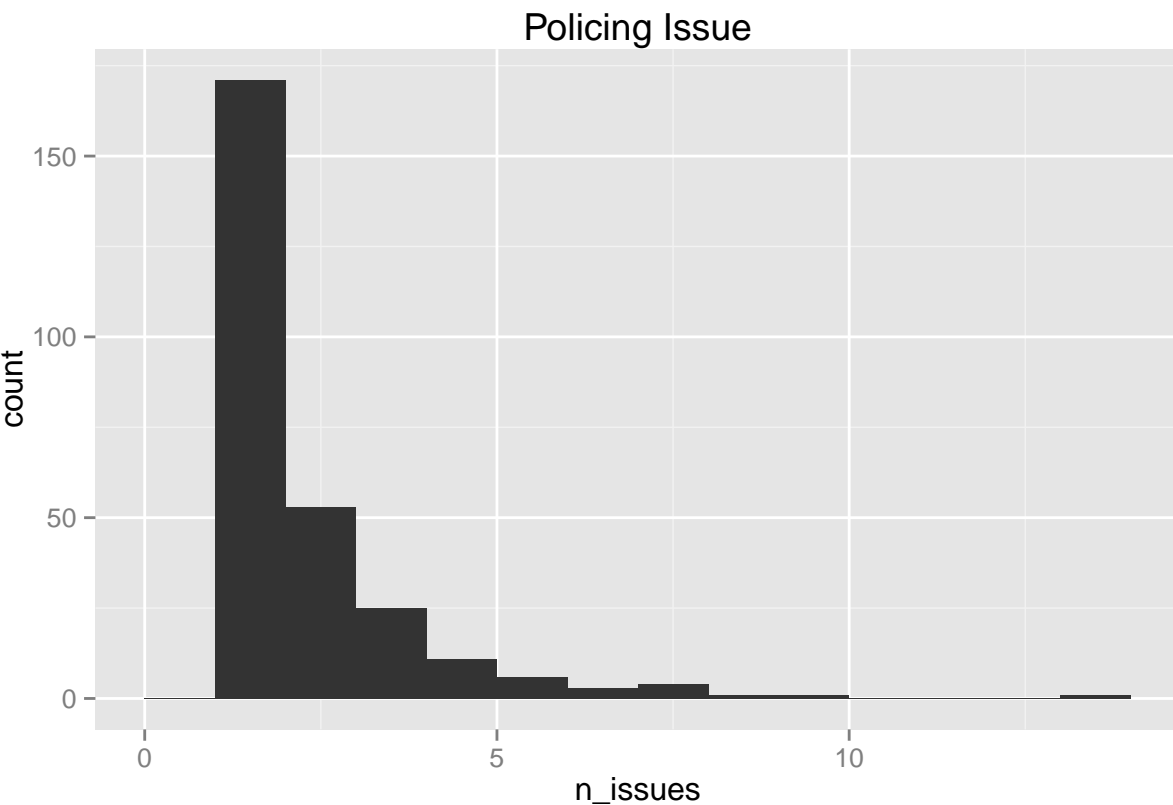
street_name	neighborhood	n_issues	street_length	issues_per_mile	request_type
Hallock Avenue	Long Wharf	7	0.0344343	203.2859209	Parks Request
Wooster Place	Wooster Square/Mill River	4	0.0389794	102.6182297	Parks Request
Academy Street	Wooster Square/Mill River	3	0.0387836	77.3523487	Parks Request
Lewis Street	Fair Haven	2	0.0293926	68.0442693	Parks Request
Union Street	Downtown	7	0.1261527	55.4883074	Parks Request
Stone Street	West Rock	3	0.0731121	41.0328617	Parks Request
Platt Street	Dwight	3	0.0771797	38.8703435	Parks Request
Lewis Street	Fair Haven	1	0.0293926	34.0221347	Parks Request
Fitch Street	Westville	3	0.1139112	26.3363059	Parks Request
West Park Avenue	Edgewood	7	0.2679796	26.1213941	Parks Request
Wooster Place	Wooster Square/Mill River	1	0.0389794	25.6545574	Parks Request
Bradley Street	Wooster Square/Mill River	1	0.0420887	23.7593646	Parks Request
Clifton Street	Quinnipiac	1	0.0425857	23.4820467	Parks Request
Lincoln Street	East Rock	1	0.0429930	23.2595975	Parks Request
Hine Place	East Rock	2	0.0946126	21.1388282	Parks Request
Marin Road	East Shore	1	0.0482321	20.7330629	Parks Request
Front Street	Fair Haven	17	0.8335743	20.3941029	Parks Request

street_name	neighborhood	n_issues	street_length	issues_per_mile	request_type
Jefferson Street	Wooster Square/Mill River	1	0.0527551	18.9555283	Parks Request
Whalley Avenue	Edgewood	11	0.5833796	18.8556470	Parks Request
View Street	East Rock	2	0.1120052	17.8563142	Parks Request
Fournier Street	Beaver Hills	3	0.1696728	17.6810847	Parks Request
Edgewood Avenue	Edgewood	26	1.5831569	16.4228832	Parks Request
Woodward Avenue	East Shore	9	0.5838340	15.4153413	Parks Request
Mechanic Street	East Rock	3	0.1973588	15.2007405	Parks Request
Ellsworth Avenue	Edgewood	4	0.2692809	14.8543749	Parks Request
Yale Avenue	Westville	8	0.5402933	14.8067718	Parks Request
Clinton Avenue	Fair Haven	4	0.2820954	14.1795978	Parks Request
Cold Spring Street	East Rock	5	0.3557521	14.0547304	Parks Request
Ellsworth Avenue	West River	1	0.0715905	13.9683271	Parks Request
Chapel Street	Edgewood	8	0.5999659	13.3340918	Parks Request
Fiore Street	Quinnipiac	1	0.0896859	11.1500213	Parks Request
Lyon Street	Wooster Square/Mill River	2	0.1832697	10.9128771	Parks Request
James Street	Fair Haven	4	0.3708896	10.7848817	Parks Request
Fournier Street	Newhallville	1	0.1000247	9.9975345	Parks Request
West Rock Avenue	Westville	4	0.4035379	9.9123280	Parks Request
Colony Road	Beaver Hills	3	0.3082192	9.7333322	Parks Request
East Street	Wooster Square/Mill River	3	0.3109830	9.6468293	Parks Request
Temple Street	Downtown	6	0.6225582	9.6376530	Parks Request
College Street	Downtown	4	0.4274058	9.3587873	Parks Request
Church Street	Downtown	4	0.4395389	9.1004467	Parks Request
Cedar Hill Avenue	East Rock	1	0.1098873	9.1002365	Parks Request
Mountain Road	Amity	2	0.2216511	9.0231893	Parks Request
Townsend Avenue	East Shore	8	0.9019680	8.8694941	Parks Request
Fitch Street	Westville	1	0.1139112	8.7787686	Parks Request
Orange Street	Downtown	5	0.5766699	8.6704720	Parks Request
Stanley Street	Edgewood	2	0.2378528	8.4085630	Parks Request
Lighthouse Road	East Shore	5	0.6076743	8.2280915	Parks Request
Rock Street	East Rock	2	0.2431253	8.2262112	Parks Request
Vista Terrace	Westville	1	0.1280661	7.8084654	Parks Request
Edgewood Avenue	Westville	7	0.9198778	7.6097061	Parks Request
Edgewood Avenue	Dwight	5	0.6831305	7.3192463	Parks Request
1st Avenue	Fair Haven Heights	1	0.1381223	7.2399590	Parks Request
Munson Street	Newhallville	2	0.3089743	6.4730293	Parks Request
Lakeview Terrace	Westville	1	0.1600388	6.2484843	Parks Request
Milton Street	Annex	1	0.1617583	6.1820647	Parks Request
Wallace Street	Wooster Square/Mill River	1	0.1633061	6.1234712	Parks Request
Beacon Avenue	Annex	1	0.1649036	6.0641489	Parks Request
Whitney Avenue	Downtown	1	0.1703607	5.8698968	Parks Request
East Pearl Street	Fair Haven	1	0.1705197	5.8644237	Parks Request
Mitchell Drive	East Rock	2	0.3423740	5.8415656	Parks Request
Hallock Avenue	Hill	1	0.1719505	5.8156260	Parks Request
Blake Street	West Rock	2	0.3511233	5.6960056	Parks Request
Tuttle Street	East Shore	1	0.1772491	5.6417768	Parks Request
Eld Street	Downtown	1	0.1776704	5.6284003	Parks Request
Chapel Street	Downtown	6	1.0692090	5.6116250	Parks Request
Cliff Street	Prospect Hill	2	0.3634294	5.5031315	Parks Request
Whalley Avenue	Westville	3	0.5515371	5.4393437	Parks Request
Orange Street	East Rock	4	0.7671879	5.2138466	Parks Request
Union Avenue	Hill	1	0.1949188	5.1303421	Parks Request
Olive Street	Downtown	1	0.1956954	5.1099821	Parks Request
Valley Street	West Rock	1	0.2039795	4.9024528	Parks Request
Winchester Avenue	Prospect Hill	1	0.2070795	4.8290643	Parks Request
Daniel Drive	Quinnipiac	1	0.2079802	4.8081500	Parks Request
Springside Avenue	West Rock	2	0.4417680	4.5272629	Parks Request
Hemingway Street	Fair Haven Heights	2	0.4424296	4.5204932	Parks Request
Humphrey Street	Wooster Square/Mill River	2	0.4534891	4.4102489	Parks Request
County Street	Dixwell	1	0.2289977	4.3668554	Parks Request
County Street	Dixwell	1	0.2289977	4.3668554	Parks Request
Emily Road	Quinnipiac	1	0.2318818	4.3125428	Parks Request
Irving Street	West River	1	0.2368298	4.2224418	Parks Request
Nash Street	East Rock	1	0.2373071	4.2139488	Parks Request



street_name	neighborhood	n_issues	street_length	issues_per_mile	request_type
Hall Street	East Shore	2	0.4851018	4.1228458	Parks Request
Ashmun Street	Dixwell	1	0.2479984	4.0322842	Parks Request
Livingston Street	East Rock	2	0.5061122	3.9516929	Parks Request
Clark Street	East Rock	1	0.2535524	3.9439575	Parks Request
Fair Street	Downtown	1	0.2555148	3.9136674	Parks Request
Crescent Street	Beaver Hills	3	0.7721049	3.8854823	Parks Request
Newhall Street	Newhallville	1	0.2573993	3.8850143	Parks Request
Clifton Street	Fair Haven Heights	3	0.7734665	3.8786426	Parks Request
Summit Street	Fair Haven Heights	1	0.2704750	3.6972000	Parks Request
Pearl Street	East Rock	1	0.2708955	3.6914601	Parks Request
South Water Street	Hill	1	0.2730207	3.6627262	Parks Request
Quinnipiac Avenue	Fair Haven Heights	2	0.5547728	3.6050796	Parks Request
Front Street	Fair Haven	3	0.8335743	3.5989593	Parks Request
East Ramsdell Street	Amity	1	0.2837564	3.5241492	Parks Request
Greene Street	Wooster Square/Mill River	1	0.3138814	3.1859167	Parks Request
Edgewood Avenue	Edgewood	5	1.5831569	3.1582468	Parks Request
East Rock Road	East Rock	1	0.3259498	3.0679572	Parks Request
Peat Meadow Road	Annex	1	0.3410343	2.9322566	Parks Request
Russell Street	Fair Haven Heights	3	1.0493334	2.8589580	Parks Request
State Street	Wooster Square/Mill River	1	0.3524380	2.8373787	Parks Request
Lawrence Street	East Rock	2	0.7099764	2.8169950	Parks Request
Goffe Street	Dixwell	2	0.7134917	2.8031161	Parks Request
Meadow View Road	East Shore	1	0.3738438	2.6749141	Parks Request
Whitney Avenue	East Rock	1	0.3779844	2.6456117	Parks Request
Blatchley Avenue	Fair Haven	1	0.3811083	2.6239262	Parks Request
Prospect Street	Prospect Hill	1	0.3842830	2.6022488	Parks Request
York Street	Downtown	1	0.4029923	2.4814372	Parks Request
Ellsworth Avenue	Beaver Hills	1	0.4252091	2.3517841	Parks Request
Forest Road	Westville	1	0.4252357	2.3516370	Parks Request
Elm Street	Downtown	2	0.8568449	2.3341447	Parks Request
Crown Street	Downtown	2	0.8791276	2.2749826	Parks Request
Lenox Street	Fair Haven Heights	1	0.4395843	2.2748765	Parks Request
Gilbert Avenue	West River	1	0.4632152	2.1588239	Parks Request
Cleveland Road	Westville	1	0.4858063	2.0584335	Parks Request
Wooster Street	Wooster Square/Mill River	1	0.4859004	2.0580350	Parks Request
Chapel Street	Westville	2	1.0007034	1.9985941	Parks Request
Sea Street	Hill	1	0.5185995	1.9282704	Parks Request
Cove Street	East Shore	1	0.5240122	1.9083524	Parks Request
Willard Street	Westville	1	0.5263154	1.9000014	Parks Request
Yale Avenue	Westville	1	0.5402933	1.8508465	Parks Request
Rosette Street	Hill	1	0.5461249	1.8310829	Parks Request
Hazel Street	Newhallville	1	0.5753380	1.7381088	Parks Request
Whalley Avenue	Edgewood	1	0.5833796	1.7141497	Parks Request
Lexington Avenue	Fair Haven Heights	1	0.5997140	1.6674616	Parks Request
Long Wharf Drive	Long Wharf	2	1.2041590	1.6609102	Parks Request
Lighthouse Road	East Shore	1	0.6076743	1.6456183	Parks Request
Maple Street	Edgewood	1	0.6464157	1.5469922	Parks Request
River Street	Fair Haven	1	0.6485869	1.5418134	Parks Request
State Street	Downtown	1	0.6486321	1.5417060	Parks Request
Derby Avenue	West River	1	0.7036537	1.4211537	Parks Request
Derby Avenue	West River	1	0.7036537	1.4211537	Parks Request
South Frontage Road	Hill	1	0.7092947	1.4098511	Parks Request
Orange Street	East Rock	1	0.7671879	1.3034616	Parks Request
George Street	Downtown	1	0.8539665	1.1710062	Parks Request
Elm Street	Downtown	1	0.8568449	1.1670723	Parks Request
Chapel Street	Fair Haven	1	0.8931023	1.1196926	Parks Request
Townsend Avenue	East Shore	1	0.9019680	1.1086868	Parks Request
Edgewood Avenue	Westville	1	0.9198778	1.0871009	Parks Request
Sargent Drive	Long Wharf	1	0.9633777	1.0380145	Parks Request
Chapel Street	Wooster Square/Mill River	1	1.0136879	0.9864970	Parks Request
Chapel Street	Downtown	1	1.0692090	0.9352708	Parks Request
Peck Street	Fair Haven	1	1.0892966	0.9180236	Parks Request
Long Wharf Drive	Long Wharf	1	1.2041590	0.8304551	Parks Request
Grand Avenue	Fair Haven	1	1.3560422	0.7374402	Parks Request

street_name	neighborhood	n_issues	street_length	issues_per_mile	request_type
Quinnipiac Avenue	Quinnipiac	1	1.3831448	0.7229901	Parks Request
Wintergreen Avenue	West Rock	1	1.3965765	0.7160367	Parks Request
Edgewood Avenue	Edgewood	1	1.5831569	0.6316494	Parks Request
Edgewood Avenue	Edgewood	1	1.5831569	0.6316494	Parks Request
Cleveland Road	Annex	1	NA	NA	Parks Request
Cove Street	Downtown	1	NA	NA	Parks Request
Crescent Street	Newhallville	3	NA	NA	Parks Request
Elizabeth Street	Beaver Hills	1	NA	NA	Parks Request
Haven Street	Newhallville	1	NA	NA	Parks Request
North Frontage Road	West River	1	NA	NA	Parks Request
Norton Parkway	Dixwell	1	NA	NA	Parks Request
Peck Street	Downtown	1	NA	NA	Parks Request
West Park Avenue	Westville	1	NA	NA	Parks Request
Woodward Avenue		1	NA	NA	Parks Request
Yale Avenue	Edgewood	2	NA	NA	Parks Request



street_name	neighborhood	n_issues	street_length	issues_per_mile	request_type
Mansfield Street	Downtown	1	0.0006412	1559.6191838	Policing Issue
Cherry Ann Street	Newhallville	2	0.0050746	394.1209287	Policing Issue
East Grand Avenue	Quinnipiac	1	0.0076975	129.9126074	Policing Issue
Wooster Place	Wooster Square/Mill River	4	0.0389794	102.6182297	Policing Issue
Olive Street	Wooster Square/Mill River	2	0.0236420	84.5953489	Policing Issue
Pardee Place	Amity	1	0.0156728	63.8048027	Policing Issue
Court Street	Wooster Square/Mill River	6	0.0963123	62.2973555	Policing Issue
Academy Street	Wooster Square/Mill River	2	0.0387836	51.5682325	Policing Issue
Academy Street	Wooster Square/Mill River	2	0.0387836	51.5682325	Policing Issue
Clifton Street	Quinnipiac	2	0.0425857	46.9640935	Policing Issue
Cedar Street	Long Wharf	1	0.0269238	37.1418374	Policing Issue
Academy Street	Wooster Square/Mill River	1	0.0387836	25.7841162	Policing Issue
Meadow Street	Hill	1	0.0400469	24.9707306	Policing Issue
Elliot Street	Hill	3	0.1242936	24.1364082	Policing Issue
State Street	East Rock	7	0.3186086	21.9705293	Policing Issue
Pearl Street	Downtown	1	0.0473597	21.1149878	Policing Issue
Court Street	Wooster Square/Mill River	2	0.0963123	20.7657852	Policing Issue
Court Street	Wooster Square/Mill River	2	0.0963123	20.7657852	Policing Issue
Compton Street	Dixwell	2	0.0967958	20.6620473	Policing Issue
Prospect Avenue	Annex	1	0.0517134	19.3373446	Policing Issue

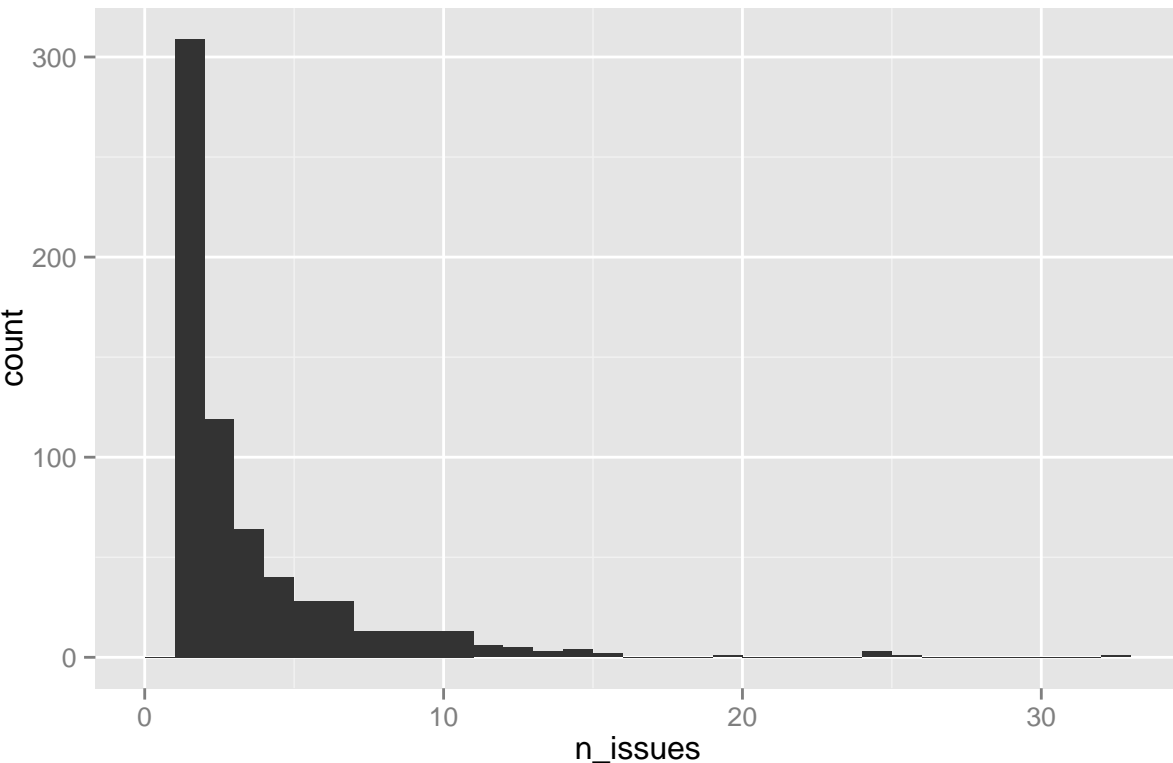
street_name	neighborhood	n_issues	street_length	issues_per_mile	request_type
Garden Street	Dwight	1	0.0539010	18.5525285	Policing Issue
Milton Street	Annex	3	0.1617583	18.5461940	Policing Issue
Eden Street	East Shore	2	0.1097586	18.2218022	Policing Issue
Rosewood Avenue	Fair Haven Heights	2	0.1120488	17.8493657	Policing Issue
Hallock Avenue	Hill	3	0.1719505	17.4468779	Policing Issue
Tour Avenue	Westville	1	0.0615012	16.2598449	Policing Issue
Union Street	Downtown	2	0.1261527	15.8538021	Policing Issue
Union Street	Downtown	2	0.1261527	15.8538021	Policing Issue
Poplar Street	Fair Haven	5	0.3208611	15.5830683	Policing Issue
Chestnut Street	Wooster Square/Mill River	1	0.0645434	15.4934467	Policing Issue
Chestnut Street	Wooster Square/Mill River	1	0.0645434	15.4934467	Policing Issue
Salem Street	Hill	1	0.0664864	15.0406689	Policing Issue
Blake Street	Westville	2	0.1393396	14.3534166	Policing Issue
Ellsworth Avenue	West River	1	0.0715905	13.9683271	Policing Issue
Winthrop Avenue	West River	2	0.1448926	13.8033304	Policing Issue
North Bank Street	East Rock	1	0.0727503	13.7456483	Policing Issue
Stone Street	West Rock	1	0.0731121	13.6776206	Policing Issue
Prospect Street	Downtown	3	0.2393937	12.5316575	Policing Issue
Wallace Street	Wooster Square/Mill River	2	0.1633061	12.2469424	Policing Issue
Bright Street	Fair Haven	1	0.0828362	12.0720112	Policing Issue
Downing Street	Fair Haven	2	0.1697196	11.7841445	Policing Issue
East Pearl Street	Fair Haven	2	0.1705197	11.7288474	Policing Issue
Lexington Avenue	Fair Haven Heights	7	0.5997140	11.6722313	Policing Issue
Church Street	Downtown	5	0.4395389	11.3755583	Policing Issue
6th Street	Long Wharf	1	0.0893230	11.1953251	Policing Issue
Ellsworth Avenue	Edgewood	3	0.2692809	11.1407811	Policing Issue
Clinton Avenue	Fair Haven	3	0.2820954	10.6346984	Policing Issue
Leila Street	Fair Haven Heights	1	0.0953874	10.4835662	Policing Issue
Oak Ridge Drive	Quinnipiac	1	0.0960753	10.4085066	Policing Issue
Whalley Avenue	Edgewood	6	0.5833796	10.2848983	Policing Issue
College Street	Hill	1	0.0974500	10.2616725	Policing Issue
Union Avenue	Hill	2	0.1949188	10.2606841	Policing Issue
Mechanic Street	East Rock	2	0.1973588	10.1338270	Policing Issue
Phillip Street	Westville	1	0.1009346	9.9074029	Policing Issue
Front Street	Fair Haven	8	0.8335743	9.5972249	Policing Issue
Center Street	Downtown	1	0.1046627	9.5545017	Policing Issue
Fox Street	Fair Haven	1	0.1067534	9.3673870	Policing Issue
Richmond Avenue	Westville	1	0.1094124	9.1397321	Policing Issue
Cedar Hill Avenue	East Rock	1	0.1098873	9.1002365	Policing Issue
Greenwich Avenue	Hill	2	0.2219064	9.0128110	Policing Issue
Quinnipiac Avenue	Fair Haven Heights	5	0.5547728	9.0126991	Policing Issue
Palmieri Avenue	Quinnipiac	1	0.1117958	8.9448791	Policing Issue
Limerick Street	Fair Haven	1	0.1117970	8.9447820	Policing Issue
Fitch Street	Westville	1	0.1139112	8.7787686	Policing Issue
Nicoll Street	East Rock	3	0.3493867	8.5864756	Policing Issue
Chapel Street	Downtown	9	1.0692090	8.4174375	Policing Issue
Arden Street	East Shore	1	0.1206380	8.2892615	Policing Issue
Eastern Street	Fair Haven Heights	3	0.3622149	8.2823766	Policing Issue
Edgewood Avenue	Edgewood	13	1.5831569	8.2114416	Policing Issue
Union Street	Downtown	1	0.1261527	7.9269011	Policing Issue
Davis Street	Amity	1	0.1265928	7.8993427	Policing Issue
Carmel Street	Beaver Hills	1	0.1279147	7.8177111	Policing Issue
Farren Avenue	Annex	1	0.1280419	7.8099446	Policing Issue
Newhall Street	Newhallville	2	0.2573993	7.7700287	Policing Issue
Clifton Street	Fair Haven Heights	6	0.7734665	7.7572853	Policing Issue
State Street	Downtown	5	0.6486321	7.7085301	Policing Issue
Kensington Street	Dwight	1	0.1297747	7.7056615	Policing Issue
Hard Street	West Rock	1	0.1307072	7.6506898	Policing Issue
Trumbull Street	Downtown	4	0.5370371	7.4482750	Policing Issue
Clover Place	Hill	1	0.1354510	7.3827445	Policing Issue
South Water Street	Hill	2	0.2730207	7.3254523	Policing Issue
1st Avenue	Fair Haven Heights	1	0.1381223	7.2399590	Policing Issue
Barnett Street	Westville	1	0.1385054	7.2199347	Policing Issue
Barnett Street	Westville	1	0.1385054	7.2199347	Policing Issue

street_name	neighborhood	n_issues	street_length	issues_per_mile	request_type
Quinnipiac Avenue	Fair Haven Heights	4	0.5547728	7.2101593	Policing Issue
Hyde Street	East Shore	1	0.1399378	7.1460343	Policing Issue
Hyde Street	East Shore	1	0.1399378	7.1460343	Policing Issue
College Street	Downtown	3	0.4274058	7.0190904	Policing Issue
Orange Street	Downtown	4	0.5766699	6.9363776	Policing Issue
Dean Street	East Shore	2	0.2898090	6.9010963	Policing Issue
Church Street	Downtown	3	0.4395389	6.8253350	Policing Issue
Bishop Street	East Rock	4	0.5907038	6.7715837	Policing Issue
Chapel Street	Edgewood	4	0.5999659	6.6670459	Policing Issue
Chapel Street	Downtown	7	1.0692090	6.5468958	Policing Issue
Anthony Street	Amity	1	0.1532072	6.5271090	Policing Issue
Temple Street	Downtown	4	0.6225582	6.4251020	Policing Issue
Hubinger Street	Edgewood	1	0.1560082	6.4099175	Policing Issue
Hubinger Street	Edgewood	1	0.1560082	6.4099175	Policing Issue
Victory Drive	Amity	1	0.1596160	6.2650344	Policing Issue
Grand Avenue	Downtown	1	0.1613423	6.1980042	Policing Issue
Wooster Street	Wooster Square/Mill River	3	0.4859004	6.1741049	Policing Issue
Edwards Street	East Rock	4	0.6522110	6.1329842	Policing Issue
Laurel Road	Westville	1	0.1630568	6.1328327	Policing Issue
Concord Street	East Shore	3	0.4973774	6.0316368	Policing Issue
Hamilton Street	Wooster Square/Mill River	1	0.1671504	5.9826346	Policing Issue
Dwight Street	Dwight	2	0.3353290	5.9642919	Policing Issue
Livingston Street	East Rock	3	0.5061122	5.9275393	Policing Issue
Nicoll Street	East Rock	2	0.3493867	5.7243171	Policing Issue
Eld Street	Downtown	1	0.1776704	5.6284003	Policing Issue
High Street	Downtown	2	0.3592231	5.5675710	Policing Issue
Chapel Street	Dwight	3	0.5592869	5.3639732	Policing Issue
4th Street	Hill	1	0.1878715	5.3227859	Policing Issue
Howard Avenue	Hill	4	0.7518806	5.3199939	Policing Issue
Winchester Avenue	Newhallville	1	0.1883980	5.3079117	Policing Issue
Blatchley Avenue	Fair Haven	2	0.3811083	5.2478524	Policing Issue
Orange Street	East Rock	4	0.7671879	5.2138466	Policing Issue
Orange Street	Downtown	3	0.5766699	5.2022832	Policing Issue
Whalley Avenue	Edgewood	3	0.5833796	5.1424492	Policing Issue
Olive Street	Downtown	1	0.1956954	5.1099821	Policing Issue
Quinnipiac Avenue	Quinnipiac	7	1.3831448	5.0609305	Policing Issue
Lloyd Street	Fair Haven	1	0.2019659	4.9513300	Policing Issue
Valley Street	West Rock	1	0.2039795	4.9024528	Policing Issue
Wall Street	Downtown	3	0.6197135	4.8409467	Policing Issue
Howard Street	Fair Haven Heights	1	0.2066037	4.8401848	Policing Issue
Goffe Terrace	Beaver Hills	3	0.6295469	4.7653318	Policing Issue
Alden Avenue	Westville	2	0.4243344	4.7132642	Policing Issue
College Street	Downtown	2	0.4274058	4.6793936	Policing Issue
State Street	Downtown	3	0.6486321	4.6251180	Policing Issue
Church Street	Downtown	2	0.4395389	4.5502233	Policing Issue
Whitney Avenue	Prospect Hill	1	0.2216697	4.5112175	Policing Issue
Emily Road	Quinnipiac	1	0.2318818	4.3125428	Policing Issue
William Street	Wooster Square/Mill River	1	0.2332586	4.2870879	Policing Issue
Irving Street	West River	1	0.2368298	4.2224418	Policing Issue
Nash Street	East Rock	1	0.2373071	4.2139488	Policing Issue
Nash Street	East Rock	1	0.2373071	4.2139488	Policing Issue
Westwood Road	Westville	2	0.4833635	4.1376732	Policing Issue
Westwood Road	Westville	2	0.4833635	4.1376732	Policing Issue
Wooster Street	Wooster Square/Mill River	2	0.4859004	4.1160700	Policing Issue
Rock Street	East Rock	1	0.2431253	4.1131056	Policing Issue
Cottage Street	East Rock	2	0.4867059	4.1092577	Policing Issue
Mansfield Street	Prospect Hill	1	0.2473215	4.0433198	Policing Issue
Willis Street	Newhallville	1	0.2512949	3.9793884	Policing Issue
Chapel Street	Wooster Square/Mill River	4	1.0136879	3.9459878	Policing Issue
Parker Place	East Shore	1	0.2534893	3.9449391	Policing Issue
Clark Street	East Rock	1	0.2535524	3.9439575	Policing Issue
Linden Street	East Rock	2	0.5086579	3.9319161	Policing Issue
Chester Street	Annex	1	0.2551335	3.9195165	Policing Issue
Fair Street	Downtown	1	0.2555148	3.9136674	Policing Issue

street_name	neighborhood	n_issues	street_length	issues_per_mile	request_type
George Street	Dwight	1	0.2555403	3.9132773	Policing Issue
Audubon Street	Downtown	1	0.2578558	3.8781371	Policing Issue
Grand Avenue	Wooster Square/Mill River	3	0.7896551	3.7991268	Policing Issue
Blake Street	Beaver Hills	1	0.2650407	3.7730052	Policing Issue
Grafton Street	Fair Haven	2	0.5334183	3.7494026	Policing Issue
West Park Avenue	Edgewood	1	0.2679796	3.7316277	Policing Issue
Summit Street	Fair Haven Heights	1	0.2704750	3.6972000	Policing Issue
Summit Street	Fair Haven Heights	1	0.2704750	3.6972000	Policing Issue
South Water Street	Hill	1	0.2730207	3.6627262	Policing Issue
Whalley Avenue	Westville	2	0.5515371	3.6262291	Policing Issue
Quinnipiac Avenue	Quinnipiac	5	1.3831448	3.6149504	Policing Issue
Front Street	Fair Haven	3	0.8335743	3.5989593	Policing Issue
Dixwell Avenue	Newhallville	1	0.2788937	3.5855960	Policing Issue
Ferry Street	Fair Haven	2	0.5579110	3.5848009	Policing Issue
Ferry Street	Fair Haven	2	0.5579110	3.5848009	Policing Issue
Howe Street	Dwight	1	0.2791614	3.5821570	Policing Issue
Howe Street	Dwight	1	0.2791614	3.5821570	Policing Issue
Everit Street	East Rock	1	0.2798885	3.5728517	Policing Issue
Clinton Avenue	Fair Haven	1	0.2820954	3.5448995	Policing Issue
Woodbridge Avenue	Westville	1	0.2858210	3.4986929	Policing Issue
Whalley Avenue	Edgewood	2	0.5833796	3.4282994	Policing Issue
Lexington Avenue	Fair Haven Heights	2	0.5997140	3.3349232	Policing Issue
Lighthouse Road	East Shore	2	0.6076743	3.2912366	Policing Issue
Munson Street	Newhallville	1	0.3089743	3.2365146	Policing Issue
Lilac Street	Newhallville	1	0.3101706	3.2240319	Policing Issue
East Street	Wooster Square/Mill River	1	0.3109830	3.2156098	Policing Issue
East Street	Wooster Square/Mill River	1	0.3109830	3.2156098	Policing Issue
Greene Street	Wooster Square/Mill River	1	0.3138814	3.1859167	Policing Issue
Grove Street	Downtown	2	0.6299576	3.1748169	Policing Issue
Edgewood Avenue	Edgewood	5	1.5831569	3.1582468	Policing Issue
Poplar Street	Fair Haven	1	0.3208611	3.1166137	Policing Issue
Myron Street	East Shore	1	0.3229276	3.0966697	Policing Issue
Bradley Street	Downtown	1	0.3305096	3.0256310	Policing Issue
Winthrop Avenue	Beaver Hills	1	0.3315126	3.0164769	Policing Issue
Winthrop Avenue	Beaver Hills	1	0.3315126	3.0164769	Policing Issue
Dwight Street	Dwight	1	0.3353290	2.9821459	Policing Issue
Townsend Avenue	Annex	1	0.3407540	2.9346680	Policing Issue
Moreland Road	Beaver Hills	1	0.3408103	2.9341839	Policing Issue
Peat Meadow Road	Annex	1	0.3410343	2.9322566	Policing Issue
Edgewood Avenue	Dwight	2	0.6831305	2.9276985	Policing Issue
Dover Street	Fair Haven	1	0.3421907	2.9223472	Policing Issue
Mitchell Drive	East Rock	1	0.3423740	2.9207828	Policing Issue
English Street	Fair Haven	1	0.3424198	2.9203920	Policing Issue
Court Street	Downtown	1	0.3482619	2.8714022	Policing Issue
Russell Street	Fair Haven Heights	3	1.0493334	2.8589580	Policing Issue
Lawrence Street	East Rock	2	0.7099764	2.8169950	Policing Issue
Cold Spring Street	East Rock	1	0.3557521	2.8109461	Policing Issue
Cold Spring Street	East Rock	1	0.3557521	2.8109461	Policing Issue
Parmelee Avenue	West River	1	0.3564732	2.8052597	Policing Issue
Cedar Street	Hill	1	0.3605580	2.7734790	Policing Issue
Eastern Street	Fair Haven Heights	1	0.3622149	2.7607922	Policing Issue
Foster Street	East Rock	1	0.3627332	2.7568473	Policing Issue
Foster Street	East Rock	1	0.3627332	2.7568473	Policing Issue
Peck Street	Fair Haven	3	1.0892966	2.7540709	Policing Issue
James Street	Fair Haven	1	0.3708896	2.6962204	Policing Issue
Whitney Avenue	East Rock	1	0.3779844	2.6456117	Policing Issue
Orange Street	East Rock	2	0.7671879	2.6069233	Policing Issue
Burwell Street	Annex	1	0.3840501	2.6038271	Policing Issue
Prospect Street	Prospect Hill	1	0.3842830	2.6022488	Policing Issue
Chatham Street	Fair Haven	2	0.7696219	2.5986786	Policing Issue
Lombard Street	Fair Haven	3	1.1650639	2.5749660	Policing Issue
Shelton Avenue	Newhallville	1	0.3973607	2.5166052	Policing Issue
Middletown Avenue	Fair Haven	1	0.4019779	2.4876990	Policing Issue
York Street	Downtown	1	0.4029923	2.4814372	Policing Issue

street_name	neighborhood	n_issues	street_length	issues_per_mile	request_type
West Rock Avenue	Westville	1	0.4035379	2.4780820	Policing Issue
West Rock Avenue	Westville	1	0.4035379	2.4780820	Policing Issue
Forest Road	Westville	1	0.4252357	2.3516370	Policing Issue
State Street	Fair Haven	1	0.4260978	2.3468792	Policing Issue
Elm Street	Downtown	2	0.8568449	2.3341447	Policing Issue
Elm Street	Downtown	2	0.8568449	2.3341447	Policing Issue
Starr Street	Newhallville	1	0.4301960	2.3245218	Policing Issue
Crown Street	Downtown	2	0.8791276	2.2749826	Policing Issue
Lenox Street	Fair Haven Heights	1	0.4395843	2.2748765	Policing Issue
Hemingway Street	Fair Haven Heights	1	0.4424296	2.2602466	Policing Issue
Grand Avenue	Fair Haven	3	1.3560422	2.2123205	Policing Issue
Whalley Avenue	Beaver Hills	1	0.4593522	2.1769790	Policing Issue
Whalley Avenue	Beaver Hills	1	0.4593522	2.1769790	Policing Issue
Edgewood Avenue	Westville	2	0.9198778	2.1742017	Policing Issue
Fulton Street	Annex	1	0.4629776	2.1599319	Policing Issue
Westwood Road	Westville	1	0.4833635	2.0688366	Policing Issue
Cottage Street	East Rock	1	0.4867059	2.0546288	Policing Issue
Central Avenue	Westville	1	0.4902698	2.0396933	Policing Issue
Central Avenue	Westville	1	0.4902698	2.0396933	Policing Issue
Central Avenue	Westville	1	0.4902698	2.0396933	Policing Issue
Central Avenue	Westville	1	0.4902698	2.0396933	Policing Issue
East Rock Road	Prospect Hill	1	0.5000661	1.9997358	Policing Issue
Livingston Street	East Rock	1	0.5061122	1.9758464	Policing Issue
Linden Street	East Rock	1	0.5086579	1.9659581	Policing Issue
Willow Street	East Rock	2	1.0397909	1.9234636	Policing Issue
Willard Street	Westville	1	0.5263154	1.9000014	Policing Issue
Trumbull Street	Downtown	1	0.5370371	1.8620687	Policing Issue
Humphrey Street	East Rock	1	0.5382259	1.8579560	Policing Issue
Yale Avenue	Westville	1	0.5402933	1.8508465	Policing Issue
Yale Avenue	Westville	1	0.5402933	1.8508465	Policing Issue
Webster Street	Dixwell	1	0.5700412	1.7542592	Policing Issue
Bishop Street	East Rock	1	0.5907038	1.6928959	Policing Issue
Judwin Avenue	Westville	1	0.5927162	1.6871480	Policing Issue
Chapel Street	Edgewood	1	0.5999659	1.6667615	Policing Issue
Lighthouse Road	East Shore	1	0.6076743	1.6456183	Policing Issue
Fountain Street	Westville	2	1.2172971	1.6429842	Policing Issue
Wall Street	Downtown	1	0.6197135	1.6136489	Policing Issue
Canner Street	East Rock	1	0.6225430	1.6063146	Policing Issue
Canner Street	East Rock	1	0.6225430	1.6063146	Policing Issue
Goffe Terrace	Beaver Hills	1	0.6295469	1.5884439	Policing Issue
Whalley Avenue	Dwight	1	0.6390170	1.5649037	Policing Issue
Maple Street	Edgewood	1	0.6464157	1.5469922	Policing Issue
Edgewood Avenue	Dwight	1	0.6831305	1.4638493	Policing Issue
Lawrence Street	East Rock	1	0.7099764	1.4084975	Policing Issue
Fort Hale Road	East Shore	1	0.7290797	1.3715921	Policing Issue
Elm Street	Dwight	1	0.7384336	1.3542178	Policing Issue
Howard Avenue	Hill	1	0.7518806	1.3299985	Policing Issue
Clifton Street	Fair Haven Heights	1	0.7734665	1.2928809	Policing Issue
Elm Street	Edgewood	1	0.8212605	1.2176405	Policing Issue
Elm Street	Edgewood	1	0.8212605	1.2176405	Policing Issue
Pine Street	Fair Haven	1	0.8963490	1.1156369	Policing Issue
Pine Street	Fair Haven	1	0.8963490	1.1156369	Policing Issue
Townsend Avenue	East Shore	1	0.9019680	1.1086868	Policing Issue
Edgewood Avenue	Westville	1	0.9198778	1.0871009	Policing Issue
Bassett Street	Newhallville	1	0.9234430	1.0829039	Policing Issue
Chapel Street	Wooster Square/Mill River	1	1.0136879	0.9864970	Policing Issue
Willow Street	East Rock	1	1.0397909	0.9617318	Policing Issue
Russell Street	Fair Haven Heights	1	1.0493334	0.9529860	Policing Issue
Fountain Street	Westville	1	1.2172971	0.8214921	Policing Issue
Edgewood Avenue	Edgewood	1	1.5831569	0.6316494	Policing Issue
Elliot Street	Downtown	1	NA	NA	Policing Issue
Goffe Street	Beaver Hills	1	NA	NA	Policing Issue
Sea Street	Long Wharf	1	NA	NA	Policing Issue
Union Avenue	Downtown	1	NA	NA	Policing Issue

# Potholes



street_name	neighborhood	n_issues	street_length	issues_per_mile	request_type
Wintergreen Avenue	Beaver Hills	1	0.0038913	256.9822621	Potholes
Olive Street	Wooster Square/Mill River	6	0.0236420	253.7860467	Potholes
Church Street	Hill	4	0.0185821	215.2605385	Potholes
James Street	Wooster Square/Mill River	5	0.0243232	205.5648763	Potholes
Sperry Street	Dixwell	7	0.0421906	165.9135722	Potholes
Prospect Avenue	Annex	7	0.0517134	135.3614124	Potholes
Pardee Place	Amity	2	0.0156728	127.6096054	Potholes
Legion Avenue	Hill	4	0.0332885	120.1616750	Potholes
Sperry Street	Dixwell	5	0.0421906	118.5096945	Potholes
Pearl Street	Downtown	5	0.0473597	105.5749389	Potholes
Townsend Street	Dixwell	4	0.0396589	100.8600833	Potholes
Lincoln Street	East Rock	4	0.0429930	93.0383900	Potholes
Loomis Place	Prospect Hill	7	0.0933225	75.0086717	Potholes
Howe Street	Downtown	4	0.0571212	70.0265856	Potholes
Pleasant Street	East Rock	6	0.0862263	69.5843259	Potholes
Day Street	West River	4	0.0647112	61.8131121	Potholes
Hamilton Street	Wooster Square/Mill River	10	0.1671504	59.8263460	Potholes
Dixwell Avenue	Downtown	1	0.0170455	58.6664706	Potholes
Prospect Avenue	Annex	3	0.0517134	58.0120339	Potholes
Maltby Street	Fair Haven	6	0.1048278	57.2367378	Potholes
Pine Rock Avenue	West Rock	5	0.0881221	56.7394647	Potholes
Morris Cove Road	East Shore	3	0.0550963	54.4501444	Potholes
Winthrop Avenue	Edgewood	10	0.1845038	54.1994188	Potholes
Bradley Street	East Rock	2	0.0382562	52.2791273	Potholes
Loop Road	Hill	1	0.0198814	50.2982834	Potholes
Blake Street	Westville	7	0.1393396	50.2369581	Potholes
Blatchley Avenue	Fair Haven	19	0.3811083	49.8545982	Potholes
Winchester Avenue	Dixwell	10	0.2075273	48.1864224	Potholes
Whalley Avenue	Downtown	1	0.0213219	46.9000630	Potholes
East Street	Wooster Square/Mill River	14	0.3109830	45.0185365	Potholes
Orchard Street	Dwight	9	0.2057226	43.7482216	Potholes
Barnett Street	Westville	6	0.1385054	43.3196081	Potholes
Ellsworth Avenue	West River	3	0.0715905	41.9049813	Potholes
Prospect Street	Downtown	10	0.2393937	41.7721917	Potholes
Orange Street	East Rock	32	0.7671879	41.7107727	Potholes
Orange Street	Downtown	24	0.5766699	41.6182657	Potholes
James Street	Wooster Square/Mill River	1	0.0243232	41.1129753	Potholes
Knollwood Drive	Westville	12	0.2937009	40.8578948	Potholes
Hedge Street	Hill	1	0.0250225	39.9639662	Potholes

street_name	neighborhood	n_issues	street_length	issues_per_mile	request_type
Willis Street	Newhallville	10	0.2512949	39.7938835	Potholes
Whitney Avenue	East Rock	15	0.3779844	39.6841751	Potholes
Platt Street	Dwight	3	0.0771797	38.8703435	Potholes
Kensington Street	Dwight	5	0.1297747	38.5283077	Potholes
Marlin Drive	Westville	3	0.0798312	37.5792705	Potholes
Woodland Street	Dixwell	5	0.1331103	37.5628426	Potholes
Ferry Street	East Rock	2	0.0540303	37.0162566	Potholes
State Street	Downtown	24	0.6486321	37.0009443	Potholes
Hillside Place	Prospect Hill	1	0.0271436	36.8411622	Potholes
Barnett Street	Westville	5	0.1385054	36.0996734	Potholes
Whitney Avenue	Downtown	6	0.1703607	35.2193808	Potholes
Pine Rock Avenue	West Rock	3	0.0881221	34.0436788	Potholes
Hillside Avenue	Annex	5	0.1500292	33.3268392	Potholes
Rowe Street	Fair Haven	5	0.1500757	33.3165276	Potholes
Summit Street	Fair Haven Heights	9	0.2704750	33.2748001	Potholes
Dwight Street	Dwight	11	0.3353290	32.8036053	Potholes
Hubinger Street	Edgewood	5	0.1560082	32.0495873	Potholes
Clinton Avenue	Fair Haven	9	0.2820954	31.9040951	Potholes
Burwell Street	Annex	12	0.3840501	31.2459257	Potholes
Court Street	Wooster Square/Mill River	3	0.0963123	31.1486777	Potholes
Artizan Street	Downtown	2	0.0650558	30.7428434	Potholes
Mechanic Street	East Rock	6	0.1973588	30.4014809	Potholes
Taylor Avenue	Amity	3	0.0997098	30.0873131	Potholes
Legion Avenue	Hill	1	0.0332885	30.0404188	Potholes
Flint Street	Quinnipiac	3	0.1009453	29.7190563	Potholes
Gem Street	Newhallville	1	0.0338196	29.5686350	Potholes
Fowler Street	Amity	8	0.2711998	29.4985434	Potholes
Hemingway Street	Fair Haven Heights	13	0.4424296	29.3832058	Potholes
Hallock Avenue	Long Wharf	1	0.0344343	29.0408458	Potholes
Hallock Avenue	Long Wharf	1	0.0344343	29.0408458	Potholes
Houston Street	Fair Haven	3	0.1052527	28.5028412	Potholes
State Street	Wooster Square/Mill River	10	0.3524380	28.3737869	Potholes
State Street	East Rock	9	0.3186086	28.2478234	Potholes
Concord Street	East Shore	14	0.4973774	28.1476382	Potholes
Fairmont Avenue	Annex	8	0.2844030	28.1290971	Potholes
Burns Street	East Rock	3	0.1078643	27.8127246	Potholes
Cross Street	Quinnipiac	3	0.1111660	26.9866721	Potholes
East Shore Parkway	Annex	1	0.0370558	26.9862942	Potholes
East Shore Parkway	Annex	1	0.0370558	26.9862942	Potholes
Valley Street	Westville	3	0.1141193	26.2882782	Potholes
Arch Street	Hill	4	0.1525654	26.2182705	Potholes
Alden Avenue	Westville	11	0.4243344	25.9229531	Potholes
Wooster Place	Wooster Square/Mill River	1	0.0389794	25.6545574	Potholes
Stimson Road	Beaver Hills	4	0.1601223	24.9809099	Potholes
Meadow Street	Hill	1	0.0400469	24.9707306	Potholes
Batter Terrace	West River	1	0.0400610	24.9619075	Potholes
Atwater Street	Fair Haven	6	0.2431367	24.6774763	Potholes
Judith Terrace	Annex	5	0.2059384	24.2791066	Potholes
Foxon Hill Road	Quinnipiac	9	0.3707466	24.2753410	Potholes
Bradley Street	Downtown	8	0.3305096	24.2050477	Potholes
Bright Street	Fair Haven	2	0.0828362	24.1440225	Potholes
Willow Street	East Rock	25	1.0397909	24.0432956	Potholes
Sperry Street	Dixwell	1	0.0421906	23.7019389	Potholes
Townsend Avenue	Annex	8	0.3407540	23.4773441	Potholes
Lincoln Street	East Rock	1	0.0429930	23.2595975	Potholes
Orchard Street	Dixwell	7	0.3026640	23.1279534	Potholes
Willow Street	East Rock	24	1.0397909	23.0815637	Potholes
Blake Street	West Rock	8	0.3511233	22.7840224	Potholes
Canner Street	Prospect Hill	10	0.4435559	22.5450714	Potholes
Cooper Place	Westville	6	0.2697198	22.2453055	Potholes
Huntington Road	East Shore	1	0.0451659	22.1406167	Potholes
Alton Street	Fair Haven	3	0.1357114	22.1057298	Potholes
Beers Street	Dwight	3	0.1368874	21.9158160	Potholes
Winthrop Avenue	Edgewood	4	0.1845038	21.6797675	Potholes



street_name	neighborhood	n_issues	street_length	issues_per_mile	request_type
Donna Drive	Quinnipiac	3	0.1401044	21.4125987	Potholes
Mumford Road	Westville	3	0.1409902	21.2780710	Potholes
Pearl Street	Downtown	1	0.0473597	21.1149878	Potholes
College Street	Downtown	9	0.4274058	21.0572713	Potholes
Prospect Street	Prospect Hill	8	0.3842830	20.8179905	Potholes
Oak Ridge Drive	Quinnipiac	2	0.0960753	20.8170131	Potholes
Beecher Place	East Shore	3	0.1448896	20.7054169	Potholes
Austin Street	West Rock	2	0.0969879	20.6211378	Potholes
College Street	Hill	2	0.0974500	20.5233450	Potholes
Valley Street	Amity	13	0.6360963	20.4371573	Potholes
Central Avenue	Westville	10	0.4902698	20.3969330	Potholes
Ira Street	East Shore	1	0.0490369	20.3928155	Potholes
Ramsdell Street	Amity	6	0.2945843	20.3676832	Potholes
Bishop Street	East Rock	12	0.5907038	20.3147511	Potholes
Glen Road	Beaver Hills	12	0.5973037	20.0902825	Potholes
Asylum Street	Hill	2	0.0997058	20.0590161	Potholes
Boston Avenue	Annex	1	0.0503483	19.8616528	Potholes
York Street	Downtown	8	0.4029923	19.8514980	Potholes
Hillhouse Avenue	Downtown	3	0.1525345	19.6676812	Potholes
West Prospect Street	Amity	1	0.0511811	19.5384717	Potholes
Johnston Street	East Shore	1	0.0512386	19.5165274	Potholes
Osborn Avenue	Beaver Hills	7	0.3592668	19.4841285	Potholes
Audubon Street	Downtown	5	0.2578558	19.3906857	Potholes
Eastern Street	Fair Haven Heights	7	0.3622149	19.3255453	Potholes
Park Street	Hill	2	0.1057916	18.9050863	Potholes
James Street	Fair Haven	7	0.3708896	18.8735429	Potholes
Runo Terrace	Fair Haven Heights	1	0.0535262	18.6824482	Potholes
Runo Terrace	Fair Haven Heights	1	0.0535262	18.6824482	Potholes
Tilton Street	Dixwell	3	0.1608027	18.6563981	Potholes
Humphrey Street	East Rock	10	0.5382259	18.5795600	Potholes
Ellsworth Avenue	Edgewood	5	0.2692809	18.5679686	Potholes
Hall Street	East Shore	9	0.4851018	18.5528060	Potholes
Ferry Street	East Rock	1	0.0540303	18.5081283	Potholes
Mansfield Street	Dixwell	2	0.1081169	18.4984928	Potholes
Pearl Street	East Rock	5	0.2708955	18.4573006	Potholes
Lenox Street	Fair Haven Heights	8	0.4395843	18.1990116	Potholes
Springside Avenue	West Rock	8	0.4417680	18.1090518	Potholes
Quinnipiac Avenue	Fair Haven Heights	10	0.5547728	18.0253981	Potholes
Winter Street	Dixwell	2	0.1115701	17.9259555	Potholes
Temple Street	Downtown	11	0.6225582	17.6690304	Potholes
Hallock Avenue	Hill	3	0.1719505	17.4468779	Potholes
Harrington Avenue	Annex	2	0.1176195	17.0039824	Potholes
High Street	Downtown	6	0.3592231	16.7027131	Potholes
Arden Street	East Shore	2	0.1206380	16.5785229	Potholes
Arden Street	East Shore	2	0.1206380	16.5785229	Potholes
Grand Avenue	Wooster Square/Mill River	13	0.7896551	16.4628828	Potholes
George Street	Downtown	14	0.8539665	16.3940865	Potholes
Tour Avenue	Westville	1	0.0615012	16.2598449	Potholes
Concord Street	East Shore	8	0.4973774	16.0843647	Potholes
Castle Street	Fair Haven	3	0.1871949	16.0260804	Potholes
East Rock Road	Prospect Hill	8	0.5000661	15.9978860	Potholes
Connecticut Avenue	Annex	2	0.1252586	15.9669690	Potholes
Church Street	Downtown	7	0.4395389	15.9257817	Potholes
Dell Drive	Quinnipiac	1	0.0636038	15.7223358	Potholes
Dell Drive	Quinnipiac	1	0.0636038	15.7223358	Potholes
Fair Street	Downtown	4	0.2555148	15.6546696	Potholes
Farren Avenue	Annex	2	0.1280419	15.6198891	Potholes
Vista Terrace	Westville	2	0.1280661	15.6169308	Potholes
Ellis Street	Quinnipiac	1	0.0647885	15.4348265	Potholes
Edgemere Road	Annex	1	0.0647936	15.4336266	Potholes
Chapel Street	Edgewood	9	0.5999659	15.0008533	Potholes
Yale Avenue	Westville	8	0.5402933	14.8067718	Potholes
Edgewood Avenue	Dwight	10	0.6831305	14.6384925	Potholes
Judson Avenue	West River	5	0.3439035	14.5389601	Potholes

street_name	neighborhood	n_issues	street_length	issues_per_mile	request_type
White Street	Hill	2	0.1377638	14.5176037	Potholes
Edgehill Road	Prospect Hill	2	0.1378383	14.5097523	Potholes
Westwood Road	Westville	7	0.4833635	14.4818561	Potholes
Hyde Street	East Shore	2	0.1399378	14.2920687	Potholes
Ellsworth Avenue	Beaver Hills	6	0.4252091	14.1107047	Potholes
Hudson Street	Dixwell	1	0.0710989	14.0649082	Potholes
Chapel Street	Downtown	15	1.0692090	14.0290625	Potholes
Anderson Street	East Rock	2	0.1429500	13.9909038	Potholes
Ellsworth Avenue	West River	1	0.0715905	13.9683271	Potholes
Ellsworth Avenue	West River	1	0.0715905	13.9683271	Potholes
Chapel Street	Wooster Square/Mill River	14	1.0136879	13.8109574	Potholes
Read Street	Newhallville	6	0.4366729	13.7402604	Potholes
Lines Street	Hill	1	0.0736415	13.5792935	Potholes
Canner Street	Prospect Hill	6	0.4435559	13.5270428	Potholes
Kenny Drive	Quinnipiac	5	0.3701722	13.5072264	Potholes
Chamberlain Place	Annex	1	0.0748297	13.3636733	Potholes
Warwick Street	Annex	3	0.2263308	13.2549320	Potholes
Humphrey Street	Wooster Square/Mill River	6	0.4534891	13.2307466	Potholes
Edgewood Avenue	Dwight	9	0.6831305	13.1746433	Potholes
Arch Street	Hill	2	0.1525654	13.1091352	Potholes
Park Street	Downtown	4	0.3078484	12.9934095	Potholes
Roosevelt Street	Quinnipiac	1	0.0770411	12.9800930	Potholes
Elm Street	Downtown	11	0.8568449	12.8377958	Potholes
Watson Street	Newhallville	1	0.0784900	12.7404811	Potholes
Perkins Street	Fair Haven	1	0.0789482	12.6665357	Potholes
Marlin Drive	Westville	1	0.0798312	12.5264235	Potholes
Chambers Street	Fair Haven	3	0.2399235	12.5039857	Potholes
Eastern Street	Quinnipiac	1	0.0802482	12.4613391	Potholes
Upton Terrace	Annex	1	0.0804239	12.4341172	Potholes
Milton Street	Annex	2	0.1617583	12.3641293	Potholes
Burr Street	East Shore	9	0.7299805	12.3290972	Potholes
Lincoln Street	Downtown	2	0.1644848	12.1591757	Potholes
Orange Street	Downtown	7	0.5766699	12.1386608	Potholes
Bright Street	Fair Haven	1	0.0828362	12.0720112	Potholes
Winthrop Avenue	Beaver Hills	4	0.3315126	12.0659075	Potholes
Oliver Road	Westville	6	0.4975069	12.0601351	Potholes
Howard Avenue	Hill	9	0.7518806	11.9699863	Potholes
Frederick Street	Amity	3	0.2507044	11.9662841	Potholes
Roydon Road	Beaver Hills	2	0.1686189	11.8610651	Potholes
Livingston Street	East Rock	6	0.5061122	11.8550786	Potholes
Downing Street	Fair Haven	2	0.1697196	11.7841445	Potholes
Seneca Road	Amity	3	0.2570471	11.6710139	Potholes
Goodyear Street	Newhallville	1	0.0872803	11.4573409	Potholes
Willard Street	Westville	6	0.5263154	11.4000082	Potholes
Terrace Street	Annex	2	0.1756267	11.3877903	Potholes
Blake Street	Beaver Hills	3	0.2650407	11.3190157	Potholes
Elizabeth Street	Newhallville	3	0.2659132	11.2818775	Potholes
West Elm Street	Westville	8	0.7095281	11.2750997	Potholes
Parmelee Avenue	West River	4	0.3564732	11.2210386	Potholes
West Park Avenue	Edgewood	3	0.2679796	11.1948832	Potholes
Warren Place	East Rock	2	0.1787128	11.1911373	Potholes
Trumbull Street	Downtown	6	0.5370371	11.1724124	Potholes
Pine Street	Fair Haven	10	0.8963490	11.1563688	Potholes
Brownell Street	Edgewood	2	0.1814070	11.0249349	Potholes
Adeline Street	Hill	3	0.2741505	10.9428939	Potholes
Gando Drive	Quinnipiac	4	0.3689871	10.8404872	Potholes
Edwards Street	East Rock	7	0.6522110	10.7327224	Potholes
Loomis Place	Prospect Hill	1	0.0933225	10.7155245	Potholes
Whittier Road	Westville	3	0.2876263	10.4302020	Potholes
Elaine Terrace	Annex	1	0.0973232	10.2750404	Potholes
Crown Street	Downtown	9	0.8791276	10.2374217	Potholes
Ramsdell Street	Amity	3	0.2945843	10.1838416	Potholes
6th Street	Hill	1	0.0987077	10.1309266	Potholes
Taylor Avenue	Amity	1	0.0997098	10.0291044	Potholes

street_name	neighborhood	n_issues	street_length	issues_per_mile	request_type
Fournier Street	Newhallville	1	0.1000247	9.9975345	Potholes
Chapel Street	West River	2	0.2004394	9.9780766	Potholes
Hobart Street	Edgewood	2	0.2008622	9.9570775	Potholes
Marvelwood Drive	Westville	3	0.3018278	9.9394423	Potholes
Valley Street	West Rock	2	0.2039795	9.8049055	Potholes
Winchester Avenue	Prospect Hill	2	0.2070795	9.6581286	Potholes
Canner Street	East Rock	6	0.6225430	9.6378877	Potholes
Winchester Avenue	Dixwell	2	0.2075273	9.6372845	Potholes
Winchester Avenue	Dixwell	2	0.2075273	9.6372845	Potholes
Humphrey Street	Fair Haven	1	0.1040214	9.6134040	Potholes
Humphrey Street	Fair Haven	1	0.1040214	9.6134040	Potholes
Center Street	Downtown	1	0.1046627	9.5545017	Potholes
Pine Rock Road	Beaver Hills	1	0.1047157	9.5496699	Potholes
Goffe Terrace	Beaver Hills	6	0.6295469	9.5306637	Potholes
Field Street	Amity	1	0.1050174	9.5222342	Potholes
Alden Avenue	Westville	4	0.4243344	9.4265284	Potholes
Grafton Street	Fair Haven	5	0.5334183	9.3735064	Potholes
East Grand Avenue	Fair Haven Heights	6	0.6438653	9.3187186	Potholes
State Street	Downtown	6	0.6486321	9.2502361	Potholes
Orchard Street	West River	1	0.1082599	9.2370263	Potholes
Eden Street	East Shore	1	0.1097586	9.1109011	Potholes
Cedar Hill Avenue	East Rock	1	0.1098873	9.1002365	Potholes
University Place	Dwight	1	0.1104890	9.0506785	Potholes
Whitney Avenue	Prospect Hill	2	0.2216697	9.0224350	Potholes
Whitney Avenue	Prospect Hill	2	0.2216697	9.0224350	Potholes
Englewood Drive	Westville	2	0.2216909	9.0215684	Potholes
Raynham Road	East Shore	2	0.2223489	8.9948730	Potholes
Lafayette Street	Hill	1	0.1112534	8.9884921	Potholes
Ferry Street	Fair Haven	5	0.5579110	8.9620021	Potholes
Rosewood Avenue	Fair Haven Heights	1	0.1120488	8.9246829	Potholes
Portsea Street	Hill	4	0.4491265	8.9061760	Potholes
Fitch Street	West Rock	2	0.2247947	8.8970082	Potholes
Webster Street	Dixwell	5	0.5700412	8.7712960	Potholes
Mitchell Drive	East Rock	3	0.3423740	8.7623485	Potholes
County Street	Dixwell	2	0.2289977	8.7337109	Potholes
Whalley Avenue	Beaver Hills	4	0.4593522	8.7079161	Potholes
Quinnipiac Avenue	Quinnipiac	12	1.3831448	8.6758809	Potholes
Ruby Street	Beaver Hills	1	0.1155855	8.6516021	Potholes
Sherland Avenue	Fair Haven Heights	1	0.1156844	8.6442065	Potholes
Gilbert Avenue	West River	4	0.4632152	8.6352957	Potholes
Court Street	Downtown	3	0.3482619	8.6142066	Potholes
Norton Street	Edgewood	2	0.2352372	8.5020568	Potholes
Huntington Avenue	Annex	1	0.1180665	8.4698003	Potholes
Morris Avenue	East Shore	1	0.1185613	8.4344554	Potholes
Cold Spring Street	East Rock	3	0.3557521	8.4328382	Potholes
Prospect Street	Downtown	2	0.2393937	8.3544383	Potholes
Long Wharf Drive	Long Wharf	10	1.2041590	8.3045511	Potholes
West Division Street	Newhallville	1	0.1204707	8.3007765	Potholes
Cliff Street	Prospect Hill	3	0.3634294	8.2546973	Potholes
Wooster Street	Wooster Square/Mill River	4	0.4859004	8.2321399	Potholes
Tolli Terrace	East Shore	1	0.1216162	8.2225875	Potholes
Central Avenue	Westville	4	0.4902698	8.1587732	Potholes
Alston Avenue	Westville	2	0.2456260	8.1424611	Potholes
Redfield Street	Hill	1	0.1229751	8.1317283	Potholes
Wall Street	Downtown	5	0.6197135	8.0682445	Potholes
Ashmun Street	Dixwell	2	0.2479984	8.0645683	Potholes
Elliot Street	Hill	1	0.1242936	8.0454694	Potholes
Connecticut Avenue	Annex	1	0.1252586	7.9834845	Potholes
Connecticut Avenue	Annex	1	0.1252586	7.9834845	Potholes
Willis Street	Newhallville	2	0.2512949	7.9587767	Potholes
Union Street	Downtown	1	0.1261527	7.9269011	Potholes
Quinnipiac Avenue	Annex	2	0.2533323	7.8947706	Potholes
Blatchley Avenue	Fair Haven	3	0.3811083	7.8717787	Potholes
Chester Street	Annex	2	0.2551335	7.8390331	Potholes

street_name	neighborhood	n_issues	street_length	issues_per_mile	request_type
Marvel Road	Westville	1	0.1276762	7.8323129	Potholes
Whalley Avenue	Dwight	5	0.6390170	7.8245185	Potholes
Burwell Street	Annex	3	0.3840501	7.8114814	Potholes
Farren Avenue	Annex	1	0.1280419	7.8099446	Potholes
Nelson Street	East Shore	1	0.1281936	7.8007019	Potholes
Seneca Road	Amity	2	0.2570471	7.7806760	Potholes
Lombard Street	Fair Haven	9	1.1650639	7.7248980	Potholes
Franklin Street	Wooster Square/Mill River	2	0.2633092	7.5956315	Potholes
Admiral Street	Dixwell	2	0.2637342	7.5833934	Potholes
Woodland Street	Dixwell	1	0.1331103	7.5125685	Potholes
Ray Road	Westville	3	0.4009101	7.4829743	Potholes
Elmer Street	East Shore	1	0.1336956	7.4796795	Potholes
Elizabeth Ann Drive	East Shore	1	0.1353908	7.3860253	Potholes
Elm Street	Edgewood	6	0.8212605	7.3058429	Potholes
Beers Street	Dwight	1	0.1368874	7.3052720	Potholes
1st Avenue	Fair Haven Heights	1	0.1381223	7.2399590	Potholes
Barnett Street	Westville	1	0.1385054	7.2199347	Potholes
Townsend Terrace	East Shore	3	0.4158746	7.2137126	Potholes
Blake Street	Westville	1	0.1393396	7.1767083	Potholes
Howe Street	Dwight	2	0.2791614	7.1643140	Potholes
West Read Street	Newhallville	1	0.1405527	7.1147691	Potholes
Brewery Street	Long Wharf	4	0.5629973	7.1048300	Potholes
Clinton Avenue	Fair Haven	2	0.2820954	7.0897989	Potholes
Ellsworth Avenue	Beaver Hills	3	0.4252091	7.0553523	Potholes
Ellsworth Avenue	Beaver Hills	3	0.4252091	7.0553523	Potholes
East Ramsdell Street	Amity	2	0.2837564	7.0482985	Potholes
Foxon Street	Fair Haven Heights	1	0.1420720	7.0386827	Potholes
Foxon Street	Fair Haven Heights	1	0.1420720	7.0386827	Potholes
Fairmont Avenue	Annex	2	0.2844030	7.0322743	Potholes
George Street	Downtown	6	0.8539665	7.0260371	Potholes
Webster Street	Dixwell	4	0.5700412	7.0170368	Potholes
Hilltop Road	Amity	1	0.1426086	7.0121981	Potholes
Hilltop Road	Amity	1	0.1426086	7.0121981	Potholes
Goffe Street	Dixwell	5	0.7134917	7.0077902	Potholes
Edgewood Avenue	Edgewood	11	1.5831569	6.9481429	Potholes
Farnham Avenue	West Rock	2	0.2881945	6.9397580	Potholes
Butler Street	Newhallville	1	0.1445040	6.9202230	Potholes
Winthrop Avenue	West River	1	0.1448926	6.9016652	Potholes
Church Street	Downtown	3	0.4395389	6.8253350	Potholes
Orchard Street	Hill	1	0.1466833	6.8174103	Potholes
Knollwood Drive	Westville	2	0.2937009	6.8096491	Potholes
Willow Street	East Rock	7	1.0397909	6.7321228	Potholes
Lexington Avenue	Fair Haven Heights	4	0.5997140	6.6698465	Potholes
Hillside Avenue	Annex	1	0.1500292	6.6653678	Potholes
Townsend Avenue	East Shore	6	0.9019680	6.6521205	Potholes
Ann Street	Hill	1	0.1514036	6.6048627	Potholes
Lighthouse Road	East Shore	4	0.6076743	6.5824732	Potholes
Anthony Street	Amity	1	0.1532072	6.5271090	Potholes
Orange Street	East Rock	5	0.7671879	6.5173082	Potholes
Park Street	Downtown	2	0.3078484	6.4967048	Potholes
Colony Road	Beaver Hills	2	0.3082192	6.4888881	Potholes
Gilbert Avenue	West River	3	0.4632152	6.4764718	Potholes
Munson Street	Newhallville	2	0.3089743	6.4730293	Potholes
Vernon Street	Hill	1	0.1548000	6.4599501	Potholes
Canner Street	East Rock	4	0.6225430	6.4252585	Potholes
Hubinger Street	Edgewood	1	0.1560082	6.4099175	Potholes
Hemlock Road	Westville	2	0.3148510	6.3522107	Potholes
Grove Street	Downtown	4	0.6299576	6.3496337	Potholes
Valley Street	Amity	4	0.6360963	6.2883561	Potholes
Victory Drive	Amity	1	0.1596160	6.2650344	Potholes
Poplar Street	Fair Haven	2	0.3208611	6.2332273	Potholes
Grand Avenue	Downtown	1	0.1613423	6.1980042	Potholes
Maple Street	Edgewood	4	0.6464157	6.1879688	Potholes
Cleveland Road	Westville	3	0.4858063	6.1753004	Potholes

street_name	neighborhood	n_issues	street_length	issues_per_mile	request_type
South Genesee Street	Amity	1	0.1628526	6.1405227	Potholes
Edwards Street	East Rock	4	0.6522110	6.1329842	Potholes
Wallace Street	Wooster Square/Mill River	1	0.1633061	6.1234712	Potholes
Douglass Avenue	East Shore	1	0.1639597	6.0990590	Potholes
Douglass Avenue	East Shore	1	0.1639597	6.0990590	Potholes
Beacon Avenue	Annex	1	0.1649036	6.0641489	Potholes
Beacon Avenue	Annex	1	0.1649036	6.0641489	Potholes
Bradley Street	Downtown	2	0.3305096	6.0512619	Potholes
Winthrop Avenue	Beaver Hills	2	0.3315126	6.0329537	Potholes
Oliver Road	Westville	3	0.4975069	6.0300676	Potholes
Ogden Street	Prospect Hill	3	0.5026422	5.9684599	Potholes
Sherman Avenue	Dixwell	2	0.3360421	5.9516361	Potholes
Melrose Drive	Quinnipiac	1	0.1694201	5.9024868	Potholes
Linden Street	East Rock	3	0.5086579	5.8978742	Potholes
Downing Street	Fair Haven	1	0.1697196	5.8920722	Potholes
Townsend Avenue	Annex	2	0.3407540	5.8693360	Potholes
Sea Street	Hill	3	0.5185995	5.7848113	Potholes
Court Street	Downtown	2	0.3482619	5.7428044	Potholes
Crofton Street	Annex	1	0.1744649	5.7318131	Potholes
Florence Avenue	East Shore	1	0.1747578	5.7222037	Potholes
Goodwin Street	Annex	1	0.1753589	5.7025890	Potholes
Blake Street	West Rock	2	0.3511233	5.6960056	Potholes
Glen Haven Road	Quinnipiac	3	0.5271026	5.6914920	Potholes
Sherman Avenue	Dwight	1	0.1757774	5.6890142	Potholes
Fairfield Street	Amity	5	0.8798249	5.6829492	Potholes
Tuttle Street	East Shore	1	0.1772491	5.6417768	Potholes
Eld Street	Downtown	1	0.1776704	5.6284003	Potholes
Cold Spring Street	East Rock	2	0.3557521	5.6218922	Potholes
Parmelee Avenue	West River	2	0.3564732	5.6105193	Potholes
Goffe Street	Dixwell	4	0.7134917	5.6062322	Potholes
Clifford Terrace	East Shore	1	0.1798596	5.5598934	Potholes
Cedar Street	Hill	2	0.3605580	5.5469581	Potholes
Cedar Street	Hill	2	0.3605580	5.5469581	Potholes
Waterfront Street	Annex	1	0.1805362	5.5390555	Potholes
Eastern Street	Fair Haven Heights	2	0.3622149	5.5215844	Potholes
Peck Street	Fair Haven	6	1.0892966	5.5081418	Potholes
Rosette Street	Hill	3	0.5461249	5.4932488	Potholes
Lyon Street	Wooster Square/Mill River	1	0.1832697	5.4564386	Potholes
Girard Avenue	East Shore	2	0.3667646	5.4530884	Potholes
Elm Street	Dwight	4	0.7384336	5.4168713	Potholes
Jewell Street	Beaver Hills	1	0.1851202	5.4018951	Potholes
Daisy Street	Newhallville	1	0.1874729	5.3341043	Potholes
Daisy Street	Newhallville	1	0.1874729	5.3341043	Potholes
Howard Avenue	Hill	4	0.7518806	5.3199939	Potholes
Cranston Street	Quinnipiac	2	0.3765051	5.3120131	Potholes
Cranston Street	Quinnipiac	2	0.3765051	5.3120131	Potholes
Winchester Avenue	Newhallville	1	0.1883980	5.3079117	Potholes
Whitney Avenue	East Rock	2	0.3779844	5.2912233	Potholes
Burwell Street	Annex	2	0.3840501	5.2076543	Potholes
Prospect Street	Prospect Hill	2	0.3842830	5.2044976	Potholes
Sargent Drive	Long Wharf	5	0.9633777	5.1900726	Potholes
Huntington Street	Prospect Hill	4	0.7780186	5.1412654	Potholes
Olive Street	Downtown	1	0.1956954	5.1099821	Potholes
Olive Street	Downtown	1	0.1956954	5.1099821	Potholes
Munson Street	Dixwell	3	0.5891622	5.0919765	Potholes
Chapel Street	West River	1	0.2004394	4.9890383	Potholes
York Street	Downtown	2	0.4029923	4.9628745	Potholes
Lloyd Street	Fair Haven	1	0.2019659	4.9513300	Potholes
Fountain Street	Westville	6	1.2172971	4.9289527	Potholes
Elm Street	Edgewood	4	0.8212605	4.8705619	Potholes
Orchard Street	Dwight	1	0.2057226	4.8609135	Potholes
Judith Terrace	Annex	1	0.2059384	4.8558213	Potholes
Hallock Street	Hill	1	0.2060594	4.8529698	Potholes
Howard Street	Fair Haven Heights	1	0.2066037	4.8401848	Potholes

street_name	neighborhood	n_issues	street_length	issues_per_mile	request_type
Sachem Street	Downtown	2	0.4251019	4.7047546	Potholes
Green Hill Terrace	Amity	1	0.2174093	4.5996196	Potholes
Springside Avenue	West Rock	2	0.4417680	4.5272629	Potholes
Hemingway Street	Fair Haven Heights	2	0.4424296	4.5204932	Potholes
Mountain Road	Amity	1	0.2216511	4.5115946	Potholes
Greenwich Avenue	Hill	1	0.2219064	4.5064055	Potholes
Greenwich Avenue	Hill	1	0.2219064	4.5064055	Potholes
Raynham Road	East Shore	1	0.2223489	4.4974365	Potholes
Raynham Road	East Shore	1	0.2223489	4.4974365	Potholes
George Street	West River	3	0.6727236	4.4594841	Potholes
Lamberton Street	Hill	3	0.6740861	4.4504700	Potholes
Elmwood Road	Westville	1	0.2258883	4.4269670	Potholes
Warwick Street	Annex	1	0.2263308	4.4183107	Potholes
Humphrey Street	Wooster Square/Mill River	2	0.4534891	4.4102489	Potholes
Beverly Road	Amity	1	0.2312253	4.3247859	Potholes
Fulton Street	Annex	2	0.4629776	4.3198638	Potholes
Anita Street	Beaver Hills	1	0.2326573	4.2981668	Potholes
Wintergreen Avenue	West Rock	6	1.3965765	4.2962202	Potholes
Derby Avenue	West River	3	0.7036537	4.2634610	Potholes
1st Street	Hill	1	0.2346230	4.2621573	Potholes
Norton Street	Edgewood	1	0.2352372	4.2510284	Potholes
West Elm Street	Westville	3	0.7095281	4.2281624	Potholes
Lawrence Street	East Rock	3	0.7099764	4.2254924	Potholes
Norton Parkway	Beaver Hills	4	0.9471054	4.2233947	Potholes
Irving Street	West River	1	0.2368298	4.2224418	Potholes
Hervey Street	East Shore	1	0.2409162	4.1508205	Potholes
Hervey Street	East Shore	1	0.2409162	4.1508205	Potholes
Hall Street	East Shore	2	0.4851018	4.1228458	Potholes
Cleveland Road	Westville	2	0.4858063	4.1168669	Potholes
Atwater Street	Fair Haven	1	0.2431367	4.1129127	Potholes
Brookside Avenue	West Rock	2	0.4897232	4.0839397	Potholes
Alston Avenue	Westville	1	0.2456260	4.0712305	Potholes
Westminster Street	Quinnipiac	1	0.2470325	4.0480505	Potholes
Chapel Street	Westville	4	1.0007034	3.9971883	Potholes
Frederick Street	Amity	1	0.2507044	3.9887614	Potholes
Congress Avenue	Hill	5	1.2573469	3.9766272	Potholes
John W Murphy Drive	Fair Haven	1	0.2524125	3.9617687	Potholes
Clark Street	East Rock	1	0.2535524	3.9439575	Potholes
Chester Street	Annex	1	0.2551335	3.9195165	Potholes
Fair Street	Downtown	1	0.2555148	3.9136674	Potholes
George Street	Dwight	1	0.2555403	3.9132773	Potholes
Newhall Street	Newhallville	1	0.2573993	3.8850143	Potholes
Audubon Street	Downtown	1	0.2578558	3.8781371	Potholes
Division Street	Newhallville	2	0.5201737	3.8448693	Potholes
Cove Street	East Shore	2	0.5240122	3.8167048	Potholes
Saint Ronan Street	Prospect Hill	1	0.2629210	3.8034246	Potholes
Saint Ronan Street	Prospect Hill	1	0.2629210	3.8034246	Potholes
Admiral Street	Dixwell	1	0.2637342	3.7916967	Potholes
Blake Street	Beaver Hills	1	0.2650407	3.7730052	Potholes
Amity Road	Amity	1	0.2659737	3.7597709	Potholes
Amity Road	Amity	1	0.2659737	3.7597709	Potholes
Grafton Street	Fair Haven	2	0.5334183	3.7494026	Potholes
Chapel Street	Downtown	4	1.0692090	3.7410833	Potholes
Morse Place	East Shore	1	0.2678499	3.7334339	Potholes
Morse Place	East Shore	1	0.2678499	3.7334339	Potholes
Humphrey Street	East Rock	2	0.5382259	3.7159120	Potholes
Ellsworth Avenue	Edgewood	1	0.2692809	3.7135937	Potholes
Cooper Place	Westville	1	0.2697198	3.7075509	Potholes
Cooper Place	Westville	1	0.2697198	3.7075509	Potholes
Summit Street	Fair Haven Heights	1	0.2704750	3.6972000	Potholes
Pearl Street	East Rock	1	0.2708955	3.6914601	Potholes
Pope Street	East Shore	1	0.2720676	3.6755567	Potholes
South Water Street	Hill	1	0.2730207	3.6627262	Potholes
Kohary Drive	Westville	1	0.2739793	3.6499103	Potholes

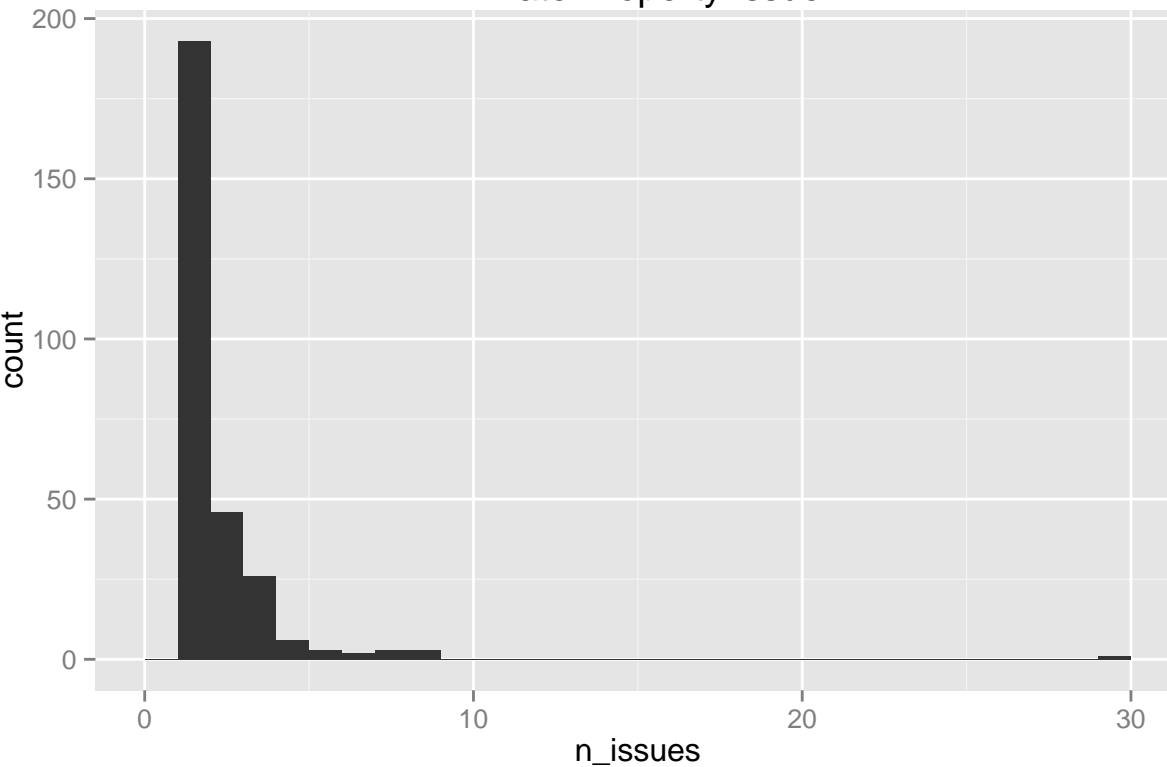
street_name	neighborhood	n_issues	street_length	issues_per_mile	request_type
Whalley Avenue	Westville	2	0.5515371	3.6262291	Potholes
Howe Street	Dwight	1	0.2791614	3.5821570	Potholes
Chapel Street	Dwight	2	0.5592869	3.5759821	Potholes
Everit Street	East Rock	1	0.2798885	3.5728517	Potholes
Everit Street	East Rock	1	0.2798885	3.5728517	Potholes
Dixwell Avenue	Dixwell	1	0.2801822	3.5691063	Potholes
Forbes Avenue	Annex	5	1.4139329	3.5362357	Potholes
Westerleigh Road	Amity	1	0.2838442	3.5230600	Potholes
Ley Street	East Shore	1	0.2839210	3.5221067	Potholes
Webster Street	Dixwell	2	0.5700412	3.5085184	Potholes
Woodbridge Avenue	Westville	1	0.2858210	3.4986929	Potholes
Farnham Avenue	West Rock	1	0.2881945	3.4698790	Potholes
Dean Street	East Shore	1	0.2898090	3.4505481	Potholes
Lombard Street	Fair Haven	4	1.1650639	3.4332880	Potholes
Davenport Avenue	Hill	2	0.5847153	3.4204680	Potholes
Crown Street	Downtown	3	0.8791276	3.4124739	Potholes
Bishop Street	East Rock	2	0.5907038	3.3857919	Potholes
Judwin Avenue	Westville	2	0.5927162	3.3742959	Potholes
Saint John Street	Wooster Square/Mill River	1	0.2985548	3.3494691	Potholes
Saint John Street	Wooster Square/Mill River	1	0.2985548	3.3494691	Potholes
Long Wharf Drive	Long Wharf	4	1.2041590	3.3218205	Potholes
Orchard Street	Dixwell	1	0.3026640	3.3039933	Potholes
Colony Road	Beaver Hills	1	0.3082192	3.2444441	Potholes
Wall Street	Downtown	2	0.6197135	3.2272978	Potholes
Pierpont Street	Fair Haven	1	0.3100685	3.2250940	Potholes
Roger White Drive	Beaver Hills	1	0.3109555	3.2158947	Potholes
East Street	Wooster Square/Mill River	1	0.3109830	3.2156098	Potholes
Division Street	Prospect Hill	1	0.3133297	3.1915263	Potholes
Division Street	Prospect Hill	1	0.3133297	3.1915263	Potholes
Irvington Street	Annex	1	0.3137160	3.1875959	Potholes
Goffe Terrace	Beaver Hills	2	0.6295469	3.1768879	Potholes
Hemlock Road	Westville	1	0.3148510	3.1761054	Potholes
Bellevue Road	Beaver Hills	1	0.3176761	3.1478602	Potholes
Whalley Avenue	Dwight	2	0.6390170	3.1298074	Potholes
Myron Street	East Shore	1	0.3229276	3.0966697	Potholes
River Street	Fair Haven	2	0.6485869	3.0836268	Potholes
East Rock Road	East Rock	1	0.3259498	3.0679572	Potholes
Exchange Street	Fair Haven	3	0.9840836	3.0485213	Potholes
Chapel Street	Wooster Square/Mill River	3	1.0136879	2.9594909	Potholes
Grand Avenue	Fair Haven	4	1.3560422	2.9497607	Potholes
Townsend Avenue	Annex	1	0.3407540	2.9346680	Potholes
Moreland Road	Beaver Hills	1	0.3408103	2.9341839	Potholes
Peat Meadow Road	Annex	1	0.3410343	2.9322566	Potholes
Dover Street	Fair Haven	1	0.3421907	2.9223472	Potholes
Bailey Street	Fair Haven	1	0.3439334	2.9075393	Potholes
Bailey Street	Fair Haven	1	0.3439334	2.9075393	Potholes
Nicoll Street	East Rock	1	0.3493867	2.8621585	Potholes
Glenview Terrace	Amity	1	0.3508537	2.8501906	Potholes
Derby Avenue	West River	2	0.7036537	2.8423074	Potholes
High Street	Downtown	1	0.3592231	2.7837855	Potholes
Osborn Avenue	Beaver Hills	1	0.3592668	2.7834469	Potholes
Eastern Street	Fair Haven Heights	1	0.3622149	2.7607922	Potholes
Cliff Street	Prospect Hill	1	0.3634294	2.7515658	Potholes
Burr Street	East Shore	2	0.7299805	2.7397994	Potholes
Gando Drive	Quinnipiac	1	0.3689871	2.7101218	Potholes
James Street	Fair Haven	1	0.3708896	2.6962204	Potholes
West Street	Hill	1	0.3710308	2.6951943	Potholes
Meadow View Road	East Shore	1	0.3738438	2.6749141	Potholes
Blatchley Avenue	Fair Haven	1	0.3811083	2.6239262	Potholes
Diamond Street	Beaver Hills	1	0.3817897	2.6192428	Potholes
Smith Avenue	Quinnipiac	1	0.3818222	2.6190199	Potholes
Chatham Street	Fair Haven	2	0.7696219	2.5986786	Potholes
Crescent Street	Beaver Hills	2	0.7721049	2.5903215	Potholes
Crescent Street	Beaver Hills	2	0.7721049	2.5903215	Potholes

street_name	neighborhood	n_issues	street_length	issues_per_mile	request_type
Clifton Street	Fair Haven Heights	2	0.7734665	2.5857618	Potholes
Water Street	Downtown	1	0.3868025	2.5852984	Potholes
Rock Creek Road	Amity	1	0.3951398	2.5307501	Potholes
Shelton Avenue	Newhallville	1	0.3973607	2.5166052	Potholes
Shelton Avenue	Newhallville	1	0.3973607	2.5166052	Potholes
Ray Road	Westville	1	0.4009101	2.4943248	Potholes
Long Wharf Drive	Long Wharf	3	1.2041590	2.4913653	Potholes
York Street	Downtown	1	0.4029923	2.4814372	Potholes
West Rock Avenue	Westville	1	0.4035379	2.4780820	Potholes
Fountain Street	Westville	3	1.2172971	2.4644763	Potholes
Lawncrest Road	Amity	1	0.4109376	2.4334595	Potholes
Stuyvesant Avenue	East Shore	1	0.4115464	2.4298596	Potholes
Forest Road	Westville	1	0.4252357	2.3516370	Potholes
Forest Road	Westville	1	0.4252357	2.3516370	Potholes
State Street	Fair Haven	1	0.4260978	2.3468792	Potholes
Washington Avenue	Hill	2	0.8682067	2.3035989	Potholes
Church Street	Downtown	1	0.4395389	2.2751117	Potholes
Lenox Street	Fair Haven Heights	1	0.4395843	2.2748765	Potholes
Canner Street	Prospect Hill	1	0.4435559	2.2545071	Potholes
Barnes Avenue	Quinnipiac	1	0.4487888	2.2282196	Potholes
Whalley Avenue	Amity	2	0.9397124	2.1283108	Potholes
Westwood Road	Westville	1	0.4833635	2.0688366	Potholes
Central Avenue	Westville	1	0.4902698	2.0396933	Potholes
Water Street	Wooster Square/Mill River	1	0.5003431	1.9986285	Potholes
Livingston Street	East Rock	1	0.5061122	1.9758464	Potholes
Russell Street	Fair Haven Heights	2	1.0493334	1.9059720	Potholes
Willard Street	Westville	1	0.5263154	1.9000014	Potholes
Willard Street	Westville	1	0.5263154	1.9000014	Potholes
Glen Haven Road	Quinnipiac	1	0.5271026	1.8971640	Potholes
Humphrey Street	East Rock	1	0.5382259	1.8579560	Potholes
Thompson Street	Newhallville	1	0.5397572	1.8526847	Potholes
Thompson Street	Newhallville	1	0.5397572	1.8526847	Potholes
Chapel Street	Dwight	1	0.5592869	1.7879911	Potholes
Tower Parkway	Downtown	1	0.5594571	1.7874470	Potholes
Tower Parkway	Downtown	1	0.5594571	1.7874470	Potholes
Stevenson Road	Westville	1	0.5723197	1.7472751	Potholes
Stevenson Road	Westville	1	0.5723197	1.7472751	Potholes
Orange Street	Downtown	1	0.5766699	1.7340944	Potholes
Whalley Avenue	Edgewood	1	0.5833796	1.7141497	Potholes
Whalley Avenue	Edgewood	1	0.5833796	1.7141497	Potholes
Davenport Avenue	Hill	1	0.5847153	1.7102340	Potholes
Davenport Avenue	Hill	1	0.5847153	1.7102340	Potholes
Judwin Avenue	Westville	1	0.5927162	1.6871480	Potholes
Lexington Avenue	Fair Haven Heights	1	0.5997140	1.6674616	Potholes
Chapel Street	Edgewood	1	0.5999659	1.6667615	Potholes
Lighthouse Road	East Shore	1	0.6076743	1.6456183	Potholes
Lighthouse Road	East Shore	1	0.6076743	1.6456183	Potholes
Temple Street	Downtown	1	0.6225582	1.6062755	Potholes
Temple Street	Downtown	1	0.6225582	1.6062755	Potholes
Congress Avenue	Hill	2	1.2573469	1.5906509	Potholes
Grove Street	Downtown	1	0.6299576	1.5874084	Potholes
Henry Street	Dixwell	1	0.6402459	1.5618998	Potholes
East Grand Avenue	Fair Haven	1	0.6438653	1.5531198	Potholes
East Grand Avenue	Fair Haven Heights	1	0.6438653	1.5531198	Potholes
River Street	Fair Haven	1	0.6485869	1.5418134	Potholes
State Street	Downtown	1	0.6486321	1.5417060	Potholes
George Street	West River	1	0.6727236	1.4864947	Potholes
Lamberton Street	Hill	1	0.6740861	1.4834900	Potholes
Wolcott Street	Fair Haven	1	0.6762547	1.4787329	Potholes
Grand Avenue	Fair Haven	2	1.3560422	1.4748804	Potholes
Edgewood Avenue	Dwight	1	0.6831305	1.4638493	Potholes
Wintergreen Avenue	West Rock	2	1.3965765	1.4320734	Potholes
South Frontage Road	Hill	1	0.7092947	1.4098511	Potholes
Highland Street	Prospect Hill	1	0.7115617	1.4053594	Potholes



street_name	neighborhood	n_issues	street_length	issues_per_mile	request_type
Conrad Drive	Westville	1	0.7235530	1.3820688	Potholes
Dyer Street	Beaver Hills	1	0.7525483	1.3288183	Potholes
Orange Street	East Rock	1	0.7671879	1.3034616	Potholes
Huntington Street	Prospect Hill	1	0.7780186	1.2853163	Potholes
Grand Avenue	Wooster Square/Mill River	1	0.7896551	1.2663756	Potholes
Front Street	Fair Haven	1	0.8335743	1.1996531	Potholes
Front Street	Fair Haven	1	0.8335743	1.1996531	Potholes
Crown Street	Downtown	1	0.8791276	1.1374913	Potholes
Fairfield Street	Amity	1	0.8798249	1.1365898	Potholes
Townsend Avenue	East Shore	1	0.9019680	1.1086868	Potholes
Legion Avenue	West River	1	0.9213382	1.0853778	Potholes
Legion Avenue	West River	1	0.9213382	1.0853778	Potholes
Bassett Street	Newhallville	1	0.9234430	1.0829039	Potholes
Norton Parkway	Beaver Hills	1	0.9471054	1.0558487	Potholes
Sargent Drive	Long Wharf	1	0.9633777	1.0380145	Potholes
Chapel Street	Westville	1	1.0007034	0.9992971	Potholes
Chapel Street	Wooster Square/Mill River	1	1.0136879	0.9864970	Potholes
Russell Street	Fair Haven Heights	1	1.0493334	0.9529860	Potholes
Fountain Street	Amity	1	1.0550222	0.9478474	Potholes
Peck Street	Fair Haven	1	1.0892966	0.9180236	Potholes
Peck Street	Fair Haven	1	1.0892966	0.9180236	Potholes
Congress Avenue	Hill	1	1.2573469	0.7953254	Potholes
Quinnipiac Avenue	Quinnipiac	1	1.3831448	0.7229901	Potholes
Quinnipiac Avenue	Quinnipiac	1	1.3831448	0.7229901	Potholes
Edgewood Avenue	Edgewood	1	1.5831569	0.6316494	Potholes
Barnett Street	Hill	1	NA	NA	Potholes
Conrad Drive	Hill	1	NA	NA	Potholes
Cross Street	Downtown	3	NA	NA	Potholes
Harding Place	Downtown	1	NA	NA	Potholes
Horsley Avenue	Annex	1	NA	NA	Potholes
Howard Avenue	Long Wharf	2	NA	NA	Potholes
Judith Terrace	Fair Haven Heights	1	NA	NA	Potholes
Long Wharf Drive	Hill	1	NA	NA	Potholes
Main Street	Annex	5	NA	NA	Potholes
Norton Parkway	Edgewood	2	NA	NA	Potholes
Orange Avenue	Hill	1	NA	NA	Potholes
Park Avenue	Edgewood	1	NA	NA	Potholes
Pine Rock Avenue	Beaver Hills	1	NA	NA	Potholes
Prospect Avenue	Downtown	1	NA	NA	Potholes
Sea Street	Long Wharf	1	NA	NA	Potholes
Sea Street	Long Wharf	2	NA	NA	Potholes
Sherman Avenue	Edgewood	1	NA	NA	Potholes
State Street		1	NA	NA	Potholes
University Place	Hill	1	NA	NA	Potholes
Warwick Street	Fair Haven Heights	1	NA	NA	Potholes
West Park Avenue	Downtown	1	NA	NA	Potholes
West Rock Avenue	Downtown	1	NA	NA	Potholes
Whalley Avenue	Dixwell	2	NA	NA	Potholes
Whalley Avenue	Dixwell	11	NA	NA	Potholes
Willow Avenue	East Rock	1	NA	NA	Potholes
Woodland Street	Downtown	1	NA	NA	Potholes

# Private Property Issue



street_name	neighborhood	n_issues	street_length	issues_per_mile	request_type
Pearl Street	Wooster Square/Mill River	1	0.0027277	366.6073596	Private Property Issue
Olive Street	Wooster Square/Mill River	3	0.0236420	126.8930233	Private Property Issue
Lewis Street	Fair Haven	2	0.0293926	68.0442693	Private Property Issue
Whittlesey Avenue	Beaver Hills	6	0.1033689	58.0445278	Private Property Issue
Ellsworth Avenue	West River	4	0.0715905	55.8733084	Private Property Issue
Church Street	Hill	1	0.0185821	53.8151346	Private Property Issue
Batter Terrace	West River	2	0.0400610	49.9238151	Private Property Issue
Lexington Avenue	Fair Haven Heights	29	0.5997140	48.3563868	Private Property Issue
Palmieri Avenue	Quinnipiac	5	0.1117958	44.7243957	Private Property Issue
Compton Street	Dixwell	3	0.0967958	30.9930709	Private Property Issue
Truman Street	Hill	8	0.2601054	30.7567594	Private Property Issue
Nash Street	East Rock	7	0.2373071	29.4976418	Private Property Issue
Dwight Street	West River	1	0.0370083	27.0209352	Private Property Issue
Lynwood Place	Downtown	2	0.0741889	26.9582061	Private Property Issue
Mill River Street	Wooster Square/Mill River	2	0.0765550	26.1249996	Private Property Issue
Huntington Avenue	Annex	3	0.1180665	25.4094010	Private Property Issue
Arden Street	East Shore	3	0.1206380	24.8677844	Private Property Issue
Clinton Avenue	Fair Haven	7	0.2820954	24.8142962	Private Property Issue
Clifton Street	Quinnipiac	1	0.0425857	23.4820467	Private Property Issue
Derby Avenue	Westville	1	0.0451954	22.1261604	Private Property Issue
Blake Street	Westville	3	0.1393396	21.5301249	Private Property Issue
Pearl Street	Downtown	1	0.0473597	21.1149878	Private Property Issue
Dwight Street	Dwight	7	0.3353290	20.8750216	Private Property Issue
Garden Street	Dwight	1	0.0539010	18.5525285	Private Property Issue
Howe Street	Downtown	1	0.0571212	17.5066464	Private Property Issue
Revere Street	Fair Haven Heights	2	0.1153553	17.3377455	Private Property Issue
Hawthorne Road	Quinnipiac	1	0.0593300	16.8548911	Private Property Issue
Arden Street	East Shore	2	0.1206380	16.5785229	Private Property Issue
Kensington Street	Dwight	2	0.1297747	15.4113231	Private Property Issue
Artizan Street	Downtown	1	0.0650558	15.3714217	Private Property Issue
Salem Street	Hill	1	0.0664864	15.0406689	Private Property Issue
King Place	Hill	1	0.0695949	14.3688782	Private Property Issue
Blake Street	Westville	2	0.1393396	14.3534166	Private Property Issue
Hudson Street	Dixwell	1	0.0710989	14.0649082	Private Property Issue
Winthrop Avenue	West River	2	0.1448926	13.8033304	Private Property Issue
Winthrop Avenue	West River	2	0.1448926	13.8033304	Private Property Issue
Lexington Avenue	Fair Haven Heights	8	0.5997140	13.3396929	Private Property Issue
Anita Street	Beaver Hills	3	0.2326573	12.8945004	Private Property Issue
Perkins Street	Fair Haven	1	0.0789482	12.6665357	Private Property Issue

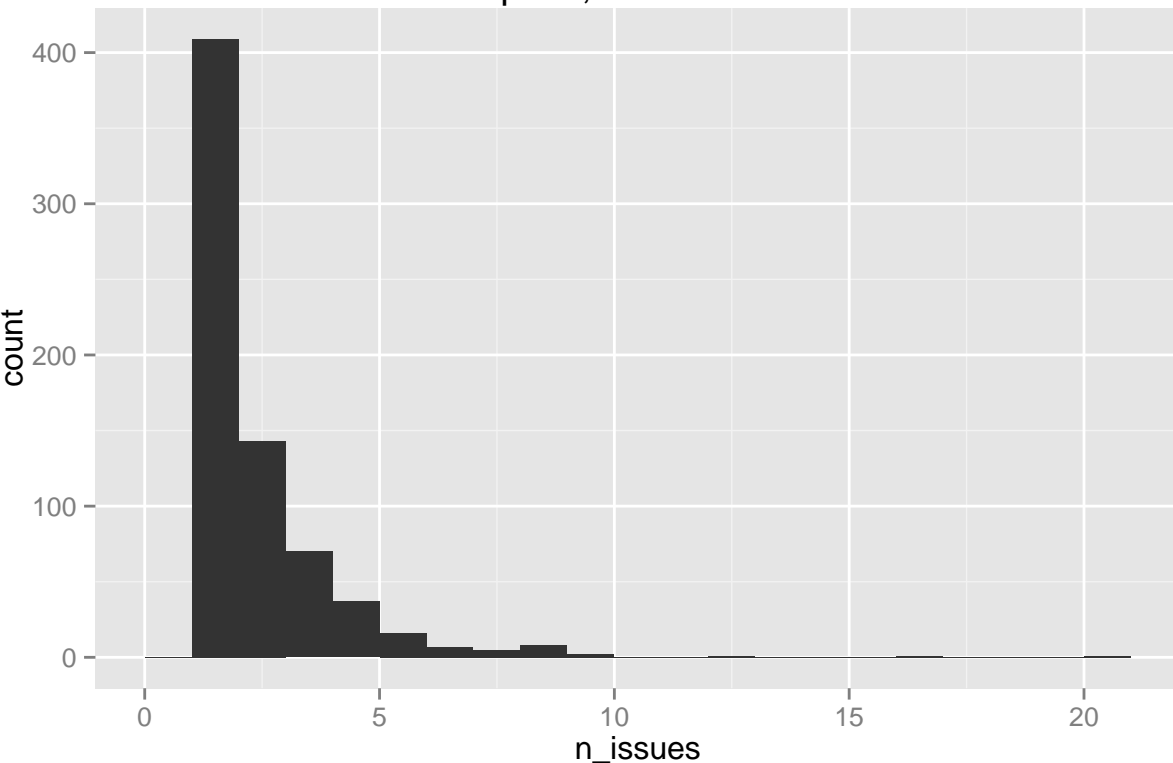
street_name	neighborhood	n_issues	street_length	issues_per_mile	request_type
Stimson Road	Beaver Hills	2	0.1601223	12.4904550	Private Property Issue
Winthrop Avenue	Beaver Hills	4	0.3315126	12.0659075	Private Property Issue
State Street	Wooster Square/Mill River	4	0.3524380	11.3495147	Private Property Issue
Marion Street	East Shore	1	0.0894947	11.1738423	Private Property Issue
Harrison Street	Westville	1	0.0920679	10.8615532	Private Property Issue
Young Street	Beaver Hills	1	0.0923668	10.8264041	Private Property Issue
Sheffield Avenue	Prospect Hill	2	0.1877586	10.6519756	Private Property Issue
Oak Ridge Drive	Quinnipiac	1	0.0960753	10.4085066	Private Property Issue
Compton Street	Dixwell	1	0.0967958	10.3310236	Private Property Issue
Elaine Terrace	Annex	1	0.0973232	10.2750404	Private Property Issue
Olive Street	Downtown	2	0.1956954	10.2199641	Private Property Issue
Mechanic Street	East Rock	2	0.1973588	10.1338270	Private Property Issue
Mechanic Street	East Rock	2	0.1973588	10.1338270	Private Property Issue
Frank Street	Hill	4	0.4057516	9.8582490	Private Property Issue
Norwood Road	Quinnipiac	1	0.1023418	9.7711771	Private Property Issue
Whittlesey Avenue	Beaver Hills	1	0.1033689	9.6740880	Private Property Issue
Winchester Avenue	Dixwell	2	0.2075273	9.6372845	Private Property Issue
Bellevue Road	Beaver Hills	3	0.3176761	9.4435806	Private Property Issue
Fox Street	Fair Haven	1	0.1067534	9.3673870	Private Property Issue
Rock View Terrace	Beaver Hills	1	0.1081605	9.2455219	Private Property Issue
Cave Street	Newhallville	1	0.1085096	9.2157784	Private Property Issue
Cedar Hill Avenue	East Rock	1	0.1098873	9.1002365	Private Property Issue
Greenwich Avenue	Hill	2	0.2219064	9.0128110	Private Property Issue
Rosewood Avenue	Fair Haven Heights	1	0.1120488	8.9246829	Private Property Issue
Edgewood Avenue	Dwight	6	0.6831305	8.7830955	Private Property Issue
Dover Street	Fair Haven	3	0.3421907	8.7670416	Private Property Issue
Valley Street	Westville	1	0.1141193	8.7627594	Private Property Issue
State Street	Wooster Square/Mill River	3	0.3524380	8.5121361	Private Property Issue
Elliot Street	Hill	1	0.1242936	8.0454694	Private Property Issue
Elliot Street	Hill	1	0.1242936	8.0454694	Private Property Issue
Farren Avenue	Annex	1	0.1280419	7.8099446	Private Property Issue
Nelson Street	East Shore	1	0.1281936	7.8007019	Private Property Issue
Newhall Street	Newhallville	2	0.2573993	7.7700287	Private Property Issue
Pond Street	Newhallville	2	0.2664687	7.5055720	Private Property Issue
Ray Road	Westville	3	0.4009101	7.4829743	Private Property Issue
Chapel Street	Downtown	8	1.0692090	7.4821667	Private Property Issue
Elmer Street	East Shore	1	0.1336956	7.4796795	Private Property Issue
Ellsworth Avenue	Edgewood	2	0.2692809	7.4271874	Private Property Issue
Elizabeth Ann Drive	East Shore	1	0.1353908	7.3860253	Private Property Issue
Pearl Street	East Rock	2	0.2708955	7.3829202	Private Property Issue
Harding Place	Newhallville	1	0.1355659	7.3764866	Private Property Issue
1st Avenue	Fair Haven Heights	1	0.1381223	7.2399590	Private Property Issue
Stevens Street	Hill	1	0.1393639	7.1754596	Private Property Issue
Hyde Street	East Shore	1	0.1399378	7.1460343	Private Property Issue
Clinton Avenue	Fair Haven	2	0.2820954	7.0897989	Private Property Issue
Foxon Street	Fair Haven Heights	1	0.1420720	7.0386827	Private Property Issue
Woodward Avenue	Annex	3	0.4303357	6.9713010	Private Property Issue
Winthrop Avenue	West River	1	0.1448926	6.9016652	Private Property Issue
Church Street	Downtown	3	0.4395389	6.8253350	Private Property Issue
Lexington Avenue	Fair Haven Heights	4	0.5997140	6.6698465	Private Property Issue
Orange Street	East Rock	5	0.7671879	6.5173082	Private Property Issue
Park Street	Downtown	2	0.3078484	6.4967048	Private Property Issue
Hubinger Street	Edgewood	1	0.1560082	6.4099175	Private Property Issue
State Street	East Rock	2	0.3186086	6.2772941	Private Property Issue
Lincoln Street	Downtown	1	0.1644848	6.0795878	Private Property Issue
Downing Street	Fair Haven	1	0.1697196	5.8920722	Private Property Issue
Whitney Avenue	Downtown	1	0.1703607	5.8698968	Private Property Issue
Whitney Avenue	Downtown	1	0.1703607	5.8698968	Private Property Issue
Terrace Street	Annex	1	0.1756267	5.6938952	Private Property Issue
Eld Street	Downtown	1	0.1776704	5.6284003	Private Property Issue
High Street	Downtown	2	0.3592231	5.5675710	Private Property Issue
Cedar Street	Hill	2	0.3605580	5.5469581	Private Property Issue
Eastern Street	Fair Haven Heights	2	0.3622149	5.5215844	Private Property Issue
Foster Street	East Rock	2	0.3627332	5.5136945	Private Property Issue

street_name	neighborhood	n_issues	street_length	issues_per_mile	request_type
Lyon Street	Wooster Square/Mill River	1	0.1832697	5.4564386	Private Property Issue
Whalley Avenue	Westville	3	0.5515371	5.4393437	Private Property Issue
Winthrop Avenue	Edgewood	1	0.1845038	5.4199419	Private Property Issue
Winthrop Avenue	Edgewood	1	0.1845038	5.4199419	Private Property Issue
Quinnipiac Avenue	Fair Haven Heights	3	0.5547728	5.4076194	Private Property Issue
Sheffield Avenue	Prospect Hill	1	0.1877586	5.3259878	Private Property Issue
4th Street	Hill	1	0.1878715	5.3227859	Private Property Issue
4th Street	Hill	1	0.1878715	5.3227859	Private Property Issue
Winchester Avenue	Newhallville	1	0.1883980	5.3079117	Private Property Issue
Winchester Avenue	Newhallville	1	0.1883980	5.3079117	Private Property Issue
West Hazel Street	Newhallville	1	0.1914355	5.2236928	Private Property Issue
Orange Street	Downtown	3	0.5766699	5.2022832	Private Property Issue
Woodward Avenue	East Shore	3	0.5838340	5.1384471	Private Property Issue
Bishop Street	East Rock	3	0.5907038	5.0786878	Private Property Issue
Chapel Street	Edgewood	3	0.5999659	5.0002844	Private Property Issue
Chapel Street	Edgewood	3	0.5999659	5.0002844	Private Property Issue
Frank Street	Hill	2	0.4057516	4.9291245	Private Property Issue
Orchard Street	Dwight	1	0.2057226	4.8609135	Private Property Issue
Wall Street	Downtown	3	0.6197135	4.8409467	Private Property Issue
Howard Street	Fair Haven Heights	1	0.2066037	4.8401848	Private Property Issue
Howard Street	Fair Haven Heights	1	0.2066037	4.8401848	Private Property Issue
Winchester Avenue	Prospect Hill	1	0.2070795	4.8290643	Private Property Issue
Forest Road	Westville	2	0.4252357	4.7032739	Private Property Issue
Eagle Street	East Rock	1	0.2153659	4.6432616	Private Property Issue
State Street	Downtown	3	0.6486321	4.6251180	Private Property Issue
Gibbs Street	Newhallville	1	0.2178462	4.5903955	Private Property Issue
Lenox Street	Fair Haven Heights	2	0.4395843	4.5497529	Private Property Issue
Raynham Road	East Shore	1	0.2223489	4.4974365	Private Property Issue
Edgewood Avenue	Dwight	3	0.6831305	4.3915478	Private Property Issue
Dorman Street	Newhallville	1	0.2283221	4.3797776	Private Property Issue
Beverly Road	Amity	1	0.2312253	4.3247859	Private Property Issue
Anita Street	Beaver Hills	1	0.2326573	4.2981668	Private Property Issue
Nash Street	East Rock	1	0.2373071	4.2139488	Private Property Issue
Goffe Street	Dixwell	3	0.7134917	4.2046741	Private Property Issue
Hervey Street	East Shore	1	0.2409162	4.1508205	Private Property Issue
Wooster Street	Wooster Square/Mill River	2	0.4859004	4.1160700	Private Property Issue
Central Avenue	Westville	2	0.4902698	4.0793866	Private Property Issue
Alston Avenue	Westville	1	0.2456260	4.0712305	Private Property Issue
Mansfield Street	Prospect Hill	1	0.2473215	4.0433198	Private Property Issue
Concord Street	East Shore	2	0.4973774	4.0210912	Private Property Issue
Howard Avenue	Hill	3	0.7518806	3.9899954	Private Property Issue
Quinnipiac Avenue	Annex	1	0.2533323	3.9473853	Private Property Issue
Clark Street	East Rock	1	0.2535524	3.9439575	Private Property Issue
Clark Street	East Rock	1	0.2535524	3.9439575	Private Property Issue
Winthrop Avenue	Hill	1	0.2556894	3.9109949	Private Property Issue
Newhall Street	Newhallville	1	0.2573993	3.8850143	Private Property Issue
Audubon Street	Downtown	1	0.2578558	3.8781371	Private Property Issue
Grafton Street	Fair Haven	2	0.5334183	3.7494026	Private Property Issue
Summit Street	Fair Haven Heights	1	0.2704750	3.6972000	Private Property Issue
Summit Street	Fair Haven Heights	1	0.2704750	3.6972000	Private Property Issue
South Water Street	Hill	1	0.2730207	3.6627262	Private Property Issue
Dixwell Avenue	Newhallville	1	0.2788937	3.5855960	Private Property Issue
Dixwell Avenue	Dixwell	1	0.2801822	3.5691063	Private Property Issue
Whittier Road	Westville	1	0.2876263	3.4767340	Private Property Issue
Whalley Avenue	Edgewood	2	0.5833796	3.4282994	Private Property Issue
Orchard Street	Dixwell	1	0.3026640	3.3039933	Private Property Issue
Park Street	Downtown	1	0.3078484	3.2483524	Private Property Issue
Pierpont Street	Fair Haven	1	0.3100685	3.2250940	Private Property Issue
Lilac Street	Newhallville	1	0.3101706	3.2240319	Private Property Issue
East Street	Wooster Square/Mill River	1	0.3109830	3.2156098	Private Property Issue
East Street	Wooster Square/Mill River	1	0.3109830	3.2156098	Private Property Issue
Hemlock Road	Westville	1	0.3148510	3.1761054	Private Property Issue
Bellevue Road	Beaver Hills	1	0.3176761	3.1478602	Private Property Issue
Poplar Street	Fair Haven	1	0.3208611	3.1166137	Private Property Issue

street_name	neighborhood	n_issues	street_length	issues_per_mile	request_type
East Grand Avenue	Fair Haven Heights	2	0.6438653	3.1062395	Private Property Issue
Bradley Street	Downtown	1	0.3305096	3.0256310	Private Property Issue
Kendall Street	Annex	1	0.3344871	2.9896516	Private Property Issue
Sherman Avenue	Dixwell	1	0.3360421	2.9758180	Private Property Issue
Townsend Avenue	Annex	1	0.3407540	2.9346680	Private Property Issue
Townsend Avenue	Annex	1	0.3407540	2.9346680	Private Property Issue
Quinnipiac Avenue	Quinnipiac	4	1.3831448	2.8919603	Private Property Issue
Market Street	Fair Haven	1	0.3474226	2.8783385	Private Property Issue
Court Street	Downtown	1	0.3482619	2.8714022	Private Property Issue
Blake Street	West Rock	1	0.3511233	2.8480028	Private Property Issue
Lawrence Street	East Rock	2	0.7099764	2.8169950	Private Property Issue
Chapel Street	Downtown	3	1.0692090	2.8058125	Private Property Issue
Cedar Street	Hill	1	0.3605580	2.7734790	Private Property Issue
Cedar Street	Hill	1	0.3605580	2.7734790	Private Property Issue
Girard Avenue	East Shore	1	0.3667646	2.7265442	Private Property Issue
Girard Avenue	East Shore	1	0.3667646	2.7265442	Private Property Issue
James Street	Fair Haven	1	0.3708896	2.6962204	Private Property Issue
West Street	Hill	1	0.3710308	2.6951943	Private Property Issue
Blatchley Avenue	Fair Haven	1	0.3811083	2.6239262	Private Property Issue
Diamond Street	Beaver Hills	1	0.3817897	2.6192428	Private Property Issue
Prospect Street	Prospect Hill	1	0.3842830	2.6022488	Private Property Issue
Rock Creek Road	Amity	1	0.3951398	2.5307501	Private Property Issue
Shelton Avenue	Newhallville	1	0.3973607	2.5166052	Private Property Issue
York Street	Downtown	1	0.4029923	2.4814372	Private Property Issue
Frank Street	Hill	1	0.4057516	2.4645622	Private Property Issue
Stuyvesant Avenue	East Shore	1	0.4115464	2.4298596	Private Property Issue
Alden Avenue	Westville	1	0.4243344	2.3566321	Private Property Issue
Alden Avenue	Westville	1	0.4243344	2.3566321	Private Property Issue
Ellsworth Avenue	Beaver Hills	1	0.4252091	2.3517841	Private Property Issue
Forest Road	Westville	1	0.4252357	2.3516370	Private Property Issue
Putnam Street	Hill	1	0.4254057	2.3506974	Private Property Issue
State Street	Fair Haven	1	0.4260978	2.3468792	Private Property Issue
Woolsey Street	Fair Haven	1	0.4261201	2.3467564	Private Property Issue
Church Street	Downtown	1	0.4395389	2.2751117	Private Property Issue
Lenox Street	Fair Haven Heights	1	0.4395843	2.2748765	Private Property Issue
Lenox Street	Fair Haven Heights	1	0.4395843	2.2748765	Private Property Issue
Hemingway Street	Fair Haven Heights	1	0.4424296	2.2602466	Private Property Issue
Canner Street	Prospect Hill	1	0.4435559	2.2545071	Private Property Issue
Edgewood Avenue	Westville	2	0.9198778	2.1742017	Private Property Issue
Whalley Avenue	Amity	2	0.9397124	2.1283108	Private Property Issue
Hall Street	East Shore	1	0.4851018	2.0614229	Private Property Issue
Hall Street	East Shore	1	0.4851018	2.0614229	Private Property Issue
Central Avenue	Westville	1	0.4902698	2.0396933	Private Property Issue
Concord Street	East Shore	1	0.4973774	2.0105456	Private Property Issue
Concord Street	East Shore	1	0.4973774	2.0105456	Private Property Issue
Chapel Street	Wooster Square/Mill River	2	1.0136879	1.9729939	Private Property Issue
Linden Street	East Rock	1	0.5086579	1.9659581	Private Property Issue
Willow Street	East Rock	2	1.0397909	1.9234636	Private Property Issue
Willow Street	East Rock	2	1.0397909	1.9234636	Private Property Issue
Division Street	Newhallville	1	0.5201737	1.9224347	Private Property Issue
Cove Street	East Shore	1	0.5240122	1.9083524	Private Property Issue
Russell Street	Fair Haven Heights	2	1.0493334	1.9059720	Private Property Issue
Russell Street	Fair Haven Heights	2	1.0493334	1.9059720	Private Property Issue
Fountain Street	Amity	2	1.0550222	1.8956947	Private Property Issue
Grafton Street	Fair Haven	1	0.5334183	1.8747013	Private Property Issue
Trumbull Street	Downtown	1	0.5370371	1.8620687	Private Property Issue
Ivy Street	Newhallville	1	0.5532220	1.8075925	Private Property Issue
Ivy Street	Newhallville	1	0.5532220	1.8075925	Private Property Issue
Quinnipiac Avenue	Fair Haven Heights	1	0.5547728	1.8025398	Private Property Issue
Webster Street	Dixwell	1	0.5700412	1.7542592	Private Property Issue
Weybosset Street	Quinnipiac	1	0.5705584	1.7526690	Private Property Issue
Stevenson Road	Westville	1	0.5723197	1.7472751	Private Property Issue
Hazel Street	Newhallville	1	0.5753380	1.7381088	Private Property Issue
Orange Street	Downtown	1	0.5766699	1.7340944	Private Property Issue

street_name	neighborhood	n_issues	street_length	issues_per_mile	request_type
Whalley Avenue	Edgewood	1	0.5833796	1.7141497	Private Property Issue
Munson Street	Dixwell	1	0.5891622	1.6973255	Private Property Issue
Temple Street	Downtown	1	0.6225582	1.6062755	Private Property Issue
Valley Street	Amity	1	0.6360963	1.5720890	Private Property Issue
Henry Street	Dixwell	1	0.6402459	1.5618998	Private Property Issue
Maple Street	Edgewood	1	0.6464157	1.5469922	Private Property Issue
State Street	Downtown	1	0.6486321	1.5417060	Private Property Issue
State Street	Downtown	1	0.6486321	1.5417060	Private Property Issue
George Street	West River	1	0.6727236	1.4864947	Private Property Issue
Lamberton Street	Hill	1	0.6740861	1.4834900	Private Property Issue
Wolcott Street	Fair Haven	1	0.6762547	1.4787329	Private Property Issue
Edgewood Avenue	Dwight	1	0.6831305	1.4638493	Private Property Issue
West Elm Street	Westville	1	0.7095281	1.4093875	Private Property Issue
West Elm Street	Westville	1	0.7095281	1.4093875	Private Property Issue
Fort Hale Road	East Shore	1	0.7290797	1.3715921	Private Property Issue
Dyer Street	Beaver Hills	1	0.7525483	1.3288183	Private Property Issue
Chatham Street	Fair Haven	1	0.7696219	1.2993393	Private Property Issue
Clifton Street	Fair Haven Heights	1	0.7734665	1.2928809	Private Property Issue
Clifton Street	Fair Haven Heights	1	0.7734665	1.2928809	Private Property Issue
Front Street	Fair Haven	1	0.8335743	1.1996531	Private Property Issue
Front Street	Fair Haven	1	0.8335743	1.1996531	Private Property Issue
Elm Street	Downtown	1	0.8568449	1.1670723	Private Property Issue
Elm Street	Downtown	1	0.8568449	1.1670723	Private Property Issue
Chapel Street	Fair Haven	1	0.8931023	1.1196926	Private Property Issue
Chapel Street	Fair Haven	1	0.8931023	1.1196926	Private Property Issue
Pine Street	Fair Haven	1	0.8963490	1.1156369	Private Property Issue
Pine Street	Fair Haven	1	0.8963490	1.1156369	Private Property Issue
Townsend Avenue	East Shore	1	0.9019680	1.1086868	Private Property Issue
Townsend Avenue	East Shore	1	0.9019680	1.1086868	Private Property Issue
Townsend Avenue	East Shore	1	0.9019680	1.1086868	Private Property Issue
Exchange Street	Fair Haven	1	0.9840836	1.0161738	Private Property Issue
Chapel Street	Westville	1	1.0007034	0.9992971	Private Property Issue
Chapel Street	Wooster Square/Mill River	1	1.0136879	0.9864970	Private Property Issue
Willow Street	East Rock	1	1.0397909	0.9617318	Private Property Issue
Chapel Street	Downtown	1	1.0692090	0.9352708	Private Property Issue
Lombard Street	Fair Haven	1	1.1650639	0.8583220	Private Property Issue
Lombard Street	Fair Haven	1	1.1650639	0.8583220	Private Property Issue
Columbus Avenue	Hill	1	1.3543179	0.7383791	Private Property Issue
Grand Avenue	Fair Haven	1	1.3560422	0.7374402	Private Property Issue
Quinnipiac Avenue	Quinnipiac	1	1.3831448	0.7229901	Private Property Issue
Edgewood Avenue	Edgewood	1	1.5831569	0.6316494	Private Property Issue
Edgewood Avenue	Edgewood	1	1.5831569	0.6316494	Private Property Issue
Elliot Street	Downtown	5	NA	NA	Private Property Issue
Main Street	Annex	1	NA	NA	Private Property Issue
Main Street	East Rock	1	NA	NA	Private Property Issue
Sherman Avenue	Beaver Hills	3	NA	NA	Private Property Issue
Sherman Avenue	Edgewood	1	NA	NA	Private Property Issue
State Street		1	NA	NA	Private Property Issue
State Street		1	NA	NA	Private Property Issue
Townsend Street	Downtown	1	NA	NA	Private Property Issue
Whalley Avenue	Dixwell	1	NA	NA	Private Property Issue
Winthrop Avenue	Downtown	1	NA	NA	Private Property Issue

## Public Space, Streets and Drains



street_name	neighborhood	n_issues	street_length	issues_per_mile	request_type
Spring Street	Hill	3	0.0237186	126.4827529	Public Space, Streets and Drains
Hughes Place	Wooster Square/Mill River	2	0.0227045	88.0882633	Public Space, Streets and Drains
Cove Place	East Shore	1	0.0114069	87.6662651	Public Space, Streets and Drains
West Hills Road	Amity	2	0.0228917	87.3680074	Public Space, Streets and Drains
Ferry Street	Annex	1	0.0128029	78.1074460	Public Space, Streets and Drains
Court Street	Wooster Square/Mill River	7	0.0963123	72.6802480	Public Space, Streets and Drains
Pardee Place	Amity	1	0.0156728	63.8048027	Public Space, Streets and Drains
Pearl Street	Downtown	3	0.0473597	63.3449633	Public Space, Streets and Drains
Emerson Street	Amity	2	0.0346027	57.7989964	Public Space, Streets and Drains
Emerson Street	Westville	4	0.0744940	53.6955797	Public Space, Streets and Drains
Bradley Street	East Rock	2	0.0382562	52.2791273	Public Space, Streets and Drains
Wooster Place	Wooster Square/Mill River	2	0.0389794	51.3091148	Public Space, Streets and Drains
Bradley Street	Wooster Square/Mill River	2	0.0420887	47.5187293	Public Space, Streets and Drains
Whalley Avenue	Downtown	1	0.0213219	46.9000630	Public Space, Streets and Drains
Olive Street	Wooster Square/Mill River	1	0.0236420	42.2976744	Public Space, Streets and Drains
Olive Street	Wooster Square/Mill River	1	0.0236420	42.2976744	Public Space, Streets and Drains
Spring Street	Hill	1	0.0237186	42.1609176	Public Space, Streets and Drains
Pequot Street	Fair Haven Heights	1	0.0241239	41.4526343	Public Space, Streets and Drains
James Street	Wooster Square/Mill River	1	0.0243232	41.1129753	Public Space, Streets and Drains
Emerson Street	Westville	3	0.0744940	40.2716848	Public Space, Streets and Drains
Boston Avenue	Annex	2	0.0503483	39.7233055	Public Space, Streets and Drains
Miller Street	West River	1	0.0258352	38.7068580	Public Space, Streets and Drains
Jefferson Street	Wooster Square/Mill River	2	0.0527551	37.9110565	Public Space, Streets and Drains
Eden Street	East Shore	4	0.1097586	36.4436044	Public Space, Streets and Drains
Howe Street	Downtown	2	0.0571212	35.0132928	Public Space, Streets and Drains
Pleasant Street	East Rock	3	0.0862263	34.7921630	Public Space, Streets and Drains
Uriah Street	East Shore	3	0.0902431	33.2435501	Public Space, Streets and Drains
Arden Street	East Shore	4	0.1206380	33.1570459	Public Space, Streets and Drains
Dayton Street	Amity	1	0.0301614	33.1549230	Public Space, Streets and Drains
Lyon Street	Wooster Square/Mill River	6	0.1832697	32.7386313	Public Space, Streets and Drains
Winthrop Avenue	Edgewood	6	0.1845038	32.5196513	Public Space, Streets and Drains
Legion Avenue	Hill	1	0.0332885	30.0404188	Public Space, Streets and Drains
Hallock Avenue	Long Wharf	1	0.0344343	29.0408458	Public Space, Streets and Drains
Hallock Avenue	Long Wharf	1	0.0344343	29.0408458	Public Space, Streets and Drains
Anthony Drive	East Shore	1	0.0349872	28.5818625	Public Space, Streets and Drains
Benton Street	Amity	2	0.0723354	27.6489927	Public Space, Streets and Drains
Lines Street	Hill	2	0.0736415	27.1585869	Public Space, Streets and Drains
Roosevelt Street	Quinnipiac	2	0.0770411	25.9601860	Public Space, Streets and Drains
Platt Street	Dwight	2	0.0771797	25.9135623	Public Space, Streets and Drains

street_name	neighborhood	n_issues	street_length	issues_per_mile	request_type
Academy Street	Wooster Square/Mill River	1	0.0387836	25.7841162	Public Space, Streets and Drains
Ocean View Street	East Shore	3	0.1174109	25.5512847	Public Space, Streets and Drains
Huntington Avenue	Annex	3	0.1180665	25.4094010	Public Space, Streets and Drains
Townsend Street	Dixwell	1	0.0396589	25.2150208	Public Space, Streets and Drains
Townsend Street	Dixwell	1	0.0396589	25.2150208	Public Space, Streets and Drains
Batter Terrace	West River	1	0.0400610	24.9619075	Public Space, Streets and Drains
Brown Street	Wooster Square/Mill River	1	0.0407280	24.5531501	Public Space, Streets and Drains
Clarendon Street	East Shore	2	0.0830785	24.0736262	Public Space, Streets and Drains
Roydon Road	Beaver Hills	4	0.1686189	23.7221303	Public Space, Streets and Drains
Clifton Street	Quinnipiac	1	0.0425857	23.4820467	Public Space, Streets and Drains
Whitney Avenue	Downtown	4	0.1703607	23.4795872	Public Space, Streets and Drains
Goodyear Street	Newhallville	2	0.0872803	22.9146817	Public Space, Streets and Drains
Whitney Avenue	Prospect Hill	5	0.2216697	22.5560874	Public Space, Streets and Drains
Greenwich Avenue	Hill	5	0.2219064	22.5320274	Public Space, Streets and Drains
Huntington Road	East Shore	1	0.0451659	22.1406167	Public Space, Streets and Drains
Greenwood Street	West River	2	0.0912420	21.9197282	Public Space, Streets and Drains
Greenwood Street	West River	2	0.0912420	21.9197282	Public Space, Streets and Drains
Beers Street	Dwight	3	0.1368874	21.9158160	Public Space, Streets and Drains
Harrison Street	Westville	2	0.0920679	21.7231064	Public Space, Streets and Drains
Pearl Street	Downtown	1	0.0473597	21.1149878	Public Space, Streets and Drains
Porter Street	West River	2	0.0951061	21.0291388	Public Space, Streets and Drains
Winthrop Avenue	West River	3	0.1448926	20.7049956	Public Space, Streets and Drains
Ira Street	East Shore	1	0.0490369	20.3928155	Public Space, Streets and Drains
Alston Avenue	Westville	5	0.2456260	20.3561527	Public Space, Streets and Drains
Mechanic Street	East Rock	4	0.1973588	20.2676540	Public Space, Streets and Drains
West Prospect Street	Amity	1	0.0511811	19.5384717	Public Space, Streets and Drains
West Prospect Street	Amity	1	0.0511811	19.5384717	Public Space, Streets and Drains
Audubon Street	Downtown	5	0.2578558	19.3906857	Public Space, Streets and Drains
Pendleton Street	Edgewood	4	0.2065789	19.3630647	Public Space, Streets and Drains
Humphrey Street	Fair Haven	2	0.1040214	19.2268080	Public Space, Streets and Drains
Chapel Street	Downtown	20	1.0692090	18.7054167	Public Space, Streets and Drains
Runo Terrace	Fair Haven Heights	1	0.0535262	18.6824482	Public Space, Streets and Drains
Tilton Street	Dixwell	3	0.1608027	18.6563981	Public Space, Streets and Drains
Garden Street	Dwight	1	0.0539010	18.5525285	Public Space, Streets and Drains
Ashmun Street	Downtown	1	0.0540948	18.4860699	Public Space, Streets and Drains
Pearl Street	East Rock	5	0.2708955	18.4573006	Public Space, Streets and Drains
Richmond Avenue	Westville	2	0.1094124	18.2794643	Public Space, Streets and Drains
Eden Street	East Shore	2	0.1097586	18.2218022	Public Space, Streets and Drains
Church Street	Downtown	8	0.4395389	18.2008933	Public Space, Streets and Drains
Church Street	Downtown	8	0.4395389	18.2008933	Public Space, Streets and Drains
Whitney Avenue	Prospect Hill	4	0.2216697	18.0448699	Public Space, Streets and Drains
Townsend Avenue	East Shore	16	0.9019680	17.7389881	Public Space, Streets and Drains
Howe Street	Downtown	1	0.0571212	17.5066464	Public Space, Streets and Drains
York Street	Downtown	7	0.4029923	17.3700607	Public Space, Streets and Drains
Button Street	Hill	2	0.1170219	17.0908179	Public Space, Streets and Drains
Hawthorne Road	Quinnipiac	1	0.0593300	16.8548911	Public Space, Streets and Drains
Russell Street	Annex	1	0.0595369	16.7962961	Public Space, Streets and Drains
Mansion Street	East Shore	1	0.0602345	16.6017843	Public Space, Streets and Drains
Mansion Street	East Shore	1	0.0602345	16.6017843	Public Space, Streets and Drains
Arden Street	East Shore	2	0.1206380	16.5785229	Public Space, Streets and Drains
Redfield Street	Hill	2	0.1229751	16.2634566	Public Space, Streets and Drains
Lilac Street	Newhallville	5	0.3101706	16.1201597	Public Space, Streets and Drains
Davis Street	Amity	2	0.1265928	15.7986853	Public Space, Streets and Drains
Dell Drive	Quinnipiac	1	0.0636038	15.7223358	Public Space, Streets and Drains
State Street	East Rock	5	0.3186086	15.6932352	Public Space, Streets and Drains
Marvel Road	Westville	2	0.1276762	15.6646258	Public Space, Streets and Drains
Orange Street	East Rock	12	0.7671879	15.6415398	Public Space, Streets and Drains
Carroll Street	Fair Haven Heights	1	0.0639655	15.6334279	Public Space, Streets and Drains
Vista Terrace	Westville	2	0.1280661	15.6169308	Public Space, Streets and Drains
Orange Street	Downtown	9	0.5766699	15.6068496	Public Space, Streets and Drains
Chestnut Street	Wooster Square/Mill River	1	0.0645434	15.4934467	Public Space, Streets and Drains
Day Street	West River	1	0.0647112	15.4532780	Public Space, Streets and Drains
Union Avenue	Hill	3	0.1949188	15.3910262	Public Space, Streets and Drains
Artizan Street	Downtown	1	0.0650558	15.3714217	Public Space, Streets and Drains



street_name	neighborhood	n_issues	street_length	issues_per_mile	request_type
Mechanic Street	East Rock	3	0.1973588	15.2007405	Public Space, Streets and Drains
Salem Street	Hill	1	0.0664864	15.0406689	Public Space, Streets and Drains
Chapel Street	West River	3	0.2004394	14.9671150	Public Space, Streets and Drains
Trumbull Street	Downtown	8	0.5370371	14.8965499	Public Space, Streets and Drains
Elizabeth Ann Drive	East Shore	2	0.1353908	14.7720507	Public Space, Streets and Drains
Elizabeth Ann Drive	East Shore	2	0.1353908	14.7720507	Public Space, Streets and Drains
Mead Street	West River	1	0.0682377	14.6546617	Public Space, Streets and Drains
Quinnipiac Avenue	Fair Haven Heights	8	0.5547728	14.4203185	Public Space, Streets and Drains
Dixwell Avenue	Newhallville	4	0.2788937	14.3423840	Public Space, Streets and Drains
Dixwell Avenue	Newhallville	4	0.2788937	14.3423840	Public Space, Streets and Drains
Ferry Street	Fair Haven	8	0.5579110	14.3392034	Public Space, Streets and Drains
Clinton Avenue	Fair Haven	4	0.2820954	14.1795978	Public Space, Streets and Drains
Foxon Street	Fair Haven Heights	2	0.1420720	14.0773654	Public Space, Streets and Drains
Oakley Street	Annex	2	0.1421289	14.0717328	Public Space, Streets and Drains
Hudson Street	Dixwell	1	0.0710989	14.0649082	Public Space, Streets and Drains
Hilltop Road	Amity	2	0.1426086	14.0243962	Public Space, Streets and Drains
Butler Street	Newhallville	2	0.1445040	13.8404460	Public Space, Streets and Drains
Lander Street	Newhallville	1	0.0732855	13.6452718	Public Space, Streets and Drains
Chamberlain Place	Annex	1	0.0748297	13.3636733	Public Space, Streets and Drains
Lexington Avenue	Fair Haven Heights	8	0.5997140	13.3396929	Public Space, Streets and Drains
Tyler Street	West River	1	0.0755413	13.2377838	Public Space, Streets and Drains
Arch Street	Hill	2	0.1525654	13.1091352	Public Space, Streets and Drains
County Street	Dixwell	3	0.2289977	13.1005663	Public Space, Streets and Drains
Mill River Street	Wooster Square/Mill River	1	0.0765550	13.0624998	Public Space, Streets and Drains
Birch Drive	Westville	1	0.0767624	13.0272081	Public Space, Streets and Drains
Roosevelt Street	Quinnipiac	1	0.0770411	12.9800930	Public Space, Streets and Drains
Beverly Road	Amity	3	0.2312253	12.9743576	Public Space, Streets and Drains
Shelton Avenue	Newhallville	5	0.3973607	12.5830260	Public Space, Streets and Drains
Dickerman Street	Dixwell	3	0.2394817	12.5270510	Public Space, Streets and Drains
Hervey Street	East Shore	3	0.2409162	12.4524616	Public Space, Streets and Drains
Tilton Street	Dixwell	2	0.1608027	12.4375987	Public Space, Streets and Drains
Upson Terrace	Annex	1	0.0804239	12.4341172	Public Space, Streets and Drains
Spencer Place	Westville	1	0.0806654	12.3968938	Public Space, Streets and Drains
Myron Street	East Shore	4	0.3229276	12.3866788	Public Space, Streets and Drains
Lincoln Street	Downtown	2	0.1644848	12.1591757	Public Space, Streets and Drains
Concord Street	East Shore	6	0.4973774	12.0632735	Public Space, Streets and Drains
Howard Avenue	Hill	9	0.7518806	11.9699863	Public Space, Streets and Drains
Clark Street	East Rock	3	0.2535524	11.8318726	Public Space, Streets and Drains
Day Street	Dwight	1	0.0849743	11.7682695	Public Space, Streets and Drains
Newhall Street	Newhallville	3	0.2573993	11.6550430	Public Space, Streets and Drains
Hallock Avenue	Hill	2	0.1719505	11.6312520	Public Space, Streets and Drains
Crofton Street	Annex	2	0.1744649	11.4636262	Public Space, Streets and Drains
Goodyear Street	Newhallville	1	0.0872803	11.4573409	Public Space, Streets and Drains
Plymouth Street	Hill	2	0.1755070	11.3955575	Public Space, Streets and Drains
Shepard Street	Newhallville	1	0.0877542	11.3954634	Public Space, Streets and Drains
Shepard Street	Newhallville	1	0.0877542	11.3954634	Public Space, Streets and Drains
Sherman Avenue	Dwight	2	0.1757774	11.3780285	Public Space, Streets and Drains
State Street	Wooster Square/Mill River	4	0.3524380	11.3495147	Public Space, Streets and Drains
Pine Rock Avenue	West Rock	1	0.0881221	11.3478929	Public Space, Streets and Drains
Eld Street	Downtown	2	0.1776704	11.2568006	Public Space, Streets and Drains
West Park Avenue	Edgewood	3	0.2679796	11.1948832	Public Space, Streets and Drains
Ellsworth Avenue	Edgewood	3	0.2692809	11.1407811	Public Space, Streets and Drains
Osborn Avenue	Beaver Hills	4	0.3592668	11.1337877	Public Space, Streets and Drains
South Water Street	Hill	3	0.2730207	10.9881785	Public Space, Streets and Drains
Greenwood Street	West River	1	0.0912420	10.9598641	Public Space, Streets and Drains
Welcome Street	Fair Haven Heights	1	0.0917225	10.9024454	Public Space, Streets and Drains
Cabot Street	Annex	1	0.0918249	10.8902967	Public Space, Streets and Drains
Cabot Street	Annex	1	0.0918249	10.8902967	Public Space, Streets and Drains
Harrison Street	Westville	1	0.0920679	10.8615532	Public Space, Streets and Drains
Loomis Place	Prospect Hill	1	0.0933225	10.7155245	Public Space, Streets and Drains
Robertson Street	Fair Haven Heights	1	0.0935506	10.6894016	Public Space, Streets and Drains
Whitney Avenue	East Rock	4	0.3779844	10.5824467	Public Space, Streets and Drains
Porter Street	West River	1	0.0951061	10.5145694	Public Space, Streets and Drains
Leila Street	Fair Haven Heights	1	0.0953874	10.4835662	Public Space, Streets and Drains

street_name	neighborhood	n_issues	street_length	issues_per_mile	request_type
Oak Ridge Drive	Quinnipiac	1	0.0960753	10.4085066	Public Space, Streets and Drains
Oak Ridge Drive	Quinnipiac	1	0.0960753	10.4085066	Public Space, Streets and Drains
Dean Street	East Shore	3	0.2898090	10.3516444	Public Space, Streets and Drains
Elaine Terrace	Annex	1	0.0973232	10.2750404	Public Space, Streets and Drains
College Street	Hill	1	0.0974500	10.2616725	Public Space, Streets and Drains
Central Avenue	Westville	5	0.4902698	10.1984665	Public Space, Streets and Drains
Rock Creek Road	Amity	4	0.3951398	10.1230002	Public Space, Streets and Drains
Asylum Street	Hill	1	0.0997058	10.0295081	Public Space, Streets and Drains
Asylum Street	Hill	1	0.0997058	10.0295081	Public Space, Streets and Drains
Taylor Avenue	Amity	1	0.0997098	10.0291044	Public Space, Streets and Drains
Chapel Street	West River	2	0.2004394	9.9780766	Public Space, Streets and Drains
Lloyd Street	Fair Haven	2	0.2019659	9.9026600	Public Space, Streets and Drains
Valley Street	West Rock	2	0.2039795	9.8049055	Public Space, Streets and Drains
Valley Street	West Rock	2	0.2039795	9.8049055	Public Space, Streets and Drains
Norwood Road	Quinnipiac	1	0.1023418	9.7711771	Public Space, Streets and Drains
Colony Road	Beaver Hills	3	0.3082192	9.7333322	Public Space, Streets and Drains
Middletown Avenue	East Rock	1	0.1029544	9.7130362	Public Space, Streets and Drains
Temple Street	Downtown	6	0.6225582	9.6376530	Public Space, Streets and Drains
Winchester Avenue	Dixwell	2	0.2075273	9.6372845	Public Space, Streets and Drains
Portland Street	Quinnipiac	1	0.1041879	9.5980452	Public Space, Streets and Drains
Greene Street	Wooster Square/Mill River	3	0.3138814	9.5577500	Public Space, Streets and Drains
Center Street	Downtown	1	0.1046627	9.5545017	Public Space, Streets and Drains
Alden Street	East Shore	1	0.1047700	9.5447132	Public Space, Streets and Drains
Hemlock Road	Westville	3	0.3148510	9.5283161	Public Space, Streets and Drains
Park Street	Hill	1	0.1057916	9.4525432	Public Space, Streets and Drains
Fox Street	Fair Haven	1	0.1067534	9.3673870	Public Space, Streets and Drains
College Street	Downtown	4	0.4274058	9.3587873	Public Space, Streets and Drains
College Street	Downtown	4	0.4274058	9.3587873	Public Space, Streets and Drains
Earl Street	Amity	1	0.1072484	9.3241460	Public Space, Streets and Drains
Doty Place	East Shore	1	0.1078126	9.2753510	Public Space, Streets and Drains
Yale Avenue	Westville	5	0.5402933	9.2542324	Public Space, Streets and Drains
Mansfield Street	Dixwell	1	0.1081169	9.2492464	Public Space, Streets and Drains
Orchard Street	West River	1	0.1082599	9.2370263	Public Space, Streets and Drains
Orchard Street	West River	1	0.1082599	9.2370263	Public Space, Streets and Drains
Orchard Street	West River	1	0.1082599	9.2370263	Public Space, Streets and Drains
Cedar Hill Avenue	East Rock	1	0.1098873	9.1002365	Public Space, Streets and Drains
Whitney Avenue	Prospect Hill	2	0.2216697	9.0224350	Public Space, Streets and Drains
Dwight Street	Dwight	3	0.3353290	8.9464378	Public Space, Streets and Drains
Sherman Avenue	Dixwell	3	0.3360421	8.9274541	Public Space, Streets and Drains
Humphrey Street	Wooster Square/Mill River	4	0.4534891	8.8204977	Public Space, Streets and Drains
Fitch Street	Westville	1	0.1139112	8.7787686	Public Space, Streets and Drains
Valley Street	Westville	1	0.1141193	8.7627594	Public Space, Streets and Drains
Valley Street	Westville	1	0.1141193	8.7627594	Public Space, Streets and Drains
Dorman Street	Newhallville	2	0.2283221	8.7595552	Public Space, Streets and Drains
Revere Street	Fair Haven Heights	1	0.1153553	8.6688727	Public Space, Streets and Drains
Ruby Street	Beaver Hills	1	0.1155855	8.6516021	Public Space, Streets and Drains
Sherland Avenue	Fair Haven Heights	1	0.1156844	8.6442065	Public Space, Streets and Drains
Woodward Avenue	East Shore	5	0.5838340	8.5640785	Public Space, Streets and Drains
Wellington Road	Beaver Hills	1	0.1168574	8.5574420	Public Space, Streets and Drains
Brewster Street	Newhallville	2	0.2337633	8.5556613	Public Space, Streets and Drains
Norton Street	Edgewood	2	0.2352372	8.5020568	Public Space, Streets and Drains
Nash Street	East Rock	2	0.2373071	8.4278977	Public Space, Streets and Drains
Dickerman Street	Dixwell	2	0.2394817	8.3513673	Public Space, Streets and Drains
High Street	Downtown	3	0.3592231	8.3513565	Public Space, Streets and Drains
Chapel Street	Edgewood	5	0.5999659	8.3338074	Public Space, Streets and Drains
Foster Street	East Rock	3	0.3627332	8.2705418	Public Space, Streets and Drains
Atwater Street	Fair Haven	2	0.2431367	8.2258254	Public Space, Streets and Drains
Tolli Terrace	East Shore	1	0.1216162	8.2225875	Public Space, Streets and Drains
Redfield Street	Hill	1	0.1229751	8.1317283	Public Space, Streets and Drains
James Street	Fair Haven	3	0.3708896	8.0886612	Public Space, Streets and Drains
Crown Street	Downtown	7	0.8791276	7.9624391	Public Space, Streets and Drains
Whitney Avenue	East Rock	3	0.3779844	7.9368350	Public Space, Streets and Drains
Union Street	Downtown	1	0.1261527	7.9269011	Public Space, Streets and Drains
Union Street	Downtown	1	0.1261527	7.9269011	Public Space, Streets and Drains

street_name	neighborhood	n_issues	street_length	issues_per_mile	request_type
Union Street	Downtown	1	0.1261527	7.9269011	Public Space, Streets and Drains
Davis Street	Amity	1	0.1265928	7.8993427	Public Space, Streets and Drains
Davis Street	Amity	1	0.1265928	7.8993427	Public Space, Streets and Drains
Parker Place	East Shore	2	0.2534893	7.8898782	Public Space, Streets and Drains
Linden Street	East Rock	4	0.5086579	7.8638322	Public Space, Streets and Drains
Linden Street	East Rock	4	0.5086579	7.8638322	Public Space, Streets and Drains
Valley Street	Amity	5	0.6360963	7.8604451	Public Space, Streets and Drains
Smith Avenue	Quinnipiac	3	0.3818222	7.8570597	Public Space, Streets and Drains
Marvel Road	Westville	1	0.1276762	7.8323129	Public Space, Streets and Drains
Orange Street	East Rock	6	0.7671879	7.8207699	Public Space, Streets and Drains
Burwell Street	Annex	3	0.3840501	7.8114814	Public Space, Streets and Drains
Farren Avenue	Annex	1	0.1280419	7.8099446	Public Space, Streets and Drains
Farren Avenue	Annex	1	0.1280419	7.8099446	Public Space, Streets and Drains
Vista Terrace	Westville	1	0.1280661	7.8084654	Public Space, Streets and Drains
Townsend Avenue	East Shore	7	0.9019680	7.7608073	Public Space, Streets and Drains
State Street	Downtown	5	0.6486321	7.7085301	Public Space, Streets and Drains
Hard Street	West Rock	1	0.1307072	7.6506898	Public Space, Streets and Drains
Rock Creek Road	Amity	3	0.3951398	7.5922502	Public Space, Streets and Drains
Admiral Street	Dixwell	2	0.2637342	7.5833934	Public Space, Streets and Drains
Shelton Avenue	Newhallville	3	0.3973607	7.5498156	Public Space, Streets and Drains
Blake Street	Beaver Hills	2	0.2650407	7.5460104	Public Space, Streets and Drains
Chapel Street	Downtown	8	1.0692090	7.4821667	Public Space, Streets and Drains
Elmer Street	East Shore	1	0.1336956	7.4796795	Public Space, Streets and Drains
Ellsworth Avenue	Edgewood	2	0.2692809	7.4271874	Public Space, Streets and Drains
Summit Street	Fair Haven Heights	2	0.2704750	7.3944000	Public Space, Streets and Drains
Elizabeth Ann Drive	East Shore	1	0.1353908	7.3860253	Public Space, Streets and Drains
Fowler Street	Amity	2	0.2711998	7.3746358	Public Space, Streets and Drains
Beers Street	Dwight	1	0.1368874	7.3052720	Public Space, Streets and Drains
Lawncrest Road	Amity	3	0.4109376	7.3003784	Public Space, Streets and Drains
Lawncrest Road	Amity	3	0.4109376	7.3003784	Public Space, Streets and Drains
White Street	Hill	1	0.1377638	7.2588018	Public Space, Streets and Drains
Whalley Avenue	Westville	4	0.5515371	7.2524583	Public Space, Streets and Drains
Barnett Street	Westville	1	0.1385054	7.2199347	Public Space, Streets and Drains
Townsend Terrace	East Shore	3	0.4158746	7.2137126	Public Space, Streets and Drains
Townsend Terrace	East Shore	3	0.4158746	7.2137126	Public Space, Streets and Drains
Quinnipiac Avenue	Fair Haven Heights	4	0.5547728	7.2101593	Public Space, Streets and Drains
Stevens Street	Hill	1	0.1393639	7.1754596	Public Space, Streets and Drains
Stevens Street	Hill	1	0.1393639	7.1754596	Public Space, Streets and Drains
Ferry Street	Fair Haven	4	0.5579110	7.1696017	Public Space, Streets and Drains
Howe Street	Dwight	2	0.2791614	7.1643140	Public Space, Streets and Drains
Howe Street	Dwight	2	0.2791614	7.1643140	Public Space, Streets and Drains
Hyde Street	East Shore	1	0.1399378	7.1460343	Public Space, Streets and Drains
Dixwell Avenue	Dixwell	2	0.2801822	7.1382126	Public Space, Streets and Drains
West Read Street	Newhallville	1	0.1405527	7.1147691	Public Space, Streets and Drains
Clinton Avenue	Fair Haven	2	0.2820954	7.0897989	Public Space, Streets and Drains
Alden Avenue	Westville	3	0.4243344	7.0698963	Public Space, Streets and Drains
Ellsworth Avenue	Beaver Hills	3	0.4252091	7.0553523	Public Space, Streets and Drains
Oakley Street	Annex	1	0.1421289	7.0358664	Public Space, Streets and Drains
George Street	Downtown	6	0.8539665	7.0260371	Public Space, Streets and Drains
Hilltop Road	Amity	1	0.1426086	7.0121981	Public Space, Streets and Drains
Weybosset Street	Quinnipiac	4	0.5705584	7.0106761	Public Space, Streets and Drains
Elm Street	Downtown	6	0.8568449	7.0024341	Public Space, Streets and Drains
Woodbridge Avenue	Westville	2	0.2858210	6.9973858	Public Space, Streets and Drains
Anderson Street	East Rock	1	0.1429500	6.9954519	Public Space, Streets and Drains
Woodward Avenue	Annex	3	0.4303357	6.9713010	Public Space, Streets and Drains
Orange Street	Downtown	4	0.5766699	6.9363776	Public Space, Streets and Drains
Butler Street	Newhallville	1	0.1445040	6.9202230	Public Space, Streets and Drains
Winthrop Avenue	West River	1	0.1448926	6.9016652	Public Space, Streets and Drains
Read Street	Newhallville	3	0.4366729	6.8701302	Public Space, Streets and Drains
Read Street	Newhallville	3	0.4366729	6.8701302	Public Space, Streets and Drains
Liberty Street	Hill	1	0.1466821	6.8174666	Public Space, Streets and Drains
Ramsdell Street	Amity	2	0.2945843	6.7892277	Public Space, Streets and Drains
Walnut Street	Wooster Square/Mill River	1	0.1474215	6.7832705	Public Space, Streets and Drains
Hillside Avenue	Annex	1	0.1500292	6.6653678	Public Space, Streets and Drains

street_name	neighborhood	n_issues	street_length	issues_per_mile	request_type
Marvelwood Drive	Westville	2	0.3018278	6.6262948	Public Space, Streets and Drains
Fountain Street	Westville	8	1.2172971	6.5719369	Public Space, Streets and Drains
Hillhouse Avenue	Downtown	1	0.1525345	6.5558937	Public Space, Streets and Drains
Hillhouse Avenue	Downtown	1	0.1525345	6.5558937	Public Space, Streets and Drains
Arch Street	Hill	1	0.1525654	6.5545676	Public Space, Streets and Drains
Chapel Street	Downtown	7	1.0692090	6.5468958	Public Space, Streets and Drains
Colony Road	Beaver Hills	2	0.3082192	6.4888881	Public Space, Streets and Drains
Lilac Street	Newhallville	2	0.3101706	6.4480639	Public Space, Streets and Drains
East Street	Wooster Square/Mill River	2	0.3109830	6.4312195	Public Space, Streets and Drains
East Street	Wooster Square/Mill River	2	0.3109830	6.4312195	Public Space, Streets and Drains
Dewitt Street	Hill	1	0.1568889	6.3739391	Public Space, Streets and Drains
Goffe Terrace	Beaver Hills	4	0.6295469	6.3537758	Public Space, Streets and Drains
Hemlock Road	Westville	2	0.3148510	6.3522107	Public Space, Streets and Drains
Norton Street	Beaver Hills	1	0.1578577	6.3348179	Public Space, Streets and Drains
Fountain Terrace	Westville	1	0.1580052	6.3289069	Public Space, Streets and Drains
Bellevue Road	Beaver Hills	2	0.3176761	6.2957204	Public Space, Streets and Drains
State Street	East Rock	2	0.3186086	6.2772941	Public Space, Streets and Drains
Victory Drive	Amity	1	0.1596160	6.2650344	Public Space, Streets and Drains
Kingswood Drive	Fair Haven Heights	1	0.1600969	6.2462153	Public Space, Streets and Drains
Stimson Road	Beaver Hills	1	0.1601223	6.2452275	Public Space, Streets and Drains
Stimson Road	Beaver Hills	1	0.1601223	6.2452275	Public Space, Streets and Drains
Grand Avenue	Downtown	1	0.1613423	6.1980042	Public Space, Streets and Drains
Milton Street	Annex	1	0.1617583	6.1820647	Public Space, Streets and Drains
Milton Street	Annex	1	0.1617583	6.1820647	Public Space, Streets and Drains
State Street	Downtown	4	0.6486321	6.1668241	Public Space, Streets and Drains
Cottage Street	East Rock	3	0.4867059	6.1638865	Public Space, Streets and Drains
Lake Place	Dixwell	1	0.1629253	6.1377822	Public Space, Streets and Drains
Edwards Street	East Rock	4	0.6522110	6.1329842	Public Space, Streets and Drains
Laurel Road	Westville	1	0.1630568	6.1328327	Public Space, Streets and Drains
Lincoln Street	Downtown	1	0.1644848	6.0795878	Public Space, Streets and Drains
Lincoln Street	Downtown	1	0.1644848	6.0795878	Public Space, Streets and Drains
Bradley Street	Downtown	2	0.3305096	6.0512619	Public Space, Streets and Drains
Winthrop Avenue	Beaver Hills	2	0.3315126	6.0329537	Public Space, Streets and Drains
Concord Street	East Shore	3	0.4973774	6.0316368	Public Space, Streets and Drains
Concord Street	East Shore	3	0.4973774	6.0316368	Public Space, Streets and Drains
Front Street	Fair Haven	5	0.8335743	5.9982656	Public Space, Streets and Drains
Hamilton Street	Wooster Square/Mill River	1	0.1671504	5.9826346	Public Space, Streets and Drains
Melrose Drive	Quinnipiac	1	0.1694201	5.9024868	Public Space, Streets and Drains
Downing Street	Fair Haven	1	0.1697196	5.8920722	Public Space, Streets and Drains
Downing Street	Fair Haven	1	0.1697196	5.8920722	Public Space, Streets and Drains
Whitney Avenue	Downtown	1	0.1703607	5.8698968	Public Space, Streets and Drains
Townsend Avenue	Annex	2	0.3407540	5.8693360	Public Space, Streets and Drains
Sherman Avenue	West River	1	0.1714407	5.8329197	Public Space, Streets and Drains
Sherman Avenue	West River	1	0.1714407	5.8329197	Public Space, Streets and Drains
Hallock Avenue	Hill	1	0.1719505	5.8156260	Public Space, Streets and Drains
Bailey Street	Fair Haven	2	0.3439334	5.8150787	Public Space, Streets and Drains
Division Street	Newhallville	3	0.5201737	5.7673040	Public Space, Streets and Drains
Nicoll Street	East Rock	2	0.3493867	5.7243171	Public Space, Streets and Drains
Florence Avenue	East Shore	1	0.1747578	5.7222037	Public Space, Streets and Drains
Glenview Terrace	Amity	2	0.3508537	5.7003813	Public Space, Streets and Drains
Terrace Street	Annex	1	0.1756267	5.6938952	Public Space, Streets and Drains
Sherman Avenue	Dwight	1	0.1757774	5.6890142	Public Space, Streets and Drains
Tuttle Street	East Shore	1	0.1772491	5.6417768	Public Space, Streets and Drains
Eld Street	Downtown	1	0.1776704	5.6284003	Public Space, Streets and Drains
Bristol Street	Dixwell	2	0.3610569	5.5392927	Public Space, Streets and Drains
Waterfront Street	Annex	1	0.1805362	5.5390555	Public Space, Streets and Drains
Eastern Street	Fair Haven Heights	2	0.3622149	5.5215844	Public Space, Streets and Drains
Eastern Street	Fair Haven Heights	2	0.3622149	5.5215844	Public Space, Streets and Drains
Oxford Street	Fair Haven Heights	1	0.1812281	5.5179075	Public Space, Streets and Drains
Whalley Avenue	Westville	3	0.5515371	5.4393437	Public Space, Streets and Drains
Ivy Street	Newhallville	3	0.5532220	5.4227775	Public Space, Streets and Drains
Winthrop Avenue	Edgewood	1	0.1845038	5.4199419	Public Space, Streets and Drains
Elm Street	Dwight	4	0.7384336	5.4168713	Public Space, Streets and Drains
Daisy Street	Newhallville	1	0.1874729	5.3341043	Public Space, Streets and Drains

street_name	neighborhood	n_issues	street_length	issues_per_mile	request_type
Filmore Street	Fair Haven	1	0.1878707	5.3228112	Public Space, Streets and Drains
Winchester Avenue	Newhallville	1	0.1883980	5.3079117	Public Space, Streets and Drains
Winchester Avenue	Newhallville	1	0.1883980	5.3079117	Public Space, Streets and Drains
Webster Street	Dixwell	3	0.5700412	5.2627776	Public Space, Streets and Drains
Blatchley Avenue	Fair Haven	2	0.3811083	5.2478524	Public Space, Streets and Drains
West Hazel Street	Newhallville	1	0.1914355	5.2236928	Public Space, Streets and Drains
Prospect Street	Prospect Hill	2	0.3842830	5.2044976	Public Space, Streets and Drains
Orange Street	Downtown	3	0.5766699	5.2022832	Public Space, Streets and Drains
Crescent Street	Beaver Hills	4	0.7721049	5.1806431	Public Space, Streets and Drains
Whalley Avenue	Edgewood	3	0.5833796	5.1424492	Public Space, Streets and Drains
Morris Street	Hill	1	0.1949966	5.1282938	Public Space, Streets and Drains
Olive Street	Downtown	1	0.1956954	5.1099821	Public Space, Streets and Drains
Olive Street	Downtown	1	0.1956954	5.1099821	Public Space, Streets and Drains
Bishop Street	East Rock	3	0.5907038	5.0786878	Public Space, Streets and Drains
Mechanic Street	East Rock	1	0.1973588	5.0669135	Public Space, Streets and Drains
Chapel Street	West River	1	0.2004394	4.9890383	Public Space, Streets and Drains
Hobart Street	Edgewood	1	0.2008622	4.9785388	Public Space, Streets and Drains
West Rock Avenue	Westville	2	0.4035379	4.9561640	Public Space, Streets and Drains
West Rock Avenue	Westville	2	0.4035379	4.9561640	Public Space, Streets and Drains
Lighthouse Road	East Shore	3	0.6076743	4.9368549	Public Space, Streets and Drains
Elm Street	Edgewood	4	0.8212605	4.8705619	Public Space, Streets and Drains
Lawncrest Road	Amity	2	0.4109376	4.8669189	Public Space, Streets and Drains
Orchard Street	Dwight	1	0.2057226	4.8609135	Public Space, Streets and Drains
Stuyvesant Avenue	East Shore	2	0.4115464	4.8597192	Public Space, Streets and Drains
Judith Terrace	Annex	1	0.2059384	4.8558213	Public Space, Streets and Drains
Pendleton Street	Edgewood	1	0.2065789	4.8407662	Public Space, Streets and Drains
Howard Street	Fair Haven Heights	1	0.2066037	4.8401848	Public Space, Streets and Drains
Winchester Avenue	Prospect Hill	1	0.2070795	4.8290643	Public Space, Streets and Drains
Winchester Avenue	Prospect Hill	1	0.2070795	4.8290643	Public Space, Streets and Drains
Canner Street	East Rock	3	0.6225430	4.8189439	Public Space, Streets and Drains
Winchester Avenue	Dixwell	1	0.2075273	4.8186422	Public Space, Streets and Drains
Winchester Avenue	Dixwell	1	0.2075273	4.8186422	Public Space, Streets and Drains
Monroe Street	Fair Haven	1	0.2076276	4.8163157	Public Space, Streets and Drains
Front Street	Fair Haven	4	0.8335743	4.7986124	Public Space, Streets and Drains
Union Avenue	Long Wharf	1	0.2096616	4.7695907	Public Space, Streets and Drains
Union Avenue	Long Wharf	1	0.2096616	4.7695907	Public Space, Streets and Drains
Alden Avenue	Westville	2	0.4243344	4.7132642	Public Space, Streets and Drains
Ellsworth Avenue	Beaver Hills	2	0.4252091	4.7035682	Public Space, Streets and Drains
Forest Road	Westville	2	0.4252357	4.7032739	Public Space, Streets and Drains
State Street	Fair Haven	2	0.4260978	4.6937584	Public Space, Streets and Drains
State Street	Downtown	3	0.6486321	4.6251180	Public Space, Streets and Drains
Green Hill Terrace	Amity	1	0.2174093	4.5996196	Public Space, Streets and Drains
Read Street	Newhallville	2	0.4366729	4.5800868	Public Space, Streets and Drains
Springside Avenue	West Rock	2	0.4417680	4.5272629	Public Space, Streets and Drains
Springside Avenue	West Rock	2	0.4417680	4.5272629	Public Space, Streets and Drains
Hemingway Street	Fair Haven Heights	2	0.4424296	4.5204932	Public Space, Streets and Drains
Mountain Road	Amity	1	0.2216511	4.5115946	Public Space, Streets and Drains
Mountain Road	Amity	1	0.2216511	4.5115946	Public Space, Streets and Drains
Greenwich Avenue	Hill	1	0.2219064	4.5064055	Public Space, Streets and Drains
Chapel Street	Fair Haven	4	0.8931023	4.4787704	Public Space, Streets and Drains
George Street	West River	3	0.6727236	4.4594841	Public Space, Streets and Drains
Warwick Street	Annex	1	0.2263308	4.4183107	Public Space, Streets and Drains
Curtis Drive	Westville	2	0.4545375	4.4000771	Public Space, Streets and Drains
County Street	Dixwell	1	0.2289977	4.3668554	Public Space, Streets and Drains
County Street	Dixwell	1	0.2289977	4.3668554	Public Space, Streets and Drains
Beverly Road	Amity	1	0.2312253	4.3247859	Public Space, Streets and Drains
Beverly Road	Amity	1	0.2312253	4.3247859	Public Space, Streets and Drains
Emily Road	Quinnipiac	1	0.2318818	4.3125428	Public Space, Streets and Drains
William Street	Wooster Square/Mill River	1	0.2332586	4.2870879	Public Space, Streets and Drains
Brewster Street	Newhallville	1	0.2337633	4.2778307	Public Space, Streets and Drains
Derby Avenue	West River	3	0.7036537	4.2634610	Public Space, Streets and Drains
Tuttle Drive	East Shore	1	0.2358752	4.2395300	Public Space, Streets and Drains
Irving Street	West River	1	0.2368298	4.2224418	Public Space, Streets and Drains
Stanley Street	Edgewood	1	0.2378528	4.2042815	Public Space, Streets and Drains

street_name	neighborhood	n_issues	street_length	issues_per_mile	request_type
Hervey Street	East Shore	1	0.2409162	4.1508205	Public Space, Streets and Drains
Atwater Street	Fair Haven	1	0.2431367	4.1129127	Public Space, Streets and Drains
Central Avenue	Westville	2	0.4902698	4.0793866	Public Space, Streets and Drains
Alston Avenue	Westville	1	0.2456260	4.0712305	Public Space, Streets and Drains
Mansfield Street	Prospect Hill	1	0.2473215	4.0433198	Public Space, Streets and Drains
Kneeland Road	East Shore	1	0.2473367	4.0430721	Public Space, Streets and Drains
Kneeland Road	East Shore	1	0.2473367	4.0430721	Public Space, Streets and Drains
Oliver Road	Westville	2	0.4975069	4.0200450	Public Space, Streets and Drains
East Rock Road	Prospect Hill	2	0.5000661	3.9994715	Public Space, Streets and Drains
Frederick Street	Amity	1	0.2507044	3.9887614	Public Space, Streets and Drains
Willis Street	Newhallville	1	0.2512949	3.9793884	Public Space, Streets and Drains
Ogden Street	Prospect Hill	2	0.5026422	3.9789732	Public Space, Streets and Drains
John W Murphy Drive	Fair Haven	1	0.2524125	3.9617687	Public Space, Streets and Drains
Livingston Street	East Rock	2	0.5061122	3.9516929	Public Space, Streets and Drains
Quinnipiac Avenue	Annex	1	0.2533323	3.9473853	Public Space, Streets and Drains
Chester Street	Annex	1	0.2551335	3.9195165	Public Space, Streets and Drains
George Street	Dwight	1	0.2555403	3.9132773	Public Space, Streets and Drains
George Street	Dwight	1	0.2555403	3.9132773	Public Space, Streets and Drains
Winthrop Avenue	Hill	1	0.2556894	3.9109949	Public Space, Streets and Drains
Newhall Street	Newhallville	1	0.2573993	3.8850143	Public Space, Streets and Drains
Newhall Street	Newhallville	1	0.2573993	3.8850143	Public Space, Streets and Drains
Audubon Street	Downtown	1	0.2578558	3.8781371	Public Space, Streets and Drains
Division Street	Newhallville	2	0.5201737	3.8448693	Public Space, Streets and Drains
Truman Street	Hill	1	0.2601054	3.8445949	Public Space, Streets and Drains
Russell Street	Fair Haven Heights	4	1.0493334	3.8119439	Public Space, Streets and Drains
Willard Street	Westville	2	0.5263154	3.8000027	Public Space, Streets and Drains
Fountain Street	Amity	4	1.0550222	3.7913894	Public Space, Streets and Drains
Pond Street	Newhallville	1	0.2664687	3.7527860	Public Space, Streets and Drains
Morse Place	East Shore	1	0.2678499	3.7334339	Public Space, Streets and Drains
Morse Place	East Shore	1	0.2678499	3.7334339	Public Space, Streets and Drains
West Park Avenue	Edgewood	1	0.2679796	3.7316277	Public Space, Streets and Drains
Humphrey Street	East Rock	2	0.5382259	3.7159120	Public Space, Streets and Drains
Cooper Place	Westville	1	0.2697198	3.7075509	Public Space, Streets and Drains
Pearl Street	East Rock	1	0.2708955	3.6914601	Public Space, Streets and Drains
Pearl Street	East Rock	1	0.2708955	3.6914601	Public Space, Streets and Drains
Pope Street	East Shore	1	0.2720676	3.6755567	Public Space, Streets and Drains
Adeline Street	Hill	1	0.2741505	3.6476313	Public Space, Streets and Drains
Ivy Street	Newhallville	2	0.5532220	3.6151850	Public Space, Streets and Drains
Quinnipiac Avenue	Quinnipiac	5	1.3831448	3.6149504	Public Space, Streets and Drains
Dixwell Avenue	Newhallville	1	0.2788937	3.5855960	Public Space, Streets and Drains
Ferry Street	Fair Haven	2	0.5579110	3.5848009	Public Space, Streets and Drains
Howe Street	Dwight	1	0.2791614	3.5821570	Public Space, Streets and Drains
Tower Parkway	Downtown	2	0.5594571	3.5748940	Public Space, Streets and Drains
Everit Street	East Rock	1	0.2798885	3.5728517	Public Space, Streets and Drains
Everit Street	East Rock	1	0.2798885	3.5728517	Public Space, Streets and Drains
Dixwell Avenue	Dixwell	1	0.2801822	3.5691063	Public Space, Streets and Drains
Westerleigh Road	Amity	1	0.2838442	3.5230600	Public Space, Streets and Drains
Fairmont Avenue	Annex	1	0.2844030	3.5161371	Public Space, Streets and Drains
George Street	Downtown	3	0.8539665	3.5130185	Public Space, Streets and Drains
Webster Street	Dixwell	2	0.5700412	3.5085184	Public Space, Streets and Drains
Webster Street	Dixwell	2	0.5700412	3.5085184	Public Space, Streets and Drains
Elm Street	Downtown	3	0.8568449	3.5012170	Public Space, Streets and Drains
Woodbridge Avenue	Westville	1	0.2858210	3.4986929	Public Space, Streets and Drains
Whittier Road	Westville	1	0.2876263	3.4767340	Public Space, Streets and Drains
Whittier Road	Westville	1	0.2876263	3.4767340	Public Space, Streets and Drains
Dean Street	East Shore	1	0.2898090	3.4505481	Public Space, Streets and Drains
Crown Street	Downtown	3	0.8791276	3.4124739	Public Space, Streets and Drains
Knollwood Drive	Westville	1	0.2937009	3.4048246	Public Space, Streets and Drains
Munson Street	Dixwell	2	0.5891622	3.3946510	Public Space, Streets and Drains
Ramsdell Street	Amity	1	0.2945843	3.3946139	Public Space, Streets and Drains
Ramsdell Street	Amity	1	0.2945843	3.3946139	Public Space, Streets and Drains
Chapel Street	Fair Haven	3	0.8931023	3.3590778	Public Space, Streets and Drains
Saint John Street	Wooster Square/Mill River	1	0.2985548	3.3494691	Public Space, Streets and Drains
Glen Road	Beaver Hills	2	0.5973037	3.3483804	Public Space, Streets and Drains

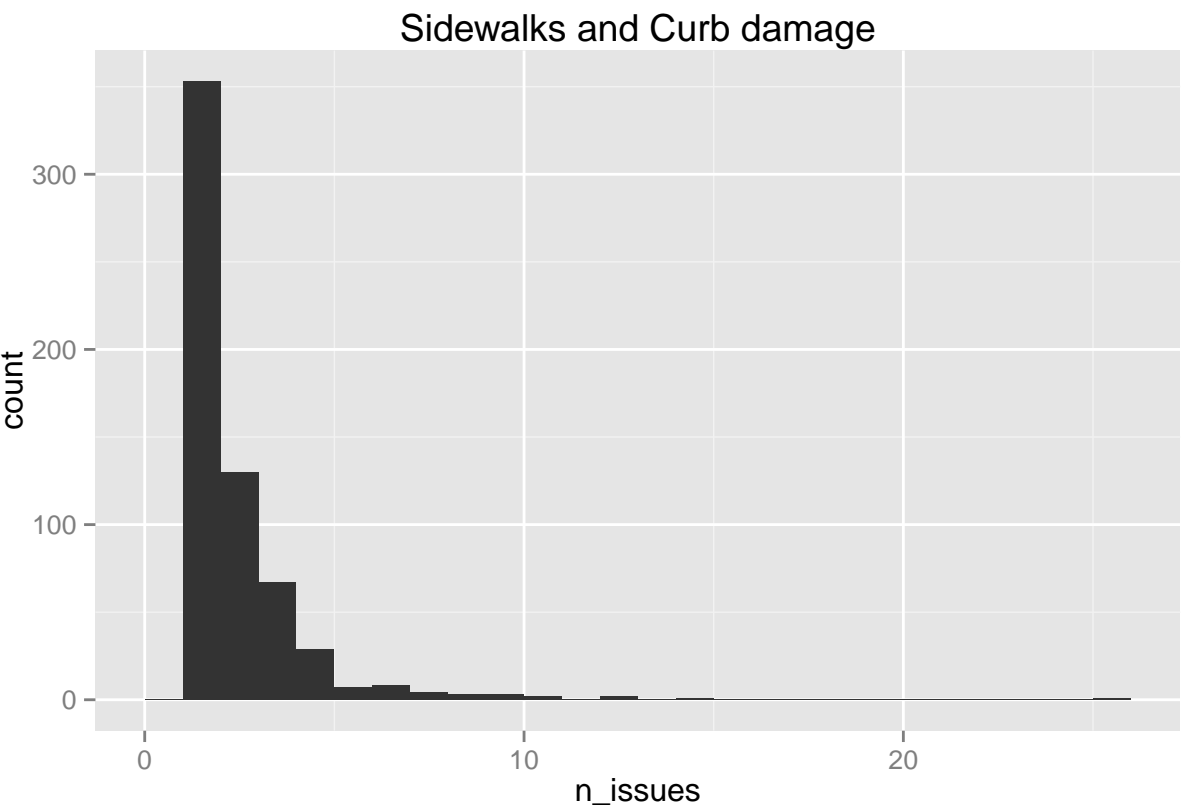
street_name	neighborhood	n_issues	street_length	issues_per_mile	request_type
Marvelwood Drive	Westville	1	0.3018278	3.3131474	Public Space, Streets and Drains
Orchard Street	Dixwell	1	0.3026640	3.3039933	Public Space, Streets and Drains
Edgewood Avenue	Westville	3	0.9198778	3.2613026	Public Space, Streets and Drains
Park Street	Downtown	1	0.3078484	3.2483524	Public Space, Streets and Drains
Park Street	Downtown	1	0.3078484	3.2483524	Public Space, Streets and Drains
Munson Street	Newhallville	1	0.3089743	3.2365146	Public Space, Streets and Drains
Wall Street	Downtown	2	0.6197135	3.2272978	Public Space, Streets and Drains
Temple Street	Downtown	2	0.6225582	3.2125510	Public Space, Streets and Drains
Division Street	Prospect Hill	1	0.3133297	3.1915263	Public Space, Streets and Drains
Scranton Street	West River	1	0.3139225	3.1855001	Public Space, Streets and Drains
Norton Parkway	Beaver Hills	3	0.9471054	3.1675460	Public Space, Streets and Drains
Bellevue Road	Beaver Hills	1	0.3176761	3.1478602	Public Space, Streets and Drains
Valley Street	Amity	2	0.6360963	3.1441780	Public Space, Streets and Drains
State Street	East Rock	1	0.3186086	3.1386470	Public Space, Streets and Drains
Poplar Street	Fair Haven	1	0.3208611	3.1166137	Public Space, Streets and Drains
Poplar Street	Fair Haven	1	0.3208611	3.1166137	Public Space, Streets and Drains
Myron Street	East Shore	1	0.3229276	3.0966697	Public Space, Streets and Drains
Avon Street	East Rock	1	0.3236677	3.0895883	Public Space, Streets and Drains
Bradley Street	Downtown	1	0.3305096	3.0256310	Public Space, Streets and Drains
Winthrop Avenue	Beaver Hills	1	0.3315126	3.0164769	Public Space, Streets and Drains
Winthrop Avenue	Beaver Hills	1	0.3315126	3.0164769	Public Space, Streets and Drains
Carlisle Street	Hill	1	0.3322039	3.0101992	Public Space, Streets and Drains
Dwight Street	Dwight	1	0.3353290	2.9821459	Public Space, Streets and Drains
Dwight Street	Dwight	1	0.3353290	2.9821459	Public Space, Streets and Drains
Chapel Street	Wooster Square/Mill River	3	1.0136879	2.9594909	Public Space, Streets and Drains
Grand Avenue	Fair Haven	4	1.3560422	2.9497607	Public Space, Streets and Drains
Moreland Road	Beaver Hills	1	0.3408103	2.9341839	Public Space, Streets and Drains
Saltonstall Avenue	Fair Haven	2	0.6818528	2.9331843	Public Space, Streets and Drains
Edgewood Avenue	Dwight	2	0.6831305	2.9276985	Public Space, Streets and Drains
Dover Street	Fair Haven	1	0.3421907	2.9223472	Public Space, Streets and Drains
Judson Avenue	West River	1	0.3439035	2.9077920	Public Space, Streets and Drains
Judson Avenue	West River	1	0.3439035	2.9077920	Public Space, Streets and Drains
Judson Avenue	West River	1	0.3439035	2.9077920	Public Space, Streets and Drains
Market Street	Fair Haven	1	0.3474226	2.8783385	Public Space, Streets and Drains
Court Street	Downtown	1	0.3482619	2.8714022	Public Space, Streets and Drains
Court Street	Downtown	1	0.3482619	2.8714022	Public Space, Streets and Drains
Nicoll Street	East Rock	1	0.3493867	2.8621585	Public Space, Streets and Drains
Fountain Street	Amity	3	1.0550222	2.8435421	Public Space, Streets and Drains
State Street	Wooster Square/Mill River	1	0.3524380	2.8373787	Public Space, Streets and Drains
West Elm Street	Westville	2	0.7095281	2.8187749	Public Space, Streets and Drains
Lawrence Street	East Rock	2	0.7099764	2.8169950	Public Space, Streets and Drains
Highland Street	Prospect Hill	2	0.7115617	2.8107188	Public Space, Streets and Drains
High Street	Downtown	1	0.3592231	2.7837855	Public Space, Streets and Drains
High Street	Downtown	1	0.3592231	2.7837855	Public Space, Streets and Drains
Osborn Avenue	Beaver Hills	1	0.3592668	2.7834469	Public Space, Streets and Drains
Osborn Avenue	Beaver Hills	1	0.3592668	2.7834469	Public Space, Streets and Drains
Cedar Street	Hill	1	0.3605580	2.7734790	Public Space, Streets and Drains
Bristol Street	Dixwell	1	0.3610569	2.7696463	Public Space, Streets and Drains
Bristol Street	Dixwell	1	0.3610569	2.7696463	Public Space, Streets and Drains
Cliff Street	Prospect Hill	1	0.3634294	2.7515658	Public Space, Streets and Drains
Elm Street	Dwight	2	0.7384336	2.7084356	Public Space, Streets and Drains
Foxon Hill Road	Quinnipiac	1	0.3707466	2.6972601	Public Space, Streets and Drains
Meadow View Road	East Shore	1	0.3738438	2.6749141	Public Space, Streets and Drains
Howard Avenue	Hill	2	0.7518806	2.6599970	Public Space, Streets and Drains
Blatchley Avenue	Fair Haven	1	0.3811083	2.6239262	Public Space, Streets and Drains
Diamond Street	Beaver Hills	1	0.3817897	2.6192428	Public Space, Streets and Drains
Burwell Street	Annex	1	0.3840501	2.6038271	Public Space, Streets and Drains
Burwell Street	Annex	1	0.3840501	2.6038271	Public Space, Streets and Drains
Prospect Street	Prospect Hill	1	0.3842830	2.6022488	Public Space, Streets and Drains
Prospect Street	Prospect Hill	1	0.3842830	2.6022488	Public Space, Streets and Drains
Chatham Street	Fair Haven	2	0.7696219	2.5986786	Public Space, Streets and Drains
Clifton Street	Fair Haven Heights	2	0.7734665	2.5857618	Public Space, Streets and Drains
Rock Creek Road	Amity	1	0.3951398	2.5307501	Public Space, Streets and Drains
Kimberly Avenue	Hill	1	0.3958840	2.5259922	Public Space, Streets and Drains

street_name	neighborhood	n_issues	street_length	issues_per_mile	request_type
Shelton Avenue	Newhallville	1	0.3973607	2.5166052	Public Space, Streets and Drains
Huntington Street	Newhallville	1	0.3980714	2.5121123	Public Space, Streets and Drains
Huntington Street	Newhallville	1	0.3980714	2.5121123	Public Space, Streets and Drains
Ray Road	Westville	1	0.4009101	2.4943248	Public Space, Streets and Drains
Middletown Avenue	Fair Haven	1	0.4019779	2.4876990	Public Space, Streets and Drains
York Street	Downtown	1	0.4029923	2.4814372	Public Space, Streets and Drains
York Street	Downtown	1	0.4029923	2.4814372	Public Space, Streets and Drains
Elm Street	Edgewood	2	0.8212605	2.4352810	Public Space, Streets and Drains
Stuyvesant Avenue	East Shore	1	0.4115464	2.4298596	Public Space, Streets and Drains
Front Street	Fair Haven	2	0.8335743	2.3993062	Public Space, Streets and Drains
Sachem Street	Downtown	1	0.4251019	2.3523773	Public Space, Streets and Drains
Sachem Street	Downtown	1	0.4251019	2.3523773	Public Space, Streets and Drains
Ellsworth Avenue	Beaver Hills	1	0.4252091	2.3517841	Public Space, Streets and Drains
Forest Road	Westville	1	0.4252357	2.3516370	Public Space, Streets and Drains
Putnam Street	Hill	1	0.4254057	2.3506974	Public Space, Streets and Drains
State Street	Fair Haven	1	0.4260978	2.3468792	Public Space, Streets and Drains
Woolsey Street	Fair Haven	1	0.4261201	2.3467564	Public Space, Streets and Drains
Woolsey Street	Fair Haven	1	0.4261201	2.3467564	Public Space, Streets and Drains
George Street	Downtown	2	0.8539665	2.3420124	Public Space, Streets and Drains
College Street	Downtown	1	0.4274058	2.3396968	Public Space, Streets and Drains
Washington Avenue	Hill	2	0.8682067	2.3035989	Public Space, Streets and Drains
Church Street	Downtown	1	0.4395389	2.2751117	Public Space, Streets and Drains
Crown Street	Downtown	2	0.8791276	2.2749826	Public Space, Streets and Drains
Lenox Street	Fair Haven Heights	1	0.4395843	2.2748765	Public Space, Streets and Drains
Upson Terrace	East Shore	1	0.4403664	2.2708363	Public Space, Streets and Drains
Pine Street	Fair Haven	2	0.8963490	2.2312738	Public Space, Streets and Drains
Grand Avenue	Fair Haven	3	1.3560422	2.2123205	Public Space, Streets and Drains
Whalley Avenue	Beaver Hills	1	0.4593522	2.1769790	Public Space, Streets and Drains
Bassett Street	Newhallville	2	0.9234430	2.1658078	Public Space, Streets and Drains
Gilbert Avenue	West River	1	0.4632152	2.1588239	Public Space, Streets and Drains
Gilbert Avenue	West River	1	0.4632152	2.1588239	Public Space, Streets and Drains
Norton Parkway	Beaver Hills	2	0.9471054	2.1116974	Public Space, Streets and Drains
Westwood Road	Westville	1	0.4833635	2.0688366	Public Space, Streets and Drains
Hall Street	East Shore	1	0.4851018	2.0614229	Public Space, Streets and Drains
Hall Street	East Shore	1	0.4851018	2.0614229	Public Space, Streets and Drains
Cleveland Road	Westville	1	0.4858063	2.0584335	Public Space, Streets and Drains
Cleveland Road	Westville	1	0.4858063	2.0584335	Public Space, Streets and Drains
Wooster Street	Wooster Square/Mill River	1	0.4859004	2.0580350	Public Space, Streets and Drains
Wooster Street	Wooster Square/Mill River	1	0.4859004	2.0580350	Public Space, Streets and Drains
Cottage Street	East Rock	1	0.4867059	2.0546288	Public Space, Streets and Drains
Concord Street	East Shore	1	0.4973774	2.0105456	Public Space, Streets and Drains
East Rock Road	Prospect Hill	1	0.5000661	1.9997358	Public Space, Streets and Drains
Water Street	Wooster Square/Mill River	1	0.5003431	1.9986285	Public Space, Streets and Drains
Livingston Street	East Rock	1	0.5061122	1.9758464	Public Space, Streets and Drains
Livingston Street	East Rock	1	0.5061122	1.9758464	Public Space, Streets and Drains
Chapel Street	Wooster Square/Mill River	2	1.0136879	1.9729939	Public Space, Streets and Drains
Linden Street	East Rock	1	0.5086579	1.9659581	Public Space, Streets and Drains
Sea Street	Hill	1	0.5185995	1.9282704	Public Space, Streets and Drains
Willow Street	East Rock	2	1.0397909	1.9234636	Public Space, Streets and Drains
Willow Street	East Rock	2	1.0397909	1.9234636	Public Space, Streets and Drains
Division Street	Newhallville	1	0.5201737	1.9224347	Public Space, Streets and Drains
Cove Street		1	0.5240122	1.9083524	Public Space, Streets and Drains
Cove Street	East Shore	1	0.5240122	1.9083524	Public Space, Streets and Drains
Russell Street	Fair Haven Heights	2	1.0493334	1.9059720	Public Space, Streets and Drains
Russell Street	Fair Haven Heights	2	1.0493334	1.9059720	Public Space, Streets and Drains
Glen Haven Road	Quinnipiac	1	0.5271026	1.8971640	Public Space, Streets and Drains
Fountain Street	Amity	2	1.0550222	1.8956947	Public Space, Streets and Drains
Edgewood Avenue	Edgewood	3	1.5831569	1.8949481	Public Space, Streets and Drains
Grafton Street	Fair Haven	1	0.5334183	1.8747013	Public Space, Streets and Drains
Grafton Street	Fair Haven	1	0.5334183	1.8747013	Public Space, Streets and Drains
Trumbull Street	Downtown	1	0.5370371	1.8620687	Public Space, Streets and Drains
Thompson Street	Newhallville	1	0.5397572	1.8526847	Public Space, Streets and Drains
Yale Avenue	Westville	1	0.5402933	1.8508465	Public Space, Streets and Drains
Yale Avenue	Westville	1	0.5402933	1.8508465	Public Space, Streets and Drains



street_name	neighborhood	n_issues	street_length	issues_per_mile	request_type
Rosette Street	Hill	1	0.5461249	1.8310829	Public Space, Streets and Drains
Whalley Avenue	Westville	1	0.5515371	1.8131146	Public Space, Streets and Drains
Tower Parkway	Downtown	1	0.5594571	1.7874470	Public Space, Streets and Drains
Brewery Street	Long Wharf	1	0.5629973	1.7762075	Public Space, Streets and Drains
Weybosset Street	Quinnipiac	1	0.5705584	1.7526690	Public Space, Streets and Drains
Sylvan Avenue	Hill	1	0.5747179	1.7399840	Public Space, Streets and Drains
Sylvan Avenue	Hill	1	0.5747179	1.7399840	Public Space, Streets and Drains
Sylvan Avenue	Hill	1	0.5747179	1.7399840	Public Space, Streets and Drains
Hazel Street	Newhallville	1	0.5753380	1.7381088	Public Space, Streets and Drains
Spring Avenue	Hill	1	0.5782223	1.7294387	Public Space, Streets and Drains
Woodward Avenue	East Shore	1	0.5838340	1.7128157	Public Space, Streets and Drains
Woodward Avenue	East Shore	1	0.5838340	1.7128157	Public Space, Streets and Drains
Davenport Avenue	Hill	1	0.5847153	1.7102340	Public Space, Streets and Drains
Davenport Avenue	Hill	1	0.5847153	1.7102340	Public Space, Streets and Drains
Bishop Street	East Rock	1	0.5907038	1.6928959	Public Space, Streets and Drains
Judwin Avenue	Westville	1	0.5927162	1.6871480	Public Space, Streets and Drains
Lexington Avenue	Fair Haven Heights	1	0.5997140	1.6674616	Public Space, Streets and Drains
Fountain Street	Westville	2	1.2172971	1.6429842	Public Space, Streets and Drains
Wall Street	Downtown	1	0.6197135	1.6136489	Public Space, Streets and Drains
Temple Street	Downtown	1	0.6225582	1.6062755	Public Space, Streets and Drains
Goffe Terrace	Beaver Hills	1	0.6295469	1.5884439	Public Space, Streets and Drains
Goffe Terrace	Beaver Hills	1	0.6295469	1.5884439	Public Space, Streets and Drains
Grove Street	Downtown	1	0.6299576	1.5874084	Public Space, Streets and Drains
Valley Street	Amity	1	0.6360963	1.5720890	Public Space, Streets and Drains
Whalley Avenue	Dwight	1	0.6390170	1.5649037	Public Space, Streets and Drains
Henry Street	Dixwell	1	0.6402459	1.5618998	Public Space, Streets and Drains
Henry Street	Dixwell	1	0.6402459	1.5618998	Public Space, Streets and Drains
Henry Street	Dixwell	1	0.6402459	1.5618998	Public Space, Streets and Drains
East Grand Avenue	Fair Haven Heights	1	0.6438653	1.5531198	Public Space, Streets and Drains
Maple Street	Edgewood	1	0.6464157	1.5469922	Public Space, Streets and Drains
River Street	Fair Haven	1	0.6485869	1.5418134	Public Space, Streets and Drains
Edwards Street	East Rock	1	0.6522110	1.5332461	Public Space, Streets and Drains
Edwards Street	East Rock	1	0.6522110	1.5332461	Public Space, Streets and Drains
George Street	West River	1	0.6727236	1.4864947	Public Space, Streets and Drains
Wolcott Street	Fair Haven	1	0.6762547	1.4787329	Public Space, Streets and Drains
Wolcott Street	Fair Haven	1	0.6762547	1.4787329	Public Space, Streets and Drains
Saltonstall Avenue	Fair Haven	1	0.6818528	1.4665922	Public Space, Streets and Drains
Edgewood Avenue	Dwight	1	0.6831305	1.4638493	Public Space, Streets and Drains
Edgewood Avenue	Dwight	1	0.6831305	1.4638493	Public Space, Streets and Drains
Quinnipiac Avenue	Quinnipiac	2	1.3831448	1.4459802	Public Space, Streets and Drains
Lawrence Street	East Rock	1	0.7099764	1.4084975	Public Space, Streets and Drains
Highland Street	Prospect Hill	1	0.7115617	1.4053594	Public Space, Streets and Drains
Goffe Street	Dixwell	1	0.7134917	1.4015580	Public Space, Streets and Drains
Goffe Street	Dixwell	1	0.7134917	1.4015580	Public Space, Streets and Drains
Dyer Street	Beaver Hills	1	0.7525483	1.3288183	Public Space, Streets and Drains
Orange Street	East Rock	1	0.7671879	1.3034616	Public Space, Streets and Drains
Chatham Street	Fair Haven	1	0.7696219	1.2993393	Public Space, Streets and Drains
Crescent Street	Beaver Hills	1	0.7721049	1.2951608	Public Space, Streets and Drains
Clifton Street	Fair Haven Heights	1	0.7734665	1.2928809	Public Space, Streets and Drains
Edgewood Avenue	Edgewood	2	1.5831569	1.2632987	Public Space, Streets and Drains
Elm Street	Edgewood	1	0.8212605	1.2176405	Public Space, Streets and Drains
Elm Street	Downtown	1	0.8568449	1.1670723	Public Space, Streets and Drains
Pine Street	Fair Haven	1	0.8963490	1.1156369	Public Space, Streets and Drains
Townsend Avenue	East Shore	1	0.9019680	1.1086868	Public Space, Streets and Drains
Whalley Avenue	Amity	1	0.9397124	1.0641554	Public Space, Streets and Drains
Whalley Avenue	Amity	1	0.9397124	1.0641554	Public Space, Streets and Drains
Sargent Drive	Long Wharf	1	0.9633777	1.0380145	Public Space, Streets and Drains
Exchange Street	Fair Haven	1	0.9840836	1.0161738	Public Space, Streets and Drains
Chapel Street	Westville	1	1.0007034	0.9992971	Public Space, Streets and Drains
Chapel Street	Westville	1	1.0007034	0.9992971	Public Space, Streets and Drains
Chapel Street	Wooster Square/Mill River	1	1.0136879	0.9864970	Public Space, Streets and Drains
Lombard Street	Fair Haven	1	1.1650639	0.8583220	Public Space, Streets and Drains
Lombard Street	Fair Haven	1	1.1650639	0.8583220	Public Space, Streets and Drains
Lombard Street	Fair Haven	1	1.1650639	0.8583220	Public Space, Streets and Drains

street_name	neighborhood	n_issues	street_length	issues_per_mile	request_type
Long Wharf Drive	Long Wharf	1	1.2041590	0.8304551	Public Space, Streets and Drains
Fountain Street	Westville	1	1.2172971	0.8214921	Public Space, Streets and Drains
Columbus Avenue	Hill	1	1.3543179	0.7383791	Public Space, Streets and Drains
Quinnipiac Avenue	Quinnipiac	1	1.3831448	0.7229901	Public Space, Streets and Drains
Edgewood Avenue	Edgewood	1	1.5831569	0.6316494	Public Space, Streets and Drains
Middletown Avenue	Quinnipiac	1	1.6784178	0.5957992	Public Space, Streets and Drains
Middletown Avenue	Quinnipiac	1	1.6784178	0.5957992	Public Space, Streets and Drains
Barnes Avenue	Hill	1	NA	NA	Public Space, Streets and Drains
Crescent Street	Newhallville	1	NA	NA	Public Space, Streets and Drains
Crescent Street	Newhallville	1	NA	NA	Public Space, Streets and Drains
Howard Avenue	Long Wharf	1	NA	NA	Public Space, Streets and Drains
James Street	Downtown	1	NA	NA	Public Space, Streets and Drains
Lexington Avenue	Annex	1	NA	NA	Public Space, Streets and Drains
Peck Street	Downtown	1	NA	NA	Public Space, Streets and Drains
Richmond Avenue	Downtown	1	NA	NA	Public Space, Streets and Drains
Sea Street	Long Wharf	1	NA	NA	Public Space, Streets and Drains
Sea Street	Long Wharf	1	NA	NA	Public Space, Streets and Drains
State Street		1	NA	NA	Public Space, Streets and Drains
State Street		1	NA	NA	Public Space, Streets and Drains
Valley Street		1	NA	NA	Public Space, Streets and Drains
Whalley Avenue	Dixwell	2	NA	NA	Public Space, Streets and Drains



street_name	neighborhood	n_issues	street_length	issues_per_mile	request_type
Dayton Street	Amity	4	0.0301614	132.6196919	Sidewalks and Curb damage
East Grand Avenue	Quinnipiac	1	0.0076975	129.9126074	Sidewalks and Curb damage
Olive Street	Wooster Square/Mill River	3	0.0236420	126.8930233	Sidewalks and Curb damage
Anthony Drive	East Shore	4	0.0349872	114.3274502	Sidewalks and Curb damage
Church Street	Hill	2	0.0185821	107.6302693	Sidewalks and Curb damage
Academy Street	Wooster Square/Mill River	4	0.0387836	103.1364649	Sidewalks and Curb damage
Olive Street	Wooster Square/Mill River	2	0.0236420	84.5953489	Sidewalks and Curb damage
Dayton Street	Amity	2	0.0301614	66.3098460	Sidewalks and Curb damage
Pardee Place	Amity	1	0.0156728	63.8048027	Sidewalks and Curb damage
Whittlesey Avenue	Beaver Hills	6	0.1033689	58.0445278	Sidewalks and Curb damage
Church Street	Hill	1	0.0185821	53.8151346	Sidewalks and Curb damage
Pardee Street	Annex	4	0.0757384	52.8133833	Sidewalks and Curb damage
Stewart Street	East Shore	3	0.0608551	49.2974337	Sidewalks and Curb damage
Salem Street	Hill	3	0.0664864	45.1220066	Sidewalks and Curb damage

street_name	neighborhood	n_issues	street_length	issues_per_mile	request_type
Huntington Road	East Shore	2	0.0451659	44.2812335	Sidewalks and Curb damage
Spring Street	Hill	1	0.0237186	42.1609176	Sidewalks and Curb damage
West Prospect Street	Amity	2	0.0511811	39.0769433	Sidewalks and Curb damage
West Prospect Street	Amity	2	0.0511811	39.0769433	Sidewalks and Curb damage
Whittlesey Avenue	Beaver Hills	4	0.1033689	38.6963519	Sidewalks and Curb damage
Lewis Street	Fair Haven	1	0.0293926	34.0221347	Sidewalks and Curb damage
Colonial Place	Westville	1	0.0299713	33.3652967	Sidewalks and Curb damage
Colonial Place	Westville	1	0.0299713	33.3652967	Sidewalks and Curb damage
Mansion Street	East Shore	2	0.0602345	33.2035687	Sidewalks and Curb damage
Dayton Street	Amity	1	0.0301614	33.1549230	Sidewalks and Curb damage
Porter Street	West River	3	0.0951061	31.5437081	Sidewalks and Curb damage
Chestnut Street	Wooster Square/Mill River	2	0.0645434	30.9868935	Sidewalks and Curb damage
Woodland Street	Dixwell	4	0.1331103	30.0502741	Sidewalks and Curb damage
Ellsworth Avenue	West River	2	0.0715905	27.9366542	Sidewalks and Curb damage
Ellsworth Avenue	West River	2	0.0715905	27.9366542	Sidewalks and Curb damage
Lafayette Street	Hill	3	0.1112534	26.9654762	Sidewalks and Curb damage
Bradley Street	East Rock	1	0.0382562	26.1395637	Sidewalks and Curb damage
Huntington Avenue	Annex	3	0.1180665	25.4094010	Sidewalks and Curb damage
Bellevue Road	Beaver Hills	8	0.3176761	25.1828817	Sidewalks and Curb damage
Clinton Avenue	Fair Haven	7	0.2820954	24.8142962	Sidewalks and Curb damage
Hopkins Drive	East Shore	1	0.0405178	24.6804913	Sidewalks and Curb damage
Roydon Road	Beaver Hills	4	0.1686189	23.7221303	Sidewalks and Curb damage
Sperry Street	Dixwell	1	0.0421906	23.7019389	Sidewalks and Curb damage
Nelson Street	East Shore	3	0.1281936	23.4021057	Sidewalks and Curb damage
Chapel Street	Downtown	25	1.0692090	23.3817709	Sidewalks and Curb damage
Huntington Road	East Shore	1	0.0451659	22.1406167	Sidewalks and Curb damage
Wright Avenue	Amity	4	0.1820279	21.9746541	Sidewalks and Curb damage
Harrison Street	Westville	2	0.0920679	21.7231064	Sidewalks and Curb damage
Harrison Street	Westville	2	0.0920679	21.7231064	Sidewalks and Curb damage
Barnett Street	Westville	3	0.1385054	21.6598040	Sidewalks and Curb damage
Hyde Street	East Shore	3	0.1399378	21.4381030	Sidewalks and Curb damage
Ellsworth Avenue	Beaver Hills	9	0.4252091	21.1660570	Sidewalks and Curb damage
Elaine Terrace	Annex	2	0.0973232	20.5500807	Sidewalks and Curb damage
Woodside Terrace	Westville	1	0.0493074	20.2809457	Sidewalks and Curb damage
Whittlesey Avenue	Beaver Hills	2	0.1033689	19.3481759	Sidewalks and Curb damage
State Street	East Rock	6	0.3186086	18.8318823	Sidewalks and Curb damage
Humphrey Street	East Rock	10	0.5382259	18.5795600	Sidewalks and Curb damage
Orange Street	East Rock	14	0.7671879	18.2484630	Sidewalks and Curb damage
Morris Cove Road	East Shore	1	0.0550963	18.1500481	Sidewalks and Curb damage
University Place	Dwight	2	0.1104890	18.1013570	Sidewalks and Curb damage
Palmieri Avenue	Quinnipiac	2	0.1117958	17.8897583	Sidewalks and Curb damage
Roydon Road	Beaver Hills	3	0.1686189	17.7915977	Sidewalks and Curb damage
Cora Street	East Shore	1	0.0566914	17.6393728	Sidewalks and Curb damage
Whitney Avenue	Downtown	3	0.1703607	17.6096904	Sidewalks and Curb damage
East Pearl Street	Fair Haven	3	0.1705197	17.5932711	Sidewalks and Curb damage
Sherman Avenue	West River	3	0.1714407	17.4987590	Sidewalks and Curb damage
Florence Avenue	East Shore	3	0.1747578	17.1666110	Sidewalks and Curb damage
Terrace Street	Annex	3	0.1756267	17.0816855	Sidewalks and Curb damage
Sherman Avenue	Dwight	3	0.1757774	17.0670427	Sidewalks and Curb damage
Ocean View Street	East Shore	2	0.1174109	17.0341898	Sidewalks and Curb damage
Huntington Avenue	Annex	2	0.1180665	16.9396007	Sidewalks and Curb damage
Edwards Street	Downtown	1	0.0590633	16.9309892	Sidewalks and Curb damage
Onyx Street	Beaver Hills	1	0.0599089	16.6920041	Sidewalks and Curb damage
Byron Place	Westville	2	0.1203152	16.6230093	Sidewalks and Curb damage
Mansion Street	East Shore	1	0.0602345	16.6017843	Sidewalks and Curb damage
Brownell Street	Edgewood	3	0.1814070	16.5374024	Sidewalks and Curb damage
Stewart Street	East Shore	1	0.0608551	16.4324779	Sidewalks and Curb damage
Girard Avenue	East Shore	6	0.3667646	16.3592651	Sidewalks and Curb damage
Alston Avenue	Westville	4	0.2456260	16.2849222	Sidewalks and Curb damage
Winthrop Avenue	Edgewood	3	0.1845038	16.2598256	Sidewalks and Curb damage
Park Street	Downtown	5	0.3078484	16.2417619	Sidewalks and Curb damage
Kneeland Road	East Shore	4	0.2473367	16.1722886	Sidewalks and Curb damage
Orange Street	East Rock	12	0.7671879	15.6415398	Sidewalks and Curb damage
Vista Terrace	Westville	2	0.1280661	15.6169308	Sidewalks and Curb damage

street_name	neighborhood	n_issues	street_length	issues_per_mile	request_type
Vista Terrace	Westville	2	0.1280661	15.6169308	Sidewalks and Curb damage
Chestnut Street	Wooster Square/Mill River	1	0.0645434	15.4934467	Sidewalks and Curb damage
Chestnut Street	Wooster Square/Mill River	1	0.0645434	15.4934467	Sidewalks and Curb damage
Pond Street	Newhallville	4	0.2664687	15.0111439	Sidewalks and Curb damage
Elmer Street	East Shore	2	0.1336956	14.9593591	Sidewalks and Curb damage
West Rock Avenue	Westville	6	0.4035379	14.8684919	Sidewalks and Curb damage
Elizabeth Ann Drive	East Shore	2	0.1353908	14.7720507	Sidewalks and Curb damage
Lowin Avenue	Westville	1	0.0683579	14.6288860	Sidewalks and Curb damage
Edgehill Road	Prospect Hill	2	0.1378383	14.5097523	Sidewalks and Curb damage
Winchester Avenue	Dixwell	3	0.2075273	14.4559267	Sidewalks and Curb damage
Monroe Street	Fair Haven	3	0.2076276	14.4489471	Sidewalks and Curb damage
Everit Street	East Rock	4	0.2798885	14.2914069	Sidewalks and Curb damage
Alden Avenue	Westville	6	0.4243344	14.1397926	Sidewalks and Curb damage
Hudson Street	Dixwell	1	0.0710989	14.0649082	Sidewalks and Curb damage
Hilltop Road	Amity	2	0.1426086	14.0243962	Sidewalks and Curb damage
Gold Street	Hill	1	0.0714483	13.9961294	Sidewalks and Curb damage
Orange Street	Downtown	8	0.5766699	13.8727552	Sidewalks and Curb damage
Beecher Place	East Shore	2	0.1448896	13.8036113	Sidewalks and Curb damage
Englewood Drive	Westville	3	0.2216909	13.5323526	Sidewalks and Curb damage
Greenwich Avenue	Hill	3	0.2219064	13.5192165	Sidewalks and Curb damage
Emerson Street	Westville	1	0.0744940	13.4238949	Sidewalks and Curb damage
East Street	Long Wharf	1	0.0746010	13.4046496	Sidewalks and Curb damage
Rowe Street	Fair Haven	2	0.1500757	13.3266110	Sidewalks and Curb damage
Howard Avenue	Hill	10	0.7518806	13.2999848	Sidewalks and Curb damage
Tyler Street	West River	1	0.0755413	13.2377838	Sidewalks and Curb damage
Mill River Street	Wooster Square/Mill River	1	0.0765550	13.0624998	Sidewalks and Curb damage
Anthony Street	Amity	2	0.1532072	13.0542180	Sidewalks and Curb damage
Birch Drive	Westville	1	0.0767624	13.0272081	Sidewalks and Curb damage
Platt Street	Dwight	1	0.0771797	12.9567812	Sidewalks and Curb damage
Fountain Terrace	Westville	2	0.1580052	12.6578137	Sidewalks and Curb damage
Upton Terrace	Annex	1	0.0804239	12.4341172	Sidewalks and Curb damage
Spencer Place	Westville	1	0.0806654	12.3968938	Sidewalks and Curb damage
Hall Street	East Shore	6	0.4851018	12.3685373	Sidewalks and Curb damage
South Orange Street	Hill	1	0.0818041	12.2243243	Sidewalks and Curb damage
Sylvan Avenue	Hill	7	0.5747179	12.1798879	Sidewalks and Curb damage
Bright Street	Fair Haven	1	0.0828362	12.0720112	Sidewalks and Curb damage
Bright Street	Fair Haven	1	0.0828362	12.0720112	Sidewalks and Curb damage
Main Street	Fair Haven	1	0.0829057	12.0618930	Sidewalks and Curb damage
Hamilton Street	Wooster Square/Mill River	2	0.1671504	11.9652692	Sidewalks and Curb damage
Roydon Road	Beaver Hills	2	0.1686189	11.8610651	Sidewalks and Curb damage
Whitney Avenue	Downtown	2	0.1703607	11.7397936	Sidewalks and Curb damage
Townsend Avenue	Annex	4	0.3407540	11.7386721	Sidewalks and Curb damage
Pleasant Street	East Rock	1	0.0862263	11.5973877	Sidewalks and Curb damage
Terrace Street	Annex	2	0.1756267	11.3877903	Sidewalks and Curb damage
Sherman Avenue	Dwight	2	0.1757774	11.3780285	Sidewalks and Curb damage
Church Street	Downtown	5	0.4395389	11.3755583	Sidewalks and Curb damage
State Street	Wooster Square/Mill River	4	0.3524380	11.3495147	Sidewalks and Curb damage
Pond Street	Newhallville	3	0.2664687	11.2583579	Sidewalks and Curb damage
Chapel Street	Downtown	12	1.0692090	11.2232500	Sidewalks and Curb damage
Fiore Street	Quinnipiac	1	0.0896859	11.1500213	Sidewalks and Curb damage
John Williamson Drive	Fair Haven	1	0.0897477	11.1423432	Sidewalks and Curb damage
Rock Hill Road	Fair Haven Heights	1	0.0901047	11.0981986	Sidewalks and Curb damage
Pearl Street	East Rock	3	0.2708955	11.0743804	Sidewalks and Curb damage
Oxford Street	Fair Haven Heights	2	0.1812281	11.0358150	Sidewalks and Curb damage
South Water Street	Hill	3	0.2730207	10.9881785	Sidewalks and Curb damage
Elm Street	Edgewood	9	0.8212605	10.9587643	Sidewalks and Curb damage
Lyon Street	Wooster Square/Mill River	2	0.1832697	10.9128771	Sidewalks and Curb damage
Welcome Street	Fair Haven Heights	1	0.0917225	10.9024454	Sidewalks and Curb damage
Young Street	Beaver Hills	1	0.0923668	10.8264041	Sidewalks and Curb damage
Young Street	Beaver Hills	1	0.0923668	10.8264041	Sidewalks and Curb damage
James Street	Fair Haven	4	0.3708896	10.7848817	Sidewalks and Curb damage
Loomis Place	Prospect Hill	1	0.0933225	10.7155245	Sidewalks and Curb damage
Clinton Avenue	Fair Haven	3	0.2820954	10.6346984	Sidewalks and Curb damage
Fairmont Avenue	Annex	3	0.2844030	10.5484114	Sidewalks and Curb damage

street_name	neighborhood	n_issues	street_length	issues_per_mile	request_type
Porter Street	West River	1	0.0951061	10.5145694	Sidewalks and Curb damage
Austin Street	West Rock	1	0.0969879	10.3105689	Sidewalks and Curb damage
Austin Street	West Rock	1	0.0969879	10.3105689	Sidewalks and Curb damage
Mechanic Street	East Rock	2	0.1973588	10.1338270	Sidewalks and Curb damage
Mechanic Street	East Rock	2	0.1973588	10.1338270	Sidewalks and Curb damage
6th Street	Hill	1	0.0987077	10.1309266	Sidewalks and Curb damage
Shelton Avenue	Newhallville	4	0.3973607	10.0664208	Sidewalks and Curb damage
Concord Street	East Shore	5	0.4973774	10.0527279	Sidewalks and Curb damage
Asylum Street	Hill	1	0.0997058	10.0295081	Sidewalks and Curb damage
Lexington Avenue	Fair Haven Heights	6	0.5997140	10.0047697	Sidewalks and Curb damage
Townsend Avenue	East Shore	9	0.9019680	9.9781808	Sidewalks and Curb damage
Hobart Street	Edgewood	2	0.2008622	9.9570775	Sidewalks and Curb damage
Lloyd Street	Fair Haven	2	0.2019659	9.9026600	Sidewalks and Curb damage
Roger White Drive	Beaver Hills	3	0.3109555	9.6476841	Sidewalks and Curb damage
Center Street	Downtown	1	0.1046627	9.5545017	Sidewalks and Curb damage
Marie Street	Fair Haven Heights	1	0.1063418	9.4036395	Sidewalks and Curb damage
Earl Street	Amity	1	0.1072484	9.3241460	Sidewalks and Curb damage
Woodward Avenue	Annex	4	0.4303357	9.2950680	Sidewalks and Curb damage
Myron Street	East Shore	3	0.3229276	9.2900091	Sidewalks and Curb damage
Doty Place	East Shore	1	0.1078126	9.2753510	Sidewalks and Curb damage
Burns Street	East Rock	1	0.1078643	9.2709082	Sidewalks and Curb damage
Mansfield Street	Dixwell	1	0.1081169	9.2492464	Sidewalks and Curb damage
Orchard Street	West River	1	0.1082599	9.2370263	Sidewalks and Curb damage
Cave Street	Newhallville	1	0.1085096	9.2157784	Sidewalks and Curb damage
Cedar Hill Avenue	East Rock	1	0.1098873	9.1002365	Sidewalks and Curb damage
Upton Terrace	East Shore	4	0.4403664	9.0833450	Sidewalks and Curb damage
Lafayette Street	Hill	1	0.1112534	8.9884921	Sidewalks and Curb damage
Winter Street	Dixwell	1	0.1115701	8.9629777	Sidewalks and Curb damage
Dwight Street	Dwight	3	0.3353290	8.9464378	Sidewalks and Curb damage
Rosewood Avenue	Fair Haven Heights	1	0.1120488	8.9246829	Sidewalks and Curb damage
Townsend Avenue	East Shore	8	0.9019680	8.8694941	Sidewalks and Curb damage
Dover Street	Fair Haven	3	0.3421907	8.7670416	Sidewalks and Curb damage
Valley Street	Westville	1	0.1141193	8.7627594	Sidewalks and Curb damage
Judson Avenue	West River	3	0.3439035	8.7233761	Sidewalks and Curb damage
Sherland Avenue	Fair Haven Heights	1	0.1156844	8.6442065	Sidewalks and Curb damage
Sherland Avenue	Fair Haven Heights	1	0.1156844	8.6442065	Sidewalks and Curb damage
Long Hill Terrace	Westville	1	0.1158467	8.6320957	Sidewalks and Curb damage
William Street	Wooster Square/Mill River	2	0.2332586	8.5741758	Sidewalks and Curb damage
Tuttle Drive	East Shore	2	0.2358752	8.4790600	Sidewalks and Curb damage
Huntington Avenue	Annex	1	0.1180665	8.4698003	Sidewalks and Curb damage
Bishop Street	East Rock	5	0.5907038	8.4644796	Sidewalks and Curb damage
Sheldon Terrace	Prospect Hill	1	0.1184801	8.4402347	Sidewalks and Curb damage
Morris Avenue	East Shore	1	0.1185613	8.4344554	Sidewalks and Curb damage
Eastern Street	Fair Haven Heights	3	0.3622149	8.2823766	Sidewalks and Curb damage
Foster Street	East Rock	3	0.3627332	8.2705418	Sidewalks and Curb damage
Cleveland Road	Westville	4	0.4858063	8.2337339	Sidewalks and Curb damage
Wooster Street	Wooster Square/Mill River	4	0.4859004	8.2321399	Sidewalks and Curb damage
Atwater Street	Fair Haven	2	0.2431367	8.2258254	Sidewalks and Curb damage
Atwater Street	Fair Haven	2	0.2431367	8.2258254	Sidewalks and Curb damage
Tolli Terrace	East Shore	1	0.1216162	8.2225875	Sidewalks and Curb damage
Central Avenue	Westville	4	0.4902698	8.1587732	Sidewalks and Curb damage
Clarendon Street	Annex	1	0.1227949	8.1436622	Sidewalks and Curb damage
Alston Avenue	Westville	2	0.2456260	8.1424611	Sidewalks and Curb damage
Kneeland Road	East Shore	2	0.2473367	8.0861443	Sidewalks and Curb damage
Elliot Street	Hill	1	0.1242936	8.0454694	Sidewalks and Curb damage
Concord Street	East Shore	4	0.4973774	8.0421823	Sidewalks and Curb damage
Thorn Street	Hill	1	0.1245535	8.0286767	Sidewalks and Curb damage
Frederick Street	Amity	2	0.2507044	7.9775227	Sidewalks and Curb damage
Whitney Avenue	East Rock	3	0.3779844	7.9368350	Sidewalks and Curb damage
Diamond Street	Beaver Hills	3	0.3817897	7.8577284	Sidewalks and Curb damage
Marvel Road	Westville	1	0.1276762	7.8323129	Sidewalks and Curb damage
Marvel Road	Westville	1	0.1276762	7.8323129	Sidewalks and Curb damage
Carmel Street	Beaver Hills	1	0.1279147	7.8177111	Sidewalks and Curb damage
Farren Avenue	Annex	1	0.1280419	7.8099446	Sidewalks and Curb damage

street_name	neighborhood	n_issues	street_length	issues_per_mile	request_type
Farren Avenue	Annex	1	0.1280419	7.8099446	Sidewalks and Curb damage
Vista Terrace	Westville	1	0.1280661	7.8084654	Sidewalks and Curb damage
Prospect Street	Prospect Hill	3	0.3842830	7.8067464	Sidewalks and Curb damage
Prospect Street	Prospect Hill	3	0.3842830	7.8067464	Sidewalks and Curb damage
Nelson Street	East Shore	1	0.1281936	7.8007019	Sidewalks and Curb damage
Newhall Street	Newhallville	2	0.2573993	7.7700287	Sidewalks and Curb damage
Audubon Street	Downtown	2	0.2578558	7.7562743	Sidewalks and Curb damage
Kensington Street	Dwight	1	0.1297747	7.7056615	Sidewalks and Curb damage
Hard Street	West Rock	1	0.1307072	7.6506898	Sidewalks and Curb damage
Alfred Street	East Shore	1	0.1322927	7.5589978	Sidewalks and Curb damage
Blake Street	Beaver Hills	2	0.2650407	7.5460104	Sidewalks and Curb damage
Elizabeth Street	Newhallville	2	0.2659132	7.5212517	Sidewalks and Curb damage
Ray Road	Westville	3	0.4009101	7.4829743	Sidewalks and Curb damage
York Street	Downtown	3	0.4029923	7.4443117	Sidewalks and Curb damage
Summit Street	Fair Haven Heights	2	0.2704750	7.3944000	Sidewalks and Curb damage
Summit Street	Fair Haven Heights	2	0.2704750	7.3944000	Sidewalks and Curb damage
Elizabeth Ann Drive	East Shore	1	0.1353908	7.3860253	Sidewalks and Curb damage
Clover Place	Hill	1	0.1354510	7.3827445	Sidewalks and Curb damage
Clover Place	Hill	1	0.1354510	7.3827445	Sidewalks and Curb damage
Harding Place	Newhallville	1	0.1355659	7.3764866	Sidewalks and Curb damage
Adeline Street	Hill	2	0.2741505	7.2952626	Sidewalks and Curb damage
Adeline Street	Hill	2	0.2741505	7.2952626	Sidewalks and Curb damage
Stuyvesant Avenue	East Shore	3	0.4115464	7.2895788	Sidewalks and Curb damage
Stevens Street	Hill	1	0.1393639	7.1754596	Sidewalks and Curb damage
Hyde Street	East Shore	1	0.1399378	7.1460343	Sidewalks and Curb damage
Dixwell Avenue	Dixwell	2	0.2801822	7.1382126	Sidewalks and Curb damage
Mumford Road	Westville	1	0.1409902	7.0926903	Sidewalks and Curb damage
Alden Avenue	Westville	3	0.4243344	7.0698963	Sidewalks and Curb damage
Ellsworth Avenue	Beaver Hills	3	0.4252091	7.0553523	Sidewalks and Curb damage
Elm Street	Downtown	6	0.8568449	7.0024341	Sidewalks and Curb damage
Woodbridge Avenue	Westville	2	0.2858210	6.9973858	Sidewalks and Curb damage
Butler Street	Newhallville	1	0.1445040	6.9202230	Sidewalks and Curb damage
Winthrop Avenue	West River	1	0.1448926	6.9016652	Sidewalks and Curb damage
Winthrop Avenue	West River	1	0.1448926	6.9016652	Sidewalks and Curb damage
Dean Street	East Shore	2	0.2898090	6.9010963	Sidewalks and Curb damage
Liberty Street	Hill	1	0.1466821	6.8174666	Sidewalks and Curb damage
Ramsdell Street	Amity	2	0.2945843	6.7892277	Sidewalks and Curb damage
Ramsdell Street	Amity	2	0.2945843	6.7892277	Sidewalks and Curb damage
Hillside Avenue	Annex	1	0.1500292	6.6653678	Sidewalks and Curb damage
Whalley Avenue	Beaver Hills	3	0.4593522	6.5309371	Sidewalks and Curb damage
Anthony Street	Amity	1	0.1532072	6.5271090	Sidewalks and Curb damage
Anthony Street	Amity	1	0.1532072	6.5271090	Sidewalks and Curb damage
Colony Road	Beaver Hills	2	0.3082192	6.4888881	Sidewalks and Curb damage
Colony Road	Beaver Hills	2	0.3082192	6.4888881	Sidewalks and Curb damage
Temple Street	Downtown	4	0.6225582	6.4251020	Sidewalks and Curb damage
Hubinger Street	Edgewood	1	0.1560082	6.4099175	Sidewalks and Curb damage
Hubinger Street	Edgewood	1	0.1560082	6.4099175	Sidewalks and Curb damage
Dewitt Street	Hill	1	0.1568889	6.3739391	Sidewalks and Curb damage
Norton Street	Beaver Hills	1	0.1578577	6.3348179	Sidewalks and Curb damage
Bellevue Road	Beaver Hills	2	0.3176761	6.2957204	Sidewalks and Curb damage
State Street	East Rock	2	0.3186086	6.2772941	Sidewalks and Curb damage
Victory Drive	Amity	1	0.1596160	6.2650344	Sidewalks and Curb damage
Stimson Road	Beaver Hills	1	0.1601223	6.2452275	Sidewalks and Curb damage
Stimson Road	Beaver Hills	1	0.1601223	6.2452275	Sidewalks and Curb damage
Grand Avenue	Downtown	1	0.1613423	6.1980042	Sidewalks and Curb damage
Grand Avenue	Downtown	1	0.1613423	6.1980042	Sidewalks and Curb damage
Hall Street	East Shore	3	0.4851018	6.1842687	Sidewalks and Curb damage
Avon Street	East Rock	2	0.3236677	6.1791765	Sidewalks and Curb damage
Cleveland Road	Westville	3	0.4858063	6.1753004	Sidewalks and Curb damage
State Street	Downtown	4	0.6486321	6.1668241	Sidewalks and Curb damage
State Street	Downtown	4	0.6486321	6.1668241	Sidewalks and Curb damage
Ford Street	Newhallville	1	0.1625887	6.1504904	Sidewalks and Curb damage
Laurel Road	Westville	1	0.1630568	6.1328327	Sidewalks and Curb damage
Wallace Street	Wooster Square/Mill River	1	0.1633061	6.1234712	Sidewalks and Curb damage

street_name	neighborhood	n_issues	street_length	issues_per_mile	request_type
Central Avenue	Westville	3	0.4902698	6.1190799	Sidewalks and Curb damage
Douglass Avenue	East Shore	1	0.1639597	6.0990590	Sidewalks and Curb damage
Beacon Avenue	Annex	1	0.1649036	6.0641489	Sidewalks and Curb damage
Beacon Avenue	Annex	1	0.1649036	6.0641489	Sidewalks and Curb damage
East Rock Road	Prospect Hill	3	0.5000661	5.9992073	Sidewalks and Curb damage
Dwight Street	Dwight	2	0.3353290	5.9642919	Sidewalks and Curb damage
George Street	West River	4	0.6727236	5.9459788	Sidewalks and Curb damage
Linden Street	East Rock	3	0.5086579	5.8978742	Sidewalks and Curb damage
Downing Street	Fair Haven	1	0.1697196	5.8920722	Sidewalks and Curb damage
Whitney Avenue	Downtown	1	0.1703607	5.8698968	Sidewalks and Curb damage
Townsend Avenue	Annex	2	0.3407540	5.8693360	Sidewalks and Curb damage
George Street	Downtown	5	0.8539665	5.8550309	Sidewalks and Curb damage
Sherman Avenue	West River	1	0.1714407	5.8329197	Sidewalks and Curb damage
Sherman Avenue	West River	1	0.1714407	5.8329197	Sidewalks and Curb damage
Sea Street	Hill	3	0.5185995	5.7848113	Sidewalks and Curb damage
Nicoll Street	East Rock	2	0.3493867	5.7243171	Sidewalks and Curb damage
Nicoll Street	East Rock	2	0.3493867	5.7243171	Sidewalks and Curb damage
Florence Avenue	East Shore	1	0.1747578	5.7222037	Sidewalks and Curb damage
Crown Street	Downtown	5	0.8791276	5.6874565	Sidewalks and Curb damage
State Street	Wooster Square/Mill River	2	0.3524380	5.6747574	Sidewalks and Curb damage
Eld Street	Downtown	1	0.1776704	5.6284003	Sidewalks and Curb damage
Cold Spring Street	East Rock	2	0.3557521	5.6218922	Sidewalks and Curb damage
High Street	Downtown	2	0.3592231	5.5675710	Sidewalks and Curb damage
High Street	Downtown	2	0.3592231	5.5675710	Sidewalks and Curb damage
Waterfront Street	Annex	1	0.1805362	5.5390555	Sidewalks and Curb damage
Eastern Street	Fair Haven Heights	2	0.3622149	5.5215844	Sidewalks and Curb damage
Oxford Street	Fair Haven Heights	1	0.1812281	5.5179075	Sidewalks and Curb damage
Oxford Street	Fair Haven Heights	1	0.1812281	5.5179075	Sidewalks and Curb damage
Brownell Street	Edgewood	1	0.1814070	5.5124675	Sidewalks and Curb damage
Wright Avenue	Amity	1	0.1820279	5.4936635	Sidewalks and Curb damage
Rosette Street	Hill	3	0.5461249	5.4932488	Sidewalks and Curb damage
Elm Street	Dwight	4	0.7384336	5.4168713	Sidewalks and Curb damage
Quinnipiac Avenue	Fair Haven Heights	3	0.5547728	5.4076194	Sidewalks and Curb damage
4th Street	Hill	1	0.1878715	5.3227859	Sidewalks and Curb damage
Cranston Street	Quinnipiac	2	0.3765051	5.3120131	Sidewalks and Curb damage
Whitney Avenue	East Rock	2	0.3779844	5.2912233	Sidewalks and Curb damage
Stevenson Road	Westville	3	0.5723197	5.2418254	Sidewalks and Curb damage
Stevenson Road	Westville	3	0.5723197	5.2418254	Sidewalks and Curb damage
Prospect Street	Prospect Hill	2	0.3842830	5.2044976	Sidewalks and Curb damage
Crescent Street	Beaver Hills	4	0.7721049	5.1806431	Sidewalks and Curb damage
Fulton Terrace	Annex	1	0.1947800	5.1339983	Sidewalks and Curb damage
Morris Street	Hill	1	0.1949966	5.1282938	Sidewalks and Curb damage
Olive Street	Downtown	1	0.1956954	5.1099821	Sidewalks and Curb damage
Shelton Avenue	Newhallville	2	0.3973607	5.0332104	Sidewalks and Curb damage
Huntington Street	Newhallville	2	0.3980714	5.0242245	Sidewalks and Curb damage
West Rock Avenue	Westville	2	0.4035379	4.9561640	Sidewalks and Curb damage
Lloyd Street	Fair Haven	1	0.2019659	4.9513300	Sidewalks and Curb damage
Valley Street	West Rock	1	0.2039795	4.9024528	Sidewalks and Curb damage
Pendleton Street	Edgewood	1	0.2065789	4.8407662	Sidewalks and Curb damage
Pendleton Street	Edgewood	1	0.2065789	4.8407662	Sidewalks and Curb damage
Howard Street	Fair Haven Heights	1	0.2066037	4.8401848	Sidewalks and Curb damage
Temple Street	Downtown	3	0.6225582	4.8188265	Sidewalks and Curb damage
Winchester Avenue	Dixwell	1	0.2075273	4.8186422	Sidewalks and Curb damage
Monroe Street	Fair Haven	1	0.2076276	4.8163157	Sidewalks and Curb damage
Grove Street	Downtown	3	0.6299576	4.7622253	Sidewalks and Curb damage
College Street	Downtown	2	0.4274058	4.6793936	Sidewalks and Curb damage
College Street	Downtown	2	0.4274058	4.6793936	Sidewalks and Curb damage
Eagle Street	East Rock	1	0.2153659	4.6432616	Sidewalks and Curb damage
Eagle Street	East Rock	1	0.2153659	4.6432616	Sidewalks and Curb damage
Gibbs Street	Newhallville	1	0.2178462	4.5903955	Sidewalks and Curb damage
Read Street	Newhallville	2	0.4366729	4.5800868	Sidewalks and Curb damage
Church Street	Downtown	2	0.4395389	4.5502233	Sidewalks and Curb damage
Whitney Avenue	Prospect Hill	1	0.2216697	4.5112175	Sidewalks and Curb damage
Englewood Drive	Westville	1	0.2216909	4.5107842	Sidewalks and Curb damage

street_name	neighborhood	n_issues	street_length	issues_per_mile	request_type
Fitch Street	West Rock	1	0.2247947	4.4485041	Sidewalks and Curb damage
Elmwood Road	Westville	1	0.2258883	4.4269670	Sidewalks and Curb damage
Elmwood Road	Westville	1	0.2258883	4.4269670	Sidewalks and Curb damage
Edgewood Avenue	Edgewood	7	1.5831569	4.4215455	Sidewalks and Curb damage
Edgewood Avenue	Edgewood	7	1.5831569	4.4215455	Sidewalks and Curb damage
Amistad Street	Hill	1	0.2265678	4.4136901	Sidewalks and Curb damage
Barclay Street	Hill	1	0.2268349	4.4084920	Sidewalks and Curb damage
Barclay Street	Hill	1	0.2268349	4.4084920	Sidewalks and Curb damage
Curtis Drive	Westville	2	0.4545375	4.4000771	Sidewalks and Curb damage
County Street	Dixwell	1	0.2289977	4.3668554	Sidewalks and Curb damage
Beverly Road	Amity	1	0.2312253	4.3247859	Sidewalks and Curb damage
Gilbert Avenue	West River	2	0.4632152	4.3176478	Sidewalks and Curb damage
Lombard Street	Fair Haven	5	1.1650639	4.2916100	Sidewalks and Curb damage
William Street	Wooster Square/Mill River	1	0.2332586	4.2870879	Sidewalks and Curb damage
Norton Street	Edgewood	1	0.2352372	4.2510284	Sidewalks and Curb damage
Lawrence Street	East Rock	3	0.7099764	4.2254924	Sidewalks and Curb damage
Nash Street	East Rock	1	0.2373071	4.2139488	Sidewalks and Curb damage
Nash Street	East Rock	1	0.2373071	4.2139488	Sidewalks and Curb damage
Nash Street	East Rock	1	0.2373071	4.2139488	Sidewalks and Curb damage
Prospect Street	Downtown	1	0.2393937	4.1772192	Sidewalks and Curb damage
Prospect Street	Downtown	1	0.2393937	4.1772192	Sidewalks and Curb damage
Dickerman Street	Dixwell	1	0.2394817	4.1756837	Sidewalks and Curb damage
Hervey Street	East Shore	1	0.2409162	4.1508205	Sidewalks and Curb damage
Wooster Street	Wooster Square/Mill River	2	0.4859004	4.1160700	Sidewalks and Curb damage
Rock Street	East Rock	1	0.2431253	4.1131056	Sidewalks and Curb damage
Edwards Street	Prospect Hill	1	0.2442891	4.0935102	Sidewalks and Curb damage
Lancraft Street	Annex	1	0.2463691	4.0589501	Sidewalks and Curb damage
Mansfield Street	Prospect Hill	1	0.2473215	4.0433198	Sidewalks and Curb damage
Howard Avenue	Hill	3	0.7518806	3.9899954	Sidewalks and Curb damage
Frederick Street	Amity	1	0.2507044	3.9887614	Sidewalks and Curb damage
Willis Street	Newhallville	1	0.2512949	3.9793884	Sidewalks and Curb damage
John W Murphy Drive	Fair Haven	1	0.2524125	3.9617687	Sidewalks and Curb damage
John W Murphy Drive	Fair Haven	1	0.2524125	3.9617687	Sidewalks and Curb damage
Quinnipiac Avenue	Annex	1	0.2533323	3.9473853	Sidewalks and Curb damage
Parker Place	East Shore	1	0.2534893	3.9449391	Sidewalks and Curb damage
Clark Street	East Rock	1	0.2535524	3.9439575	Sidewalks and Curb damage
George Street	Dwight	1	0.2555403	3.9132773	Sidewalks and Curb damage
Harper Avenue	Amity	1	0.2555486	3.9131507	Sidewalks and Curb damage
Newhall Street	Newhallville	1	0.2573993	3.8850143	Sidewalks and Curb damage
Saint Ronan Street	Prospect Hill	1	0.2629210	3.8034246	Sidewalks and Curb damage
Admiral Street	Dixwell	1	0.2637342	3.7916967	Sidewalks and Curb damage
Admiral Street	Dixwell	1	0.2637342	3.7916967	Sidewalks and Curb damage
Blake Street	Beaver Hills	1	0.2650407	3.7730052	Sidewalks and Curb damage
Blake Street	Beaver Hills	1	0.2650407	3.7730052	Sidewalks and Curb damage
Pond Street	Newhallville	1	0.2664687	3.7527860	Sidewalks and Curb damage
Grafton Street	Fair Haven	2	0.5334183	3.7494026	Sidewalks and Curb damage
Humphrey Street	East Rock	2	0.5382259	3.7159120	Sidewalks and Curb damage
Ellsworth Avenue	Edgewood	1	0.2692809	3.7135937	Sidewalks and Curb damage
Ellsworth Avenue	Edgewood	1	0.2692809	3.7135937	Sidewalks and Curb damage
Ellsworth Avenue	Edgewood	1	0.2692809	3.7135937	Sidewalks and Curb damage
Yale Avenue	Westville	2	0.5402933	3.7016929	Sidewalks and Curb damage
Pearl Street	East Rock	1	0.2708955	3.6914601	Sidewalks and Curb damage
Fowler Street	Amity	1	0.2711998	3.6873179	Sidewalks and Curb damage
Starr Street	Prospect Hill	1	0.2714071	3.6845024	Sidewalks and Curb damage
Pope Street	East Shore	1	0.2720676	3.6755567	Sidewalks and Curb damage
South Water Street	Hill	1	0.2730207	3.6627262	Sidewalks and Curb damage
South Water Street	Hill	1	0.2730207	3.6627262	Sidewalks and Curb damage
Kohary Drive	Westville	1	0.2739793	3.6499103	Sidewalks and Curb damage
Kohary Drive	Westville	1	0.2739793	3.6499103	Sidewalks and Curb damage
Kohary Drive	Westville	1	0.2739793	3.6499103	Sidewalks and Curb damage
Whalley Avenue	Westville	2	0.5515371	3.6262291	Sidewalks and Curb damage
Whalley Avenue	Westville	2	0.5515371	3.6262291	Sidewalks and Curb damage
Ivy Street	Newhallville	2	0.5532220	3.6151850	Sidewalks and Curb damage
Quinnipiac Avenue	Fair Haven Heights	2	0.5547728	3.6050796	Sidewalks and Curb damage

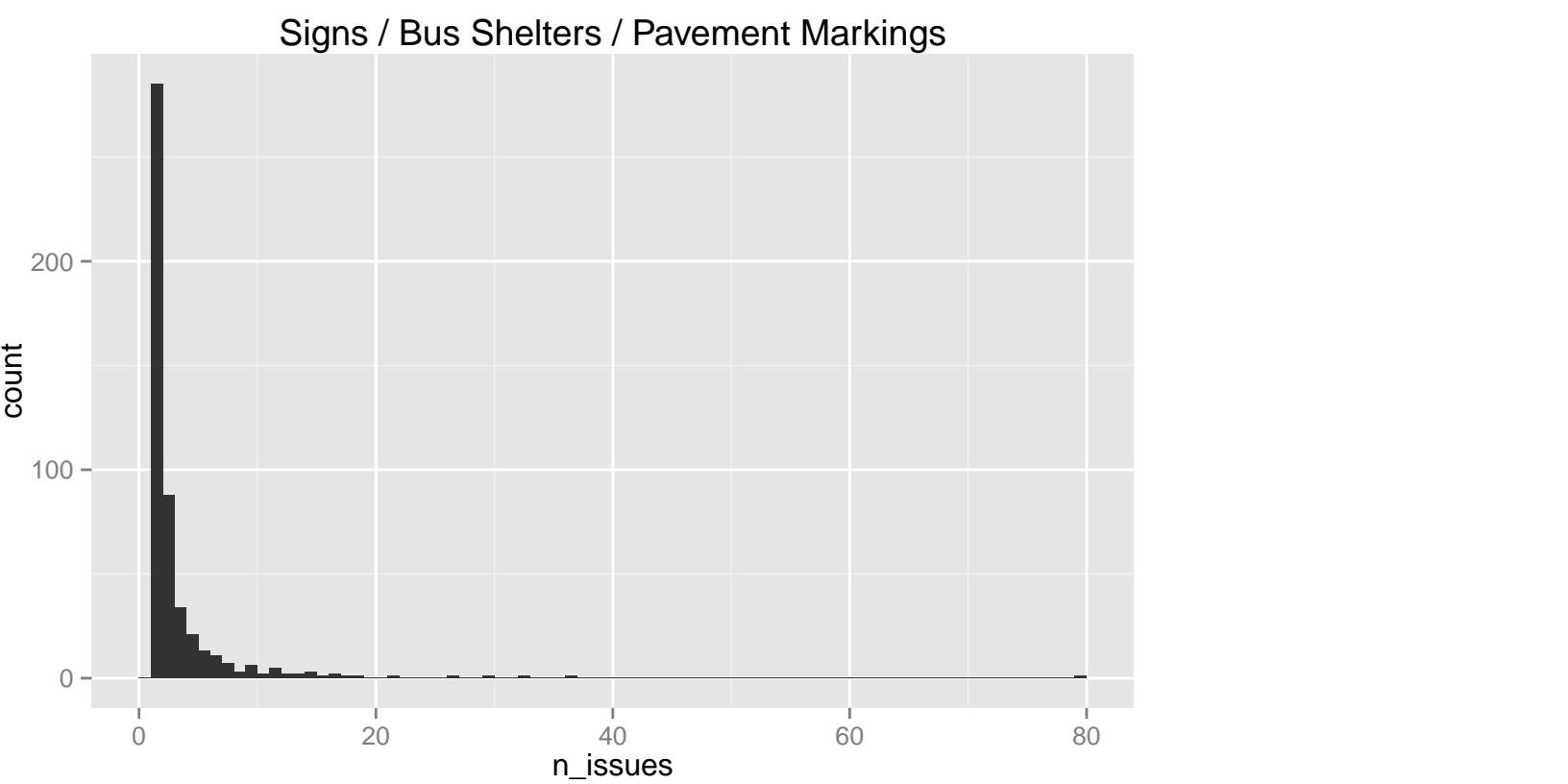


street_name	neighborhood	n_issues	street_length	issues_per_mile	request_type
Quinnipiac Avenue	Fair Haven Heights	2	0.5547728	3.6050796	Sidewalks and Curb damage
Front Street	Fair Haven	3	0.8335743	3.5989593	Sidewalks and Curb damage
Front Street	Fair Haven	3	0.8335743	3.5989593	Sidewalks and Curb damage
Dixwell Avenue	Newhallville	1	0.2788937	3.5855960	Sidewalks and Curb damage
Westerleigh Road	Amity	1	0.2838442	3.5230600	Sidewalks and Curb damage
Westerleigh Road	Amity	1	0.2838442	3.5230600	Sidewalks and Curb damage
Ley Street	East Shore	1	0.2839210	3.5221067	Sidewalks and Curb damage
Fairmont Avenue	Annex	1	0.2844030	3.5161371	Sidewalks and Curb damage
George Street	Downtown	3	0.8539665	3.5130185	Sidewalks and Curb damage
Woodbridge Avenue	Westville	1	0.2858210	3.4986929	Sidewalks and Curb damage
Woodbridge Avenue	Westville	1	0.2858210	3.4986929	Sidewalks and Curb damage
Sylvan Avenue	Hill	2	0.5747179	3.4799680	Sidewalks and Curb damage
Farnham Avenue	West Rock	1	0.2881945	3.4698790	Sidewalks and Curb damage
Orange Street	Downtown	2	0.5766699	3.4681888	Sidewalks and Curb damage
Dean Street	East Shore	1	0.2898090	3.4505481	Sidewalks and Curb damage
Whalley Avenue	Edgewood	2	0.5833796	3.4282994	Sidewalks and Curb damage
Woodward Avenue	East Shore	2	0.5838340	3.4256314	Sidewalks and Curb damage
Davenport Avenue	Hill	2	0.5847153	3.4204680	Sidewalks and Curb damage
Crown Street	Downtown	3	0.8791276	3.4124739	Sidewalks and Curb damage
Munson Street	Dixwell	2	0.5891622	3.3946510	Sidewalks and Curb damage
Ramsdell Street	Amity	1	0.2945843	3.3946139	Sidewalks and Curb damage
Saint John Street	Wooster Square/Mill River	1	0.2985548	3.3494691	Sidewalks and Curb damage
Glen Road	Beaver Hills	2	0.5973037	3.3483804	Sidewalks and Curb damage
Lexington Avenue	Fair Haven Heights	2	0.5997140	3.3349232	Sidewalks and Curb damage
Lighthouse Road	East Shore	2	0.6076743	3.2912366	Sidewalks and Curb damage
Wall Street	Downtown	2	0.6197135	3.2272978	Sidewalks and Curb damage
Roger White Drive	Beaver Hills	1	0.3109555	3.2158947	Sidewalks and Curb damage
East Street	Wooster Square/Mill River	1	0.3109830	3.2156098	Sidewalks and Curb damage
East Street	Wooster Square/Mill River	1	0.3109830	3.2156098	Sidewalks and Curb damage
Norton Parkway	Beaver Hills	3	0.9471054	3.1675460	Sidewalks and Curb damage
Bellevue Road	Beaver Hills	1	0.3176761	3.1478602	Sidewalks and Curb damage
Valley Street	Amity	2	0.6360963	3.1441780	Sidewalks and Curb damage
Whalley Avenue	Dwight	2	0.6390170	3.1298074	Sidewalks and Curb damage
Maple Street	Edgewood	2	0.6464157	3.0939844	Sidewalks and Curb damage
Avon Street	East Rock	1	0.3236677	3.0895883	Sidewalks and Curb damage
East Rock Road	East Rock	1	0.3259498	3.0679572	Sidewalks and Curb damage
East Rock Road	East Rock	1	0.3259498	3.0679572	Sidewalks and Curb damage
Edwards Street	East Rock	2	0.6522110	3.0664921	Sidewalks and Curb damage
Bradley Street	Downtown	1	0.3305096	3.0256310	Sidewalks and Curb damage
Carlisle Street	Hill	1	0.3322039	3.0101992	Sidewalks and Curb damage
Dwight Street	Dwight	1	0.3353290	2.9821459	Sidewalks and Curb damage
George Street	West River	2	0.6727236	2.9729894	Sidewalks and Curb damage
Moreland Road	Beaver Hills	1	0.3408103	2.9341839	Sidewalks and Curb damage
Mitchell Drive	East Rock	1	0.3423740	2.9207828	Sidewalks and Curb damage
English Street	Fair Haven	1	0.3424198	2.9203920	Sidewalks and Curb damage
Judson Avenue	West River	1	0.3439035	2.9077920	Sidewalks and Curb damage
Judson Avenue	West River	1	0.3439035	2.9077920	Sidewalks and Curb damage
Quinnipiac Avenue	Quinnipiac	4	1.3831448	2.8919603	Sidewalks and Curb damage
Willow Street	East Rock	3	1.0397909	2.8851955	Sidewalks and Curb damage
Market Street	Fair Haven	1	0.3474226	2.8783385	Sidewalks and Curb damage
Court Street	Downtown	1	0.3482619	2.8714022	Sidewalks and Curb damage
Court Street	Downtown	1	0.3482619	2.8714022	Sidewalks and Curb damage
Glenview Terrace	Amity	1	0.3508537	2.8501906	Sidewalks and Curb damage
State Street	Wooster Square/Mill River	1	0.3524380	2.8373787	Sidewalks and Curb damage
Parmelee Avenue	West River	1	0.3564732	2.8052597	Sidewalks and Curb damage
Goffe Street	Dixwell	2	0.7134917	2.8031161	Sidewalks and Curb damage
High Street	Downtown	1	0.3592231	2.7837855	Sidewalks and Curb damage
Osborn Avenue	Beaver Hills	1	0.3592668	2.7834469	Sidewalks and Curb damage
Osborn Avenue	Beaver Hills	1	0.3592668	2.7834469	Sidewalks and Curb damage
Osborn Avenue	Beaver Hills	1	0.3592668	2.7834469	Sidewalks and Curb damage
Cedar Street	Hill	1	0.3605580	2.7734790	Sidewalks and Curb damage
Foster Street	East Rock	1	0.3627332	2.7568473	Sidewalks and Curb damage
Cliff Street	Prospect Hill	1	0.3634294	2.7515658	Sidewalks and Curb damage
Cliff Street	Prospect Hill	1	0.3634294	2.7515658	Sidewalks and Curb damage

street_name	neighborhood	n_issues	street_length	issues_per_mile	request_type
Girard Avenue	East Shore	1	0.3667646	2.7265442	Sidewalks and Curb damage
Foxon Hill Road	Quinnipiac	1	0.3707466	2.6972601	Sidewalks and Curb damage
James Street	Fair Haven	1	0.3708896	2.6962204	Sidewalks and Curb damage
West Street	Hill	1	0.3710308	2.6951943	Sidewalks and Curb damage
Meadow View Road	East Shore	1	0.3738438	2.6749141	Sidewalks and Curb damage
Whitney Avenue	East Rock	1	0.3779844	2.6456117	Sidewalks and Curb damage
Smith Avenue	Quinnipiac	1	0.3818222	2.6190199	Sidewalks and Curb damage
Clifton Street	Fair Haven Heights	2	0.7734665	2.5857618	Sidewalks and Curb damage
Clifton Street	Fair Haven Heights	2	0.7734665	2.5857618	Sidewalks and Curb damage
Water Street	Downtown	1	0.3868025	2.5852984	Sidewalks and Curb damage
Water Street	Downtown	1	0.3868025	2.5852984	Sidewalks and Curb damage
Kimberly Avenue	Hill	1	0.3958840	2.5259922	Sidewalks and Curb damage
Huntington Street	Newhallville	1	0.3980714	2.5121123	Sidewalks and Curb damage
Ray Road	Westville	1	0.4009101	2.4943248	Sidewalks and Curb damage
Ray Road	Westville	1	0.4009101	2.4943248	Sidewalks and Curb damage
York Street	Downtown	1	0.4029923	2.4814372	Sidewalks and Curb damage
York Street	Downtown	1	0.4029923	2.4814372	Sidewalks and Curb damage
West Rock Avenue	Westville	1	0.4035379	2.4780820	Sidewalks and Curb damage
Frank Street	Hill	1	0.4057516	2.4645622	Sidewalks and Curb damage
Elm Street	Edgewood	2	0.8212605	2.4352810	Sidewalks and Curb damage
Lawncrest Road	Amity	1	0.4109376	2.4334595	Sidewalks and Curb damage
Townsend Terrace	East Shore	1	0.4158746	2.4045709	Sidewalks and Curb damage
Alden Avenue	Westville	1	0.4243344	2.3566321	Sidewalks and Curb damage
Ellsworth Avenue	Beaver Hills	1	0.4252091	2.3517841	Sidewalks and Curb damage
Putnam Street	Hill	1	0.4254057	2.3506974	Sidewalks and Curb damage
George Street	Downtown	2	0.8539665	2.3420124	Sidewalks and Curb damage
Elm Street	Downtown	2	0.8568449	2.3341447	Sidewalks and Curb damage
Church Street	Downtown	1	0.4395389	2.2751117	Sidewalks and Curb damage
Lenox Street	Fair Haven Heights	1	0.4395843	2.2748765	Sidewalks and Curb damage
Canner Street	Prospect Hill	1	0.4435559	2.2545071	Sidewalks and Curb damage
Portsea Street	Hill	1	0.4491265	2.2265440	Sidewalks and Curb damage
Portsea Street	Hill	1	0.4491265	2.2265440	Sidewalks and Curb damage
Columbus Avenue	Hill	3	1.3543179	2.2151373	Sidewalks and Curb damage
Grand Avenue	Fair Haven	3	1.3560422	2.2123205	Sidewalks and Curb damage
Humphrey Street	Wooster Square/Mill River	1	0.4534891	2.2051244	Sidewalks and Curb damage
Whalley Avenue	Amity	2	0.9397124	2.1283108	Sidewalks and Curb damage
Westwood Road	Westville	1	0.4833635	2.0688366	Sidewalks and Curb damage
Westwood Road	Westville	1	0.4833635	2.0688366	Sidewalks and Curb damage
Cottage Street	East Rock	1	0.4867059	2.0546288	Sidewalks and Curb damage
Exchange Street	Fair Haven	2	0.9840836	2.0323476	Sidewalks and Curb damage
Oliver Road	Westville	1	0.4975069	2.0100225	Sidewalks and Curb damage
East Rock Road	Prospect Hill	1	0.5000661	1.9997358	Sidewalks and Curb damage
Water Street	Wooster Square/Mill River	1	0.5003431	1.9986285	Sidewalks and Curb damage
Chapel Street	Westville	2	1.0007034	1.9985941	Sidewalks and Curb damage
Ogden Street	Prospect Hill	1	0.5026422	1.9894866	Sidewalks and Curb damage
Livingston Street	East Rock	1	0.5061122	1.9758464	Sidewalks and Curb damage
Livingston Street	East Rock	1	0.5061122	1.9758464	Sidewalks and Curb damage
Chapel Street	Wooster Square/Mill River	2	1.0136879	1.9729939	Sidewalks and Curb damage
Linden Street	East Rock	1	0.5086579	1.9659581	Sidewalks and Curb damage
Sea Street	Hill	1	0.5185995	1.9282704	Sidewalks and Curb damage
Willow Street	East Rock	2	1.0397909	1.9234636	Sidewalks and Curb damage
Division Street	Newhallville	1	0.5201737	1.9224347	Sidewalks and Curb damage
Cove Street	East Shore	1	0.5240122	1.9083524	Sidewalks and Curb damage
Russell Street	Fair Haven Heights	2	1.0493334	1.9059720	Sidewalks and Curb damage
Willard Street	Westville	1	0.5263154	1.9000014	Sidewalks and Curb damage
Willard Street	Westville	1	0.5263154	1.9000014	Sidewalks and Curb damage
Glen Haven Road	Quinnipiac	1	0.5271026	1.8971640	Sidewalks and Curb damage
Fountain Street	Amity	2	1.0550222	1.8956947	Sidewalks and Curb damage
Chapel Street	Downtown	2	1.0692090	1.8705417	Sidewalks and Curb damage
Trumbull Street	Downtown	1	0.5370371	1.8620687	Sidewalks and Curb damage
Ivy Street	Newhallville	1	0.5532220	1.8075925	Sidewalks and Curb damage
Chapel Street	Dwight	1	0.5592869	1.7879911	Sidewalks and Curb damage
Webster Street	Dixwell	1	0.5700412	1.7542592	Sidewalks and Curb damage
Sylvan Avenue	Hill	1	0.5747179	1.7399840	Sidewalks and Curb damage

street_name	neighborhood	n_issues	street_length	issues_per_mile	request_type
Hazel Street	Newhallville	1	0.5753380	1.7381088	Sidewalks and Curb damage
Orange Street	Downtown	1	0.5766699	1.7340944	Sidewalks and Curb damage
Lombard Street	Fair Haven	2	1.1650639	1.7166440	Sidewalks and Curb damage
Davenport Avenue	Hill	1	0.5847153	1.7102340	Sidewalks and Curb damage
Bishop Street	East Rock	1	0.5907038	1.6928959	Sidewalks and Curb damage
Lexington Avenue	Fair Haven Heights	1	0.5997140	1.6674616	Sidewalks and Curb damage
Chapel Street	Edgewood	1	0.5999659	1.6667615	Sidewalks and Curb damage
Chapel Street	Edgewood	1	0.5999659	1.6667615	Sidewalks and Curb damage
Lighthouse Road	East Shore	1	0.6076743	1.6456183	Sidewalks and Curb damage
Fountain Street	Westville	2	1.2172971	1.6429842	Sidewalks and Curb damage
Temple Street	Downtown	1	0.6225582	1.6062755	Sidewalks and Curb damage
Fitch Street	Beaver Hills	1	0.6306368	1.5856987	Sidewalks and Curb damage
East Grand Avenue	Fair Haven Heights	1	0.6438653	1.5531198	Sidewalks and Curb damage
Maple Street	Edgewood	1	0.6464157	1.5469922	Sidewalks and Curb damage
Edwards Street	East Rock	1	0.6522110	1.5332461	Sidewalks and Curb damage
Lamberton Street	Hill	1	0.6740861	1.4834900	Sidewalks and Curb damage
Wolcott Street	Fair Haven	1	0.6762547	1.4787329	Sidewalks and Curb damage
Grand Avenue	Fair Haven	2	1.3560422	1.4748804	Sidewalks and Curb damage
Saltonstall Avenue	Fair Haven	1	0.6818528	1.4665922	Sidewalks and Curb damage
Edgewood Avenue	Dwight	1	0.6831305	1.4638493	Sidewalks and Curb damage
Quinnipiac Avenue	Quinnipiac	2	1.3831448	1.4459802	Sidewalks and Curb damage
Derby Avenue	West River	1	0.7036537	1.4211537	Sidewalks and Curb damage
South Frontage Road	Hill	1	0.7092947	1.4098511	Sidewalks and Curb damage
West Elm Street	Westville	1	0.7095281	1.4093875	Sidewalks and Curb damage
West Elm Street	Westville	1	0.7095281	1.4093875	Sidewalks and Curb damage
Highland Street	Prospect Hill	1	0.7115617	1.4053594	Sidewalks and Curb damage
Highland Street	Prospect Hill	1	0.7115617	1.4053594	Sidewalks and Curb damage
Goffe Street	Dixwell	1	0.7134917	1.4015580	Sidewalks and Curb damage
Fort Hale Road	East Shore	1	0.7290797	1.3715921	Sidewalks and Curb damage
Elm Street	Dwight	1	0.7384336	1.3542178	Sidewalks and Curb damage
Howard Avenue	Hill	1	0.7518806	1.3299985	Sidewalks and Curb damage
Howard Avenue	Hill	1	0.7518806	1.3299985	Sidewalks and Curb damage
Dyer Street	Beaver Hills	1	0.7525483	1.3288183	Sidewalks and Curb damage
Orange Street	East Rock	1	0.7671879	1.3034616	Sidewalks and Curb damage
Chatham Street	Fair Haven	1	0.7696219	1.2993393	Sidewalks and Curb damage
Chatham Street	Fair Haven	1	0.7696219	1.2993393	Sidewalks and Curb damage
Crescent Street	Beaver Hills	1	0.7721049	1.2951608	Sidewalks and Curb damage
Huntington Street	Prospect Hill	1	0.7780186	1.2853163	Sidewalks and Curb damage
Grand Avenue	Wooster Square/Mill River	1	0.7896551	1.2663756	Sidewalks and Curb damage
Grand Avenue	Wooster Square/Mill River	1	0.7896551	1.2663756	Sidewalks and Curb damage
Elm Street	Edgewood	1	0.8212605	1.2176405	Sidewalks and Curb damage
Front Street	Fair Haven	1	0.8335743	1.1996531	Sidewalks and Curb damage
Washington Avenue	Hill	1	0.8682067	1.1517995	Sidewalks and Curb damage
Crown Street	Downtown	1	0.8791276	1.1374913	Sidewalks and Curb damage
Pine Street	Fair Haven	1	0.8963490	1.1156369	Sidewalks and Curb damage
Pine Street	Fair Haven	1	0.8963490	1.1156369	Sidewalks and Curb damage
Townsend Avenue	East Shore	1	0.9019680	1.1086868	Sidewalks and Curb damage
Edgewood Avenue	Westville	1	0.9198778	1.0871009	Sidewalks and Curb damage
Edgewood Avenue	Westville	1	0.9198778	1.0871009	Sidewalks and Curb damage
Bassett Street	Newhallville	1	0.9234430	1.0829039	Sidewalks and Curb damage
Bassett Street	Newhallville	1	0.9234430	1.0829039	Sidewalks and Curb damage
Whalley Avenue	Amity	1	0.9397124	1.0641554	Sidewalks and Curb damage
Norton Parkway	Beaver Hills	1	0.9471054	1.0558487	Sidewalks and Curb damage
Sargent Drive	Long Wharf	1	0.9633777	1.0380145	Sidewalks and Curb damage
Exchange Street	Fair Haven	1	0.9840836	1.0161738	Sidewalks and Curb damage
Chapel Street	Wooster Square/Mill River	1	1.0136879	0.9864970	Sidewalks and Curb damage
Willow Street	East Rock	1	1.0397909	0.9617318	Sidewalks and Curb damage
Russell Street	Fair Haven Heights	1	1.0493334	0.9529860	Sidewalks and Curb damage
Peck Street	Fair Haven	1	1.0892966	0.9180236	Sidewalks and Curb damage
Peck Street	Fair Haven	1	1.0892966	0.9180236	Sidewalks and Curb damage
Congress Avenue	Hill	1	1.2573469	0.7953254	Sidewalks and Curb damage
Columbus Avenue	Hill	1	1.3543179	0.7383791	Sidewalks and Curb damage
Grand Avenue	Fair Haven	1	1.3560422	0.7374402	Sidewalks and Curb damage
Quinnipiac Avenue	Quinnipiac	1	1.3831448	0.7229901	Sidewalks and Curb damage

street_name	neighborhood	n_issues	street_length	issues_per_mile	request_type
Edgewood Avenue	Edgewood	1	1.5831569	0.6316494	Sidewalks and Curb damage
Edgewood Avenue	Edgewood	1	1.5831569	0.6316494	Sidewalks and Curb damage
Middletown Avenue	Quinnipiac	1	1.6784178	0.5957992	Sidewalks and Curb damage
Middletown Avenue	Quinnipiac	1	1.6784178	0.5957992	Sidewalks and Curb damage
Academy Street	Hill	1	NA	NA	Sidewalks and Curb damage
Bellevue Road	Hill	1	NA	NA	Sidewalks and Curb damage
Congress Avenue	Downtown	1	NA	NA	Sidewalks and Curb damage
Front Street	Hill	1	NA	NA	Sidewalks and Curb damage
Hobart Street	Downtown	1	NA	NA	Sidewalks and Curb damage
Lloyd Street	Annex	1	NA	NA	Sidewalks and Curb damage
Main Street	Annex	3	NA	NA	Sidewalks and Curb damage
Main Street	Annex	1	NA	NA	Sidewalks and Curb damage
Norton Parkway	Edgewood	1	NA	NA	Sidewalks and Curb damage
Orange Street	Hill	1	NA	NA	Sidewalks and Curb damage
Osborn Avenue	Downtown	1	NA	NA	Sidewalks and Curb damage
Sherman Avenue	Edgewood	1	NA	NA	Sidewalks and Curb damage
State Street		2	NA	NA	Sidewalks and Curb damage
State Street		2	NA	NA	Sidewalks and Curb damage
Westwood Road	Hill	1	NA	NA	Sidewalks and Curb damage
Willard Street	Hill	1	NA	NA	Sidewalks and Curb damage



street_name	neighborhood	n_issues	street_length	issues_per_mile	request_type
Mansfield Street	Downtown	1	0.0006412	1559.6191838	Signs / Bus Shelters / Pavement Markings
Orange Street	Downtown	79	0.5766699	136.9934580	Signs / Bus Shelters / Pavement Markings
Mechanic Street	East Rock	21	0.1973588	106.4051833	Signs / Bus Shelters / Pavement Markings
Olive Street	Wooster Square/Mill River	2	0.0236420	84.5953489	Signs / Bus Shelters / Pavement Markings
Pearl Street	Downtown	4	0.0473597	84.4599511	Signs / Bus Shelters / Pavement Markings
Mill Street	Fair Haven	4	0.0493048	81.1280193	Signs / Bus Shelters / Pavement Markings
James Street	Fair Haven	29	0.3708896	78.1903920	Signs / Bus Shelters / Pavement Markings
Church Street	Downtown	32	0.4395389	72.8035733	Signs / Bus Shelters / Pavement Markings
Lincoln Street	East Rock	3	0.0429930	69.7787925	Signs / Bus Shelters / Pavement Markings
Huntington Road	East Shore	3	0.0451659	66.4218502	Signs / Bus Shelters / Pavement Markings
Dixwell Avenue	Downtown	1	0.0170455	58.6664706	Signs / Bus Shelters / Pavement Markings
Poplar Street	Fair Haven	18	0.3208611	56.0990460	Signs / Bus Shelters / Pavement Markings
Prospect Street	Downtown	13	0.2393937	54.3038492	Signs / Bus Shelters / Pavement Markings
Church Street	Hill	1	0.0185821	53.8151346	Signs / Bus Shelters / Pavement Markings
Welton Street	East Rock	5	0.1136363	44.0000116	Signs / Bus Shelters / Pavement Markings

street_name	neighborhood	n_issues	street_length	issues_per_mile	request_type
Monroe Street	Fair Haven	9	0.2076276	43.3468412	Signs / Bus Shelters / Pavement Markings
Mumford Road	Westville	6	0.1409902	42.5561419	Signs / Bus Shelters / Pavement Markings
Spring Street	Hill	1	0.0237186	42.1609176	Signs / Bus Shelters / Pavement Markings
Ellsworth Avenue	West River	3	0.0715905	41.9049813	Signs / Bus Shelters / Pavement Markings
Foster Street	East Rock	15	0.3627332	41.3527088	Signs / Bus Shelters / Pavement Markings
James Street	Wooster Square/Mill River	1	0.0243232	41.1129753	Signs / Bus Shelters / Pavement Markings
Pitkin Street	Downtown	1	0.0244776	40.8537046	Signs / Bus Shelters / Pavement Markings
Nicoll Street	East Rock	14	0.3493867	40.0702196	Signs / Bus Shelters / Pavement Markings
Townsend Avenue	East Shore	36	0.9019680	39.9127233	Signs / Bus Shelters / Pavement Markings
Houston Street	Fair Haven	4	0.1052527	38.0037882	Signs / Bus Shelters / Pavement Markings
Runo Terrace	Fair Haven Heights	2	0.0535262	37.3648965	Signs / Bus Shelters / Pavement Markings
Upson Terrace	Annex	3	0.0804239	37.3023515	Signs / Bus Shelters / Pavement Markings
Garden Street	Dwight	2	0.0539010	37.1050570	Signs / Bus Shelters / Pavement Markings
Hillside Place	Prospect Hill	1	0.0271436	36.8411622	Signs / Bus Shelters / Pavement Markings
Lloyd Street	Fair Haven	7	0.2019659	34.6593100	Signs / Bus Shelters / Pavement Markings
Clark Street	East Rock	8	0.2535524	31.5516603	Signs / Bus Shelters / Pavement Markings
Compton Street	Dixwell	3	0.0967958	30.9930709	Signs / Bus Shelters / Pavement Markings
Legion Avenue	Hill	1	0.0332885	30.0404188	Signs / Bus Shelters / Pavement Markings
Emerson Street	Amity	1	0.0346027	28.8994982	Signs / Bus Shelters / Pavement Markings
King Place	Hill	2	0.0695949	28.7377565	Signs / Bus Shelters / Pavement Markings
Anthony Drive	East Shore	1	0.0349872	28.5818625	Signs / Bus Shelters / Pavement Markings
Mansfield Street	Dixwell	3	0.1081169	27.7477392	Signs / Bus Shelters / Pavement Markings
Orange Street	Downtown	16	0.5766699	27.7455105	Signs / Bus Shelters / Pavement Markings
Church Street	Downtown	12	0.4395389	27.3013400	Signs / Bus Shelters / Pavement Markings
Liberty Street	Hill	4	0.1466821	27.2698664	Signs / Bus Shelters / Pavement Markings
Edgar Street	Hill	1	0.0368576	27.1314245	Signs / Bus Shelters / Pavement Markings
Townsend Avenue	Annex	9	0.3407540	26.4120122	Signs / Bus Shelters / Pavement Markings
Bradley Street	East Rock	1	0.0382562	26.1395637	Signs / Bus Shelters / Pavement Markings
Academy Street	Wooster Square/Mill River	1	0.0387836	25.7841162	Signs / Bus Shelters / Pavement Markings
State Street	Wooster Square/Mill River	9	0.3524380	25.5364082	Signs / Bus Shelters / Pavement Markings
Ferry Street	Fair Haven	14	0.5579110	25.0936060	Signs / Bus Shelters / Pavement Markings
Hobart Street	Edgewood	5	0.2008622	24.8926938	Signs / Bus Shelters / Pavement Markings
Brown Street	Wooster Square/Mill River	1	0.0407280	24.5531501	Signs / Bus Shelters / Pavement Markings
Beech Street	Wooster Square/Mill River	1	0.0409358	24.4285175	Signs / Bus Shelters / Pavement Markings
Chapel Street	Downtown	26	1.0692090	24.3170417	Signs / Bus Shelters / Pavement Markings
Bradley Street	Wooster Square/Mill River	1	0.0420887	23.7593646	Signs / Bus Shelters / Pavement Markings
Clifton Street	Quinnipiac	1	0.0425857	23.4820467	Signs / Bus Shelters / Pavement Markings
Eld Street	Downtown	4	0.1776704	22.5136013	Signs / Bus Shelters / Pavement Markings
State Street	East Rock	7	0.3186086	21.9705293	Signs / Bus Shelters / Pavement Markings
College Street	Hill	2	0.0974500	20.5233450	Signs / Bus Shelters / Pavement Markings
Woodside Terrace	Westville	1	0.0493074	20.2809457	Signs / Bus Shelters / Pavement Markings
State Street	Downtown	13	0.6486321	20.0421782	Signs / Bus Shelters / Pavement Markings
Chapel Street	West River	4	0.2004394	19.9561533	Signs / Bus Shelters / Pavement Markings
South Orange Street	Downtown	1	0.0510275	19.5972928	Signs / Bus Shelters / Pavement Markings
Crown Street	Downtown	17	0.8791276	19.3373521	Signs / Bus Shelters / Pavement Markings
Center Street	Downtown	2	0.1046627	19.1090034	Signs / Bus Shelters / Pavement Markings
Poplar Street	Fair Haven	6	0.3208611	18.6996820	Signs / Bus Shelters / Pavement Markings
Bishop Street	East Rock	11	0.5907038	18.6218552	Signs / Bus Shelters / Pavement Markings
Cottage Street	East Rock	9	0.4867059	18.4916595	Signs / Bus Shelters / Pavement Markings
Orange Street	East Rock	14	0.7671879	18.2484630	Signs / Bus Shelters / Pavement Markings
Roydon Road	Beaver Hills	3	0.1686189	17.7915977	Signs / Bus Shelters / Pavement Markings
Whitney Avenue	Downtown	3	0.1703607	17.6096904	Signs / Bus Shelters / Pavement Markings
Wheeler Street	Annex	3	0.1791556	16.7452172	Signs / Bus Shelters / Pavement Markings
Onyx Street	Beaver Hills	1	0.0599089	16.6920041	Signs / Bus Shelters / Pavement Markings
Wilson Street	Hill	1	0.0601915	16.6136336	Signs / Bus Shelters / Pavement Markings
College Street	Downtown	7	0.4274058	16.3778777	Signs / Bus Shelters / Pavement Markings
Winthrop Avenue	Edgewood	3	0.1845038	16.2598256	Signs / Bus Shelters / Pavement Markings
James Street	Fair Haven	6	0.3708896	16.1773225	Signs / Bus Shelters / Pavement Markings
Warren Street	Wooster Square/Mill River	1	0.0626054	15.9730679	Signs / Bus Shelters / Pavement Markings
Hotchkiss Street	Edgewood	1	0.0634358	15.7639734	Signs / Bus Shelters / Pavement Markings
Hotchkiss Street	Edgewood	1	0.0634358	15.7639734	Signs / Bus Shelters / Pavement Markings
Chestnut Street	Wooster Square/Mill River	1	0.0645434	15.4934467	Signs / Bus Shelters / Pavement Markings
Edwards Street	East Rock	10	0.6522110	15.3324606	Signs / Bus Shelters / Pavement Markings
Winthrop Avenue	Beaver Hills	5	0.3315126	15.0823844	Signs / Bus Shelters / Pavement Markings

street_name	neighborhood	n_issues	street_length	issues_per_mile	request_type
Dwight Street	Dwight	5	0.3353290	14.9107297	Signs / Bus Shelters / Pavement Markings
Mead Street	West River	1	0.0682377	14.6546617	Signs / Bus Shelters / Pavement Markings
Lowin Avenue	Westville	1	0.0683579	14.6288860	Signs / Bus Shelters / Pavement Markings
Pendleton Street	Edgewood	3	0.2065789	14.5222985	Signs / Bus Shelters / Pavement Markings
Barnett Street	Westville	2	0.1385054	14.4398694	Signs / Bus Shelters / Pavement Markings
Blake Street	Westville	2	0.1393396	14.3534166	Signs / Bus Shelters / Pavement Markings
Chatham Street	Fair Haven	11	0.7696219	14.2927324	Signs / Bus Shelters / Pavement Markings
Alden Avenue	Westville	6	0.4243344	14.1397926	Signs / Bus Shelters / Pavement Markings
Hudson Street	Dixwell	1	0.0710989	14.0649082	Signs / Bus Shelters / Pavement Markings
Eagle Street	East Rock	3	0.2153659	13.9297847	Signs / Bus Shelters / Pavement Markings
Orange Street	Downtown	8	0.5766699	13.8727552	Signs / Bus Shelters / Pavement Markings
Linden Street	East Rock	7	0.5086579	13.7617064	Signs / Bus Shelters / Pavement Markings
Stone Street	West Rock	1	0.0731121	13.6776206	Signs / Bus Shelters / Pavement Markings
Emerson Street	Westville	1	0.0744940	13.4238949	Signs / Bus Shelters / Pavement Markings
Blatchley Avenue	Fair Haven	5	0.3811083	13.1196311	Signs / Bus Shelters / Pavement Markings
Whalley Avenue	Beaver Hills	6	0.4593522	13.0618742	Signs / Bus Shelters / Pavement Markings
Birch Drive	Westville	1	0.0767624	13.0272081	Signs / Bus Shelters / Pavement Markings
Birch Drive	Westville	1	0.0767624	13.0272081	Signs / Bus Shelters / Pavement Markings
Vernon Street	Hill	2	0.1548000	12.9199002	Signs / Bus Shelters / Pavement Markings
East Street	Wooster Square/Mill River	4	0.3109830	12.8624390	Signs / Bus Shelters / Pavement Markings
Watson Street	Newhallville	1	0.0784900	12.7404811	Signs / Bus Shelters / Pavement Markings
Norton Street	Beaver Hills	2	0.1578577	12.6696357	Signs / Bus Shelters / Pavement Markings
Perkins Street	Fair Haven	1	0.0789482	12.6665357	Signs / Bus Shelters / Pavement Markings
Fountain Terrace	Westville	2	0.1580052	12.6578137	Signs / Bus Shelters / Pavement Markings
Quinnipiac Avenue	Fair Haven Heights	7	0.5547728	12.6177787	Signs / Bus Shelters / Pavement Markings
Goffe Street	Dixwell	9	0.7134917	12.6140224	Signs / Bus Shelters / Pavement Markings
Marlin Drive	Westville	1	0.0798312	12.5264235	Signs / Bus Shelters / Pavement Markings
Lakeview Terrace	Westville	2	0.1600388	12.4969685	Signs / Bus Shelters / Pavement Markings
Atwater Street	Fair Haven	3	0.2431367	12.3387382	Signs / Bus Shelters / Pavement Markings
Douglass Avenue	East Shore	2	0.1639597	12.1981179	Signs / Bus Shelters / Pavement Markings
Lincoln Street	Downtown	2	0.1644848	12.1591757	Signs / Bus Shelters / Pavement Markings
Bright Street	Fair Haven	1	0.0828362	12.0720112	Signs / Bus Shelters / Pavement Markings
Bright Street	Fair Haven	1	0.0828362	12.0720112	Signs / Bus Shelters / Pavement Markings
Main Street	Fair Haven	1	0.0829057	12.0618930	Signs / Bus Shelters / Pavement Markings
Main Street	Fair Haven	1	0.0829057	12.0618930	Signs / Bus Shelters / Pavement Markings
Hamilton Street	Wooster Square/Mill River	2	0.1671504	11.9652692	Signs / Bus Shelters / Pavement Markings
Livingston Street	East Rock	6	0.5061122	11.8550786	Signs / Bus Shelters / Pavement Markings
Grand Avenue	Fair Haven	16	1.3560422	11.7990429	Signs / Bus Shelters / Pavement Markings
East Pearl Street	Fair Haven	2	0.1705197	11.7288474	Signs / Bus Shelters / Pavement Markings
Willow Street	East Rock	12	1.0397909	11.5407819	Signs / Bus Shelters / Pavement Markings
Shepard Street	Newhallville	1	0.0877542	11.3954634	Signs / Bus Shelters / Pavement Markings
Blake Street	Beaver Hills	3	0.2650407	11.3190157	Signs / Bus Shelters / Pavement Markings
Greenwood Street	West River	1	0.0912420	10.9598641	Signs / Bus Shelters / Pavement Markings
Young Street	Beaver Hills	1	0.0923668	10.8264041	Signs / Bus Shelters / Pavement Markings
Chapel Street	Dwight	6	0.5592869	10.7279464	Signs / Bus Shelters / Pavement Markings
Castle Street	Fair Haven	2	0.1871949	10.6840536	Signs / Bus Shelters / Pavement Markings
Hine Place	East Rock	1	0.0946126	10.5694141	Signs / Bus Shelters / Pavement Markings
Porter Street	West River	1	0.0951061	10.5145694	Signs / Bus Shelters / Pavement Markings
Leila Street	Fair Haven Heights	1	0.0953874	10.4835662	Signs / Bus Shelters / Pavement Markings
Haven Street	Fair Haven	1	0.0959963	10.4170697	Signs / Bus Shelters / Pavement Markings
Prospect Street	Prospect Hill	4	0.3842830	10.4089952	Signs / Bus Shelters / Pavement Markings
Court Street	Wooster Square/Mill River	1	0.0963123	10.3828926	Signs / Bus Shelters / Pavement Markings
Court Street	Wooster Square/Mill River	1	0.0963123	10.3828926	Signs / Bus Shelters / Pavement Markings
Austin Street	West Rock	1	0.0969879	10.3105689	Signs / Bus Shelters / Pavement Markings
Chapel Street	Downtown	11	1.0692090	10.2879792	Signs / Bus Shelters / Pavement Markings
College Street	Hill	1	0.0974500	10.2616725	Signs / Bus Shelters / Pavement Markings
Olive Street	Downtown	2	0.1956954	10.2199641	Signs / Bus Shelters / Pavement Markings
Taylor Avenue	Amity	1	0.0997098	10.0291044	Signs / Bus Shelters / Pavement Markings
Chapel Street	West River	2	0.2004394	9.9780766	Signs / Bus Shelters / Pavement Markings
Chapel Street	West River	2	0.2004394	9.9780766	Signs / Bus Shelters / Pavement Markings
Orchard Street	Dixwell	3	0.3026640	9.9119800	Signs / Bus Shelters / Pavement Markings
Lawrence Street	East Rock	7	0.7099764	9.8594824	Signs / Bus Shelters / Pavement Markings
Hallock Street	Hill	2	0.2060594	9.7059395	Signs / Bus Shelters / Pavement Markings
Humphrey Street	Fair Haven	1	0.1040214	9.6134040	Signs / Bus Shelters / Pavement Markings

street_name	neighborhood	n_issues	street_length	issues_per_mile	request_type	
Greene Street	Wooster Square/Mill River	3	0.3138814	9.5577500	Signs / Bus Shelters / Pavement Markings	
Center Street	Downtown	1	0.1046627	9.5545017	Signs / Bus Shelters / Pavement Markings	
Center Street	Downtown	1	0.1046627	9.5545017	Signs / Bus Shelters / Pavement Markings	
Houston Street	Fair Haven	1	0.1052527	9.5009471	Signs / Bus Shelters / Pavement Markings	
Lombard Street	Fair Haven	11	1.1650639	9.4415420	Signs / Bus Shelters / Pavement Markings	
Ellsworth Avenue	Beaver Hills	4	0.4252091	9.4071365	Signs / Bus Shelters / Pavement Markings	
College Street	Downtown	4	0.4274058	9.3587873	Signs / Bus Shelters / Pavement Markings	
Elm Street	Downtown	8	0.8568449	9.3365787	Signs / Bus Shelters / Pavement Markings	
Humphrey Street	East Rock	5	0.5382259	9.2897800	Signs / Bus Shelters / Pavement Markings	
Humphrey Street	East Rock	5	0.5382259	9.2897800	Signs / Bus Shelters / Pavement Markings	
Mansfield Street	Dixwell	1	0.1081169	9.2492464	Signs / Bus Shelters / Pavement Markings	
Ridge Street	East Rock	1	0.1081251	9.2485468	Signs / Bus Shelters / Pavement Markings	
Peck Street	Fair Haven	10	1.0892966	9.1802363	Signs / Bus Shelters / Pavement Markings	
Cedar Hill Avenue	East Rock	1	0.1098873	9.1002365	Signs / Bus Shelters / Pavement Markings	
Bradley Street	Downtown	3	0.3305096	9.0768929	Signs / Bus Shelters / Pavement Markings	
Whitney Avenue	Prospect Hill	2	0.2216697	9.0224350	Signs / Bus Shelters / Pavement Markings	
Page Street	Annex	1	0.1112455	8.9891279	Signs / Bus Shelters / Pavement Markings	
Ferry Street	Fair Haven	5	0.5579110	8.9620021	Signs / Bus Shelters / Pavement Markings	
Dwight Street	Dwight	3	0.3353290	8.9464378	Signs / Bus Shelters / Pavement Markings	
View Street	East Rock	1	0.1120052	8.9281571	Signs / Bus Shelters / Pavement Markings	
Rosewood Avenue	Fair Haven Heights	1	0.1120488	8.9246829	Signs / Bus Shelters / Pavement Markings	
Irving Street	West River	2	0.2368298	8.4448837	Signs / Bus Shelters / Pavement Markings	
Chapel Street	Downtown	9	1.0692090	8.4174375	Signs / Bus Shelters / Pavement Markings	
Stanley Street	Edgewood	2	0.2378528	8.4085630	Signs / Bus Shelters / Pavement Markings	
Prospect Street	Downtown	2	0.2393937	8.3544383	Signs / Bus Shelters / Pavement Markings	
Hervey Street	East Shore	2	0.2409162	8.3016411	Signs / Bus Shelters / Pavement Markings	
Wooster Street	Wooster Square/Mill River	4	0.4859004	8.2321399	Signs / Bus Shelters / Pavement Markings	
George Street	Downtown	7	0.8539665	8.1970433	Signs / Bus Shelters / Pavement Markings	
Central Avenue	Westville	4	0.4902698	8.1587732	Signs / Bus Shelters / Pavement Markings	
Clarendon Street	Annex	1	0.1227949	8.1436622	Signs / Bus Shelters / Pavement Markings	
Grand Avenue	Fair Haven	11	1.3560422	8.1118420	Signs / Bus Shelters / Pavement Markings	
Temple Street	Downtown	5	0.6225582	8.0313775	Signs / Bus Shelters / Pavement Markings	
Temple Street	Downtown	5	0.6225582	8.0313775	Signs / Bus Shelters / Pavement Markings	
Thorn Street	Hill	1	0.1245535	8.0286767	Signs / Bus Shelters / Pavement Markings	
Howard Avenue	Hill	6	0.7518806	7.9799909	Signs / Bus Shelters / Pavement Markings	
Whitney Avenue	East Rock	3	0.3779844	7.9368350	Signs / Bus Shelters / Pavement Markings	
Davis Street	Amity	1	0.1265928	7.8993427	Signs / Bus Shelters / Pavement Markings	
Parker Place	East Shore	2	0.2534893	7.8898782	Signs / Bus Shelters / Pavement Markings	
Clark Street	East Rock	2	0.2535524	7.8879151	Signs / Bus Shelters / Pavement Markings	
Blatchley Avenue	Fair Haven	3	0.3811083	7.8717787	Signs / Bus Shelters / Pavement Markings	
Marvel Road	Westville	1	0.1276762	7.8323129	Signs / Bus Shelters / Pavement Markings	
George Street	Dwight	2	0.2555403	7.8265546	Signs / Bus Shelters / Pavement Markings	
Vista Terrace	Westville	1	0.1280661	7.8084654	Signs / Bus Shelters / Pavement Markings	
Newhall Street	Newhallville	2	0.2573993	7.7700287	Signs / Bus Shelters / Pavement Markings	
Audubon Street	Downtown	2	0.2578558	7.7562743	Signs / Bus Shelters / Pavement Markings	
Maple Street	Edgewood	5	0.6464157	7.7349609	Signs / Bus Shelters / Pavement Markings	
Hard Street	West Rock	1	0.1307072	7.6506898	Signs / Bus Shelters / Pavement Markings	
Morse Place	East Shore	2	0.2678499	7.4668677	Signs / Bus Shelters / Pavement Markings	
Yale Avenue	Westville	4	0.5402933	7.4033859	Signs / Bus Shelters / Pavement Markings	
Pearl Street	East Rock	2	0.2708955	7.3829202	Signs / Bus Shelters / Pavement Markings	
Elm Street	Edgewood	6	0.8212605	7.3058429	Signs / Bus Shelters / Pavement Markings	
Beers Street	Dwight	1	0.1368874	7.3052720	Signs / Bus Shelters / Pavement Markings	
Barnett Street	Westville	1	0.1385054	7.2199347	Signs / Bus Shelters / Pavement Markings	
Barnett Street	Westville	1	0.1385054	7.2199347	Signs / Bus Shelters / Pavement Markings	
Assumption Street	Quinnipiac	1	0.1386947	7.2100803	Signs / Bus Shelters / Pavement Markings	
Stevens Street	Hill	1	0.1393639	7.1754596	Signs / Bus Shelters / Pavement Markings	
Stevens Street	Hill	1	0.1393639	7.1754596	Signs / Bus Shelters / Pavement Markings	
Dixwell Avenue	Newhallville	2	0.2788937	7.1711920	Signs / Bus Shelters / Pavement Markings	
Ferry Street	Fair Haven	4	0.5579110	7.1696017	Signs / Bus Shelters / Pavement Markings	
Albert Street	East Rock	1	0.1403287	7.1261270	Signs / Bus Shelters / Pavement Markings	
Albert Street	East Rock	1	0.1403287	7.1261270	Signs / Bus Shelters / Pavement Markings	
Canal Street	Dixwell	1	0.1408431	7.1000992	Signs / Bus Shelters / Pavement Markings	
Clinton Avenue	Fair Haven	2	0.2820954	7.0897989	Signs / Bus Shelters / Pavement Markings	
Alden Avenue	Westville	3	0.4243344	7.0698963	Signs / Bus Shelters / Pavement Markings	

street_name	neighborhood	n_issues	street_length	issues_per_mile	request_type
Elm Street	Downtown	6	0.8568449	7.0024341	Signs / Bus Shelters / Pavement Markings
Anderson Street	East Rock	1	0.1429500	6.9954519	Signs / Bus Shelters / Pavement Markings
Butler Street	Newhallville	1	0.1445040	6.9202230	Signs / Bus Shelters / Pavement Markings
Beecher Place	East Shore	1	0.1448896	6.9018056	Signs / Bus Shelters / Pavement Markings
Winthrop Avenue	West River	1	0.1448926	6.9016652	Signs / Bus Shelters / Pavement Markings
Cassius Street	Hill	1	0.1461879	6.8405120	Signs / Bus Shelters / Pavement Markings
Church Street	Downtown	3	0.4395389	6.8253350	Signs / Bus Shelters / Pavement Markings
Canner Street	Prospect Hill	3	0.4435559	6.7635214	Signs / Bus Shelters / Pavement Markings
Rowe Street	Fair Haven	1	0.1500757	6.6633055	Signs / Bus Shelters / Pavement Markings
Rowe Street	Fair Haven	1	0.1500757	6.6633055	Signs / Bus Shelters / Pavement Markings
Hillhouse Avenue	Downtown	1	0.1525345	6.5558937	Signs / Bus Shelters / Pavement Markings
Arch Street	Hill	1	0.1525654	6.5545676	Signs / Bus Shelters / Pavement Markings
Anthony Street	Amity	1	0.1532072	6.5271090	Signs / Bus Shelters / Pavement Markings
Park Street	Downtown	2	0.3078484	6.4967048	Signs / Bus Shelters / Pavement Markings
Lilac Street	Newhallville	2	0.3101706	6.4480639	Signs / Bus Shelters / Pavement Markings
Grove Street	Downtown	4	0.6299576	6.3496337	Signs / Bus Shelters / Pavement Markings
Grove Street	Downtown	4	0.6299576	6.3496337	Signs / Bus Shelters / Pavement Markings
Fountain Terrace	Westville	1	0.1580052	6.3289069	Signs / Bus Shelters / Pavement Markings
Victory Drive	Amity	1	0.1596160	6.2650344	Signs / Bus Shelters / Pavement Markings
Kingswood Drive	Fair Haven Heights	1	0.1600969	6.2462153	Signs / Bus Shelters / Pavement Markings
Poplar Street	Fair Haven	2	0.3208611	6.2332273	Signs / Bus Shelters / Pavement Markings
Tilton Street	Dixwell	1	0.1608027	6.2187994	Signs / Bus Shelters / Pavement Markings
Tilton Street	Dixwell	1	0.1608027	6.2187994	Signs / Bus Shelters / Pavement Markings
Maple Street	Edgewood	4	0.6464157	6.1879688	Signs / Bus Shelters / Pavement Markings
Avon Street	East Rock	2	0.3236677	6.1791765	Signs / Bus Shelters / Pavement Markings
Lake Place	Dixwell	1	0.1629253	6.1377822	Signs / Bus Shelters / Pavement Markings
Hemingway Place	Quinnipiac	1	0.1631046	6.1310350	Signs / Bus Shelters / Pavement Markings
Beacon Avenue	Annex	1	0.1649036	6.0641489	Signs / Bus Shelters / Pavement Markings
Bradley Street	Downtown	2	0.3305096	6.0512619	Signs / Bus Shelters / Pavement Markings
Bradley Street	Downtown	2	0.3305096	6.0512619	Signs / Bus Shelters / Pavement Markings
Front Street	Fair Haven	5	0.8335743	5.9982656	Signs / Bus Shelters / Pavement Markings
Dwight Street	Dwight	2	0.3353290	5.9642919	Signs / Bus Shelters / Pavement Markings
Whitney Avenue	Downtown	1	0.1703607	5.8698968	Signs / Bus Shelters / Pavement Markings
Whitney Avenue	Downtown	1	0.1703607	5.8698968	Signs / Bus Shelters / Pavement Markings
Sherman Avenue	West River	1	0.1714407	5.8329197	Signs / Bus Shelters / Pavement Markings
Sherman Avenue	West River	1	0.1714407	5.8329197	Signs / Bus Shelters / Pavement Markings
Florence Avenue	East Shore	1	0.1747578	5.7222037	Signs / Bus Shelters / Pavement Markings
Plymouth Street	Hill	1	0.1755070	5.6977787	Signs / Bus Shelters / Pavement Markings
Sherman Avenue	Dwight	1	0.1757774	5.6890142	Signs / Bus Shelters / Pavement Markings
Tuttle Street	East Shore	1	0.1772491	5.6417768	Signs / Bus Shelters / Pavement Markings
Grafton Street	Fair Haven	3	0.5334183	5.6241038	Signs / Bus Shelters / Pavement Markings
High Street	Downtown	2	0.3592231	5.5675710	Signs / Bus Shelters / Pavement Markings
Waterfront Street	Annex	1	0.1805362	5.5390555	Signs / Bus Shelters / Pavement Markings
Brownell Street	Edgewood	1	0.1814070	5.5124675	Signs / Bus Shelters / Pavement Markings
Ward Street	Hill	1	0.1817997	5.5005582	Signs / Bus Shelters / Pavement Markings
Wright Avenue	Amity	1	0.1820279	5.4936635	Signs / Bus Shelters / Pavement Markings
Winthrop Avenue	Edgewood	1	0.1845038	5.4199419	Signs / Bus Shelters / Pavement Markings
Winthrop Avenue	Edgewood	1	0.1845038	5.4199419	Signs / Bus Shelters / Pavement Markings
Tower Parkway	Downtown	3	0.5594571	5.3623410	Signs / Bus Shelters / Pavement Markings
Castle Street	Fair Haven	1	0.1871949	5.3420268	Signs / Bus Shelters / Pavement Markings
Winchester Avenue	Newhallville	1	0.1883980	5.3079117	Signs / Bus Shelters / Pavement Markings
Winchester Avenue	Newhallville	1	0.1883980	5.3079117	Signs / Bus Shelters / Pavement Markings
Smith Avenue	Quinnipiac	2	0.3818222	5.2380398	Signs / Bus Shelters / Pavement Markings
Prospect Street	Prospect Hill	2	0.3842830	5.2044976	Signs / Bus Shelters / Pavement Markings
Prospect Street	Prospect Hill	2	0.3842830	5.2044976	Signs / Bus Shelters / Pavement Markings
Exchange Street	Fair Haven	5	0.9840836	5.0808689	Signs / Bus Shelters / Pavement Markings
Mechanic Street	East Rock	1	0.1973588	5.0669135	Signs / Bus Shelters / Pavement Markings
York Street	Downtown	2	0.4029923	4.9628745	Signs / Bus Shelters / Pavement Markings
West Rock Avenue	Westville	2	0.4035379	4.9561640	Signs / Bus Shelters / Pavement Markings
Valley Street	West Rock	1	0.2039795	4.9024528	Signs / Bus Shelters / Pavement Markings
Orchard Street	Dwight	1	0.2057226	4.8609135	Signs / Bus Shelters / Pavement Markings
Pendleton Street	Edgewood	1	0.2065789	4.8407662	Signs / Bus Shelters / Pavement Markings
Pendleton Street	Edgewood	1	0.2065789	4.8407662	Signs / Bus Shelters / Pavement Markings
Winchester Avenue	Prospect Hill	1	0.2070795	4.8290643	Signs / Bus Shelters / Pavement Markings

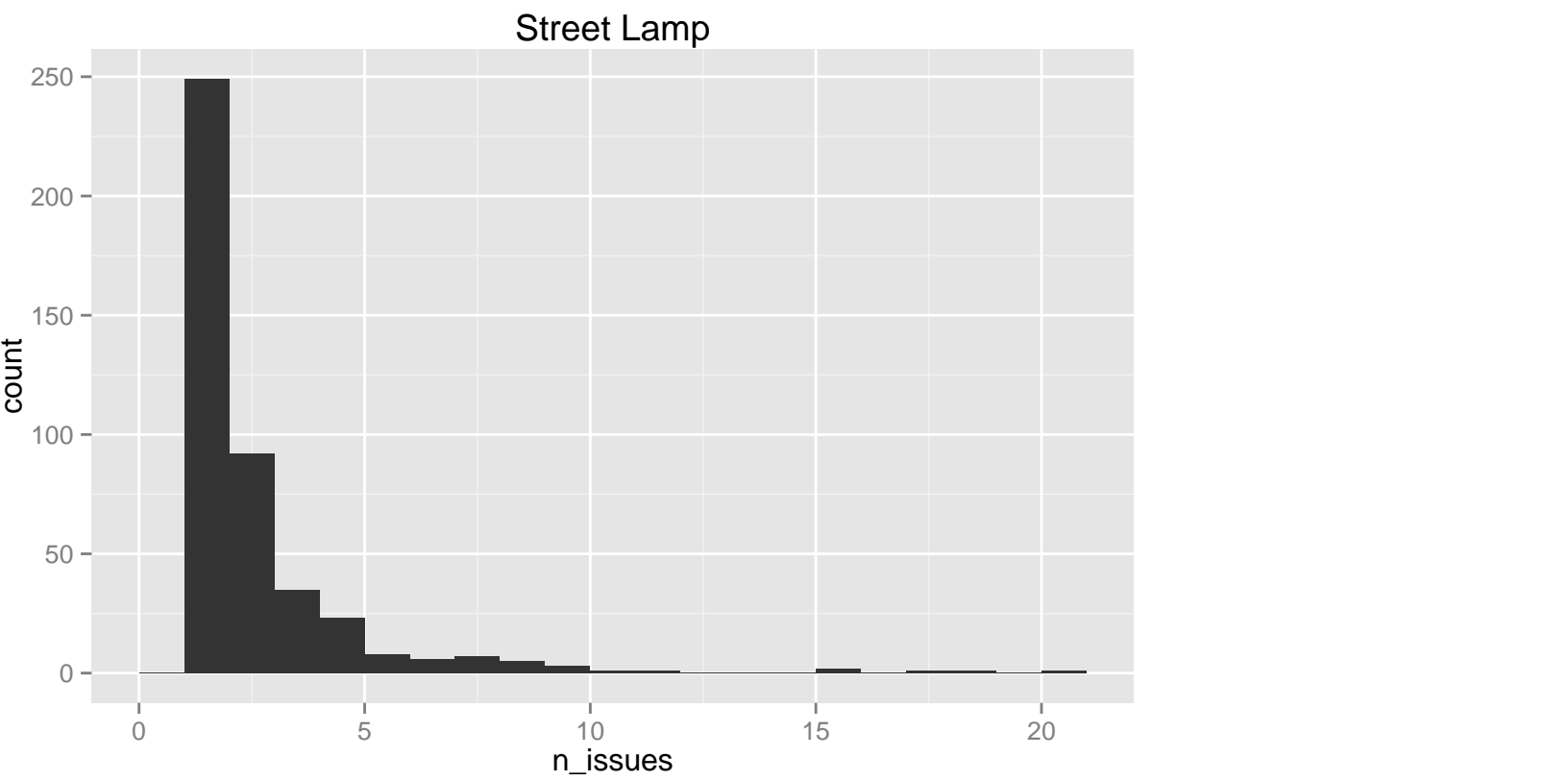


street_name	neighborhood	n_issues	street_length	issues_per_mile	request_type
Winchester Avenue	Prospect Hill	1	0.2070795	4.8290643	Signs / Bus Shelters / Pavement Markings
Winchester Avenue	Dixwell	1	0.2075273	4.8186422	Signs / Bus Shelters / Pavement Markings
Winchester Avenue	Dixwell	1	0.2075273	4.8186422	Signs / Bus Shelters / Pavement Markings
Monroe Street	Fair Haven	1	0.2076276	4.8163157	Signs / Bus Shelters / Pavement Markings
Union Avenue	Long Wharf	1	0.2096616	4.7695907	Signs / Bus Shelters / Pavement Markings
Union Avenue	Long Wharf	1	0.2096616	4.7695907	Signs / Bus Shelters / Pavement Markings
Valley Street	Amity	3	0.6360963	4.7162671	Signs / Bus Shelters / Pavement Markings
Forest Road	Westville	2	0.4252357	4.7032739	Signs / Bus Shelters / Pavement Markings
Whalley Avenue	Dwight	3	0.6390170	4.6947111	Signs / Bus Shelters / Pavement Markings
Greenwich Avenue	Hill	1	0.2219064	4.5064055	Signs / Bus Shelters / Pavement Markings
Greenwich Avenue	Hill	1	0.2219064	4.5064055	Signs / Bus Shelters / Pavement Markings
Fitch Street	West Rock	1	0.2247947	4.4485041	Signs / Bus Shelters / Pavement Markings
Beverly Road	Amity	1	0.2312253	4.3247859	Signs / Bus Shelters / Pavement Markings
Derby Avenue	West River	3	0.7036537	4.2634610	Signs / Bus Shelters / Pavement Markings
Norton Street	Edgewood	1	0.2352372	4.2510284	Signs / Bus Shelters / Pavement Markings
Irving Street	West River	1	0.2368298	4.2224418	Signs / Bus Shelters / Pavement Markings
Irving Street	West River	1	0.2368298	4.2224418	Signs / Bus Shelters / Pavement Markings
Nash Street	East Rock	1	0.2373071	4.2139488	Signs / Bus Shelters / Pavement Markings
Nash Street	East Rock	1	0.2373071	4.2139488	Signs / Bus Shelters / Pavement Markings
Nash Street	East Rock	1	0.2373071	4.2139488	Signs / Bus Shelters / Pavement Markings
Stanley Street	Edgewood	1	0.2378528	4.2042815	Signs / Bus Shelters / Pavement Markings
Dickerman Street	Dixwell	1	0.2394817	4.1756837	Signs / Bus Shelters / Pavement Markings
Chambers Street	Fair Haven	1	0.2399235	4.1679952	Signs / Bus Shelters / Pavement Markings
Hervey Street	East Shore	1	0.2409162	4.1508205	Signs / Bus Shelters / Pavement Markings
Wooster Street	Wooster Square/Mill River	2	0.4859004	4.1160700	Signs / Bus Shelters / Pavement Markings
Atwater Street	Fair Haven	1	0.2431367	4.1129127	Signs / Bus Shelters / Pavement Markings
Central Avenue	Westville	2	0.4902698	4.0793866	Signs / Bus Shelters / Pavement Markings
Central Avenue	Westville	2	0.4902698	4.0793866	Signs / Bus Shelters / Pavement Markings
Alston Avenue	Westville	1	0.2456260	4.0712305	Signs / Bus Shelters / Pavement Markings
Alston Avenue	Westville	1	0.2456260	4.0712305	Signs / Bus Shelters / Pavement Markings
Alston Avenue	Westville	1	0.2456260	4.0712305	Signs / Bus Shelters / Pavement Markings
Elm Street	Dwight	3	0.7384336	4.0626535	Signs / Bus Shelters / Pavement Markings
Mansfield Street	Prospect Hill	1	0.2473215	4.0433198	Signs / Bus Shelters / Pavement Markings
Kneeland Road	East Shore	1	0.2473367	4.0430721	Signs / Bus Shelters / Pavement Markings
Kneeland Road	East Shore	1	0.2473367	4.0430721	Signs / Bus Shelters / Pavement Markings
Ashmun Street	Dixwell	1	0.2479984	4.0322842	Signs / Bus Shelters / Pavement Markings
Ashmun Street	Dixwell	1	0.2479984	4.0322842	Signs / Bus Shelters / Pavement Markings
East Rock Road	Prospect Hill	2	0.5000661	3.9994715	Signs / Bus Shelters / Pavement Markings
Howard Avenue	Hill	3	0.7518806	3.9899954	Signs / Bus Shelters / Pavement Markings
Chapel Street	Wooster Square/Mill River	4	1.0136879	3.9459878	Signs / Bus Shelters / Pavement Markings
Parker Place	East Shore	1	0.2534893	3.9449391	Signs / Bus Shelters / Pavement Markings
Fair Street	Downtown	1	0.2555148	3.9136674	Signs / Bus Shelters / Pavement Markings
George Street	Dwight	1	0.2555403	3.9132773	Signs / Bus Shelters / Pavement Markings
Orange Street	East Rock	3	0.7671879	3.9103849	Signs / Bus Shelters / Pavement Markings
Audubon Street	Downtown	1	0.2578558	3.8781371	Signs / Bus Shelters / Pavement Markings
Sea Street	Hill	2	0.5185995	3.8565409	Signs / Bus Shelters / Pavement Markings
Willard Street	Westville	2	0.5263154	3.8000027	Signs / Bus Shelters / Pavement Markings
Edgewood Avenue	Edgewood	6	1.5831569	3.7898961	Signs / Bus Shelters / Pavement Markings
Elizabeth Street	Newhallville	1	0.2659132	3.7606258	Signs / Bus Shelters / Pavement Markings
Amity Road	Amity	1	0.2659737	3.7597709	Signs / Bus Shelters / Pavement Markings
Amity Road	Amity	1	0.2659737	3.7597709	Signs / Bus Shelters / Pavement Markings
Ives Place	Wooster Square/Mill River	1	0.2664626	3.7528723	Signs / Bus Shelters / Pavement Markings
Pond Street	Newhallville	1	0.2664687	3.7527860	Signs / Bus Shelters / Pavement Markings
Grafton Street	Fair Haven	2	0.5334183	3.7494026	Signs / Bus Shelters / Pavement Markings
West Park Avenue	Edgewood	1	0.2679796	3.7316277	Signs / Bus Shelters / Pavement Markings
Yale Avenue	Westville	2	0.5402933	3.7016929	Signs / Bus Shelters / Pavement Markings
Summit Street	Fair Haven Heights	1	0.2704750	3.6972000	Signs / Bus Shelters / Pavement Markings
South Water Street	Hill	1	0.2730207	3.6627262	Signs / Bus Shelters / Pavement Markings
Whalley Avenue	Westville	2	0.5515371	3.6262291	Signs / Bus Shelters / Pavement Markings
Whalley Avenue	Westville	2	0.5515371	3.6262291	Signs / Bus Shelters / Pavement Markings
Whalley Avenue	Westville	2	0.5515371	3.6262291	Signs / Bus Shelters / Pavement Markings
Dixwell Avenue	Newhallville	1	0.2788937	3.5855960	Signs / Bus Shelters / Pavement Markings
Howe Street	Dwight	1	0.2791614	3.5821570	Signs / Bus Shelters / Pavement Markings
Everit Street	East Rock	1	0.2798885	3.5728517	Signs / Bus Shelters / Pavement Markings

street_name	neighborhood	n_issues	street_length	issues_per_mile	request_type
Westerleigh Road	Amity	1	0.2838442	3.5230600	Signs / Bus Shelters / Pavement Markings
Ley Street	East Shore	1	0.2839210	3.5221067	Signs / Bus Shelters / Pavement Markings
Woodbridge Avenue	Westville	1	0.2858210	3.4986929	Signs / Bus Shelters / Pavement Markings
Woodbridge Avenue	Westville	1	0.2858210	3.4986929	Signs / Bus Shelters / Pavement Markings
Stevenson Road	Westville	2	0.5723197	3.4945502	Signs / Bus Shelters / Pavement Markings
Orange Street	Downtown	2	0.5766699	3.4681888	Signs / Bus Shelters / Pavement Markings
Lombard Street	Fair Haven	4	1.1650639	3.4332880	Signs / Bus Shelters / Pavement Markings
Knollwood Drive	Westville	1	0.2937009	3.4048246	Signs / Bus Shelters / Pavement Markings
Ramsdell Street	Amity	1	0.2945843	3.3946139	Signs / Bus Shelters / Pavement Markings
Ramsdell Street	Amity	1	0.2945843	3.3946139	Signs / Bus Shelters / Pavement Markings
Chapel Street	Edgewood	2	0.5999659	3.3335229	Signs / Bus Shelters / Pavement Markings
Fountain Street	Westville	4	1.2172971	3.2859684	Signs / Bus Shelters / Pavement Markings
Park Street	Downtown	1	0.3078484	3.2483524	Signs / Bus Shelters / Pavement Markings
Colony Road	Beaver Hills	1	0.3082192	3.2444441	Signs / Bus Shelters / Pavement Markings
Pond Lily Avenue	Amity	1	0.3099553	3.2262714	Signs / Bus Shelters / Pavement Markings
East Street	Wooster Square/Mill River	1	0.3109830	3.2156098	Signs / Bus Shelters / Pavement Markings
Canner Street	East Rock	2	0.6225430	3.2126292	Signs / Bus Shelters / Pavement Markings
Temple Street	Downtown	2	0.6225582	3.2125510	Signs / Bus Shelters / Pavement Markings
Division Street	Prospect Hill	1	0.3133297	3.1915263	Signs / Bus Shelters / Pavement Markings
Greene Street	Wooster Square/Mill River	1	0.3138814	3.1859167	Signs / Bus Shelters / Pavement Markings
Hemlock Road	Westville	1	0.3148510	3.1761054	Signs / Bus Shelters / Pavement Markings
Clay Street	Fair Haven	2	0.6344901	3.1521375	Signs / Bus Shelters / Pavement Markings
State Street	Downtown	2	0.6486321	3.0834120	Signs / Bus Shelters / Pavement Markings
State Street	Downtown	2	0.6486321	3.0834120	Signs / Bus Shelters / Pavement Markings
Townsend Avenue	Annex	1	0.3407540	2.9346680	Signs / Bus Shelters / Pavement Markings
Edgewood Avenue	Dwight	2	0.6831305	2.9276985	Signs / Bus Shelters / Pavement Markings
Mitchell Drive	East Rock	1	0.3423740	2.9207828	Signs / Bus Shelters / Pavement Markings
Mitchell Drive	East Rock	1	0.3423740	2.9207828	Signs / Bus Shelters / Pavement Markings
Mitchell Drive	East Rock	1	0.3423740	2.9207828	Signs / Bus Shelters / Pavement Markings
English Street	Fair Haven	1	0.3424198	2.9203920	Signs / Bus Shelters / Pavement Markings
Judson Avenue	West River	1	0.3439035	2.9077920	Signs / Bus Shelters / Pavement Markings
Market Street	Fair Haven	1	0.3474226	2.8783385	Signs / Bus Shelters / Pavement Markings
Glenview Terrace	Amity	1	0.3508537	2.8501906	Signs / Bus Shelters / Pavement Markings
State Street	Wooster Square/Mill River	1	0.3524380	2.8373787	Signs / Bus Shelters / Pavement Markings
West Elm Street	Westville	2	0.7095281	2.8187749	Signs / Bus Shelters / Pavement Markings
Cold Spring Street	East Rock	1	0.3557521	2.8109461	Signs / Bus Shelters / Pavement Markings
Parmelee Avenue	West River	1	0.3564732	2.8052597	Signs / Bus Shelters / Pavement Markings
Cedar Street	Hill	1	0.3605580	2.7734790	Signs / Bus Shelters / Pavement Markings
Eastern Street	Fair Haven Heights	1	0.3622149	2.7607922	Signs / Bus Shelters / Pavement Markings
Foster Street	East Rock	1	0.3627332	2.7568473	Signs / Bus Shelters / Pavement Markings
Cliff Street	Prospect Hill	1	0.3634294	2.7515658	Signs / Bus Shelters / Pavement Markings
James Street	Fair Haven	1	0.3708896	2.6962204	Signs / Bus Shelters / Pavement Markings
West Street	Hill	1	0.3710308	2.6951943	Signs / Bus Shelters / Pavement Markings
Howard Avenue	Hill	2	0.7518806	2.6599970	Signs / Bus Shelters / Pavement Markings
Cranston Street	Quinnipiac	1	0.3765051	2.6560066	Signs / Bus Shelters / Pavement Markings
Orange Street	East Rock	2	0.7671879	2.6069233	Signs / Bus Shelters / Pavement Markings
Kimberly Avenue	Hill	1	0.3958840	2.5259922	Signs / Bus Shelters / Pavement Markings
Shelton Avenue	Newhallville	1	0.3973607	2.5166052	Signs / Bus Shelters / Pavement Markings
Ray Road	Westville	1	0.4009101	2.4943248	Signs / Bus Shelters / Pavement Markings
York Street	Downtown	1	0.4029923	2.4814372	Signs / Bus Shelters / Pavement Markings
Lawncrest Road	Amity	1	0.4109376	2.4334595	Signs / Bus Shelters / Pavement Markings
Lawncrest Road	Amity	1	0.4109376	2.4334595	Signs / Bus Shelters / Pavement Markings
Townsend Terrace	East Shore	1	0.4158746	2.4045709	Signs / Bus Shelters / Pavement Markings
Front Street	Fair Haven	2	0.8335743	2.3993062	Signs / Bus Shelters / Pavement Markings
Sachem Street	Downtown	1	0.4251019	2.3523773	Signs / Bus Shelters / Pavement Markings
Sachem Street	Downtown	1	0.4251019	2.3523773	Signs / Bus Shelters / Pavement Markings
Ellsworth Avenue	Beaver Hills	1	0.4252091	2.3517841	Signs / Bus Shelters / Pavement Markings
Forest Road	Westville	1	0.4252357	2.3516370	Signs / Bus Shelters / Pavement Markings
Woolsey Street	Fair Haven	1	0.4261201	2.3467564	Signs / Bus Shelters / Pavement Markings
Woodward Avenue	Annex	1	0.4303357	2.3237670	Signs / Bus Shelters / Pavement Markings
Read Street	Newhallville	1	0.4366729	2.2900434	Signs / Bus Shelters / Pavement Markings
Humphrey Street	Wooster Square/Mill River	1	0.4534891	2.2051244	Signs / Bus Shelters / Pavement Markings
Humphrey Street	Wooster Square/Mill River	1	0.4534891	2.2051244	Signs / Bus Shelters / Pavement Markings
Whalley Avenue	Beaver Hills	1	0.4593522	2.1769790	Signs / Bus Shelters / Pavement Markings

street_name	neighborhood	n_issues	street_length	issues_per_mile	request_type
Edgewood Avenue	Westville	2	0.9198778	2.1742017	Signs / Bus Shelters / Pavement Markings
Bassett Street	Newhallville	2	0.9234430	2.1658078	Signs / Bus Shelters / Pavement Markings
Sargent Drive	Long Wharf	2	0.9633777	2.0760290	Signs / Bus Shelters / Pavement Markings
Sargent Drive	Long Wharf	2	0.9633777	2.0760290	Signs / Bus Shelters / Pavement Markings
Westwood Road	Westville	1	0.4833635	2.0688366	Signs / Bus Shelters / Pavement Markings
Wooster Street	Wooster Square/Mill River	1	0.4859004	2.0580350	Signs / Bus Shelters / Pavement Markings
Brookside Avenue	West Rock	1	0.4897232	2.0419698	Signs / Bus Shelters / Pavement Markings
Concord Street	East Shore	1	0.4973774	2.0105456	Signs / Bus Shelters / Pavement Markings
Oliver Road	Westville	1	0.4975069	2.0100225	Signs / Bus Shelters / Pavement Markings
East Rock Road	Prospect Hill	1	0.5000661	1.9997358	Signs / Bus Shelters / Pavement Markings
Chapel Street	Westville	2	1.0007034	1.9985941	Signs / Bus Shelters / Pavement Markings
Chapel Street	Westville	2	1.0007034	1.9985941	Signs / Bus Shelters / Pavement Markings
Chapel Street	Westville	2	1.0007034	1.9985941	Signs / Bus Shelters / Pavement Markings
Chapel Street	Wooster Square/Mill River	2	1.0136879	1.9729939	Signs / Bus Shelters / Pavement Markings
Chapel Street	Wooster Square/Mill River	2	1.0136879	1.9729939	Signs / Bus Shelters / Pavement Markings
Linden Street	East Rock	1	0.5086579	1.9659581	Signs / Bus Shelters / Pavement Markings
Sea Street	Hill	1	0.5185995	1.9282704	Signs / Bus Shelters / Pavement Markings
Willard Street	Westville	1	0.5263154	1.9000014	Signs / Bus Shelters / Pavement Markings
Edgewood Avenue	Edgewood	3	1.5831569	1.8949481	Signs / Bus Shelters / Pavement Markings
Edgewood Avenue	Edgewood	3	1.5831569	1.8949481	Signs / Bus Shelters / Pavement Markings
Trumbull Street	Downtown	1	0.5370371	1.8620687	Signs / Bus Shelters / Pavement Markings
Trumbull Street	Downtown	1	0.5370371	1.8620687	Signs / Bus Shelters / Pavement Markings
Quinnipiac Avenue	Fair Haven Heights	1	0.5547728	1.8025398	Signs / Bus Shelters / Pavement Markings
Quinnipiac Avenue	Fair Haven Heights	1	0.5547728	1.8025398	Signs / Bus Shelters / Pavement Markings
Chapel Street	Dwight	1	0.5592869	1.7879911	Signs / Bus Shelters / Pavement Markings
Whalley Avenue	Edgewood	1	0.5833796	1.7141497	Signs / Bus Shelters / Pavement Markings
Whalley Avenue	Edgewood	1	0.5833796	1.7141497	Signs / Bus Shelters / Pavement Markings
Whalley Avenue	Edgewood	1	0.5833796	1.7141497	Signs / Bus Shelters / Pavement Markings
Munson Street	Dixwell	1	0.5891622	1.6973255	Signs / Bus Shelters / Pavement Markings
Bishop Street	East Rock	1	0.5907038	1.6928959	Signs / Bus Shelters / Pavement Markings
Judwin Avenue	Westville	1	0.5927162	1.6871480	Signs / Bus Shelters / Pavement Markings
Glen Road	Beaver Hills	1	0.5973037	1.6741902	Signs / Bus Shelters / Pavement Markings
Lexington Avenue	Fair Haven Heights	1	0.5997140	1.6674616	Signs / Bus Shelters / Pavement Markings
Chapel Street	Edgewood	1	0.5999659	1.6667615	Signs / Bus Shelters / Pavement Markings
Fountain Street	Westville	2	1.2172971	1.6429842	Signs / Bus Shelters / Pavement Markings
Wall Street	Downtown	1	0.6197135	1.6136489	Signs / Bus Shelters / Pavement Markings
Congress Avenue	Hill	2	1.2573469	1.5906509	Signs / Bus Shelters / Pavement Markings
Grove Street	Downtown	1	0.6299576	1.5874084	Signs / Bus Shelters / Pavement Markings
Clay Street	Fair Haven	1	0.6344901	1.5760688	Signs / Bus Shelters / Pavement Markings
Valley Street	Amity	1	0.6360963	1.5720890	Signs / Bus Shelters / Pavement Markings
Henry Street	Dixwell	1	0.6402459	1.5618998	Signs / Bus Shelters / Pavement Markings
East Grand Avenue	Fair Haven Heights	1	0.6438653	1.5531198	Signs / Bus Shelters / Pavement Markings
East Grand Avenue	Fair Haven Heights	1	0.6438653	1.5531198	Signs / Bus Shelters / Pavement Markings
George Street	West River	1	0.6727236	1.4864947	Signs / Bus Shelters / Pavement Markings
Wolcott Street	Fair Haven	1	0.6762547	1.4787329	Signs / Bus Shelters / Pavement Markings
Grand Avenue	Fair Haven	2	1.3560422	1.4748804	Signs / Bus Shelters / Pavement Markings
Quinnipiac Avenue	Quinnipiac	2	1.3831448	1.4459802	Signs / Bus Shelters / Pavement Markings
Derby Avenue	West River	1	0.7036537	1.4211537	Signs / Bus Shelters / Pavement Markings
West Elm Street	Westville	1	0.7095281	1.4093875	Signs / Bus Shelters / Pavement Markings
Lawrence Street	East Rock	1	0.7099764	1.4084975	Signs / Bus Shelters / Pavement Markings
Highland Street	Prospect Hill	1	0.7115617	1.4053594	Signs / Bus Shelters / Pavement Markings
Fort Hale Road	East Shore	1	0.7290797	1.3715921	Signs / Bus Shelters / Pavement Markings
Elm Street	Dwight	1	0.7384336	1.3542178	Signs / Bus Shelters / Pavement Markings
Howard Avenue	Hill	1	0.7518806	1.3299985	Signs / Bus Shelters / Pavement Markings
Dyer Street	Beaver Hills	1	0.7525483	1.3288183	Signs / Bus Shelters / Pavement Markings
Chatham Street	Fair Haven	1	0.7696219	1.2993393	Signs / Bus Shelters / Pavement Markings
Clifton Street	Fair Haven Heights	1	0.7734665	1.2928809	Signs / Bus Shelters / Pavement Markings
Huntington Street	Prospect Hill	1	0.7780186	1.2853163	Signs / Bus Shelters / Pavement Markings
Grand Avenue	Wooster Square/Mill River	1	0.7896551	1.2663756	Signs / Bus Shelters / Pavement Markings
Front Street	Fair Haven	1	0.8335743	1.1996531	Signs / Bus Shelters / Pavement Markings
George Street	Downtown	1	0.8539665	1.1710062	Signs / Bus Shelters / Pavement Markings
Elm Street	Downtown	1	0.8568449	1.1670723	Signs / Bus Shelters / Pavement Markings
Crown Street	Downtown	1	0.8791276	1.1374913	Signs / Bus Shelters / Pavement Markings
Crown Street	Downtown	1	0.8791276	1.1374913	Signs / Bus Shelters / Pavement Markings

street_name	neighborhood	n_issues	street_length	issues_per_mile	request_type
Fairfield Street	Amity	1	0.8798249	1.1365898	Signs / Bus Shelters / Pavement Marki
Fairfield Street	Amity	1	0.8798249	1.1365898	Signs / Bus Shelters / Pavement Marki
Chapel Street	Fair Haven	1	0.8931023	1.1196926	Signs / Bus Shelters / Pavement Marki
Pine Street	Fair Haven	1	0.8963490	1.1156369	Signs / Bus Shelters / Pavement Marki
Townsend Avenue	East Shore	1	0.9019680	1.1086868	Signs / Bus Shelters / Pavement Marki
Townsend Avenue	East Shore	1	0.9019680	1.1086868	Signs / Bus Shelters / Pavement Marki
Edgewood Avenue	Westville	1	0.9198778	1.0871009	Signs / Bus Shelters / Pavement Marki
Bassett Street	Newhallville	1	0.9234430	1.0829039	Signs / Bus Shelters / Pavement Marki
Exchange Street	Fair Haven	1	0.9840836	1.0161738	Signs / Bus Shelters / Pavement Marki
Willow Street	East Rock	1	1.0397909	0.9617318	Signs / Bus Shelters / Pavement Marki
Willow Street	East Rock	1	1.0397909	0.9617318	Signs / Bus Shelters / Pavement Marki
Russell Street	Fair Haven Heights	1	1.0493334	0.9529860	Signs / Bus Shelters / Pavement Marki
Russell Street	Fair Haven Heights	1	1.0493334	0.9529860	Signs / Bus Shelters / Pavement Marki
Fountain Street	Amity	1	1.0550222	0.9478474	Signs / Bus Shelters / Pavement Marki
Chapel Street	Downtown	1	1.0692090	0.9352708	Signs / Bus Shelters / Pavement Marki
Lombard Street	Fair Haven	1	1.1650639	0.8583220	Signs / Bus Shelters / Pavement Marki
Lombard Street	Fair Haven	1	1.1650639	0.8583220	Signs / Bus Shelters / Pavement Marki
Long Wharf Drive	Long Wharf	1	1.2041590	0.8304551	Signs / Bus Shelters / Pavement Marki
Long Wharf Drive	Long Wharf	1	1.2041590	0.8304551	Signs / Bus Shelters / Pavement Marki
Edgewood Avenue	Edgewood	1	1.5831569	0.6316494	Signs / Bus Shelters / Pavement Marki
Dwight Street	Downtown	1	NA	NA	Signs / Bus Shelters / Pavement Marki
Englewood Drive	Hill	1	NA	NA	Signs / Bus Shelters / Pavement Marki
Forbes Avenue		1	NA	NA	Signs / Bus Shelters / Pavement Marki
Main Street	Annex	1	NA	NA	Signs / Bus Shelters / Pavement Marki
North Frontage Road	West River	1	NA	NA	Signs / Bus Shelters / Pavement Marki
Norton Parkway	Edgewood	1	NA	NA	Signs / Bus Shelters / Pavement Marki
Norton Parkway	Edgewood	3	NA	NA	Signs / Bus Shelters / Pavement Marki
Norton Parkway	West River	2	NA	NA	Signs / Bus Shelters / Pavement Marki
Sherman Avenue	Edgewood	2	NA	NA	Signs / Bus Shelters / Pavement Marki
Whalley Avenue	Dixwell	4	NA	NA	Signs / Bus Shelters / Pavement Marki



street_name	neighborhood	n_issues	street_length	issues_per_mile	request_type
Church Street	Hill	11	0.0185821	591.9664809	Street Lamp
Hallock Avenue	Long Wharf	6	0.0344343	174.2450751	Street Lamp
Hughes Place	Wooster Square/Mill River	3	0.0227045	132.1323950	Street Lamp
Hughes Place	Wooster Square/Mill River	3	0.0227045	132.1323950	Street Lamp
Pardee Place	Amity	2	0.0156728	127.6096054	Street Lamp

street_name	neighborhood	n_issues	street_length	issues_per_mile	request_type
Dixwell Avenue	Downtown	2	0.0170455	117.3329412	Street Lamp
Olive Street	Wooster Square/Mill River	2	0.0236420	84.5953489	Street Lamp
Spring Street	Hill	2	0.0237186	84.3218352	Street Lamp
Cedar Street	Long Wharf	2	0.0269238	74.2836748	Street Lamp
Autumn Street	Prospect Hill	9	0.1244107	72.3410671	Street Lamp
Church Street	Hill	1	0.0185821	53.8151346	Street Lamp
Lincoln Street	East Rock	2	0.0429930	46.5191950	Street Lamp
Lincoln Street	East Rock	2	0.0429930	46.5191950	Street Lamp
Olive Street	Wooster Square/Mill River	1	0.0236420	42.2976744	Street Lamp
Olive Street	Wooster Square/Mill River	1	0.0236420	42.2976744	Street Lamp
Spring Street	Hill	1	0.0237186	42.1609176	Street Lamp
Hallock Avenue	Hill	7	0.1719505	40.7093819	Street Lamp
Jefferson Street	Wooster Square/Mill River	2	0.0527551	37.9110565	Street Lamp
Prospect Street	Downtown	9	0.2393937	37.5949725	Street Lamp
Richmond Avenue	Westville	4	0.1094124	36.5589286	Street Lamp
Lewis Street	Fair Haven	1	0.0293926	34.0221347	Street Lamp
Lewis Street	Fair Haven	1	0.0293926	34.0221347	Street Lamp
Colonial Place	Westville	1	0.0299713	33.3652967	Street Lamp
Stimson Road	Beaver Hills	5	0.1601223	31.2261374	Street Lamp
Legion Avenue	Hill	1	0.0332885	30.0404188	Street Lamp
Hallock Avenue	Long Wharf	1	0.0344343	29.0408458	Street Lamp
Barnett Street	Westville	4	0.1385054	28.8797387	Street Lamp
Mansfield Street	Dixwell	3	0.1081169	27.7477392	Street Lamp
Tower Parkway	Dixwell	1	0.0360996	27.7011072	Street Lamp
Willow Street	Fair Haven	1	0.0362887	27.5568027	Street Lamp
East Ferry Street	Annex	3	0.1105728	27.1314383	Street Lamp
Lynwood Place	Downtown	2	0.0741889	26.9582061	Street Lamp
Orange Street	East Rock	20	0.7671879	26.0692329	Street Lamp
Academy Street	Wooster Square/Mill River	1	0.0387836	25.7841162	Street Lamp
Olive Street	Downtown	5	0.1956954	25.5499104	Street Lamp
Stimson Road	Beaver Hills	4	0.1601223	24.9809099	Street Lamp
Meadow Street	Hill	1	0.0400469	24.9707306	Street Lamp
Chapel Street	West River	5	0.2004394	24.9451916	Street Lamp
Temple Street	Downtown	15	0.6225582	24.0941324	Street Lamp
Union Street	Downtown	3	0.1261527	23.7807032	Street Lamp
Union Street	Downtown	3	0.1261527	23.7807032	Street Lamp
College Street	Downtown	10	0.4274058	23.3969681	Street Lamp
State Street	Wooster Square/Mill River	8	0.3524380	22.6990295	Street Lamp
Eld Street	Downtown	4	0.1776704	22.5136013	Street Lamp
York Street	Downtown	9	0.4029923	22.3329352	Street Lamp
Foster Street	East Rock	8	0.3627332	22.0547780	Street Lamp
Lyon Street	Wooster Square/Mill River	4	0.1832697	21.8257542	Street Lamp
Robertson Street	Fair Haven Heights	2	0.0935506	21.3788032	Street Lamp
Pearl Street	Downtown	1	0.0473597	21.1149878	Street Lamp
Reservoir Street	Prospect Hill	1	0.0474208	21.0877969	Street Lamp
College Street	Hill	2	0.0974500	20.5233450	Street Lamp
Ramsdell Place	Amity	1	0.0492755	20.2940477	Street Lamp
Woodside Terrace	Westville	1	0.0493074	20.2809457	Street Lamp
Taylor Avenue	Amity	2	0.0997098	20.0582087	Street Lamp
Burns Street	East Rock	2	0.1078643	18.5418164	Street Lamp
Morris Cove Road	East Shore	1	0.0550963	18.1500481	Street Lamp
Rosewood Avenue	Fair Haven Heights	2	0.1120488	17.8493657	Street Lamp
Downing Street	Fair Haven	3	0.1697196	17.6762167	Street Lamp
Whitney Avenue	Downtown	3	0.1703607	17.6096904	Street Lamp
Sherland Avenue	Fair Haven Heights	2	0.1156844	17.2884130	Street Lamp
Court Street	Downtown	6	0.3482619	17.2284132	Street Lamp
Edgewood Avenue	Downtown	2	0.1173954	17.0364462	Street Lamp
Huntington Avenue	Annex	2	0.1180665	16.9396007	Street Lamp
Nash Street	East Rock	4	0.2373071	16.8557953	Street Lamp
Hawthorne Road	Quinnipiac	1	0.0593300	16.8548911	Street Lamp
Mansion Street	East Shore	1	0.0602345	16.6017843	Street Lamp
Eastern Street	Fair Haven Heights	6	0.3622149	16.5647531	Street Lamp
Brownell Street	Edgewood	3	0.1814070	16.5374024	Street Lamp
Lyon Street	Wooster Square/Mill River	3	0.1832697	16.3693157	Street Lamp

street_name	neighborhood	n_issues	street_length	issues_per_mile	request_type
Redfield Street	Hill	2	0.1229751	16.2634566	Street Lamp
Warren Street	Wooster Square/Mill River	1	0.0626054	15.9730679	Street Lamp
Church Street	Downtown	7	0.4395389	15.9257817	Street Lamp
Chapel Street	Downtown	17	1.0692090	15.8996042	Street Lamp
Union Street	Downtown	2	0.1261527	15.8538021	Street Lamp
Clark Street	East Rock	4	0.2535524	15.7758301	Street Lamp
Clark Street	East Rock	4	0.2535524	15.7758301	Street Lamp
Marvel Road	Westville	2	0.1276762	15.6646258	Street Lamp
Chestnut Street	Wooster Square/Mill River	1	0.0645434	15.4934467	Street Lamp
Chapel Street	West River	3	0.2004394	14.9671150	Street Lamp
West Park Avenue	Edgewood	4	0.2679796	14.9265109	Street Lamp
Pearl Street	East Rock	4	0.2708955	14.7658405	Street Lamp
Adeline Street	Hill	4	0.2741505	14.5905251	Street Lamp
King Place	Hill	1	0.0695949	14.3688782	Street Lamp
Nicoll Street	East Rock	5	0.3493867	14.3107927	Street Lamp
Tower Parkway	Downtown	8	0.5594571	14.2995760	Street Lamp
Chapel Street	Downtown	15	1.0692090	14.0290625	Street Lamp
Anderson Street	East Rock	2	0.1429500	13.9909038	Street Lamp
High Street	Downtown	5	0.3592231	13.9189276	Street Lamp
Livingston Street	East Rock	7	0.5061122	13.8309251	Street Lamp
Church Street	Downtown	6	0.4395389	13.6506700	Street Lamp
Lines Street	Hill	1	0.0736415	13.5792935	Street Lamp
Lynwood Place	Downtown	1	0.0741889	13.4791030	Street Lamp
Hillhouse Avenue	Downtown	2	0.1525345	13.1117875	Street Lamp
Platt Street	Dwight	1	0.0771797	12.9567812	Street Lamp
Platt Street	Dwight	1	0.0771797	12.9567812	Street Lamp
Perkins Street	Fair Haven	1	0.0789482	12.6665357	Street Lamp
Frances Hunter Drive	Dixwell	2	0.1585803	12.6119088	Street Lamp
Orchard Avenue	East Shore	1	0.0809793	12.3488317	Street Lamp
State Street	Downtown	8	0.6486321	12.3336481	Street Lamp
Edwards Street	East Rock	8	0.6522110	12.2659684	Street Lamp
Wallace Street	Wooster Square/Mill River	2	0.1633061	12.2469424	Street Lamp
Orange Street	Downtown	7	0.5766699	12.1386608	Street Lamp
Hamilton Street	Wooster Square/Mill River	2	0.1671504	11.9652692	Street Lamp
Clark Street	East Rock	3	0.2535524	11.8318726	Street Lamp
East Pearl Street	Fair Haven	2	0.1705197	11.7288474	Street Lamp
Edgewood Avenue	Edgewood	18	1.5831569	11.3696883	Street Lamp
West Park Avenue	Edgewood	3	0.2679796	11.1948832	Street Lamp
Yale Avenue	Westville	6	0.5402933	11.1050788	Street Lamp
Maple Street	Edgewood	7	0.6464157	10.8289453	Street Lamp
Everit Street	East Rock	3	0.2798885	10.7185551	Street Lamp
Loomis Place	Prospect Hill	1	0.0933225	10.7155245	Street Lamp
Hine Place	East Rock	1	0.0946126	10.5694141	Street Lamp
Porter Street	West River	1	0.0951061	10.5145694	Street Lamp
Porter Street	West River	1	0.0951061	10.5145694	Street Lamp
Court Street	Wooster Square/Mill River	1	0.0963123	10.3828926	Street Lamp
Elaine Terrace	Annex	1	0.0973232	10.2750404	Street Lamp
Olive Street	Downtown	2	0.1956954	10.2199641	Street Lamp
Central Avenue	Westville	5	0.4902698	10.1984665	Street Lamp
West Rock Avenue	Westville	4	0.4035379	9.9123280	Street Lamp
Lock Street	Dixwell	1	0.1011091	9.8903094	Street Lamp
Pendleton Street	Edgewood	2	0.2065789	9.6815323	Street Lamp
Pendleton Street	Edgewood	2	0.2065789	9.6815323	Street Lamp
Lilac Street	Newhallville	3	0.3101706	9.6720958	Street Lamp
Greene Street	Wooster Square/Mill River	3	0.3138814	9.5577500	Street Lamp
Alden Avenue	Westville	4	0.4243344	9.4265284	Street Lamp
State Street	East Rock	3	0.3186086	9.4159411	Street Lamp
College Street	Downtown	4	0.4274058	9.3587873	Street Lamp
Earl Street	Amity	1	0.1072484	9.3241460	Street Lamp
Doty Place	East Shore	1	0.1078126	9.2753510	Street Lamp
Mansfield Street	Dixwell	1	0.1081169	9.2492464	Street Lamp
Richmond Avenue	Westville	1	0.1094124	9.1397321	Street Lamp
University Place	Dwight	1	0.1104890	9.0506785	Street Lamp
Greenwich Avenue	Hill	2	0.2219064	9.0128110	Street Lamp

street_name	neighborhood	n_issues	street_length	issues_per_mile	request_type
Quinnipiac Avenue	Fair Haven Heights	5	0.5547728	9.0126991	Street Lamp
View Street	East Rock	1	0.1120052	8.9281571	Street Lamp
Court Street	Downtown	3	0.3482619	8.6142066	Street Lamp
Anita Street	Beaver Hills	2	0.2326573	8.5963336	Street Lamp
Brewster Street	Newhallville	2	0.2337633	8.5556613	Street Lamp
Ocean View Street	East Shore	1	0.1174109	8.5170949	Street Lamp
Huntington Avenue	Annex	1	0.1180665	8.4698003	Street Lamp
Sheldon Terrace	Prospect Hill	1	0.1184801	8.4402347	Street Lamp
Prospect Street	Downtown	2	0.2393937	8.3544383	Street Lamp
Hervey Street	East Shore	2	0.2409162	8.3016411	Street Lamp
Elm Street	Downtown	7	0.8568449	8.1695064	Street Lamp
Alston Avenue	Westville	2	0.2456260	8.1424611	Street Lamp
Redfield Street	Hill	1	0.1229751	8.1317283	Street Lamp
Ashmun Street	Dixwell	2	0.2479984	8.0645683	Street Lamp
Union Street	Downtown	1	0.1261527	7.9269011	Street Lamp
Vista Terrace	Westville	1	0.1280661	7.8084654	Street Lamp
State Street	Downtown	5	0.6486321	7.7085301	Street Lamp
Willard Street	Westville	4	0.5263154	7.6000054	Street Lamp
Woodland Street	Dixwell	1	0.1331103	7.5125685	Street Lamp
Woodland Street	Dixwell	1	0.1331103	7.5125685	Street Lamp
West Park Avenue	Edgewood	2	0.2679796	7.4632555	Street Lamp
West Rock Avenue	Westville	3	0.4035379	7.4342460	Street Lamp
Elizabeth Ann Drive	East Shore	1	0.1353908	7.3860253	Street Lamp
Pearl Street	East Rock	2	0.2708955	7.3829202	Street Lamp
South Water Street	Hill	2	0.2730207	7.3254523	Street Lamp
Beers Street	Dwight	1	0.1368874	7.3052720	Street Lamp
Whalley Avenue	Westville	4	0.5515371	7.2524583	Street Lamp
Barnett Street	Westville	1	0.1385054	7.2199347	Street Lamp
Blake Street	Westville	1	0.1393396	7.1767083	Street Lamp
Dixwell Avenue	Newhallville	2	0.2788937	7.1711920	Street Lamp
Howe Street	Dwight	2	0.2791614	7.1643140	Street Lamp
Hyde Street	East Shore	1	0.1399378	7.1460343	Street Lamp
Hyde Street	East Shore	1	0.1399378	7.1460343	Street Lamp
Alden Avenue	Westville	3	0.4243344	7.0698963	Street Lamp
Sachem Street	Downtown	3	0.4251019	7.0571319	Street Lamp
Orchard Place	Dixwell	1	0.1419223	7.0461111	Street Lamp
Elm Street	Downtown	6	0.8568449	7.0024341	Street Lamp
Woodbridge Avenue	Westville	2	0.2858210	6.9973858	Street Lamp
Anderson Street	East Rock	1	0.1429500	6.9954519	Street Lamp
Chapel Street	Wooster Square/Mill River	7	1.0136879	6.9054787	Street Lamp
Winthrop Avenue	West River	1	0.1448926	6.9016652	Street Lamp
Winthrop Avenue	West River	1	0.1448926	6.9016652	Street Lamp
Walnut Street	Wooster Square/Mill River	1	0.1474215	6.7832705	Street Lamp
Saint John Street	Wooster Square/Mill River	2	0.2985548	6.6989381	Street Lamp
Laura Street	Annex	1	0.1494845	6.6896589	Street Lamp
Hillside Avenue	Annex	1	0.1500292	6.6653678	Street Lamp
Marvelwood Drive	Westville	2	0.3018278	6.6262948	Street Lamp
Hillhouse Avenue	Downtown	1	0.1525345	6.5558937	Street Lamp
Arch Street	Hill	1	0.1525654	6.5545676	Street Lamp
Arch Street	Hill	1	0.1525654	6.5545676	Street Lamp
Colony Road	Beaver Hills	2	0.3082192	6.4888881	Street Lamp
Pierpont Street	Fair Haven	2	0.3100685	6.4501881	Street Lamp
East Street	Wooster Square/Mill River	2	0.3109830	6.4312195	Street Lamp
Canner Street	East Rock	4	0.6225430	6.4252585	Street Lamp
Temple Street	Downtown	4	0.6225582	6.4251020	Street Lamp
Temple Street	Downtown	4	0.6225582	6.4251020	Street Lamp
Greene Street	Wooster Square/Mill River	2	0.3138814	6.3718333	Street Lamp
Greene Street	Wooster Square/Mill River	2	0.3138814	6.3718333	Street Lamp
Fountain Terrace	Westville	1	0.1580052	6.3289069	Street Lamp
Victory Drive	Amity	1	0.1596160	6.2650344	Street Lamp
Victory Drive	Amity	1	0.1596160	6.2650344	Street Lamp
East Grand Avenue	Fair Haven Heights	4	0.6438653	6.2124791	Street Lamp
Beacon Avenue	Annex	1	0.1649036	6.0641489	Street Lamp
Beacon Avenue	Annex	1	0.1649036	6.0641489	Street Lamp

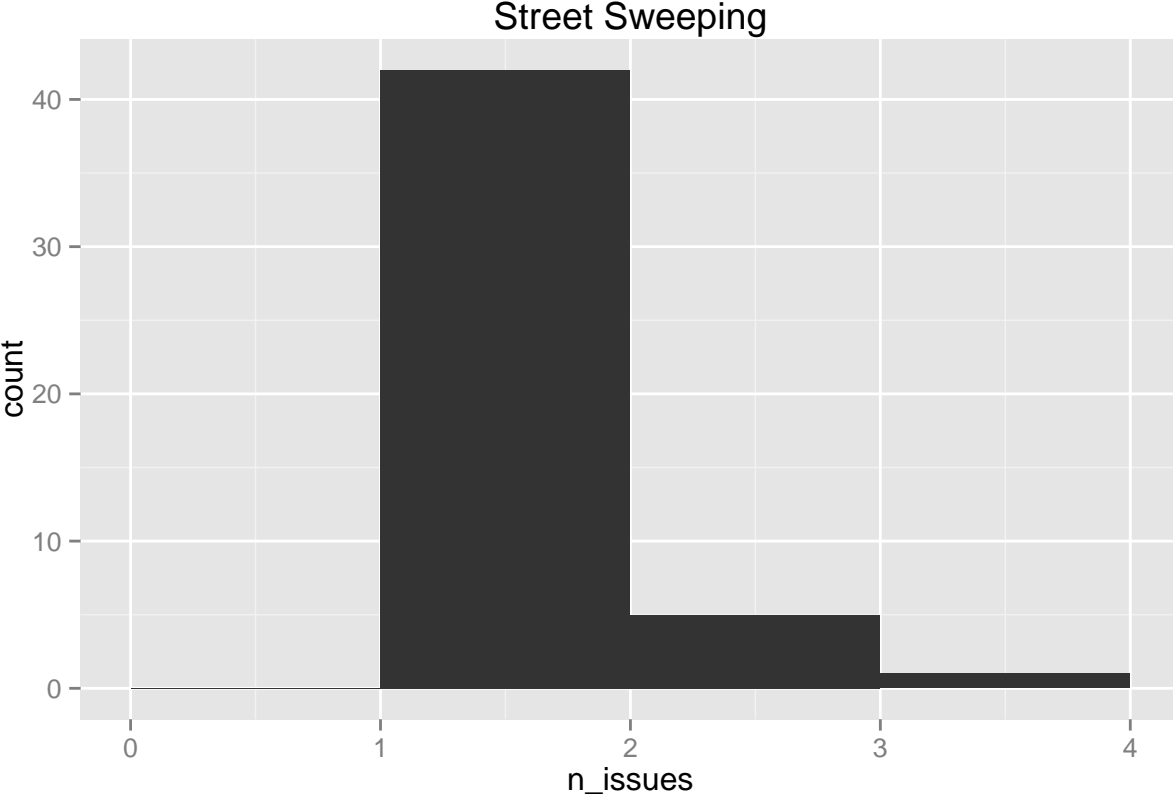
street_name	neighborhood	n_issues	street_length	issues_per_mile	request_type
Bradley Street	Downtown	2	0.3305096	6.0512619	Street Lamp
Dwight Street	Dwight	2	0.3353290	5.9642919	Street Lamp
Dwight Street	Dwight	2	0.3353290	5.9642919	Street Lamp
Livingston Street	East Rock	3	0.5061122	5.9275393	Street Lamp
Downing Street	Fair Haven	1	0.1697196	5.8920722	Street Lamp
Whitney Avenue	Downtown	1	0.1703607	5.8698968	Street Lamp
Daggett Street	Hill	1	0.1712316	5.8400436	Street Lamp
Hallock Avenue	Hill	1	0.1719505	5.8156260	Street Lamp
Burton Street	Westville	1	0.1730150	5.7798468	Street Lamp
Burton Street	Westville	1	0.1730150	5.7798468	Street Lamp
Lawrence Street	East Rock	4	0.7099764	5.6339899	Street Lamp
Eld Street	Downtown	1	0.1776704	5.6284003	Street Lamp
Wheeler Street	Annex	1	0.1791556	5.5817391	Street Lamp
Humphrey Street	East Rock	3	0.5382259	5.5738680	Street Lamp
Foster Street	East Rock	2	0.3627332	5.5136945	Street Lamp
Ward Street	Hill	1	0.1817997	5.5005582	Street Lamp
South End Road	East Shore	1	0.1836495	5.4451562	Street Lamp
Whalley Avenue	Westville	3	0.5515371	5.4393437	Street Lamp
Quinnipiac Avenue	Fair Haven Heights	3	0.5547728	5.4076194	Street Lamp
Castle Street	Fair Haven	1	0.1871949	5.3420268	Street Lamp
Howard Avenue	Hill	4	0.7518806	5.3199939	Street Lamp
Winchester Avenue	Newhallville	1	0.1883980	5.3079117	Street Lamp
Winchester Avenue	Newhallville	1	0.1883980	5.3079117	Street Lamp
Whitney Avenue	East Rock	2	0.3779844	5.2912233	Street Lamp
Stevenson Road	Westville	3	0.5723197	5.2418254	Street Lamp
Orange Street	Downtown	3	0.5766699	5.2022832	Street Lamp
Union Avenue	Hill	1	0.1949188	5.1303421	Street Lamp
Olive Street	Downtown	1	0.1956954	5.1099821	Street Lamp
Mechanic Street	East Rock	1	0.1973588	5.0669135	Street Lamp
Kimberly Avenue	Hill	2	0.3958840	5.0519844	Street Lamp
Chapel Street	Edgewood	3	0.5999659	5.0002844	Street Lamp
Chapel Street	West River	1	0.2004394	4.9890383	Street Lamp
York Street	Downtown	2	0.4029923	4.9628745	Street Lamp
Lloyd Street	Fair Haven	1	0.2019659	4.9513300	Street Lamp
Lawncrest Road	Amity	2	0.4109376	4.8669189	Street Lamp
Orchard Street	Dwight	1	0.2057226	4.8609135	Street Lamp
Wall Street	Downtown	3	0.6197135	4.8409467	Street Lamp
Pendleton Street	Edgewood	1	0.2065789	4.8407662	Street Lamp
Winchester Avenue	Prospect Hill	1	0.2070795	4.8290643	Street Lamp
Daniel Drive	Quinnipiac	1	0.2079802	4.8081500	Street Lamp
Grove Street	Downtown	3	0.6299576	4.7622253	Street Lamp
Alden Avenue	Westville	2	0.4243344	4.7132642	Street Lamp
Sachem Street	Downtown	2	0.4251019	4.7047546	Street Lamp
Forest Road	Westville	2	0.4252357	4.7032739	Street Lamp
State Street	Fair Haven	2	0.4260978	4.6937584	Street Lamp
East Grand Avenue	Fair Haven Heights	3	0.6438653	4.6593593	Street Lamp
Eagle Street	East Rock	1	0.2153659	4.6432616	Street Lamp
Edwards Street	East Rock	3	0.6522110	4.5997382	Street Lamp
Lenox Street	Fair Haven Heights	2	0.4395843	4.5497529	Street Lamp
Canner Street	Prospect Hill	2	0.4435559	4.5090143	Street Lamp
Greenwich Avenue	Hill	1	0.2219064	4.5064055	Street Lamp
Elmwood Road	Westville	1	0.2258883	4.4269670	Street Lamp
Elmwood Road	Westville	1	0.2258883	4.4269670	Street Lamp
Amistad Street	Hill	1	0.2265678	4.4136901	Street Lamp
William Street	Wooster Square/Mill River	1	0.2332586	4.2870879	Street Lamp
William Street	Wooster Square/Mill River	1	0.2332586	4.2870879	Street Lamp
Brewster Street	Newhallville	1	0.2337633	4.2778307	Street Lamp
Highland Street	Prospect Hill	3	0.7115617	4.2160783	Street Lamp
Stanley Street	Edgewood	1	0.2378528	4.2042815	Street Lamp
Prospect Street	Downtown	1	0.2393937	4.1772192	Street Lamp
Chambers Street	Fair Haven	1	0.2399235	4.1679952	Street Lamp
Westwood Road	Westville	2	0.4833635	4.1376732	Street Lamp
Westwood Road	Westville	2	0.4833635	4.1376732	Street Lamp
Hall Street	East Shore	2	0.4851018	4.1228458	Street Lamp



street_name	neighborhood	n_issues	street_length	issues_per_mile	request_type
Atwater Street	Fair Haven	1	0.2431367	4.1129127	Street Lamp
Alston Avenue	Westville	1	0.2456260	4.0712305	Street Lamp
Mansfield Street	Prospect Hill	1	0.2473215	4.0433198	Street Lamp
Kneeland Road	East Shore	1	0.2473367	4.0430721	Street Lamp
Kneeland Road	East Shore	1	0.2473367	4.0430721	Street Lamp
Parker Place	East Shore	1	0.2534893	3.9449391	Street Lamp
Chester Street	Annex	1	0.2551335	3.9195165	Street Lamp
Harper Avenue	Amity	1	0.2555486	3.9131507	Street Lamp
Audubon Street	Downtown	1	0.2578558	3.8781371	Street Lamp
Truman Street	Hill	1	0.2601054	3.8445949	Street Lamp
Willard Street	Westville	2	0.5263154	3.8000027	Street Lamp
Franklin Street	Wooster Square/Mill River	1	0.2633092	3.7978157	Street Lamp
Admiral Street	Dixwell	1	0.2637342	3.7916967	Street Lamp
Chapel Street	Downtown	4	1.0692090	3.7410833	Street Lamp
Ellsworth Avenue	Edgewood	1	0.2692809	3.7135937	Street Lamp
Yale Avenue	Westville	2	0.5402933	3.7016929	Street Lamp
South Water Street	Hill	1	0.2730207	3.6627262	Street Lamp
South Water Street	Hill	1	0.2730207	3.6627262	Street Lamp
Kohary Drive	Westville	1	0.2739793	3.6499103	Street Lamp
Whalley Avenue	Westville	2	0.5515371	3.6262291	Street Lamp
Tower Parkway	Downtown	2	0.5594571	3.5748940	Street Lamp
Dixwell Avenue	Dixwell	1	0.2801822	3.5691063	Street Lamp
Dixwell Avenue	Dixwell	1	0.2801822	3.5691063	Street Lamp
Westerleigh Road	Amity	1	0.2838442	3.5230600	Street Lamp
Westerleigh Road	Amity	1	0.2838442	3.5230600	Street Lamp
Whittier Road	Westville	1	0.2876263	3.4767340	Street Lamp
Crown Street	Downtown	3	0.8791276	3.4124739	Street Lamp
Knollwood Drive	Westville	1	0.2937009	3.4048246	Street Lamp
Knollwood Drive	Westville	1	0.2937009	3.4048246	Street Lamp
Knollwood Drive	Westville	1	0.2937009	3.4048246	Street Lamp
Ramsdell Street	Amity	1	0.2945843	3.3946139	Street Lamp
Saint John Street	Wooster Square/Mill River	1	0.2985548	3.3494691	Street Lamp
Chapel Street	Edgewood	2	0.5999659	3.3335229	Street Lamp
Lighthouse Road	East Shore	2	0.6076743	3.2912366	Street Lamp
Park Street	Downtown	1	0.3078484	3.2483524	Street Lamp
Colony Road	Beaver Hills	1	0.3082192	3.2444441	Street Lamp
Lilac Street	Newhallville	1	0.3101706	3.2240319	Street Lamp
State Street	East Rock	1	0.3186086	3.1386470	Street Lamp
State Street	East Rock	1	0.3186086	3.1386470	Street Lamp
Avon Street	East Rock	1	0.3236677	3.0895883	Street Lamp
State Street	Downtown	2	0.6486321	3.0834120	Street Lamp
East Rock Road	East Rock	1	0.3259498	3.0679572	Street Lamp
Edgewood Avenue	Dwight	2	0.6831305	2.9276985	Street Lamp
Mitchell Drive	East Rock	1	0.3423740	2.9207828	Street Lamp
Glenview Terrace	Amity	1	0.3508537	2.8501906	Street Lamp
Derby Avenue	West River	2	0.7036537	2.8423074	Street Lamp
Cold Spring Street	East Rock	1	0.3557521	2.8109461	Street Lamp
High Street	Downtown	1	0.3592231	2.7837855	Street Lamp
Cedar Street	Hill	1	0.3605580	2.7734790	Street Lamp
Cliff Street	Prospect Hill	1	0.3634294	2.7515658	Street Lamp
Fort Hale Road	East Shore	2	0.7290797	2.7431843	Street Lamp
Burr Street	East Shore	2	0.7299805	2.7397994	Street Lamp
Kenny Drive	Quinnipiac	1	0.3701722	2.7014453	Street Lamp
Kenny Drive	Quinnipiac	1	0.3701722	2.7014453	Street Lamp
Meadow View Road	East Shore	1	0.3738438	2.6749141	Street Lamp
Howard Avenue	Hill	2	0.7518806	2.6599970	Street Lamp
Dyer Street	Beaver Hills	2	0.7525483	2.6576367	Street Lamp
Cranston Street	Quinnipiac	1	0.3765051	2.6560066	Street Lamp
Whitney Avenue	East Rock	1	0.3779844	2.6456117	Street Lamp
Prospect Street	Prospect Hill	1	0.3842830	2.6022488	Street Lamp
Prospect Street	Prospect Hill	1	0.3842830	2.6022488	Street Lamp
Rock Creek Road	Amity	1	0.3951398	2.5307501	Street Lamp
Rock Creek Road	Amity	1	0.3951398	2.5307501	Street Lamp
York Street	Downtown	1	0.4029923	2.4814372	Street Lamp

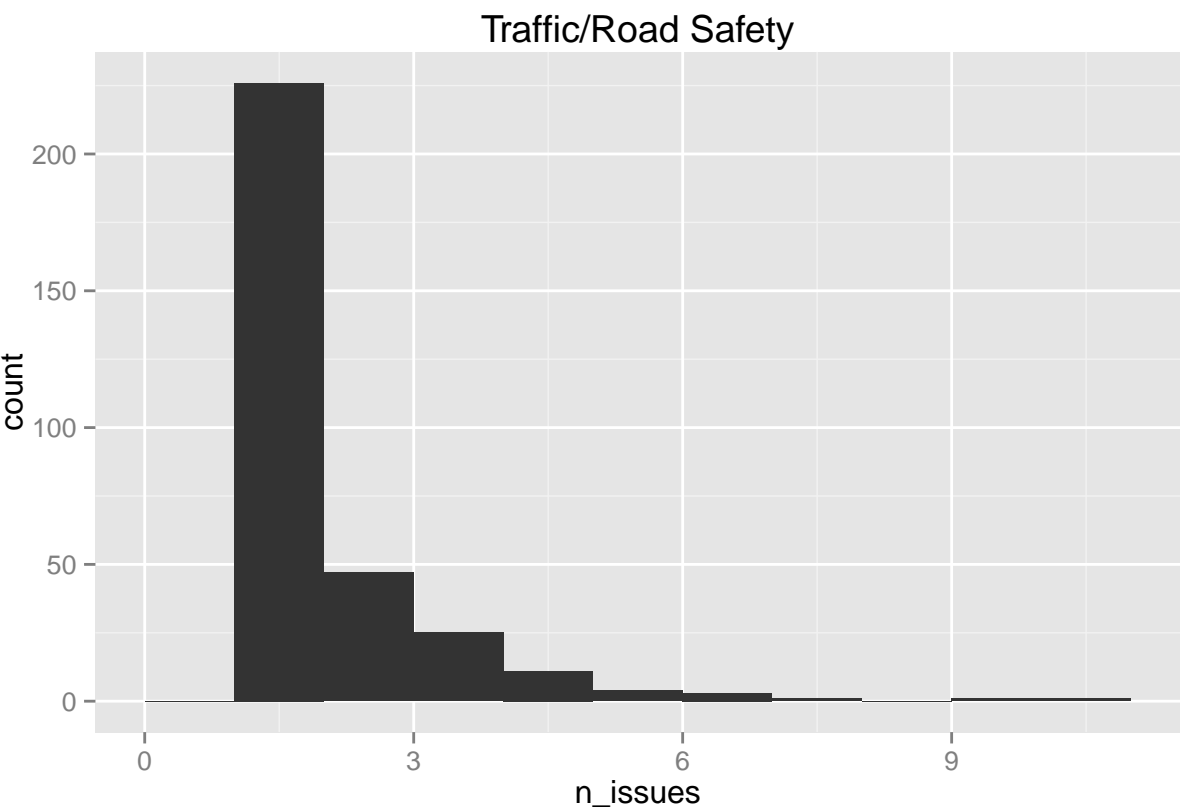
street_name	neighborhood	n_issues	street_length	issues_per_mile	request_type
Elm Street	Edgewood	2	0.8212605	2.4352810	Street Lamp
Lawncrest Road	Amity	1	0.4109376	2.4334595	Street Lamp
Townsend Terrace	East Shore	1	0.4158746	2.4045709	Street Lamp
Townsend Terrace	East Shore	1	0.4158746	2.4045709	Street Lamp
Front Street	Fair Haven	2	0.8335743	2.3993062	Street Lamp
Sachem Street	Downtown	1	0.4251019	2.3523773	Street Lamp
Ellsworth Avenue	Beaver Hills	1	0.4252091	2.3517841	Street Lamp
Forest Road	Westville	1	0.4252357	2.3516370	Street Lamp
Putnam Street	Hill	1	0.4254057	2.3506974	Street Lamp
Putnam Street	Hill	1	0.4254057	2.3506974	Street Lamp
George Street	Downtown	2	0.8539665	2.3420124	Street Lamp
College Street	Downtown	1	0.4274058	2.3396968	Street Lamp
Elm Street	Downtown	2	0.8568449	2.3341447	Street Lamp
Woodward Avenue	Annex	1	0.4303357	2.3237670	Street Lamp
Church Street	Downtown	1	0.4395389	2.2751117	Street Lamp
Crown Street	Downtown	2	0.8791276	2.2749826	Street Lamp
Lenox Street	Fair Haven Heights	1	0.4395843	2.2748765	Street Lamp
Portsea Street	Hill	1	0.4491265	2.2265440	Street Lamp
Townsend Avenue	East Shore	2	0.9019680	2.2173735	Street Lamp
Humphrey Street	Wooster Square/Mill River	1	0.4534891	2.2051244	Street Lamp
Humphrey Street	Wooster Square/Mill River	1	0.4534891	2.2051244	Street Lamp
Westwood Road	Westville	1	0.4833635	2.0688366	Street Lamp
Cleveland Road	Westville	1	0.4858063	2.0584335	Street Lamp
Wooster Street	Wooster Square/Mill River	1	0.4859004	2.0580350	Street Lamp
Cottage Street	East Rock	1	0.4867059	2.0546288	Street Lamp
Cottage Street	East Rock	1	0.4867059	2.0546288	Street Lamp
Cottage Street	East Rock	1	0.4867059	2.0546288	Street Lamp
Central Avenue	Westville	1	0.4902698	2.0396933	Street Lamp
Central Avenue	Westville	1	0.4902698	2.0396933	Street Lamp
Concord Street	East Shore	1	0.4973774	2.0105456	Street Lamp
Oliver Road	Westville	1	0.4975069	2.0100225	Street Lamp
East Rock Road	Prospect Hill	1	0.5000661	1.9997358	Street Lamp
Chapel Street	Westville	2	1.0007034	1.9985941	Street Lamp
Sea Street	Hill	1	0.5185995	1.9282704	Street Lamp
Russell Street	Fair Haven Heights	2	1.0493334	1.9059720	Street Lamp
Fountain Street	Amity	2	1.0550222	1.8956947	Street Lamp
Grafton Street	Fair Haven	1	0.5334183	1.8747013	Street Lamp
Trumbull Street	Downtown	1	0.5370371	1.8620687	Street Lamp
Humphrey Street	East Rock	1	0.5382259	1.8579560	Street Lamp
Quinnipiac Avenue	Fair Haven Heights	1	0.5547728	1.8025398	Street Lamp
Ferry Street	Fair Haven	1	0.5579110	1.7924004	Street Lamp
Brewery Street	Long Wharf	1	0.5629973	1.7762075	Street Lamp
Orange Street	Downtown	1	0.5766699	1.7340944	Street Lamp
Woodward Avenue	East Shore	1	0.5838340	1.7128157	Street Lamp
Munson Street	Dixwell	1	0.5891622	1.6973255	Street Lamp
Bishop Street	East Rock	1	0.5907038	1.6928959	Street Lamp
Judwin Avenue	Westville	1	0.5927162	1.6871480	Street Lamp
Glen Road	Beaver Hills	1	0.5973037	1.6741902	Street Lamp
Lexington Avenue	Fair Haven Heights	1	0.5997140	1.6674616	Street Lamp
Lexington Avenue	Fair Haven Heights	1	0.5997140	1.6674616	Street Lamp
Chapel Street	Edgewood	1	0.5999659	1.6667615	Street Lamp
Fountain Street	Westville	2	1.2172971	1.6429842	Street Lamp
Fountain Street	Westville	2	1.2172971	1.6429842	Street Lamp
Wall Street	Downtown	1	0.6197135	1.6136489	Street Lamp
Wall Street	Downtown	1	0.6197135	1.6136489	Street Lamp
Canner Street	East Rock	1	0.6225430	1.6063146	Street Lamp
Valley Street	Amity	1	0.6360963	1.5720890	Street Lamp
East Grand Avenue	Fair Haven Heights	1	0.6438653	1.5531198	Street Lamp
George Street	West River	1	0.6727236	1.4864947	Street Lamp
Columbus Avenue	Hill	2	1.3543179	1.4767582	Street Lamp
Edgewood Avenue	Dwight	1	0.6831305	1.4638493	Street Lamp
Quinnipiac Avenue	Quinnipiac	2	1.3831448	1.4459802	Street Lamp
West Elm Street	Westville	1	0.7095281	1.4093875	Street Lamp
Highland Street	Prospect Hill	1	0.7115617	1.4053594	Street Lamp

street_name	neighborhood	n_issues	street_length	issues_per_mile	request_type
Elm Street	Dwight	1	0.7384336	1.3542178	Street Lamp
Elm Street	Dwight	1	0.7384336	1.3542178	Street Lamp
Howard Avenue	Hill	1	0.7518806	1.3299985	Street Lamp
Orange Street	East Rock	1	0.7671879	1.3034616	Street Lamp
Orange Street	East Rock	1	0.7671879	1.3034616	Street Lamp
Chatham Street	Fair Haven	1	0.7696219	1.2993393	Street Lamp
Crescent Street	Beaver Hills	1	0.7721049	1.2951608	Street Lamp
Clifton Street	Fair Haven Heights	1	0.7734665	1.2928809	Street Lamp
Clifton Street	Fair Haven Heights	1	0.7734665	1.2928809	Street Lamp
Huntington Street	Prospect Hill	1	0.7780186	1.2853163	Street Lamp
Elm Street	Edgewood	1	0.8212605	1.2176405	Street Lamp
Front Street	Fair Haven	1	0.8335743	1.1996531	Street Lamp
George Street	Downtown	1	0.8539665	1.1710062	Street Lamp
Pine Street	Fair Haven	1	0.8963490	1.1156369	Street Lamp
Townsend Avenue	East Shore	1	0.9019680	1.1086868	Street Lamp
Edgewood Avenue	Westville	1	0.9198778	1.0871009	Street Lamp
Whalley Avenue	Amity	1	0.9397124	1.0641554	Street Lamp
Exchange Street	Fair Haven	1	0.9840836	1.0161738	Street Lamp
Chapel Street	Wooster Square/Mill River	1	1.0136879	0.9864970	Street Lamp
Chapel Street	Wooster Square/Mill River	1	1.0136879	0.9864970	Street Lamp
Willow Street	East Rock	1	1.0397909	0.9617318	Street Lamp
Willow Street	East Rock	1	1.0397909	0.9617318	Street Lamp
Russell Street	Fair Haven Heights	1	1.0493334	0.9529860	Street Lamp
Lombard Street	Fair Haven	1	1.1650639	0.8583220	Street Lamp
Long Wharf Drive	Long Wharf	1	1.2041590	0.8304551	Street Lamp
Fountain Street	Westville	1	1.2172971	0.8214921	Street Lamp
Congress Avenue	Hill	1	1.2573469	0.7953254	Street Lamp
Congress Avenue	Hill	1	1.2573469	0.7953254	Street Lamp
Quinnipiac Avenue	Quinnipiac	1	1.3831448	0.7229901	Street Lamp
Wintergreen Avenue	West Rock	1	1.3965765	0.7160367	Street Lamp
Forbes Avenue	Annex	1	1.4139329	0.7072471	Street Lamp
Edgewood Avenue	Edgewood	1	1.5831569	0.6316494	Street Lamp
Middletown Avenue	Quinnipiac	1	1.6784178	0.5957992	Street Lamp
Alston Avenue	Downtown	1	NA	NA	Street Lamp
Beverly Road	Downtown	1	NA	NA	Street Lamp
Burton Street	Hill	1	NA	NA	Street Lamp
Downing Street	Downtown	1	NA	NA	Street Lamp
Elizabeth Ann Drive	Hill	1	NA	NA	Street Lamp
Elm Street	West River	1	NA	NA	Street Lamp
Englewood Drive	Long Wharf	1	NA	NA	Street Lamp
Fowler Street	Westville	1	NA	NA	Street Lamp
Lawrence Street	Annex	1	NA	NA	Street Lamp
Lyon Street	Fair Haven	1	NA	NA	Street Lamp
Main Street	Annex	1	NA	NA	Street Lamp
Mansfield Street	Hill	3	NA	NA	Street Lamp
Sea Street	Long Wharf	1	NA	NA	Street Lamp



street_name	neighborhood	n_issues	street_length	issues_per_mile	request_type
Academy Street	Wooster Square/Mill River	1	0.0387836	25.7841162	Street Sweeping
Runo Terrace	Fair Haven Heights	1	0.0535262	18.6824482	Street Sweeping
Hudson Street	Dixwell	1	0.0710989	14.0649082	Street Sweeping
Stone Street	West Rock	1	0.0731121	13.6776206	Street Sweeping
Pleasant Street	East Rock	1	0.0862263	11.5973877	Street Sweeping
Fox Street	Fair Haven	1	0.1067534	9.3673870	Street Sweeping
Autumn Street	Prospect Hill	1	0.1244107	8.0378963	Street Sweeping
Union Street	Downtown	1	0.1261527	7.9269011	Street Sweeping
Quinnipiac Avenue	Annex	2	0.2533323	7.8947706	Street Sweeping
Pearl Street	East Rock	2	0.2708955	7.3829202	Street Sweeping
Edgehill Road	Prospect Hill	1	0.1378383	7.2548761	Street Sweeping
Hilltop Road	Amity	1	0.1426086	7.0121981	Street Sweeping
Victory Drive	Amity	1	0.1596160	6.2650344	Street Sweeping
Victory Drive	Amity	1	0.1596160	6.2650344	Street Sweeping
Stimson Road	Beaver Hills	1	0.1601223	6.2452275	Street Sweeping
East Pearl Street	Fair Haven	1	0.1705197	5.8644237	Street Sweeping
Humphrey Street	East Rock	3	0.5382259	5.5738680	Street Sweeping
Beverly Road	Amity	1	0.2312253	4.3247859	Street Sweeping
Beverly Road	Amity	1	0.2312253	4.3247859	Street Sweeping
Anita Street	Beaver Hills	1	0.2326573	4.2981668	Street Sweeping
Wooster Street	Wooster Square/Mill River	2	0.4859004	4.1160700	Street Sweeping
Concord Street	East Shore	2	0.4973774	4.0210912	Street Sweeping
Pearl Street	East Rock	1	0.2708955	3.6914601	Street Sweeping
Dixwell Avenue	Newhallville	1	0.2788937	3.5855960	Street Sweeping
Park Street	Downtown	1	0.3078484	3.2483524	Street Sweeping
Temple Street	Downtown	2	0.6225582	3.2125510	Street Sweeping
Greene Street	Wooster Square/Mill River	1	0.3138814	3.1859167	Street Sweeping
Greene Street	Wooster Square/Mill River	1	0.3138814	3.1859167	Street Sweeping
James Street	Fair Haven	1	0.3708896	2.6962204	Street Sweeping
Kimberly Avenue	Hill	1	0.3958840	2.5259922	Street Sweeping
Shelton Avenue	Newhallville	1	0.3973607	2.5166052	Street Sweeping
Lenox Street	Fair Haven Heights	1	0.4395843	2.2748765	Street Sweeping
Wooster Street	Wooster Square/Mill River	1	0.4859004	2.0580350	Street Sweeping
Cottage Street	East Rock	1	0.4867059	2.0546288	Street Sweeping
Livingston Street	East Rock	1	0.5061122	1.9758464	Street Sweeping
Cove Street	East Shore	1	0.5240122	1.9083524	Street Sweeping
Trumbull Street	Downtown	1	0.5370371	1.8620687	Street Sweeping
Trumbull Street	Downtown	1	0.5370371	1.8620687	Street Sweeping
Quinnipiac Avenue	Fair Haven Heights	1	0.5547728	1.8025398	Street Sweeping

street_name	neighborhood	n_issues	street_length	issues_per_mile	request_type
Quinnipiac Avenue	Fair Haven Heights	1	0.5547728	1.8025398	Street Sweeping
Stevenson Road	Westville	1	0.5723197	1.7472751	Street Sweeping
Valley Street	Amity	1	0.6360963	1.5720890	Street Sweeping
George Street	West River	1	0.6727236	1.4864947	Street Sweeping
West Elm Street	Westville	1	0.7095281	1.4093875	Street Sweeping
Orange Street	East Rock	1	0.7671879	1.3034616	Street Sweeping
Townsend Avenue	East Shore	1	0.9019680	1.1086868	Street Sweeping
Chapel Street	Wooster Square/Mill River	1	1.0136879	0.9864970	Street Sweeping
Chapel Street	Downtown	1	1.0692090	0.9352708	Street Sweeping



street_name	neighborhood	n_issues	street_length	issues_per_mile	request_type
Howe Street	Hill	1	0.0134419	74.3942170	Traffic/Road Safety
West Prospect Street	Westville	1	0.0178005	56.1782999	Traffic/Road Safety
Lincoln Street	East Rock	2	0.0429930	46.5191950	Traffic/Road Safety
Derby Avenue	Edgewood	1	0.0225991	44.2496433	Traffic/Road Safety
Miller Street	West River	1	0.0258352	38.7068580	Traffic/Road Safety
Dayton Street	Amity	1	0.0301614	33.1549230	Traffic/Road Safety
Legion Avenue	Hill	1	0.0332885	30.0404188	Traffic/Road Safety
Tower Parkway	Dixwell	1	0.0360996	27.7011072	Traffic/Road Safety
Olive Street	Downtown	5	0.1956954	25.5499104	Traffic/Road Safety
Meadow Street	Hill	1	0.0400469	24.9707306	Traffic/Road Safety
Brown Street	Wooster Square/Mill River	1	0.0407280	24.5531501	Traffic/Road Safety
Pearl Street	Downtown	1	0.0473597	21.1149878	Traffic/Road Safety
Court Street	Wooster Square/Mill River	2	0.0963123	20.7657852	Traffic/Road Safety
Hillhouse Avenue	Downtown	3	0.1525345	19.6676812	Traffic/Road Safety
South Orange Street	Downtown	1	0.0510275	19.5972928	Traffic/Road Safety
Park Street	Hill	2	0.1057916	18.9050863	Traffic/Road Safety
Garden Street	Dwight	1	0.0539010	18.5525285	Traffic/Road Safety
Howe Street	Downtown	1	0.0571212	17.5066464	Traffic/Road Safety
Eld Street	Downtown	3	0.1776704	16.8852010	Traffic/Road Safety
Russell Street	Annex	1	0.0595369	16.7962961	Traffic/Road Safety
Onyx Street	Beaver Hills	1	0.0599089	16.6920041	Traffic/Road Safety
Church Street	Downtown	7	0.4395389	15.9257817	Traffic/Road Safety
Barnett Street	Westville	2	0.1385054	14.4398694	Traffic/Road Safety
King Place	Hill	1	0.0695949	14.3688782	Traffic/Road Safety
Blake Street	Westville	2	0.1393396	14.3534166	Traffic/Road Safety
Stevens Street	Hill	2	0.1393639	14.3509191	Traffic/Road Safety

street_name	neighborhood	n_issues	street_length	issues_per_mile	request_type
Hyde Street	East Shore	2	0.1399378	14.2920687	Traffic/Road Safety
West Hills Road	West Rock	1	0.0702095	14.2430814	Traffic/Road Safety
Ellsworth Avenue	West River	1	0.0715905	13.9683271	Traffic/Road Safety
Maplewood Road	Westville	1	0.0734031	13.6233993	Traffic/Road Safety
Hillhouse Avenue	Downtown	2	0.1525345	13.1117875	Traffic/Road Safety
Birch Drive	Westville	1	0.0767624	13.0272081	Traffic/Road Safety
Roosevelt Street	Quinnipiac	1	0.0770411	12.9800930	Traffic/Road Safety
Platt Street	Dwight	1	0.0771797	12.9567812	Traffic/Road Safety
Perkins Street	Fair Haven	1	0.0789482	12.6665357	Traffic/Road Safety
Lincoln Street	Downtown	2	0.1644848	12.1591757	Traffic/Road Safety
Bright Street	Fair Haven	1	0.0828362	12.0720112	Traffic/Road Safety
Clarendon Street	East Shore	1	0.0830785	12.0368131	Traffic/Road Safety
Elm Street	Downtown	10	0.8568449	11.6707234	Traffic/Road Safety
Pine Rock Avenue	West Rock	1	0.0881221	11.3478929	Traffic/Road Safety
Pearl Street	East Rock	3	0.2708955	11.0743804	Traffic/Road Safety
Greenwood Street	West River	1	0.0912420	10.9598641	Traffic/Road Safety
Whitney Avenue	East Rock	4	0.3779844	10.5824467	Traffic/Road Safety
Porter Street	West River	1	0.0951061	10.5145694	Traffic/Road Safety
College Street	Hill	1	0.0974500	10.2616725	Traffic/Road Safety
College Street	Hill	1	0.0974500	10.2616725	Traffic/Road Safety
Bishop Street	East Rock	6	0.5907038	10.1573756	Traffic/Road Safety
Lexington Avenue	Fair Haven Heights	6	0.5997140	10.0047697	Traffic/Road Safety
Lock Street	Dixwell	1	0.1011091	9.8903094	Traffic/Road Safety
Alden Street	East Shore	1	0.1047700	9.5447132	Traffic/Road Safety
Maltby Street	Fair Haven	1	0.1048278	9.5394563	Traffic/Road Safety
Park Street	Hill	1	0.1057916	9.4525432	Traffic/Road Safety
College Street	Downtown	4	0.4274058	9.3587873	Traffic/Road Safety
Mansfield Street	Dixwell	1	0.1081169	9.2492464	Traffic/Road Safety
Eden Street	East Shore	1	0.1097586	9.1109011	Traffic/Road Safety
Quinnipiac Avenue	Fair Haven Heights	5	0.5547728	9.0126991	Traffic/Road Safety
Rosewood Avenue	Fair Haven Heights	1	0.1120488	8.9246829	Traffic/Road Safety
York Street	Hill	1	0.1138096	8.7866085	Traffic/Road Safety
Sherland Avenue	Fair Haven Heights	1	0.1156844	8.6442065	Traffic/Road Safety
Button Street	Hill	1	0.1170219	8.5454090	Traffic/Road Safety
Huntington Avenue	Annex	1	0.1180665	8.4698003	Traffic/Road Safety
Cold Spring Street	East Rock	3	0.3557521	8.4328382	Traffic/Road Safety
Chapel Street	Downtown	9	1.0692090	8.4174375	Traffic/Road Safety
Lexington Avenue	Fair Haven Heights	5	0.5997140	8.3373081	Traffic/Road Safety
Ashmun Street	Dixwell	2	0.2479984	8.0645683	Traffic/Road Safety
Autumn Street	Prospect Hill	1	0.1244107	8.0378963	Traffic/Road Safety
Clark Street	East Rock	2	0.2535524	7.8879151	Traffic/Road Safety
Farren Avenue	Annex	1	0.1280419	7.8099446	Traffic/Road Safety
Vista Terrace	Westville	1	0.1280661	7.8084654	Traffic/Road Safety
Kensington Street	Dwight	1	0.1297747	7.7056615	Traffic/Road Safety
Hard Street	West Rock	1	0.1307072	7.6506898	Traffic/Road Safety
Trumbull Street	Downtown	4	0.5370371	7.4482750	Traffic/Road Safety
York Street	Downtown	3	0.4029923	7.4443117	Traffic/Road Safety
Elizabeth Ann Drive	East Shore	1	0.1353908	7.3860253	Traffic/Road Safety
Pearl Street	East Rock	2	0.2708955	7.3829202	Traffic/Road Safety
1st Avenue	Fair Haven Heights	1	0.1381223	7.2399590	Traffic/Road Safety
Barnett Street	Westville	1	0.1385054	7.2199347	Traffic/Road Safety
Quinnipiac Avenue	Fair Haven Heights	4	0.5547728	7.2101593	Traffic/Road Safety
Blake Street	Westville	1	0.1393396	7.1767083	Traffic/Road Safety
Clinton Avenue	Fair Haven	2	0.2820954	7.0897989	Traffic/Road Safety
Ley Street	East Shore	2	0.2839210	7.0442134	Traffic/Road Safety
College Street	Downtown	3	0.4274058	7.0190904	Traffic/Road Safety
Anderson Street	East Rock	1	0.1429500	6.9954519	Traffic/Road Safety
Winthrop Avenue	West River	1	0.1448926	6.9016652	Traffic/Road Safety
Hillhouse Avenue	Downtown	1	0.1525345	6.5558937	Traffic/Road Safety
Temple Street	Downtown	4	0.6225582	6.4251020	Traffic/Road Safety
Fountain Terrace	Westville	1	0.1580052	6.3289069	Traffic/Road Safety
Victory Drive	Amity	1	0.1596160	6.2650344	Traffic/Road Safety
Tilton Street	Dixwell	1	0.1608027	6.2187994	Traffic/Road Safety
Tilton Street	Dixwell	1	0.1608027	6.2187994	Traffic/Road Safety

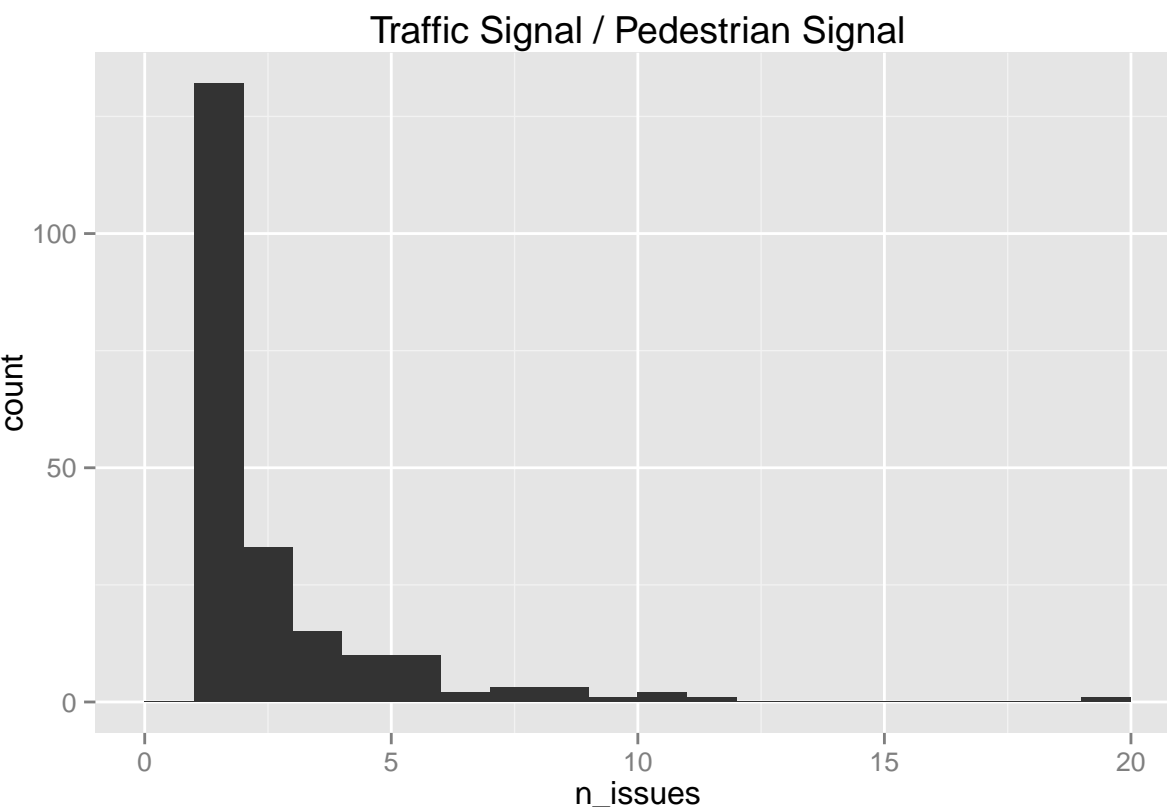
street_name	neighborhood	n_issues	street_length	issues_per_mile	request_type
Wooster Street	Wooster Square/Mill River	3	0.4859004	6.1741049	Traffic/Road Safety
Wooster Street	Wooster Square/Mill River	3	0.4859004	6.1741049	Traffic/Road Safety
State Street	Downtown	4	0.6486321	6.1668241	Traffic/Road Safety
Central Avenue	Westville	3	0.4902698	6.1190799	Traffic/Road Safety
Lincoln Street	Downtown	1	0.1644848	6.0795878	Traffic/Road Safety
Lincoln Street	Downtown	1	0.1644848	6.0795878	Traffic/Road Safety
Dwight Street	Dwight	2	0.3353290	5.9642919	Traffic/Road Safety
Roydon Road	Beaver Hills	1	0.1686189	5.9305326	Traffic/Road Safety
Downing Street	Fair Haven	1	0.1697196	5.8920722	Traffic/Road Safety
Whitney Avenue	Downtown	1	0.1703607	5.8698968	Traffic/Road Safety
Whitney Avenue	Downtown	1	0.1703607	5.8698968	Traffic/Road Safety
Whitney Avenue	Downtown	1	0.1703607	5.8698968	Traffic/Road Safety
Florence Avenue	East Shore	1	0.1747578	5.7222037	Traffic/Road Safety
Eld Street	Downtown	1	0.1776704	5.6284003	Traffic/Road Safety
Chapel Street	Downtown	6	1.0692090	5.6116250	Traffic/Road Safety
Trumbull Street	Downtown	3	0.5370371	5.5862062	Traffic/Road Safety
Waterfront Street	Annex	1	0.1805362	5.5390555	Traffic/Road Safety
Eastern Street	Fair Haven Heights	2	0.3622149	5.5215844	Traffic/Road Safety
Wright Avenue	Amity	1	0.1820279	5.4936635	Traffic/Road Safety
Lyon Street	Wooster Square/Mill River	1	0.1832697	5.4564386	Traffic/Road Safety
Whalley Avenue	Westville	3	0.5515371	5.4393437	Traffic/Road Safety
Winthrop Avenue	Edgewood	1	0.1845038	5.4199419	Traffic/Road Safety
Quinnipiac Avenue	Fair Haven Heights	3	0.5547728	5.4076194	Traffic/Road Safety
Jewell Street	Beaver Hills	1	0.1851202	5.4018951	Traffic/Road Safety
Whitney Avenue	East Rock	2	0.3779844	5.2912233	Traffic/Road Safety
Webster Street	Dixwell	3	0.5700412	5.2627776	Traffic/Road Safety
Orange Street	East Rock	4	0.7671879	5.2138466	Traffic/Road Safety
Prospect Street	Prospect Hill	2	0.3842830	5.2044976	Traffic/Road Safety
Mechanic Street	East Rock	1	0.1973588	5.0669135	Traffic/Road Safety
Mechanic Street	East Rock	1	0.1973588	5.0669135	Traffic/Road Safety
Lexington Avenue	Fair Haven Heights	3	0.5997140	5.0023848	Traffic/Road Safety
Chapel Street	West River	1	0.2004394	4.9890383	Traffic/Road Safety
Chapel Street	West River	1	0.2004394	4.9890383	Traffic/Road Safety
Chapel Street	West River	1	0.2004394	4.9890383	Traffic/Road Safety
Hobart Street	Edgewood	1	0.2008622	4.9785388	Traffic/Road Safety
York Street	Downtown	2	0.4029923	4.9628745	Traffic/Road Safety
Hallock Street	Hill	1	0.2060594	4.8529698	Traffic/Road Safety
Temple Street	Downtown	3	0.6225582	4.8188265	Traffic/Road Safety
Winchester Avenue	Dixwell	1	0.2075273	4.8186422	Traffic/Road Safety
Winchester Avenue	Dixwell	1	0.2075273	4.8186422	Traffic/Road Safety
Forest Road	Westville	2	0.4252357	4.7032739	Traffic/Road Safety
Putnam Street	Hill	2	0.4254057	4.7013949	Traffic/Road Safety
College Street	Downtown	2	0.4274058	4.6793936	Traffic/Road Safety
Elm Street	Downtown	4	0.8568449	4.6682894	Traffic/Road Safety
Greenwich Avenue	Hill	1	0.2219064	4.5064055	Traffic/Road Safety
Greenwich Avenue	Hill	1	0.2219064	4.5064055	Traffic/Road Safety
Beverly Road	Amity	1	0.2312253	4.3247859	Traffic/Road Safety
Norton Street	Edgewood	1	0.2352372	4.2510284	Traffic/Road Safety
Norton Street	Edgewood	1	0.2352372	4.2510284	Traffic/Road Safety
Prospect Street	Downtown	1	0.2393937	4.1772192	Traffic/Road Safety
Hervey Street	East Shore	1	0.2409162	4.1508205	Traffic/Road Safety
Atwater Street	Fair Haven	1	0.2431367	4.1129127	Traffic/Road Safety
Mansfield Street	Prospect Hill	1	0.2473215	4.0433198	Traffic/Road Safety
Mansfield Street	Prospect Hill	1	0.2473215	4.0433198	Traffic/Road Safety
Concord Street	East Shore	2	0.4973774	4.0210912	Traffic/Road Safety
Chapel Street	Westville	4	1.0007034	3.9971883	Traffic/Road Safety
Frederick Street	Amity	1	0.2507044	3.9887614	Traffic/Road Safety
Frederick Street	Amity	1	0.2507044	3.9887614	Traffic/Road Safety
Livingston Street	East Rock	2	0.5061122	3.9516929	Traffic/Road Safety
Parker Place	East Shore	1	0.2534893	3.9449391	Traffic/Road Safety
Fair Street	Downtown	1	0.2555148	3.9136674	Traffic/Road Safety
Orange Street	East Rock	3	0.7671879	3.9103849	Traffic/Road Safety
Orange Street	East Rock	3	0.7671879	3.9103849	Traffic/Road Safety
Newhall Street	Newhallville	1	0.2573993	3.8850143	Traffic/Road Safety

street_name	neighborhood	n_issues	street_length	issues_per_mile	request_type
Newhall Street	Newhallville	1	0.2573993	3.8850143	Traffic/Road Safety
Audubon Street	Downtown	1	0.2578558	3.8781371	Traffic/Road Safety
Willow Street	East Rock	4	1.0397909	3.8469273	Traffic/Road Safety
Truman Street	Hill	1	0.2601054	3.8445949	Traffic/Road Safety
Saint Ronan Street	Prospect Hill	1	0.2629210	3.8034246	Traffic/Road Safety
Admiral Street	Dixwell	1	0.2637342	3.7916967	Traffic/Road Safety
Blake Street	Beaver Hills	1	0.2650407	3.7730052	Traffic/Road Safety
Blake Street	Beaver Hills	1	0.2650407	3.7730052	Traffic/Road Safety
Morse Place	East Shore	1	0.2678499	3.7334339	Traffic/Road Safety
West Park Avenue	Edgewood	1	0.2679796	3.7316277	Traffic/Road Safety
West Park Avenue	Edgewood	1	0.2679796	3.7316277	Traffic/Road Safety
Trumbull Street	Downtown	2	0.5370371	3.7241375	Traffic/Road Safety
Humphrey Street	East Rock	2	0.5382259	3.7159120	Traffic/Road Safety
Yale Avenue	Westville	2	0.5402933	3.7016929	Traffic/Road Safety
Kohary Drive	Westville	1	0.2739793	3.6499103	Traffic/Road Safety
Front Street	Fair Haven	3	0.8335743	3.5989593	Traffic/Road Safety
Howe Street	Dwight	1	0.2791614	3.5821570	Traffic/Road Safety
Orange Street	Downtown	2	0.5766699	3.4681888	Traffic/Road Safety
Whalley Avenue	Edgewood	2	0.5833796	3.4282994	Traffic/Road Safety
Crown Street	Downtown	3	0.8791276	3.4124739	Traffic/Road Safety
Crown Street	Downtown	3	0.8791276	3.4124739	Traffic/Road Safety
Long Wharf Drive	Long Wharf	4	1.2041590	3.3218205	Traffic/Road Safety
Lighthouse Road	East Shore	2	0.6076743	3.2912366	Traffic/Road Safety
Wall Street	Downtown	2	0.6197135	3.2272978	Traffic/Road Safety
Pond Lily Avenue	Amity	1	0.3099553	3.2262714	Traffic/Road Safety
East Street	Wooster Square/Mill River	1	0.3109830	3.2156098	Traffic/Road Safety
Whalley Avenue	Amity	3	0.9397124	3.1924662	Traffic/Road Safety
Grove Street	Downtown	2	0.6299576	3.1748169	Traffic/Road Safety
State Street	East Rock	1	0.3186086	3.1386470	Traffic/Road Safety
Poplar Street	Fair Haven	1	0.3208611	3.1166137	Traffic/Road Safety
East Grand Avenue	Fair Haven Heights	2	0.6438653	3.1062395	Traffic/Road Safety
Edwards Street	East Rock	2	0.6522110	3.0664921	Traffic/Road Safety
Townsend Avenue	Annex	1	0.3407540	2.9346680	Traffic/Road Safety
Townsend Avenue	Annex	1	0.3407540	2.9346680	Traffic/Road Safety
Edgewood Avenue	Dwight	2	0.6831305	2.9276985	Traffic/Road Safety
Mitchell Drive	East Rock	1	0.3423740	2.9207828	Traffic/Road Safety
Mitchell Drive	East Rock	1	0.3423740	2.9207828	Traffic/Road Safety
Judson Avenue	West River	1	0.3439035	2.9077920	Traffic/Road Safety
Bailey Street	Fair Haven	1	0.3439334	2.9075393	Traffic/Road Safety
Willow Street	East Rock	3	1.0397909	2.8851955	Traffic/Road Safety
Court Street	Downtown	1	0.3482619	2.8714022	Traffic/Road Safety
Nicoll Street	East Rock	1	0.3493867	2.8621585	Traffic/Road Safety
Blake Street	West Rock	1	0.3511233	2.8480028	Traffic/Road Safety
State Street	Wooster Square/Mill River	1	0.3524380	2.8373787	Traffic/Road Safety
Highland Street	Prospect Hill	2	0.7115617	2.8107188	Traffic/Road Safety
High Street	Downtown	1	0.3592231	2.7837855	Traffic/Road Safety
Bristol Street	Dixwell	1	0.3610569	2.7696463	Traffic/Road Safety
Girard Avenue	East Shore	1	0.3667646	2.7265442	Traffic/Road Safety
Kenny Drive	Quinnipiac	1	0.3701722	2.7014453	Traffic/Road Safety
Foxon Hill Road	Quinnipiac	1	0.3707466	2.6972601	Traffic/Road Safety
James Street	Fair Haven	1	0.3708896	2.6962204	Traffic/Road Safety
Meadow View Road	East Shore	1	0.3738438	2.6749141	Traffic/Road Safety
Whitney Avenue	East Rock	1	0.3779844	2.6456117	Traffic/Road Safety
Blatchley Avenue	Fair Haven	1	0.3811083	2.6239262	Traffic/Road Safety
Burwell Street	Annex	1	0.3840501	2.6038271	Traffic/Road Safety
Prospect Street	Prospect Hill	1	0.3842830	2.6022488	Traffic/Road Safety
Crescent Street	Beaver Hills	2	0.7721049	2.5903215	Traffic/Road Safety
Clifton Street	Fair Haven Heights	2	0.7734665	2.5857618	Traffic/Road Safety
Rock Creek Road	Amity	1	0.3951398	2.5307501	Traffic/Road Safety
Kimberly Avenue	Hill	1	0.3958840	2.5259922	Traffic/Road Safety
Ray Road	Westville	1	0.4009101	2.4943248	Traffic/Road Safety
West Rock Avenue	Westville	1	0.4035379	2.4780820	Traffic/Road Safety
West Rock Avenue	Westville	1	0.4035379	2.4780820	Traffic/Road Safety
Alden Avenue	Westville	1	0.4243344	2.3566321	Traffic/Road Safety



street_name	neighborhood	n_issues	street_length	issues_per_mile	request_type
Alden Avenue	Westville	1	0.4243344	2.3566321	Traffic/Road Safety
Sachem Street	Downtown	1	0.4251019	2.3523773	Traffic/Road Safety
Forest Road	Westville	1	0.4252357	2.3516370	Traffic/Road Safety
State Street	Fair Haven	1	0.4260978	2.3468792	Traffic/Road Safety
George Street	Downtown	2	0.8539665	2.3420124	Traffic/Road Safety
Woodward Avenue	Annex	1	0.4303357	2.3237670	Traffic/Road Safety
Church Street	Downtown	1	0.4395389	2.2751117	Traffic/Road Safety
Church Street	Downtown	1	0.4395389	2.2751117	Traffic/Road Safety
Lenox Street	Fair Haven Heights	1	0.4395843	2.2748765	Traffic/Road Safety
Grand Avenue	Fair Haven	3	1.3560422	2.2123205	Traffic/Road Safety
Whalley Avenue	Beaver Hills	1	0.4593522	2.1769790	Traffic/Road Safety
Forbes Avenue	Annex	3	1.4139329	2.1217414	Traffic/Road Safety
Cleveland Road	Westville	1	0.4858063	2.0584335	Traffic/Road Safety
Wooster Street	Wooster Square/Mill River	1	0.4859004	2.0580350	Traffic/Road Safety
Concord Street	East Shore	1	0.4973774	2.0105456	Traffic/Road Safety
Chapel Street	Westville	2	1.0007034	1.9985941	Traffic/Road Safety
Livingston Street	East Rock	1	0.5061122	1.9758464	Traffic/Road Safety
Linden Street	East Rock	1	0.5086579	1.9659581	Traffic/Road Safety
Willow Street	East Rock	2	1.0397909	1.9234636	Traffic/Road Safety
Cove Street		1	0.5240122	1.9083524	Traffic/Road Safety
Willard Street	Westville	1	0.5263154	1.9000014	Traffic/Road Safety
Willard Street	Westville	1	0.5263154	1.9000014	Traffic/Road Safety
Fountain Street	Amity	2	1.0550222	1.8956947	Traffic/Road Safety
Fountain Street	Amity	2	1.0550222	1.8956947	Traffic/Road Safety
Chapel Street	Downtown	2	1.0692090	1.8705417	Traffic/Road Safety
Humphrey Street	East Rock	1	0.5382259	1.8579560	Traffic/Road Safety
Yale Avenue	Westville	1	0.5402933	1.8508465	Traffic/Road Safety
Whalley Avenue	Westville	1	0.5515371	1.8131146	Traffic/Road Safety
Ferry Street	Fair Haven	1	0.5579110	1.7924004	Traffic/Road Safety
Chapel Street	Dwight	1	0.5592869	1.7879911	Traffic/Road Safety
Webster Street	Dixwell	1	0.5700412	1.7542592	Traffic/Road Safety
Stevenson Road	Westville	1	0.5723197	1.7472751	Traffic/Road Safety
Orange Street	Downtown	1	0.5766699	1.7340944	Traffic/Road Safety
Whalley Avenue	Edgewood	1	0.5833796	1.7141497	Traffic/Road Safety
Whalley Avenue	Edgewood	1	0.5833796	1.7141497	Traffic/Road Safety
Woodward Avenue	East Shore	1	0.5838340	1.7128157	Traffic/Road Safety
Munson Street	Dixwell	1	0.5891622	1.6973255	Traffic/Road Safety
Munson Street	Dixwell	1	0.5891622	1.6973255	Traffic/Road Safety
Bishop Street	East Rock	1	0.5907038	1.6928959	Traffic/Road Safety
Bishop Street	East Rock	1	0.5907038	1.6928959	Traffic/Road Safety
Judwin Avenue	Westville	1	0.5927162	1.6871480	Traffic/Road Safety
Glen Road	Beaver Hills	1	0.5973037	1.6741902	Traffic/Road Safety
Long Wharf Drive	Long Wharf	2	1.2041590	1.6609102	Traffic/Road Safety
Lighthouse Road	East Shore	1	0.6076743	1.6456183	Traffic/Road Safety
Fountain Street	Westville	2	1.2172971	1.6429842	Traffic/Road Safety
Canner Street	East Rock	1	0.6225430	1.6063146	Traffic/Road Safety
Goffe Terrace	Beaver Hills	1	0.6295469	1.5884439	Traffic/Road Safety
Grove Street	Downtown	1	0.6299576	1.5874084	Traffic/Road Safety
Valley Street	Amity	1	0.6360963	1.5720890	Traffic/Road Safety
Whalley Avenue	Dwight	1	0.6390170	1.5649037	Traffic/Road Safety
State Street	Downtown	1	0.6486321	1.5417060	Traffic/Road Safety
Edwards Street	East Rock	1	0.6522110	1.5332461	Traffic/Road Safety
George Street	West River	1	0.6727236	1.4864947	Traffic/Road Safety
George Street	West River	1	0.6727236	1.4864947	Traffic/Road Safety
Wolcott Street	Fair Haven	1	0.6762547	1.4787329	Traffic/Road Safety
Edgewood Avenue	Dwight	1	0.6831305	1.4638493	Traffic/Road Safety
Edgewood Avenue	Dwight	1	0.6831305	1.4638493	Traffic/Road Safety
Derby Avenue	West River	1	0.7036537	1.4211537	Traffic/Road Safety
Derby Avenue	West River	1	0.7036537	1.4211537	Traffic/Road Safety
South Frontage Road	Hill	1	0.7092947	1.4098511	Traffic/Road Safety
Goffe Street	Dixwell	1	0.7134917	1.4015580	Traffic/Road Safety
Conrad Drive	Westville	1	0.7235530	1.3820688	Traffic/Road Safety
Fort Hale Road	East Shore	1	0.7290797	1.3715921	Traffic/Road Safety
Elm Street	Dwight	1	0.7384336	1.3542178	Traffic/Road Safety

street_name	neighborhood	n_issues	street_length	issues_per_mile	request_type
Elm Street	Dwight	1	0.7384336	1.3542178	Traffic/Road Safety
Howard Avenue	Hill	1	0.7518806	1.3299985	Traffic/Road Safety
Howard Avenue	Hill	1	0.7518806	1.3299985	Traffic/Road Safety
Crescent Street	Beaver Hills	1	0.7721049	1.2951608	Traffic/Road Safety
Grand Avenue	Wooster Square/Mill River	1	0.7896551	1.2663756	Traffic/Road Safety
Edgewood Avenue	Edgewood	2	1.5831569	1.2632987	Traffic/Road Safety
Front Street	Fair Haven	1	0.8335743	1.1996531	Traffic/Road Safety
Front Street	Fair Haven	1	0.8335743	1.1996531	Traffic/Road Safety
George Street	Downtown	1	0.8539665	1.1710062	Traffic/Road Safety
Fairfield Street	Amity	1	0.8798249	1.1365898	Traffic/Road Safety
Chapel Street	Fair Haven	1	0.8931023	1.1196926	Traffic/Road Safety
Pine Street	Fair Haven	1	0.8963490	1.1156369	Traffic/Road Safety
Pine Street	Fair Haven	1	0.8963490	1.1156369	Traffic/Road Safety
Townsend Avenue	East Shore	1	0.9019680	1.1086868	Traffic/Road Safety
Edgewood Avenue	Westville	1	0.9198778	1.0871009	Traffic/Road Safety
Chapel Street	Wooster Square/Mill River	1	1.0136879	0.9864970	Traffic/Road Safety
Chapel Street	Wooster Square/Mill River	1	1.0136879	0.9864970	Traffic/Road Safety
Russell Street	Fair Haven Heights	1	1.0493334	0.9529860	Traffic/Road Safety
Peck Street	Fair Haven	1	1.0892966	0.9180236	Traffic/Road Safety
Long Wharf Drive	Long Wharf	1	1.2041590	0.8304551	Traffic/Road Safety
Fountain Street	Westville	1	1.2172971	0.8214921	Traffic/Road Safety
Fountain Street	Westville	1	1.2172971	0.8214921	Traffic/Road Safety
Grand Avenue	Fair Haven	1	1.3560422	0.7374402	Traffic/Road Safety
Grand Avenue	Fair Haven	1	1.3560422	0.7374402	Traffic/Road Safety
Forbes Avenue	Annex	1	1.4139329	0.7072471	Traffic/Road Safety
Middletown Avenue	Quinnipiac	1	1.6784178	0.5957992	Traffic/Road Safety
Middletown Avenue	Quinnipiac	1	1.6784178	0.5957992	Traffic/Road Safety
Chapel Street		1	NA	NA	Traffic/Road Safety
Elm Street	Wooster Square/Mill River	1	NA	NA	Traffic/Road Safety
Forbes Avenue		1	NA	NA	Traffic/Road Safety
Fountain Street	Downtown	1	NA	NA	Traffic/Road Safety
Goffe Street	Beaver Hills	3	NA	NA	Traffic/Road Safety
Main Street	Annex	1	NA	NA	Traffic/Road Safety
Main Street	Annex	5	NA	NA	Traffic/Road Safety
State Street		1	NA	NA	Traffic/Road Safety
Union Avenue	Downtown	1	NA	NA	Traffic/Road Safety
Union Street	Long Wharf	1	NA	NA	Traffic/Road Safety

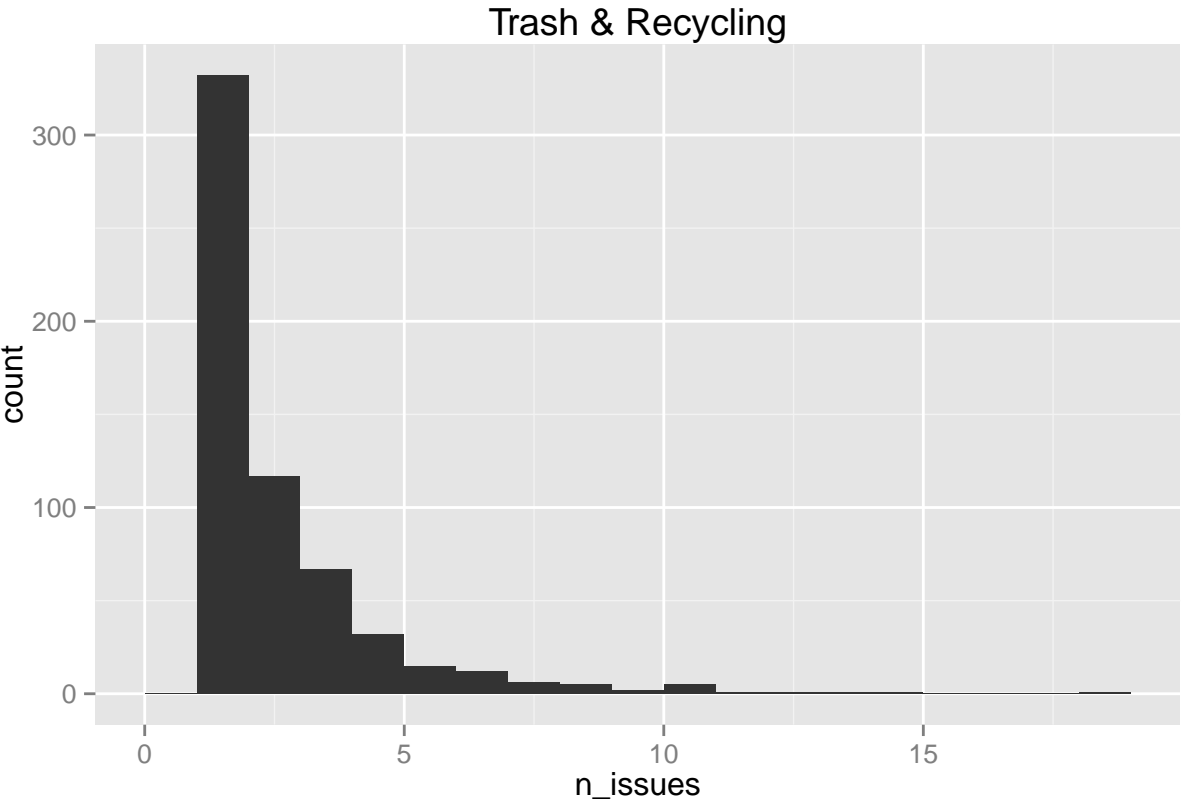


street_name	neighborhood	n_issues	street_length	issues_per_mile	request_type
5th Street	Long Wharf	1	0.0023463	426.2069303	Traffic Signal / Pedestrian Signal
Willow Street	Prospect Hill	1	0.0035611	280.8134578	Traffic Signal / Pedestrian Signal
Shelton Avenue	Dixwell	1	0.0074493	134.2413902	Traffic Signal / Pedestrian Signal
East Grand Avenue	Quinnipiac	1	0.0076975	129.9126074	Traffic Signal / Pedestrian Signal
Olive Street	Wooster Square/Mill River	2	0.0236420	84.5953489	Traffic Signal / Pedestrian Signal
Dixwell Avenue	Downtown	1	0.0170455	58.6664706	Traffic Signal / Pedestrian Signal
Harrison Street	Westville	5	0.0920679	54.3077659	Traffic Signal / Pedestrian Signal
Church Street	Hill	1	0.0185821	53.8151346	Traffic Signal / Pedestrian Signal
Church Street	Hill	1	0.0185821	53.8151346	Traffic Signal / Pedestrian Signal
Church Street	Hill	1	0.0185821	53.8151346	Traffic Signal / Pedestrian Signal
James Street	Wooster Square/Mill River	1	0.0243232	41.1129753	Traffic Signal / Pedestrian Signal
York Street	Hill	4	0.1138096	35.1464339	Traffic Signal / Pedestrian Signal
Dayton Street	Amity	1	0.0301614	33.1549230	Traffic Signal / Pedestrian Signal
Dayton Street	Amity	1	0.0301614	33.1549230	Traffic Signal / Pedestrian Signal
Legion Avenue	Dwight	1	0.0315896	31.6559525	Traffic Signal / Pedestrian Signal
College Street	Hill	3	0.0974500	30.7850174	Traffic Signal / Pedestrian Signal
Whitney Avenue	Downtown	5	0.1703607	29.3494840	Traffic Signal / Pedestrian Signal
State Street	Downtown	19	0.6486321	29.2924143	Traffic Signal / Pedestrian Signal
Lowin Avenue	Westville	2	0.0683579	29.2577721	Traffic Signal / Pedestrian Signal
Park Street	Hill	3	0.1057916	28.3576295	Traffic Signal / Pedestrian Signal
South Street	Hill	1	0.0354110	28.2398480	Traffic Signal / Pedestrian Signal
Whitney Avenue	East Rock	8	0.3779844	21.1648934	Traffic Signal / Pedestrian Signal
Prospect Street	Downtown	5	0.2393937	20.8860958	Traffic Signal / Pedestrian Signal
Edwards Street	Prospect Hill	5	0.2442891	20.4675508	Traffic Signal / Pedestrian Signal
Olive Street	Downtown	4	0.1956954	20.4399283	Traffic Signal / Pedestrian Signal
South Orange Street	Downtown	1	0.0510275	19.5972928	Traffic Signal / Pedestrian Signal
Jefferson Street	Wooster Square/Mill River	1	0.0527551	18.9555283	Traffic Signal / Pedestrian Signal
Ferry Street	East Rock	1	0.0540303	18.5081283	Traffic Signal / Pedestrian Signal
Ferry Street	East Rock	1	0.0540303	18.5081283	Traffic Signal / Pedestrian Signal
York Street	Downtown	7	0.4029923	17.3700607	Traffic Signal / Pedestrian Signal
Orange Street	Downtown	10	0.5766699	17.3409440	Traffic Signal / Pedestrian Signal
Chestnut Street	Wooster Square/Mill River	1	0.0645434	15.4934467	Traffic Signal / Pedestrian Signal
Temple Street	Downtown	9	0.6225582	14.4564794	Traffic Signal / Pedestrian Signal
Orange Street	East Rock	11	0.7671879	14.3380781	Traffic Signal / Pedestrian Signal
Howe Street	Dwight	4	0.2791614	14.3286280	Traffic Signal / Pedestrian Signal
Ellsworth Avenue	West River	1	0.0715905	13.9683271	Traffic Signal / Pedestrian Signal
Winthrop Avenue	West River	2	0.1448926	13.8033304	Traffic Signal / Pedestrian Signal
Strong Street	Amity	1	0.0743265	13.4541506	Traffic Signal / Pedestrian Signal
East Street	Long Wharf	1	0.0746010	13.4046496	Traffic Signal / Pedestrian Signal
Yale Avenue	Westville	7	0.5402933	12.9559253	Traffic Signal / Pedestrian Signal
State Street	East Rock	4	0.3186086	12.5545882	Traffic Signal / Pedestrian Signal
Whitney Avenue	Downtown	2	0.1703607	11.7397936	Traffic Signal / Pedestrian Signal
Harrison Street	Westville	1	0.0920679	10.8615532	Traffic Signal / Pedestrian Signal
Hine Place	East Rock	1	0.0946126	10.5694141	Traffic Signal / Pedestrian Signal
College Street	Hill	1	0.0974500	10.2616725	Traffic Signal / Pedestrian Signal
Olive Street	Downtown	2	0.1956954	10.2199641	Traffic Signal / Pedestrian Signal
Chapel Street	West River	2	0.2004394	9.9780766	Traffic Signal / Pedestrian Signal
Park Street	Hill	1	0.1057916	9.4525432	Traffic Signal / Pedestrian Signal
College Street	Downtown	4	0.4274058	9.3587873	Traffic Signal / Pedestrian Signal
Chapel Street	Downtown	10	1.0692090	9.3527083	Traffic Signal / Pedestrian Signal
Elm Street	Downtown	8	0.8568449	9.3365787	Traffic Signal / Pedestrian Signal
Humphrey Street	East Rock	5	0.5382259	9.2897800	Traffic Signal / Pedestrian Signal
Mansfield Street	Dixwell	1	0.1081169	9.2492464	Traffic Signal / Pedestrian Signal
Church Street	Downtown	4	0.4395389	9.1004467	Traffic Signal / Pedestrian Signal
Crown Street	Downtown	8	0.8791276	9.0999304	Traffic Signal / Pedestrian Signal
York Street	Hill	1	0.1138096	8.7866085	Traffic Signal / Pedestrian Signal
Court Street	Downtown	3	0.3482619	8.6142066	Traffic Signal / Pedestrian Signal
State Street	Wooster Square/Mill River	3	0.3524380	8.5121361	Traffic Signal / Pedestrian Signal
Grove Street	Downtown	5	0.6299576	7.9370422	Traffic Signal / Pedestrian Signal
Whitney Avenue	East Rock	3	0.3779844	7.9368350	Traffic Signal / Pedestrian Signal
Union Street	Downtown	1	0.1261527	7.9269011	Traffic Signal / Pedestrian Signal
Davis Street	Amity	1	0.1265928	7.8993427	Traffic Signal / Pedestrian Signal
Farren Avenue	Annex	1	0.1280419	7.8099446	Traffic Signal / Pedestrian Signal
State Street	Downtown	5	0.6486321	7.7085301	Traffic Signal / Pedestrian Signal

street_name	neighborhood	n_issues	street_length	issues_per_mile	request_type
Trumbull Street	Downtown	4	0.5370371	7.4482750	Traffic Signal / Pedestrian Signal
Edgewood Avenue	Dwight	5	0.6831305	7.3192463	Traffic Signal / Pedestrian Signal
Blake Street	Westville	1	0.1393396	7.1767083	Traffic Signal / Pedestrian Signal
Blake Street	Westville	1	0.1393396	7.1767083	Traffic Signal / Pedestrian Signal
Alden Avenue	Westville	3	0.4243344	7.0698963	Traffic Signal / Pedestrian Signal
George Street	Downtown	6	0.8539665	7.0260371	Traffic Signal / Pedestrian Signal
Winthrop Avenue	West River	1	0.1448926	6.9016652	Traffic Signal / Pedestrian Signal
Church Street	Downtown	3	0.4395389	6.8253350	Traffic Signal / Pedestrian Signal
Liberty Street	Hill	1	0.1466821	6.8174666	Traffic Signal / Pedestrian Signal
Willow Street	East Rock	7	1.0397909	6.7321228	Traffic Signal / Pedestrian Signal
Hillside Place	Downtown	1	0.1492864	6.6985353	Traffic Signal / Pedestrian Signal
Orchard Street	Dixwell	2	0.3026640	6.6079867	Traffic Signal / Pedestrian Signal
Hillhouse Avenue	Downtown	1	0.1525345	6.5558937	Traffic Signal / Pedestrian Signal
Edwards Street	East Rock	4	0.6522110	6.1329842	Traffic Signal / Pedestrian Signal
Central Avenue	Westville	3	0.4902698	6.1190799	Traffic Signal / Pedestrian Signal
Dwight Street	Dwight	2	0.3353290	5.9642919	Traffic Signal / Pedestrian Signal
Sunset Drive	Amity	1	0.1691878	5.9105931	Traffic Signal / Pedestrian Signal
Court Street	Downtown	2	0.3482619	5.7428044	Traffic Signal / Pedestrian Signal
Blake Street	West Rock	2	0.3511233	5.6960056	Traffic Signal / Pedestrian Signal
Winthrop Avenue	Edgewood	1	0.1845038	5.4199419	Traffic Signal / Pedestrian Signal
James Street	Fair Haven	2	0.3708896	5.3924408	Traffic Signal / Pedestrian Signal
Chapel Street	Dwight	3	0.5592869	5.3639732	Traffic Signal / Pedestrian Signal
5th Street	Hill	1	0.1865913	5.3593064	Traffic Signal / Pedestrian Signal
Whitney Avenue	East Rock	2	0.3779844	5.2912233	Traffic Signal / Pedestrian Signal
Prospect Street	Prospect Hill	2	0.3842830	5.2044976	Traffic Signal / Pedestrian Signal
Whalley Avenue	Edgewood	3	0.5833796	5.1424492	Traffic Signal / Pedestrian Signal
Grand Avenue	Wooster Square/Mill River	4	0.7896551	5.0655024	Traffic Signal / Pedestrian Signal
Shelton Avenue	Newhallville	2	0.3973607	5.0332104	Traffic Signal / Pedestrian Signal
Chapel Street	West River	1	0.2004394	4.9890383	Traffic Signal / Pedestrian Signal
West Rock Avenue	Westville	2	0.4035379	4.9561640	Traffic Signal / Pedestrian Signal
Chapel Street	Wooster Square/Mill River	5	1.0136879	4.9324848	Traffic Signal / Pedestrian Signal
Fountain Street	Westville	6	1.2172971	4.9289527	Traffic Signal / Pedestrian Signal
Valley Street	West Rock	1	0.2039795	4.9024528	Traffic Signal / Pedestrian Signal
Lawncrest Road	Amity	2	0.4109376	4.8669189	Traffic Signal / Pedestrian Signal
Pendleton Street	Edgewood	1	0.2065789	4.8407662	Traffic Signal / Pedestrian Signal
Winchester Avenue	Prospect Hill	1	0.2070795	4.8290643	Traffic Signal / Pedestrian Signal
Temple Street	Downtown	3	0.6225582	4.8188265	Traffic Signal / Pedestrian Signal
Winchester Avenue	Dixwell	1	0.2075273	4.8186422	Traffic Signal / Pedestrian Signal
Union Avenue	Long Wharf	1	0.2096616	4.7695907	Traffic Signal / Pedestrian Signal
Union Avenue	Long Wharf	1	0.2096616	4.7695907	Traffic Signal / Pedestrian Signal
College Street	Downtown	2	0.4274058	4.6793936	Traffic Signal / Pedestrian Signal
Chapel Street	Downtown	5	1.0692090	4.6763542	Traffic Signal / Pedestrian Signal
Whitney Avenue	Prospect Hill	1	0.2216697	4.5112175	Traffic Signal / Pedestrian Signal
Whitney Avenue	Prospect Hill	1	0.2216697	4.5112175	Traffic Signal / Pedestrian Signal
Greenwich Avenue	Hill	1	0.2219064	4.5064055	Traffic Signal / Pedestrian Signal
Humphrey Street	Wooster Square/Mill River	2	0.4534891	4.4102489	Traffic Signal / Pedestrian Signal
Edgewood Avenue	Westville	4	0.9198778	4.3484035	Traffic Signal / Pedestrian Signal
Prospect Street	Downtown	1	0.2393937	4.1772192	Traffic Signal / Pedestrian Signal
Fair Street	Downtown	1	0.2555148	3.9136674	Traffic Signal / Pedestrian Signal
Audubon Street	Downtown	1	0.2578558	3.8781371	Traffic Signal / Pedestrian Signal
Audubon Street	Downtown	1	0.2578558	3.8781371	Traffic Signal / Pedestrian Signal
Franklin Street	Wooster Square/Mill River	1	0.2633092	3.7978157	Traffic Signal / Pedestrian Signal
Amity Road	Amity	1	0.2659737	3.7597709	Traffic Signal / Pedestrian Signal
Yale Avenue	Westville	2	0.5402933	3.7016929	Traffic Signal / Pedestrian Signal
Fowler Street	Amity	1	0.2711998	3.6873179	Traffic Signal / Pedestrian Signal
Quinnipiac Avenue	Fair Haven Heights	2	0.5547728	3.6050796	Traffic Signal / Pedestrian Signal
Dixwell Avenue	Newhallville	1	0.2788937	3.5855960	Traffic Signal / Pedestrian Signal
Dixwell Avenue	Dixwell	1	0.2801822	3.5691063	Traffic Signal / Pedestrian Signal
George Street	Downtown	3	0.8539665	3.5130185	Traffic Signal / Pedestrian Signal
Orange Street	Downtown	2	0.5766699	3.4681888	Traffic Signal / Pedestrian Signal
Munson Street	Dixwell	2	0.5891622	3.3946510	Traffic Signal / Pedestrian Signal
Orchard Street	Dixwell	1	0.3026640	3.3039933	Traffic Signal / Pedestrian Signal
Park Street	Downtown	1	0.3078484	3.2483524	Traffic Signal / Pedestrian Signal
Wall Street	Downtown	2	0.6197135	3.2272978	Traffic Signal / Pedestrian Signal

street_name	neighborhood	n_issues	street_length	issues_per_mile	request_type
East Street	Wooster Square/Mill River	1	0.3109830	3.2156098	Traffic Signal / Pedestrian Signal
Division Street	Prospect Hill	1	0.3133297	3.1915263	Traffic Signal / Pedestrian Signal
Division Street	Prospect Hill	1	0.3133297	3.1915263	Traffic Signal / Pedestrian Signal
State Street	East Rock	1	0.3186086	3.1386470	Traffic Signal / Pedestrian Signal
East Rock Road	East Rock	1	0.3259498	3.0679572	Traffic Signal / Pedestrian Signal
Sherman Avenue	Dixwell	1	0.3360421	2.9758180	Traffic Signal / Pedestrian Signal
Townsend Avenue	Annex	1	0.3407540	2.9346680	Traffic Signal / Pedestrian Signal
Townsend Avenue	Annex	1	0.3407540	2.9346680	Traffic Signal / Pedestrian Signal
Dover Street	Fair Haven	1	0.3421907	2.9223472	Traffic Signal / Pedestrian Signal
Mitchell Drive	East Rock	1	0.3423740	2.9207828	Traffic Signal / Pedestrian Signal
Mitchell Drive	East Rock	1	0.3423740	2.9207828	Traffic Signal / Pedestrian Signal
Court Street	Downtown	1	0.3482619	2.8714022	Traffic Signal / Pedestrian Signal
Cold Spring Street	East Rock	1	0.3557521	2.8109461	Traffic Signal / Pedestrian Signal
High Street	Downtown	1	0.3592231	2.7837855	Traffic Signal / Pedestrian Signal
Cedar Street	Hill	1	0.3605580	2.7734790	Traffic Signal / Pedestrian Signal
Cedar Street	Hill	1	0.3605580	2.7734790	Traffic Signal / Pedestrian Signal
James Street	Fair Haven	1	0.3708896	2.6962204	Traffic Signal / Pedestrian Signal
Howard Avenue	Hill	2	0.7518806	2.6599970	Traffic Signal / Pedestrian Signal
Water Street	Long Wharf	1	0.3823129	2.6156585	Traffic Signal / Pedestrian Signal
Huntington Street	Prospect Hill	2	0.7780186	2.5706327	Traffic Signal / Pedestrian Signal
Kimberly Avenue	Hill	1	0.3958840	2.5259922	Traffic Signal / Pedestrian Signal
York Street	Downtown	1	0.4029923	2.4814372	Traffic Signal / Pedestrian Signal
West Rock Avenue	Westville	1	0.4035379	2.4780820	Traffic Signal / Pedestrian Signal
Fountain Street	Westville	3	1.2172971	2.4644763	Traffic Signal / Pedestrian Signal
Forest Road	Westville	1	0.4252357	2.3516370	Traffic Signal / Pedestrian Signal
Forest Road	Westville	1	0.4252357	2.3516370	Traffic Signal / Pedestrian Signal
State Street	Fair Haven	1	0.4260978	2.3468792	Traffic Signal / Pedestrian Signal
Woodward Avenue	Annex	1	0.4303357	2.3237670	Traffic Signal / Pedestrian Signal
Church Street	Downtown	1	0.4395389	2.2751117	Traffic Signal / Pedestrian Signal
Crown Street	Downtown	2	0.8791276	2.2749826	Traffic Signal / Pedestrian Signal
Townsend Avenue	East Shore	2	0.9019680	2.2173735	Traffic Signal / Pedestrian Signal
Grand Avenue	Fair Haven	3	1.3560422	2.2123205	Traffic Signal / Pedestrian Signal
Edgewood Avenue	Westville	2	0.9198778	2.1742017	Traffic Signal / Pedestrian Signal
Central Avenue	Westville	1	0.4902698	2.0396933	Traffic Signal / Pedestrian Signal
Livingston Street	East Rock	1	0.5061122	1.9758464	Traffic Signal / Pedestrian Signal
Willow Street	East Rock	2	1.0397909	1.9234636	Traffic Signal / Pedestrian Signal
Division Street	Newhallville	1	0.5201737	1.9224347	Traffic Signal / Pedestrian Signal
Edgewood Avenue	Edgewood	3	1.5831569	1.8949481	Traffic Signal / Pedestrian Signal
Trumbull Street	Downtown	1	0.5370371	1.8620687	Traffic Signal / Pedestrian Signal
Whalley Avenue	Westville	1	0.5515371	1.8131146	Traffic Signal / Pedestrian Signal
Ferry Street	Fair Haven	1	0.5579110	1.7924004	Traffic Signal / Pedestrian Signal
Webster Street	Dixwell	1	0.5700412	1.7542592	Traffic Signal / Pedestrian Signal
Sylvan Avenue	Hill	1	0.5747179	1.7399840	Traffic Signal / Pedestrian Signal
Whalley Avenue	Edgewood	1	0.5833796	1.7141497	Traffic Signal / Pedestrian Signal
Davenport Avenue	Hill	1	0.5847153	1.7102340	Traffic Signal / Pedestrian Signal
Glen Road	Beaver Hills	1	0.5973037	1.6741902	Traffic Signal / Pedestrian Signal
Chapel Street	Edgewood	1	0.5999659	1.6667615	Traffic Signal / Pedestrian Signal
Long Wharf Drive	Long Wharf	2	1.2041590	1.6609102	Traffic Signal / Pedestrian Signal
Long Wharf Drive	Long Wharf	2	1.2041590	1.6609102	Traffic Signal / Pedestrian Signal
Long Wharf Drive	Long Wharf	2	1.2041590	1.6609102	Traffic Signal / Pedestrian Signal
Lighthouse Road	East Shore	1	0.6076743	1.6456183	Traffic Signal / Pedestrian Signal
Lighthouse Road	East Shore	1	0.6076743	1.6456183	Traffic Signal / Pedestrian Signal
Whalley Avenue	Dwight	1	0.6390170	1.5649037	Traffic Signal / Pedestrian Signal
Whalley Avenue	Dwight	1	0.6390170	1.5649037	Traffic Signal / Pedestrian Signal
State Street	Downtown	1	0.6486321	1.5417060	Traffic Signal / Pedestrian Signal
George Street	West River	1	0.6727236	1.4864947	Traffic Signal / Pedestrian Signal
Edgewood Avenue	Dwight	1	0.6831305	1.4638493	Traffic Signal / Pedestrian Signal
Derby Avenue	West River	1	0.7036537	1.4211537	Traffic Signal / Pedestrian Signal
South Frontage Road	Hill	1	0.7092947	1.4098511	Traffic Signal / Pedestrian Signal
Goffe Street	Dixwell	1	0.7134917	1.4015580	Traffic Signal / Pedestrian Signal
Crescent Street	Beaver Hills	1	0.7721049	1.2951608	Traffic Signal / Pedestrian Signal
Huntington Street	Prospect Hill	1	0.7780186	1.2853163	Traffic Signal / Pedestrian Signal
Grand Avenue	Wooster Square/Mill River	1	0.7896551	1.2663756	Traffic Signal / Pedestrian Signal
Grand Avenue	Wooster Square/Mill River	1	0.7896551	1.2663756	Traffic Signal / Pedestrian Signal

street_name	neighborhood	n_issues	street_length	issues_per_mile	request_type
Middletown Avenue	Quinnipiac	2	1.6784178	1.1915984	Traffic Signal / Pedestrian Signal
George Street	Downtown	1	0.8539665	1.1710062	Traffic Signal / Pedestrian Signal
Elm Street	Downtown	1	0.8568449	1.1670723	Traffic Signal / Pedestrian Signal
Chapel Street	Fair Haven	1	0.8931023	1.1196926	Traffic Signal / Pedestrian Signal
Chapel Street	Fair Haven	1	0.8931023	1.1196926	Traffic Signal / Pedestrian Signal
Townsend Avenue	East Shore	1	0.9019680	1.1086868	Traffic Signal / Pedestrian Signal
Bassett Street	Newhallville	1	0.9234430	1.0829039	Traffic Signal / Pedestrian Signal
Bassett Street	Newhallville	1	0.9234430	1.0829039	Traffic Signal / Pedestrian Signal
Whalley Avenue	Amity	1	0.9397124	1.0641554	Traffic Signal / Pedestrian Signal
Whalley Avenue	Amity	1	0.9397124	1.0641554	Traffic Signal / Pedestrian Signal
Sargent Drive	Long Wharf	1	0.9633777	1.0380145	Traffic Signal / Pedestrian Signal
Chapel Street	Westville	1	1.0007034	0.9992971	Traffic Signal / Pedestrian Signal
Willow Street	East Rock	1	1.0397909	0.9617318	Traffic Signal / Pedestrian Signal
Chapel Street	Downtown	1	1.0692090	0.9352708	Traffic Signal / Pedestrian Signal
Forbes Avenue	Annex	1	1.4139329	0.7072471	Traffic Signal / Pedestrian Signal
Edwards Street		1	NA	NA	Traffic Signal / Pedestrian Signal
Edwards Street		1	NA	NA	Traffic Signal / Pedestrian Signal
Humphrey Street		1	NA	NA	Traffic Signal / Pedestrian Signal
Norton Parkway	Edgewood	1	NA	NA	Traffic Signal / Pedestrian Signal
Sherman Avenue	Edgewood	1	NA	NA	Traffic Signal / Pedestrian Signal
State Street		1	NA	NA	Traffic Signal / Pedestrian Signal



street_name	neighborhood	n_issues	street_length	issues_per_mile	request_type
Winchester Avenue	Downtown	1	0.0013162	759.7519527	Trash & Recycling
Cherry Ann Street	Newhallville	3	0.0050746	591.1813931	Trash & Recycling
Cherry Ann Street	Newhallville	1	0.0050746	197.0604644	Trash & Recycling
Dayton Street	Amity	4	0.0301614	132.6196919	Trash & Recycling
Olive Street	Wooster Square/Mill River	2	0.0236420	84.5953489	Trash & Recycling
Wilcox Place	Fair Haven	8	0.0969035	82.5563624	Trash & Recycling
Brown Place	Annex	2	0.0296907	67.3610705	Trash & Recycling
Pardee Place	Amity	1	0.0156728	63.8048027	Trash & Recycling
Greenwood Street	Hill	2	0.0320115	62.4774527	Trash & Recycling
Auburn Street	West River	2	0.0339810	58.8564555	Trash & Recycling
King Place	Hill	4	0.0695949	57.4755129	Trash & Recycling
Hilltop Road	Amity	8	0.1426086	56.0975850	Trash & Recycling
Meadow Street	Hill	2	0.0400469	49.9414613	Trash & Recycling
Hopkins Drive	East Shore	2	0.0405178	49.3609827	Trash & Recycling

street_name	neighborhood	n_issues	street_length	issues_per_mile	request_type
Vine Street	Hill	1	0.0211825	47.2088033	Trash & Recycling
Truman Street	Hill	12	0.2601054	46.1351391	Trash & Recycling
West Hills Road	Amity	1	0.0228917	43.6840037	Trash & Recycling
Court Street	Wooster Square/Mill River	4	0.0963123	41.5315703	Trash & Recycling
Mill River Street	Wooster Square/Mill River	3	0.0765550	39.1874995	Trash & Recycling
Carmel Street	Beaver Hills	5	0.1279147	39.0885557	Trash & Recycling
Sherman Avenue	Hill	1	0.0261375	38.2591981	Trash & Recycling
Runo Terrace	Fair Haven Heights	2	0.0535262	37.3648965	Trash & Recycling
Mechanic Street	East Rock	7	0.1973588	35.4683944	Trash & Recycling
Russo Terrace	Fair Haven Heights	2	0.0578559	34.5686478	Trash & Recycling
Arthur Street	Hill	2	0.0578624	34.5647621	Trash & Recycling
Orchard Street	Hill	5	0.1466833	34.0870517	Trash & Recycling
Constance Street	East Shore	2	0.0587543	34.0400481	Trash & Recycling
Dayton Street	Amity	1	0.0301614	33.1549230	Trash & Recycling
Winthrop Avenue	Edgewood	6	0.1845038	32.5196513	Trash & Recycling
Young Street	Beaver Hills	3	0.0923668	32.4792124	Trash & Recycling
Union Street	Downtown	4	0.1261527	31.7076042	Trash & Recycling
State Street	East Rock	10	0.3186086	31.3864705	Trash & Recycling
Haven Street	Fair Haven	3	0.0959963	31.2512091	Trash & Recycling
Taylor Avenue	Amity	3	0.0997098	30.0873131	Trash & Recycling
Legion Avenue	Hill	1	0.0332885	30.0404188	Trash & Recycling
Lloyd Street	Fair Haven	6	0.2019659	29.7079800	Trash & Recycling
Hallock Street	Hill	6	0.2060594	29.1178186	Trash & Recycling
Hallock Avenue	Long Wharf	1	0.0344343	29.0408458	Trash & Recycling
Dixwell Avenue	Newhallville	8	0.2788937	28.6847680	Trash & Recycling
Auburn Street	Hill	1	0.0350755	28.5099309	Trash & Recycling
Oakley Street	Annex	4	0.1421289	28.1434657	Trash & Recycling
Ellsworth Avenue	West River	2	0.0715905	27.9366542	Trash & Recycling
Wright Avenue	Amity	5	0.1820279	27.4683176	Trash & Recycling
Lynwood Place	Downtown	2	0.0741889	26.9582061	Trash & Recycling
View Street	East Rock	3	0.1120052	26.7844713	Trash & Recycling
Maltby Place	Fair Haven	1	0.0377200	26.5111490	Trash & Recycling
Maltby Place	Fair Haven	1	0.0377200	26.5111490	Trash & Recycling
Pardee Street	Annex	2	0.0757384	26.4066916	Trash & Recycling
Academy Street	Wooster Square/Mill River	1	0.0387836	25.7841162	Trash & Recycling
Wooster Place	Wooster Square/Mill River	1	0.0389794	25.6545574	Trash & Recycling
Batter Terrace	West River	1	0.0400610	24.9619075	Trash & Recycling
Frank Street	Hill	10	0.4057516	24.6456225	Trash & Recycling
Brown Street	Wooster Square/Mill River	1	0.0407280	24.5531501	Trash & Recycling
Davis Street	Amity	3	0.1265928	23.6980280	Trash & Recycling
Clifton Street	Quinnipiac	1	0.0425857	23.4820467	Trash & Recycling
Vista Terrace	Westville	3	0.1280661	23.4253961	Trash & Recycling
Greenwich Avenue	Hill	5	0.2219064	22.5320274	Trash & Recycling
Huntington Road	East Shore	1	0.0451659	22.1406167	Trash & Recycling
Edgehill Road	Prospect Hill	3	0.1378383	21.7646284	Trash & Recycling
Dixwell Avenue	Newhallville	6	0.2788937	21.5135760	Trash & Recycling
Norton Street	West River	1	0.0471190	21.2228464	Trash & Recycling
Pearl Street	Downtown	1	0.0473597	21.1149878	Trash & Recycling
Pearl Street	Downtown	1	0.0473597	21.1149878	Trash & Recycling
Hilltop Road	Amity	3	0.1426086	21.0365944	Trash & Recycling
Dwight Street	Dwight	7	0.3353290	20.8750216	Trash & Recycling
Winthrop Avenue	West River	3	0.1448926	20.7049956	Trash & Recycling
Woodside Terrace	Westville	1	0.0493074	20.2809457	Trash & Recycling
Oliver Road	Westville	10	0.4975069	20.1002252	Trash & Recycling
Townsend Avenue	East Shore	18	0.9019680	19.9563616	Trash & Recycling
Chapel Street	West River	4	0.2004394	19.9561533	Trash & Recycling
Chapel Street	West River	4	0.2004394	19.9561533	Trash & Recycling
Boston Avenue	Annex	1	0.0503483	19.8616528	Trash & Recycling
Newhall Street	Newhallville	5	0.2573993	19.4250717	Trash & Recycling
Hallock Street	Hill	4	0.2060594	19.4118791	Trash & Recycling
Pendleton Street	Edgewood	4	0.2065789	19.3630647	Trash & Recycling
Truman Street	Hill	5	0.2601054	19.2229746	Trash & Recycling
Pine Rock Road	Beaver Hills	2	0.1047157	19.0993399	Trash & Recycling
Jefferson Street	Wooster Square/Mill River	1	0.0527551	18.9555283	Trash & Recycling

street_name	neighborhood	n_issues	street_length	issues_per_mile	request_type
Jefferson Street	Wooster Square/Mill River	1	0.0527551	18.9555283	Trash & Recycling
Victory Drive	Amity	3	0.1596160	18.7951031	Trash & Recycling
Runo Terrace	Fair Haven Heights	1	0.0535262	18.6824482	Trash & Recycling
Howard Avenue	Hill	14	0.7518806	18.6199787	Trash & Recycling
Garden Street	Dwight	1	0.0539010	18.5525285	Trash & Recycling
Mansfield Street	Dixwell	2	0.1081169	18.4984928	Trash & Recycling
Pearl Street	East Rock	5	0.2708955	18.4573006	Trash & Recycling
Bradley Street	Downtown	6	0.3305096	18.1537858	Trash & Recycling
Morris Cove Road	East Shore	1	0.0550963	18.1500481	Trash & Recycling
Palmieri Avenue	Quinnipiac	2	0.1117958	17.8897583	Trash & Recycling
Rosewood Avenue	Fair Haven Heights	2	0.1120488	17.8493657	Trash & Recycling
Whitney Avenue	Downtown	3	0.1703607	17.6096904	Trash & Recycling
Townsend Avenue	Annex	6	0.3407540	17.6080081	Trash & Recycling
Arthur Street	Hill	1	0.0578624	17.2823810	Trash & Recycling
Long Hill Terrace	Westville	2	0.1158467	17.2641913	Trash & Recycling
Orange Street	East Rock	13	0.7671879	16.9450014	Trash & Recycling
Morris Avenue	East Shore	2	0.1185613	16.8689109	Trash & Recycling
Russell Street	Annex	1	0.0595369	16.7962961	Trash & Recycling
Lexington Avenue	Fair Haven Heights	10	0.5997140	16.6746161	Trash & Recycling
Brownell Street	Edgewood	3	0.1814070	16.5374024	Trash & Recycling
Alden Avenue	Westville	7	0.4243344	16.4964247	Trash & Recycling
Sheffield Avenue	Prospect Hill	3	0.1877586	15.9779634	Trash & Recycling
Hurlburt Street	Hill	2	0.1269610	15.7528723	Trash & Recycling
Vista Terrace	Westville	2	0.1280661	15.6169308	Trash & Recycling
Salem Street	Hill	1	0.0664864	15.0406689	Trash & Recycling
Hobart Street	Edgewood	3	0.2008622	14.9356163	Trash & Recycling
West Park Avenue	Edgewood	4	0.2679796	14.9265109	Trash & Recycling
Elizabeth Ann Drive	East Shore	2	0.1353908	14.7720507	Trash & Recycling
Elizabeth Ann Drive	East Shore	2	0.1353908	14.7720507	Trash & Recycling
Clover Place	Hill	2	0.1354510	14.7654889	Trash & Recycling
Winchester Avenue	Prospect Hill	3	0.2070795	14.4871929	Trash & Recycling
Winchester Avenue	Dixwell	3	0.2075273	14.4559267	Trash & Recycling
Gilnock Drive	Westville	1	0.0693113	14.4276599	Trash & Recycling
Gilnock Drive	Westville	1	0.0693113	14.4276599	Trash & Recycling
Wooster Street	Wooster Square/Mill River	7	0.4859004	14.4062449	Trash & Recycling
Central Avenue	Westville	7	0.4902698	14.2778531	Trash & Recycling
Forest Road	Westville	6	0.4252357	14.1098218	Trash & Recycling
Hudson Street	Dixwell	1	0.0710989	14.0649082	Trash & Recycling
Ellsworth Avenue	West River	1	0.0715905	13.9683271	Trash & Recycling
Butler Street	Newhallville	2	0.1445040	13.8404460	Trash & Recycling
Eastern Street	Fair Haven Heights	5	0.3622149	13.8039610	Trash & Recycling
Stone Street	West Rock	1	0.0731121	13.6776206	Trash & Recycling
Lenox Street	Fair Haven Heights	6	0.4395843	13.6492587	Trash & Recycling
Lines Street	Hill	1	0.0736415	13.5792935	Trash & Recycling
Greenwich Avenue	Hill	3	0.2219064	13.5192165	Trash & Recycling
Lynwood Place	Downtown	1	0.0741889	13.4791030	Trash & Recycling
Elm Street	Edgewood	11	0.8212605	13.3940452	Trash & Recycling
George Street	West River	9	0.6727236	13.3784523	Trash & Recycling
Whitney Avenue	East Rock	5	0.3779844	13.2280584	Trash & Recycling
Orchard Street	Dixwell	4	0.3026640	13.2159734	Trash & Recycling
Norton Street	Edgewood	3	0.2352372	12.7530852	Trash & Recycling
Norton Street	Beaver Hills	2	0.1578577	12.6696357	Trash & Recycling
Stanley Street	Edgewood	3	0.2378528	12.6128445	Trash & Recycling
Dickerman Street	Dixwell	3	0.2394817	12.5270510	Trash & Recycling
Spencer Place	Westville	1	0.0806654	12.3968938	Trash & Recycling
Orchard Avenue	East Shore	1	0.0809793	12.3488317	Trash & Recycling
Rock Street	East Rock	3	0.2431253	12.3393168	Trash & Recycling
Hemingway Place	Quinnipiac	2	0.1631046	12.2620700	Trash & Recycling
Lincoln Street	Downtown	2	0.1644848	12.1591757	Trash & Recycling
Bright Street	Fair Haven	1	0.0828362	12.0720112	Trash & Recycling
Woodward Avenue	East Shore	7	0.5838340	11.9897099	Trash & Recycling
Sherman Avenue	Dixwell	4	0.3360421	11.9032721	Trash & Recycling
Melrose Drive	Quinnipiac	2	0.1694201	11.8049737	Trash & Recycling
Dover Street	Fair Haven	4	0.3421907	11.6893888	Trash & Recycling



street_name	neighborhood	n_issues	street_length	issues_per_mile	request_type
Judson Avenue	West River	4	0.3439035	11.6311681	Trash & Recycling
Marion Street	East Shore	1	0.0894947	11.1738423	Trash & Recycling
Oxford Street	Fair Haven Heights	2	0.1812281	11.0358150	Trash & Recycling
Foster Street	East Rock	4	0.3627332	11.0273890	Trash & Recycling
Kohary Drive	Westville	3	0.2739793	10.9497310	Trash & Recycling
Lyon Street	Wooster Square/Mill River	2	0.1832697	10.9128771	Trash & Recycling
Young Street	Beaver Hills	1	0.0923668	10.8264041	Trash & Recycling
Kenny Drive	Quinnipiac	4	0.3701722	10.8057811	Trash & Recycling
Howe Street	Dwight	3	0.2791614	10.7464710	Trash & Recycling
Howe Street	Dwight	3	0.2791614	10.7464710	Trash & Recycling
Clinton Avenue	Fair Haven	3	0.2820954	10.6346984	Trash & Recycling
Oak Ridge Drive	Quinnipiac	1	0.0960753	10.4085066	Trash & Recycling
Oak Ridge Drive	Quinnipiac	1	0.0960753	10.4085066	Trash & Recycling
Wilcox Place	Fair Haven	1	0.0969035	10.3195453	Trash & Recycling
Elaine Terrace	Annex	1	0.0973232	10.2750404	Trash & Recycling
Bishop Street	East Rock	6	0.5907038	10.1573756	Trash & Recycling
Mechanic Street	East Rock	2	0.1973588	10.1338270	Trash & Recycling
Shelton Avenue	Newhallville	4	0.3973607	10.0664208	Trash & Recycling
Concord Street	East Shore	5	0.4973774	10.0527279	Trash & Recycling
Chapel Street	Westville	10	1.0007034	9.9929706	Trash & Recycling
West Rock Avenue	Westville	4	0.4035379	9.9123280	Trash & Recycling
Orchard Street	Dixwell	3	0.3026640	9.9119800	Trash & Recycling
Kossuth Street	Hill	1	0.1016035	9.8421823	Trash & Recycling
Linden Street	East Rock	5	0.5086579	9.8297903	Trash & Recycling
Stuyvesant Avenue	East Shore	4	0.4115464	9.7194384	Trash & Recycling
Middletown Avenue	East Rock	1	0.1029544	9.7130362	Trash & Recycling
Parkside Drive	Amity	2	0.2059510	9.7110456	Trash & Recycling
Lilac Street	Newhallville	3	0.3101706	9.6720958	Trash & Recycling
Portland Street	Quinnipiac	1	0.1041879	9.5980452	Trash & Recycling
Alden Street	East Shore	1	0.1047700	9.5447132	Trash & Recycling
Maltby Street	Fair Haven	1	0.1048278	9.5394563	Trash & Recycling
Ellsworth Avenue	Beaver Hills	4	0.4252091	9.4071365	Trash & Recycling
Orchard Street	West River	1	0.1082599	9.2370263	Trash & Recycling
Cedar Hill Avenue	East Rock	1	0.1098873	9.1002365	Trash & Recycling
Winthrop Avenue	Beaver Hills	3	0.3315126	9.0494306	Trash & Recycling
Whitney Avenue	Prospect Hill	2	0.2216697	9.0224350	Trash & Recycling
Quinnipiac Avenue	Fair Haven Heights	5	0.5547728	9.0126991	Trash & Recycling
Grace Street	East Rock	1	0.1112883	8.9856719	Trash & Recycling
Townsend Avenue	East Shore	8	0.9019680	8.8694941	Trash & Recycling
Curtis Drive	Westville	4	0.4545375	8.8001542	Trash & Recycling
Peat Meadow Road	Annex	3	0.3410343	8.7967699	Trash & Recycling
Fitch Street	Westville	1	0.1139112	8.7787686	Trash & Recycling
Whalley Avenue	Beaver Hills	4	0.4593522	8.7079161	Trash & Recycling
Orange Street	Downtown	5	0.5766699	8.6704720	Trash & Recycling
Revere Street	Fair Haven Heights	1	0.1153553	8.6688727	Trash & Recycling
Sherland Avenue	Fair Haven Heights	1	0.1156844	8.6442065	Trash & Recycling
Anita Street	Beaver Hills	2	0.2326573	8.5963336	Trash & Recycling
Nicoll Street	East Rock	3	0.3493867	8.5864756	Trash & Recycling
Wellington Road	Beaver Hills	1	0.1168574	8.5574420	Trash & Recycling
Wellington Road	Beaver Hills	1	0.1168574	8.5574420	Trash & Recycling
Davenport Avenue	Hill	5	0.5847153	8.5511701	Trash & Recycling
Button Street	Hill	1	0.1170219	8.5454090	Trash & Recycling
Edgewood Avenue	Downtown	1	0.1173954	8.5182231	Trash & Recycling
Norton Street	Edgewood	2	0.2352372	8.5020568	Trash & Recycling
Harrington Avenue	Annex	1	0.1176195	8.5019912	Trash & Recycling
Tuttle Drive	East Shore	2	0.2358752	8.4790600	Trash & Recycling
Huntington Avenue	Annex	1	0.1180665	8.4698003	Trash & Recycling
Huntington Avenue	Annex	1	0.1180665	8.4698003	Trash & Recycling
Lawrence Street	East Rock	6	0.7099764	8.4509849	Trash & Recycling
Morris Avenue	East Shore	1	0.1185613	8.4344554	Trash & Recycling
Nash Street	East Rock	2	0.2373071	8.4278977	Trash & Recycling
Byron Place	Westville	1	0.1203152	8.3115046	Trash & Recycling
Arden Street	East Shore	1	0.1206380	8.2892615	Trash & Recycling
Arden Street	East Shore	1	0.1206380	8.2892615	Trash & Recycling

street_name	neighborhood	n_issues	street_length	issues_per_mile	request_type
Atwater Street	Fair Haven	2	0.2431367	8.2258254	Trash & Recycling
Edwards Street	Prospect Hill	2	0.2442891	8.1870203	Trash & Recycling
Redfield Street	Hill	1	0.1229751	8.1317283	Trash & Recycling
James Street	Fair Haven	3	0.3708896	8.0886612	Trash & Recycling
Elliot Street	Hill	1	0.1242936	8.0454694	Trash & Recycling
Elliot Street	Hill	1	0.1242936	8.0454694	Trash & Recycling
Willis Street	Newhallville	2	0.2512949	7.9587767	Trash & Recycling
Davis Street	Amity	1	0.1265928	7.8993427	Trash & Recycling
Clark Street	East Rock	2	0.2535524	7.8879151	Trash & Recycling
Hurlburt Street	Hill	1	0.1269610	7.8764362	Trash & Recycling
Winthrop Avenue	Hill	2	0.2556894	7.8219898	Trash & Recycling
Carmel Street	Beaver Hills	1	0.1279147	7.8177111	Trash & Recycling
Burwell Street	Annex	3	0.3840501	7.8114814	Trash & Recycling
Farren Avenue	Annex	1	0.1280419	7.8099446	Trash & Recycling
Nelson Street	East Shore	1	0.1281936	7.8007019	Trash & Recycling
Nelson Street	East Shore	1	0.1281936	7.8007019	Trash & Recycling
Pawtucket Street	Quinnipiac	1	0.1297521	7.7070048	Trash & Recycling
Kensington Street	Dwight	1	0.1297747	7.7056615	Trash & Recycling
Hard Street	West Rock	1	0.1307072	7.6506898	Trash & Recycling
Saint Ronan Street	Prospect Hill	2	0.2629210	7.6068491	Trash & Recycling
Alfred Street	East Shore	1	0.1322927	7.5589978	Trash & Recycling
Blake Street	Beaver Hills	2	0.2650407	7.5460104	Trash & Recycling
Ray Road	Westville	3	0.4009101	7.4829743	Trash & Recycling
Elmer Street	East Shore	1	0.1336956	7.4796795	Trash & Recycling
West Rock Avenue	Westville	3	0.4035379	7.4342460	Trash & Recycling
Ellsworth Avenue	Edgewood	2	0.2692809	7.4271874	Trash & Recycling
Ellsworth Avenue	Edgewood	2	0.2692809	7.4271874	Trash & Recycling
Fountain Street	Westville	9	1.2172971	7.3934290	Trash & Recycling
Edgehill Road	Prospect Hill	1	0.1378383	7.2548761	Trash & Recycling
Barnett Street	Westville	1	0.1385054	7.2199347	Trash & Recycling
Front Street	Fair Haven	6	0.8335743	7.1979187	Trash & Recycling
Hyde Street	East Shore	1	0.1399378	7.1460343	Trash & Recycling
Clinton Avenue	Fair Haven	2	0.2820954	7.0897989	Trash & Recycling
Ley Street	East Shore	2	0.2839210	7.0442134	Trash & Recycling
Oakley Street	Annex	1	0.1421289	7.0358664	Trash & Recycling
Hilltop Road	Amity	1	0.1426086	7.0121981	Trash & Recycling
Anderson Street	East Rock	1	0.1429500	6.9954519	Trash & Recycling
Anderson Street	East Rock	1	0.1429500	6.9954519	Trash & Recycling
Woodward Avenue	Annex	3	0.4303357	6.9713010	Trash & Recycling
Beecher Place	East Shore	1	0.1448896	6.9018056	Trash & Recycling
Cassius Street	Hill	1	0.1461879	6.8405120	Trash & Recycling
Liberty Street	Hill	1	0.1466821	6.8174666	Trash & Recycling
Knollwood Drive	Westville	2	0.2937009	6.8096491	Trash & Recycling
Saint John Street	Wooster Square/Mill River	2	0.2985548	6.6989381	Trash & Recycling
Lexington Avenue	Fair Haven Heights	4	0.5997140	6.6698465	Trash & Recycling
Howard Avenue	Hill	5	0.7518806	6.6499924	Trash & Recycling
Del Rio Drive	Fair Haven	1	0.1509231	6.6258929	Trash & Recycling
Curtis Drive	Westville	3	0.4545375	6.6001156	Trash & Recycling
Arch Street	Hill	1	0.1525654	6.5545676	Trash & Recycling
Vernon Street	Hill	1	0.1548000	6.4599501	Trash & Recycling
Vernon Street	Hill	1	0.1548000	6.4599501	Trash & Recycling
East Street	Wooster Square/Mill River	2	0.3109830	6.4312195	Trash & Recycling
East Street	Wooster Square/Mill River	2	0.3109830	6.4312195	Trash & Recycling
Norton Street	Beaver Hills	1	0.1578577	6.3348179	Trash & Recycling
Norton Street	Beaver Hills	1	0.1578577	6.3348179	Trash & Recycling
Fountain Terrace	Westville	1	0.1580052	6.3289069	Trash & Recycling
Fountain Terrace	Westville	1	0.1580052	6.3289069	Trash & Recycling
Frances Hunter Drive	Dixwell	1	0.1585803	6.3059544	Trash & Recycling
Bellevue Road	Beaver Hills	2	0.3176761	6.2957204	Trash & Recycling
Bellevue Road	Beaver Hills	2	0.3176761	6.2957204	Trash & Recycling
Lakeview Terrace	Westville	1	0.1600388	6.2484843	Trash & Recycling
Henry Street	Dixwell	4	0.6402459	6.2475994	Trash & Recycling
Stimson Road	Beaver Hills	1	0.1601223	6.2452275	Trash & Recycling
Poplar Street	Fair Haven	2	0.3208611	6.2332273	Trash & Recycling

street_name	neighborhood	n_issues	street_length	issues_per_mile	request_type
Tilton Street	Dixwell	1	0.1608027	6.2187994	Trash & Recycling
Wooster Street	Wooster Square/Mill River	3	0.4859004	6.1741049	Trash & Recycling
State Street	Downtown	4	0.6486321	6.1668241	Trash & Recycling
Lake Place	Dixwell	1	0.1629253	6.1377822	Trash & Recycling
Laurel Road	Westville	1	0.1630568	6.1328327	Trash & Recycling
Hemingway Place	Quinnipiac	1	0.1631046	6.1310350	Trash & Recycling
Beacon Avenue	Annex	1	0.1649036	6.0641489	Trash & Recycling
Winthrop Avenue	Beaver Hills	2	0.3315126	6.0329537	Trash & Recycling
Winthrop Avenue	Beaver Hills	2	0.3315126	6.0329537	Trash & Recycling
Concord Street	East Shore	3	0.4973774	6.0316368	Trash & Recycling
Dwight Street	Dwight	2	0.3353290	5.9642919	Trash & Recycling
Roydon Road	Beaver Hills	1	0.1686189	5.9305326	Trash & Recycling
Melrose Drive	Quinnipiac	1	0.1694201	5.9024868	Trash & Recycling
Fournier Street	Beaver Hills	1	0.1696728	5.8936949	Trash & Recycling
Downing Street	Fair Haven	1	0.1697196	5.8920722	Trash & Recycling
Townsend Avenue	Annex	2	0.3407540	5.8693360	Trash & Recycling
Saltonstall Avenue	Fair Haven	4	0.6818528	5.8663686	Trash & Recycling
East Pearl Street	Fair Haven	1	0.1705197	5.8644237	Trash & Recycling
Daggett Street	Hill	1	0.1712316	5.8400436	Trash & Recycling
Hallock Avenue	Hill	1	0.1719505	5.8156260	Trash & Recycling
Hallock Avenue	Hill	1	0.1719505	5.8156260	Trash & Recycling
Crofton Street	Annex	1	0.1744649	5.7318131	Trash & Recycling
Nicoll Street	East Rock	2	0.3493867	5.7243171	Trash & Recycling
Florence Avenue	East Shore	1	0.1747578	5.7222037	Trash & Recycling
Willard Street	Westville	3	0.5263154	5.7000041	Trash & Recycling
Glen Haven Road	Quinnipiac	3	0.5271026	5.6914920	Trash & Recycling
State Street	Wooster Square/Mill River	2	0.3524380	5.6747574	Trash & Recycling
Eld Street	Downtown	1	0.1776704	5.6284003	Trash & Recycling
Grafton Street	Fair Haven	3	0.5334183	5.6241038	Trash & Recycling
Chapel Street	Downtown	6	1.0692090	5.6116250	Trash & Recycling
Humphrey Street	East Rock	3	0.5382259	5.5738680	Trash & Recycling
Bristol Street	Dixwell	2	0.3610569	5.5392927	Trash & Recycling
Eastern Street	Fair Haven Heights	2	0.3622149	5.5215844	Trash & Recycling
Brownell Street	Edgewood	1	0.1814070	5.5124675	Trash & Recycling
Ward Street	Hill	1	0.1817997	5.5005582	Trash & Recycling
South End Road	East Shore	1	0.1836495	5.4451562	Trash & Recycling
Whalley Avenue	Westville	3	0.5515371	5.4393437	Trash & Recycling
Winthrop Avenue	Edgewood	1	0.1845038	5.4199419	Trash & Recycling
Elm Street	Dwight	4	0.7384336	5.4168713	Trash & Recycling
James Street	Fair Haven	2	0.3708896	5.3924408	Trash & Recycling
Daisy Street	Newhallville	1	0.1874729	5.3341043	Trash & Recycling
West Ivy Street	Newhallville	1	0.1913715	5.2254388	Trash & Recycling
West Hazel Street	Newhallville	1	0.1914355	5.2236928	Trash & Recycling
Hazel Street	Newhallville	3	0.5753380	5.2143263	Trash & Recycling
Bishop Street	East Rock	3	0.5907038	5.0786878	Trash & Recycling
Rock Creek Road	Amity	2	0.3951398	5.0615001	Trash & Recycling
Judwin Avenue	Westville	3	0.5927162	5.0614439	Trash & Recycling
Edgewood Avenue	Edgewood	8	1.5831569	5.0531948	Trash & Recycling
Shelton Avenue	Newhallville	2	0.3973607	5.0332104	Trash & Recycling
Lexington Avenue	Fair Haven Heights	3	0.5997140	5.0023848	Trash & Recycling
Chapel Street	Edgewood	3	0.5999659	5.0002844	Trash & Recycling
Chapel Street	Edgewood	3	0.5999659	5.0002844	Trash & Recycling
Hobart Street	Edgewood	1	0.2008622	4.9785388	Trash & Recycling
Soundview Terrace	East Shore	1	0.2018778	4.9534914	Trash & Recycling
Lawncrest Road	Amity	2	0.4109376	4.8669189	Trash & Recycling
Orchard Street	Dwight	1	0.2057226	4.8609135	Trash & Recycling
Orchard Street	Dwight	1	0.2057226	4.8609135	Trash & Recycling
Parkside Drive	Amity	1	0.2059510	4.8555228	Trash & Recycling
Pendleton Street	Edgewood	1	0.2065789	4.8407662	Trash & Recycling
Canner Street	East Rock	3	0.6225430	4.8189439	Trash & Recycling
Winchester Avenue	Dixwell	1	0.2075273	4.8186422	Trash & Recycling
Monroe Street	Fair Haven	1	0.2076276	4.8163157	Trash & Recycling
Monroe Street	Fair Haven	1	0.2076276	4.8163157	Trash & Recycling
Monroe Street	Fair Haven	1	0.2076276	4.8163157	Trash & Recycling

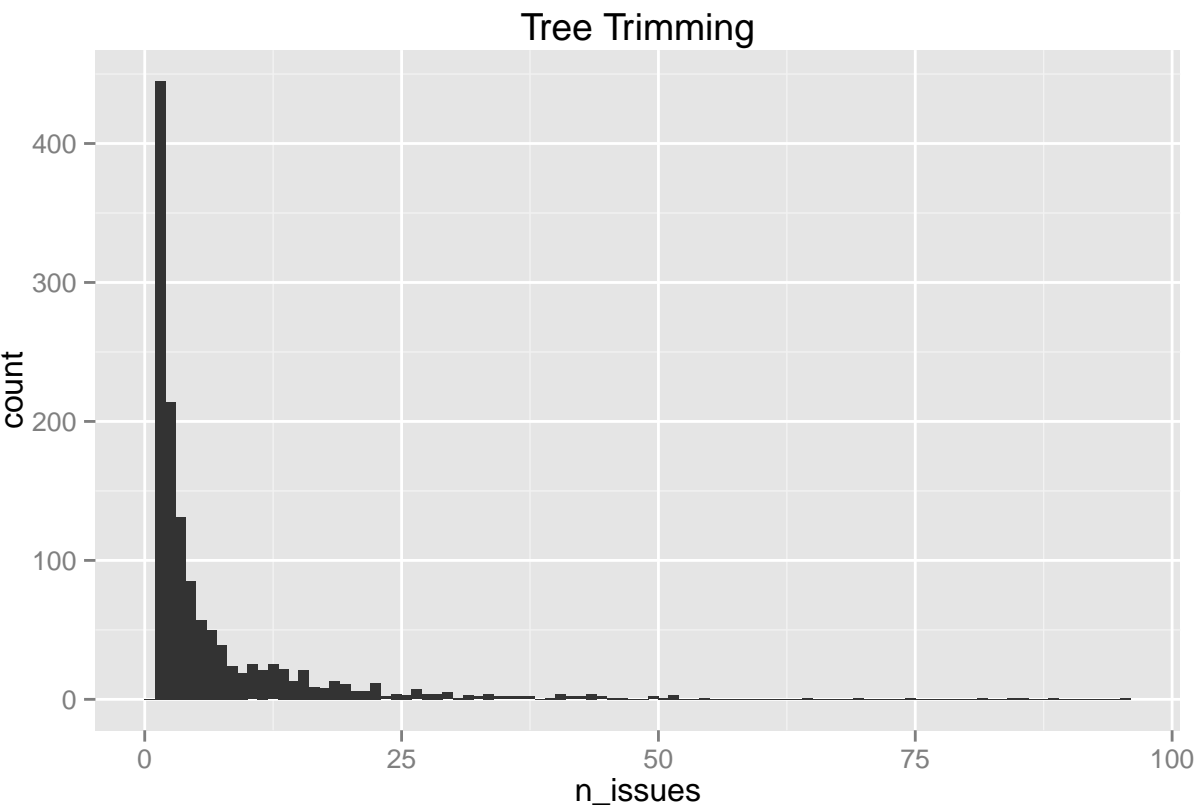
street_name	neighborhood	n_issues	street_length	issues_per_mile	request_type
Townsend Terrace	East Shore	2	0.4158746	4.8091417	Trash & Recycling
Goffe Terrace	Beaver Hills	3	0.6295469	4.7653318	Trash & Recycling
Woodward Avenue	Annex	2	0.4303357	4.6475340	Trash & Recycling
Edwards Street	East Rock	3	0.6522110	4.5997382	Trash & Recycling
Edwards Street	East Rock	3	0.6522110	4.5997382	Trash & Recycling
Green Hill Terrace	Amity	1	0.2174093	4.5996196	Trash & Recycling
Read Street	Newhallville	2	0.4366729	4.5800868	Trash & Recycling
Crown Street	Downtown	4	0.8791276	4.5499652	Trash & Recycling
Springside Avenue	West Rock	2	0.4417680	4.5272629	Trash & Recycling
Hemingway Street	Fair Haven Heights	2	0.4424296	4.5204932	Trash & Recycling
Mountain Road	Amity	1	0.2216511	4.5115946	Trash & Recycling
Mountain Road	Amity	1	0.2216511	4.5115946	Trash & Recycling
Whitney Avenue	Prospect Hill	1	0.2216697	4.5112175	Trash & Recycling
Englewood Drive	Westville	1	0.2216909	4.5107842	Trash & Recycling
Portsea Street	Hill	2	0.4491265	4.4530880	Trash & Recycling
2nd Street	Hill	1	0.2257039	4.4305845	Trash & Recycling
Elmwood Road	Westville	1	0.2258883	4.4269670	Trash & Recycling
Warwick Street	Annex	1	0.2263308	4.4183107	Trash & Recycling
Edgewood Avenue	Dwight	3	0.6831305	4.3915478	Trash & Recycling
County Street	Dixwell	1	0.2289977	4.3668554	Trash & Recycling
Emily Road	Quinnipiac	1	0.2318818	4.3125428	Trash & Recycling
Brewster Street	Newhallville	1	0.2337633	4.2778307	Trash & Recycling
Brewster Street	Newhallville	1	0.2337633	4.2778307	Trash & Recycling
Norton Parkway	Beaver Hills	4	0.9471054	4.2233947	Trash & Recycling
Nash Street	East Rock	1	0.2373071	4.2139488	Trash & Recycling
Stanley Street	Edgewood	1	0.2378528	4.2042815	Trash & Recycling
Hervey Street	East Shore	1	0.2409162	4.1508205	Trash & Recycling
Wooster Street	Wooster Square/Mill River	2	0.4859004	4.1160700	Trash & Recycling
Fort Hale Road	East Shore	3	0.7290797	4.1147764	Trash & Recycling
Rock Street	East Rock	1	0.2431253	4.1131056	Trash & Recycling
Atwater Street	Fair Haven	1	0.2431367	4.1129127	Trash & Recycling
Cottage Street	East Rock	2	0.4867059	4.1092577	Trash & Recycling
Alston Avenue	Westville	1	0.2456260	4.0712305	Trash & Recycling
Westminster Street	Quinnipiac	1	0.2470325	4.0480505	Trash & Recycling
Kneeland Road	East Shore	1	0.2473367	4.0430721	Trash & Recycling
Ashmun Street	Dixwell	1	0.2479984	4.0322842	Trash & Recycling
Frederick Street	Amity	1	0.2507044	3.9887614	Trash & Recycling
Quinnipiac Avenue	Annex	1	0.2533323	3.9473853	Trash & Recycling
Chapel Street	Wooster Square/Mill River	4	1.0136879	3.9459878	Trash & Recycling
Clark Street	East Rock	1	0.2535524	3.9439575	Trash & Recycling
Clark Street	East Rock	1	0.2535524	3.9439575	Trash & Recycling
George Street	Dwight	1	0.2555403	3.9132773	Trash & Recycling
Harper Avenue	Amity	1	0.2555486	3.9131507	Trash & Recycling
Chatham Street	Fair Haven	3	0.7696219	3.8980179	Trash & Recycling
Seneca Road	Amity	1	0.2570471	3.8903380	Trash & Recycling
Seneca Road	Amity	1	0.2570471	3.8903380	Trash & Recycling
Sea Street	Hill	2	0.5185995	3.8565409	Trash & Recycling
Division Street	Newhallville	2	0.5201737	3.8448693	Trash & Recycling
Truman Street	Hill	1	0.2601054	3.8445949	Trash & Recycling
Admiral Street	Dixwell	1	0.2637342	3.7916967	Trash & Recycling
Pond Street	Newhallville	1	0.2664687	3.7527860	Trash & Recycling
Morse Place	East Shore	1	0.2678499	3.7334339	Trash & Recycling
Morse Place	East Shore	1	0.2678499	3.7334339	Trash & Recycling
West Park Avenue	Edgewood	1	0.2679796	3.7316277	Trash & Recycling
Summit Street	Fair Haven Heights	1	0.2704750	3.6972000	Trash & Recycling
Summit Street	Fair Haven Heights	1	0.2704750	3.6972000	Trash & Recycling
Pearl Street	East Rock	1	0.2708955	3.6914601	Trash & Recycling
Pope Street	East Shore	1	0.2720676	3.6755567	Trash & Recycling
Peck Street	Fair Haven	4	1.0892966	3.6720945	Trash & Recycling
South Water Street	Hill	1	0.2730207	3.6627262	Trash & Recycling
Kohary Drive	Westville	1	0.2739793	3.6499103	Trash & Recycling
Adeline Street	Hill	1	0.2741505	3.6476313	Trash & Recycling
Ivy Street	Newhallville	2	0.5532220	3.6151850	Trash & Recycling
Howe Street	Dwight	1	0.2791614	3.5821570	Trash & Recycling

street_name	neighborhood	n_issues	street_length	issues_per_mile	request_type
Dixwell Avenue	Dixwell	1	0.2801822	3.5691063	Trash & Recycling
Clinton Avenue	Fair Haven	1	0.2820954	3.5448995	Trash & Recycling
Westerleigh Road	Amity	1	0.2838442	3.5230600	Trash & Recycling
Westerleigh Road	Amity	1	0.2838442	3.5230600	Trash & Recycling
Ley Street	East Shore	1	0.2839210	3.5221067	Trash & Recycling
Fairmont Avenue	Annex	1	0.2844030	3.5161371	Trash & Recycling
Elm Street	Downtown	3	0.8568449	3.5012170	Trash & Recycling
Stevenson Road	Westville	2	0.5723197	3.4945502	Trash & Recycling
Sylvan Avenue	Hill	2	0.5747179	3.4799680	Trash & Recycling
Crown Street	Downtown	3	0.8791276	3.4124739	Trash & Recycling
Fairfield Street	Amity	3	0.8798249	3.4097695	Trash & Recycling
Knollwood Drive	Westville	1	0.2937009	3.4048246	Trash & Recycling
Knollwood Drive	Westville	1	0.2937009	3.4048246	Trash & Recycling
Munson Street	Dixwell	2	0.5891622	3.3946510	Trash & Recycling
Ramsdell Street	Amity	1	0.2945843	3.3946139	Trash & Recycling
Saint John Street	Wooster Square/Mill River	1	0.2985548	3.3494691	Trash & Recycling
Saint John Street	Wooster Square/Mill River	1	0.2985548	3.3494691	Trash & Recycling
Essex Street	Fair Haven Heights	1	0.2987891	3.3468424	Trash & Recycling
Marvelwood Drive	Westville	1	0.3018278	3.3131474	Trash & Recycling
Lighthouse Road	East Shore	2	0.6076743	3.2912366	Trash & Recycling
Bassett Street	Newhallville	3	0.9234430	3.2487117	Trash & Recycling
Park Street	Downtown	1	0.3078484	3.2483524	Trash & Recycling
Pond Lily Avenue	Amity	1	0.3099553	3.2262714	Trash & Recycling
Canner Street	East Rock	2	0.6225430	3.2126292	Trash & Recycling
Temple Street	Downtown	2	0.6225582	3.2125510	Trash & Recycling
Temple Street	Downtown	2	0.6225582	3.2125510	Trash & Recycling
Division Street	Prospect Hill	1	0.3133297	3.1915263	Trash & Recycling
Greene Street	Wooster Square/Mill River	1	0.3138814	3.1859167	Trash & Recycling
Hemlock Road	Westville	1	0.3148510	3.1761054	Trash & Recycling
Clay Street	Fair Haven	2	0.6344901	3.1521375	Trash & Recycling
Valley Street	Amity	2	0.6360963	3.1441780	Trash & Recycling
Valley Street	Amity	2	0.6360963	3.1441780	Trash & Recycling
State Street	East Rock	1	0.3186086	3.1386470	Trash & Recycling
State Street	East Rock	1	0.3186086	3.1386470	Trash & Recycling
Poplar Street	Fair Haven	1	0.3208611	3.1166137	Trash & Recycling
Maple Street	Edgewood	2	0.6464157	3.0939844	Trash & Recycling
Avon Street	East Rock	1	0.3236677	3.0895883	Trash & Recycling
State Street	Downtown	2	0.6486321	3.0834120	Trash & Recycling
Exchange Street	Fair Haven	3	0.9840836	3.0485213	Trash & Recycling
Carlisle Street	Hill	1	0.3322039	3.0101992	Trash & Recycling
Carlisle Street	Hill	1	0.3322039	3.0101992	Trash & Recycling
Sherman Avenue	Dixwell	1	0.3360421	2.9758180	Trash & Recycling
George Street	West River	2	0.6727236	2.9729894	Trash & Recycling
Lamberton Street	Hill	2	0.6740861	2.9669800	Trash & Recycling
Grand Avenue	Fair Haven	4	1.3560422	2.9497607	Trash & Recycling
Peat Meadow Road	Annex	1	0.3410343	2.9322566	Trash & Recycling
Mitchell Drive	East Rock	1	0.3423740	2.9207828	Trash & Recycling
English Street	Fair Haven	1	0.3424198	2.9203920	Trash & Recycling
Judson Avenue	West River	1	0.3439035	2.9077920	Trash & Recycling
Judson Avenue	West River	1	0.3439035	2.9077920	Trash & Recycling
Market Street	Fair Haven	1	0.3474226	2.8783385	Trash & Recycling
Market Street	Fair Haven	1	0.3474226	2.8783385	Trash & Recycling
Court Street	Downtown	1	0.3482619	2.8714022	Trash & Recycling
Court Street	Downtown	1	0.3482619	2.8714022	Trash & Recycling
Nicoll Street	East Rock	1	0.3493867	2.8621585	Trash & Recycling
Glenview Terrace	Amity	1	0.3508537	2.8501906	Trash & Recycling
State Street	Wooster Square/Mill River	1	0.3524380	2.8373787	Trash & Recycling
West Elm Street	Westville	2	0.7095281	2.8187749	Trash & Recycling
Lawrence Street	East Rock	2	0.7099764	2.8169950	Trash & Recycling
Parmelee Avenue	West River	1	0.3564732	2.8052597	Trash & Recycling
High Street	Downtown	1	0.3592231	2.7837855	Trash & Recycling
Cedar Street	Hill	1	0.3605580	2.7734790	Trash & Recycling
Cedar Street	Hill	1	0.3605580	2.7734790	Trash & Recycling
Kenny Drive	Quinnipiac	1	0.3701722	2.7014453	Trash & Recycling

street_name	neighborhood	n_issues	street_length	issues_per_mile	request_type
Foxon Hill Road	Quinnipiac	1	0.3707466	2.6972601	Trash & Recycling
West Street	Hill	1	0.3710308	2.6951943	Trash & Recycling
Dyer Street	Beaver Hills	2	0.7525483	2.6576367	Trash & Recycling
Dyer Street	Beaver Hills	2	0.7525483	2.6576367	Trash & Recycling
Diamond Street	Beaver Hills	1	0.3817897	2.6192428	Trash & Recycling
Smith Avenue	Quinnipiac	1	0.3818222	2.6190199	Trash & Recycling
Smith Avenue	Quinnipiac	1	0.3818222	2.6190199	Trash & Recycling
Orange Street	East Rock	2	0.7671879	2.6069233	Trash & Recycling
Orange Street	East Rock	2	0.7671879	2.6069233	Trash & Recycling
Burwell Street	Annex	1	0.3840501	2.6038271	Trash & Recycling
Prospect Street	Prospect Hill	1	0.3842830	2.6022488	Trash & Recycling
Prospect Street	Prospect Hill	1	0.3842830	2.6022488	Trash & Recycling
Lombard Street	Fair Haven	3	1.1650639	2.5749660	Trash & Recycling
Rock Creek Road	Amity	1	0.3951398	2.5307501	Trash & Recycling
Rock Creek Road	Amity	1	0.3951398	2.5307501	Trash & Recycling
Kimberly Avenue	Hill	1	0.3958840	2.5259922	Trash & Recycling
Huntington Street	Newhallville	1	0.3980714	2.5121123	Trash & Recycling
Ray Road	Westville	1	0.4009101	2.4943248	Trash & Recycling
Middletown Avenue	Fair Haven	1	0.4019779	2.4876990	Trash & Recycling
West Rock Avenue	Westville	1	0.4035379	2.4780820	Trash & Recycling
Frank Street	Hill	1	0.4057516	2.4645622	Trash & Recycling
Frank Street	Hill	1	0.4057516	2.4645622	Trash & Recycling
Elm Street	Edgewood	2	0.8212605	2.4352810	Trash & Recycling
Lawncrest Road	Amity	1	0.4109376	2.4334595	Trash & Recycling
Ellsworth Avenue	Beaver Hills	1	0.4252091	2.3517841	Trash & Recycling
Putnam Street	Hill	1	0.4254057	2.3506974	Trash & Recycling
George Street	Downtown	2	0.8539665	2.3420124	Trash & Recycling
College Street	Downtown	1	0.4274058	2.3396968	Trash & Recycling
Church Street	Downtown	1	0.4395389	2.2751117	Trash & Recycling
Lenox Street	Fair Haven Heights	1	0.4395843	2.2748765	Trash & Recycling
Lenox Street	Fair Haven Heights	1	0.4395843	2.2748765	Trash & Recycling
Fairfield Street	Amity	2	0.8798249	2.2731797	Trash & Recycling
Upton Terrace	East Shore	1	0.4403664	2.2708363	Trash & Recycling
Hemingway Street	Fair Haven Heights	1	0.4424296	2.2602466	Trash & Recycling
Canner Street	Prospect Hill	1	0.4435559	2.2545071	Trash & Recycling
Canner Street	Prospect Hill	1	0.4435559	2.2545071	Trash & Recycling
Chapel Street	Fair Haven	2	0.8931023	2.2393852	Trash & Recycling
Barnes Avenue	Quinnipiac	1	0.4487888	2.2282196	Trash & Recycling
Barnes Avenue	Quinnipiac	1	0.4487888	2.2282196	Trash & Recycling
Portsea Street	Hill	1	0.4491265	2.2265440	Trash & Recycling
Humphrey Street	Wooster Square/Mill River	1	0.4534891	2.2051244	Trash & Recycling
Quinnipiac Avenue	Quinnipiac	3	1.3831448	2.1689702	Trash & Recycling
Quinnipiac Avenue	Quinnipiac	3	1.3831448	2.1689702	Trash & Recycling
Gilbert Avenue	West River	1	0.4632152	2.1588239	Trash & Recycling
Westwood Road	Westville	1	0.4833635	2.0688366	Trash & Recycling
Cottage Street	East Rock	1	0.4867059	2.0546288	Trash & Recycling
Central Avenue	Westville	1	0.4902698	2.0396933	Trash & Recycling
Concord Street	East Shore	1	0.4973774	2.0105456	Trash & Recycling
Oliver Road	Westville	1	0.4975069	2.0100225	Trash & Recycling
Chapel Street	Westville	2	1.0007034	1.9985941	Trash & Recycling
Livingston Street	East Rock	1	0.5061122	1.9758464	Trash & Recycling
Chapel Street	Wooster Square/Mill River	2	1.0136879	1.9729939	Trash & Recycling
Linden Street	East Rock	1	0.5086579	1.9659581	Trash & Recycling
Sea Street	Hill	1	0.5185995	1.9282704	Trash & Recycling
Sea Street	Hill	1	0.5185995	1.9282704	Trash & Recycling
Willow Street	East Rock	2	1.0397909	1.9234636	Trash & Recycling
Willow Street	East Rock	2	1.0397909	1.9234636	Trash & Recycling
Cove Street	East Shore	1	0.5240122	1.9083524	Trash & Recycling
Willard Street	Westville	1	0.5263154	1.9000014	Trash & Recycling
Fountain Street	Amity	2	1.0550222	1.8956947	Trash & Recycling
Fountain Street	Amity	2	1.0550222	1.8956947	Trash & Recycling
Chapel Street	Downtown	2	1.0692090	1.8705417	Trash & Recycling
Trumbull Street	Downtown	1	0.5370371	1.8620687	Trash & Recycling
Yale Avenue	Westville	1	0.5402933	1.8508465	Trash & Recycling

street_name	neighborhood	n_issues	street_length	issues_per_mile	request_type
Rosette Street	Hill	1	0.5461249	1.8310829	Trash & Recycling
Ferry Street	Fair Haven	1	0.5579110	1.7924004	Trash & Recycling
Chapel Street	Dwight	1	0.5592869	1.7879911	Trash & Recycling
Chapel Street	Dwight	1	0.5592869	1.7879911	Trash & Recycling
Weybosset Street	Quinnipiac	1	0.5705584	1.7526690	Trash & Recycling
Weybosset Street	Quinnipiac	1	0.5705584	1.7526690	Trash & Recycling
Weybosset Street	Quinnipiac	1	0.5705584	1.7526690	Trash & Recycling
Stevenson Road	Westville	1	0.5723197	1.7472751	Trash & Recycling
Stevenson Road	Westville	1	0.5723197	1.7472751	Trash & Recycling
Hazel Street	Newhallville	1	0.5753380	1.7381088	Trash & Recycling
Hazel Street	Newhallville	1	0.5753380	1.7381088	Trash & Recycling
Woodward Avenue	East Shore	1	0.5838340	1.7128157	Trash & Recycling
Munson Street	Dixwell	1	0.5891622	1.6973255	Trash & Recycling
Munson Street	Dixwell	1	0.5891622	1.6973255	Trash & Recycling
Judwin Avenue	Westville	1	0.5927162	1.6871480	Trash & Recycling
Fountain Street	Westville	2	1.2172971	1.6429842	Trash & Recycling
Goffe Terrace	Beaver Hills	1	0.6295469	1.5884439	Trash & Recycling
Goffe Terrace	Beaver Hills	1	0.6295469	1.5884439	Trash & Recycling
Fitch Street	Beaver Hills	1	0.6306368	1.5856987	Trash & Recycling
Clay Street	Fair Haven	1	0.6344901	1.5760688	Trash & Recycling
Maple Street	Edgewood	1	0.6464157	1.5469922	Trash & Recycling
Columbus Avenue	Hill	2	1.3543179	1.4767582	Trash & Recycling
Columbus Avenue	Hill	2	1.3543179	1.4767582	Trash & Recycling
Grand Avenue	Fair Haven	2	1.3560422	1.4748804	Trash & Recycling
Grand Avenue	Fair Haven	2	1.3560422	1.4748804	Trash & Recycling
Saltonstall Avenue	Fair Haven	1	0.6818528	1.4665922	Trash & Recycling
Derby Avenue	West River	1	0.7036537	1.4211537	Trash & Recycling
Derby Avenue	West River	1	0.7036537	1.4211537	Trash & Recycling
West Elm Street	Westville	1	0.7095281	1.4093875	Trash & Recycling
Lawrence Street	East Rock	1	0.7099764	1.4084975	Trash & Recycling
Conrad Drive	Westville	1	0.7235530	1.3820688	Trash & Recycling
Fort Hale Road	East Shore	1	0.7290797	1.3715921	Trash & Recycling
Burr Street	East Shore	1	0.7299805	1.3698997	Trash & Recycling
Clifton Street	Fair Haven Heights	1	0.7734665	1.2928809	Trash & Recycling
Huntington Street	Prospect Hill	1	0.7780186	1.2853163	Trash & Recycling
Huntington Street	Prospect Hill	1	0.7780186	1.2853163	Trash & Recycling
Grand Avenue	Wooster Square/Mill River	1	0.7896551	1.2663756	Trash & Recycling
Grand Avenue	Wooster Square/Mill River	1	0.7896551	1.2663756	Trash & Recycling
Grand Avenue	Wooster Square/Mill River	1	0.7896551	1.2663756	Trash & Recycling
Middletown Avenue	Quinnipiac	2	1.6784178	1.1915984	Trash & Recycling
Washington Avenue	Hill	1	0.8682067	1.1517995	Trash & Recycling
Chapel Street	Fair Haven	1	0.8931023	1.1196926	Trash & Recycling
Pine Street	Fair Haven	1	0.8963490	1.1156369	Trash & Recycling
Pine Street	Fair Haven	1	0.8963490	1.1156369	Trash & Recycling
Edgewood Avenue	Westville	1	0.9198778	1.0871009	Trash & Recycling
Edgewood Avenue	Westville	1	0.9198778	1.0871009	Trash & Recycling
Whalley Avenue	Amity	1	0.9397124	1.0641554	Trash & Recycling
Whalley Avenue	Amity	1	0.9397124	1.0641554	Trash & Recycling
Exchange Street	Fair Haven	1	0.9840836	1.0161738	Trash & Recycling
Russell Street	Fair Haven Heights	1	1.0493334	0.9529860	Trash & Recycling
Russell Street	Fair Haven Heights	1	1.0493334	0.9529860	Trash & Recycling
Chapel Street	Downtown	1	1.0692090	0.9352708	Trash & Recycling
Long Wharf Drive	Long Wharf	1	1.2041590	0.8304551	Trash & Recycling
Fountain Street	Westville	1	1.2172971	0.8214921	Trash & Recycling
Middletown Avenue	Quinnipiac	1	1.6784178	0.5957992	Trash & Recycling
Bishop Street	Downtown	1	NA	NA	Trash & Recycling
Bradley Street	Hill	1	NA	NA	Trash & Recycling
Dewitt Street	Long Wharf	1	NA	NA	Trash & Recycling
Dixwell Avenue	Hill	1	NA	NA	Trash & Recycling
Dyer Street	Downtown	1	NA	NA	Trash & Recycling
Fountain Street	Hill	1	NA	NA	Trash & Recycling
Front Street	Downtown	1	NA	NA	Trash & Recycling
Hilltop Road	West Rock	1	NA	NA	Trash & Recycling
Main Street	Annex	1	NA	NA	Trash & Recycling

street_name	neighborhood	n_issues	street_length	issues_per_mile	request_type
Oliver Road	Annex	1	NA	NA	Trash & Recycling
Orange Street	Long Wharf	1	NA	NA	Trash & Recycling
Sea Street	Long Wharf	1	NA	NA	Trash & Recycling
Sherman Avenue	Edgewood	2	NA	NA	Trash & Recycling
State Street		1	NA	NA	Trash & Recycling
Warwick Street	Fair Haven Heights	1	NA	NA	Trash & Recycling
Warwick Street	Fair Haven Heights	3	NA	NA	Trash & Recycling
Whalley Avenue	Dixwell	1	NA	NA	Trash & Recycling



street_name	neighborhood	n_issues	street_length	issues_per_mile	request_type
Mansfield Street	Downtown	5	0.0006412	7798.0959188	Tree Trimming
Mansfield Street	Downtown	5	0.0006412	7798.0959188	Tree Trimming
Winchester Avenue	Downtown	3	0.0013162	2279.2558581	Tree Trimming
Mansfield Street	Downtown	1	0.0006412	1559.6191838	Tree Trimming
Olive Street	Wooster Square/Mill River	13	0.0236420	549.8697678	Tree Trimming
Orchard Street	Newhallville	2	0.0038509	519.3619337	Tree Trimming
Hughes Place	Wooster Square/Mill River	11	0.0227045	484.4854483	Tree Trimming
Lewis Street	Fair Haven	14	0.0293926	476.3098852	Tree Trimming
Hallock Avenue	Long Wharf	15	0.0344343	435.6126876	Tree Trimming
West Prospect Street	Amity	22	0.0511811	429.8463765	Tree Trimming
Pardee Place	Amity	6	0.0156728	382.8288163	Tree Trimming
Brown Street	Wooster Square/Mill River	14	0.0407280	343.7441012	Tree Trimming
Mansion Street	East Shore	20	0.0602345	332.0356868	Tree Trimming
Huntington Avenue	Annex	32	0.1180665	271.0336106	Tree Trimming
Mansfield Street	Dixwell	28	0.1081169	258.9788994	Tree Trimming
Rock Creek Road	West Rock	1	0.0040784	245.1931006	Tree Trimming
Dixwell Avenue	Downtown	4	0.0170455	234.6658825	Tree Trimming
Hyde Street	East Shore	32	0.1399378	228.6730988	Tree Trimming
Vista Terrace	Westville	29	0.1280661	226.4454961	Tree Trimming
Cedar Street	Long Wharf	6	0.0269238	222.8510243	Tree Trimming
Blatchley Avenue	Fair Haven	81	0.3811083	212.5380239	Tree Trimming
Greenwood Street	West River	19	0.0912420	208.2374177	Tree Trimming
Dayton Street	Amity	6	0.0301614	198.9295379	Tree Trimming
Newhall Street	Newhallville	51	0.2573993	198.1357310	Tree Trimming
Hobart Street	Edgewood	39	0.2008622	194.1630117	Tree Trimming
Greenwich Avenue	Hill	43	0.2219064	193.7754360	Tree Trimming
Pardee Place	Amity	3	0.0156728	191.4144082	Tree Trimming



street_name	neighborhood	n_issues	street_length	issues_per_mile	request_type
Button Street	Hill	22	0.1170219	187.9989970	Tree Trimming
Lincoln Street	East Rock	8	0.0429930	186.0767801	Tree Trimming
Kneeland Road	East Shore	46	0.2473367	185.9813187	Tree Trimming
Tolli Terrace	East Shore	22	0.1216162	180.8969249	Tree Trimming
Clinton Avenue	Fair Haven	49	0.2820954	173.7000731	Tree Trimming
Spring Street	Hill	4	0.0237186	168.6436705	Tree Trimming
Orchard Street	Dixwell	51	0.3026640	168.5036608	Tree Trimming
Butler Street	Newhallville	24	0.1445040	166.0853519	Tree Trimming
Elizabeth Ann Drive	East Shore	22	0.1353908	162.4925574	Tree Trimming
Grace Street	East Rock	18	0.1112883	161.7420933	Tree Trimming
Plymouth Street	Hill	28	0.1755070	159.5378048	Tree Trimming
Maltby Place	Fair Haven	6	0.0377200	159.0668941	Tree Trimming
Winchester Avenue	Dixwell	33	0.2075273	159.0151940	Tree Trimming
Porter Street	West River	15	0.0951061	157.7185407	Tree Trimming
Ferry Street	Fair Haven	85	0.5579110	152.3540365	Tree Trimming
Edgehill Road	Prospect Hill	21	0.1378383	152.3523990	Tree Trimming
Dixwell Avenue	Newhallville	42	0.2788937	150.5950321	Tree Trimming
Saint John Street	Wooster Square/Mill River	44	0.2985548	147.3766383	Tree Trimming
Lyon Street	Wooster Square/Mill River	27	0.1832697	147.3238409	Tree Trimming
Arch Street	Hill	22	0.1525654	144.2004877	Tree Trimming
Anthony Drive	East Shore	5	0.0349872	142.9093127	Tree Trimming
Osborn Street	Wooster Square/Mill River	3	0.0213085	140.7889461	Tree Trimming
Whalley Avenue	Downtown	3	0.0213219	140.7001891	Tree Trimming
Upson Terrace	Annex	11	0.0804239	136.7752889	Tree Trimming
West Prospect Street	Amity	7	0.0511811	136.7693016	Tree Trimming
Shelton Avenue	Newhallville	54	0.3973607	135.8966806	Tree Trimming
Dwight Street	West River	5	0.0370083	135.1046760	Tree Trimming
Truman Street	Hill	35	0.2601054	134.5608223	Tree Trimming
Shelton Avenue	Dixwell	1	0.0074493	134.2413902	Tree Trimming
Colonial Place	Westville	4	0.0299713	133.4611870	Tree Trimming
Bright Street	Fair Haven	11	0.0828362	132.7921235	Tree Trimming
Hughes Place	Wooster Square/Mill River	3	0.0227045	132.1323950	Tree Trimming
White Street	Hill	18	0.1377638	130.6584329	Tree Trimming
Orchard Street	West River	14	0.1082599	129.3183679	Tree Trimming
Atwater Street	Fair Haven	31	0.2431367	127.5002943	Tree Trimming
Dorman Street	Newhallville	29	0.2283221	127.0135498	Tree Trimming
Winthrop Avenue	Beaver Hills	42	0.3315126	126.6920286	Tree Trimming
Hurlburt Street	Hill	16	0.1269610	126.0229785	Tree Trimming
Rosewood Avenue	Fair Haven Heights	14	0.1120488	124.9455601	Tree Trimming
Orange Street	East Rock	95	0.7671879	123.8288564	Tree Trimming
Stevens Street	Hill	17	0.1393639	121.9828127	Tree Trimming
Young Street	Beaver Hills	11	0.0923668	119.0904453	Tree Trimming
Auburn Street	West River	4	0.0339810	117.7129111	Tree Trimming
Haven Street	Fair Haven	11	0.0959963	114.5877668	Tree Trimming
Beverly Road	Amity	26	0.2312253	112.4444322	Tree Trimming
Sherland Avenue	Fair Haven Heights	13	0.1156844	112.3746847	Tree Trimming
Dixwell Avenue	Dixwell	31	0.2801822	110.6422959	Tree Trimming
Asylum Street	Hill	11	0.0997058	110.3245887	Tree Trimming
Lynwood Place	Downtown	8	0.0741889	107.8328242	Tree Trimming
Colony Road	Beaver Hills	33	0.3082192	107.0666544	Tree Trimming
Shelter Street	Fair Haven	4	0.0375900	106.4111970	Tree Trimming
Mechanic Street	East Rock	21	0.1973588	106.4051833	Tree Trimming
East Pearl Street	Fair Haven	18	0.1705197	105.5596265	Tree Trimming
Richard Street	Fair Haven	3	0.0285973	104.9051018	Tree Trimming
Winthrop Avenue	West River	15	0.1448926	103.5249778	Tree Trimming
Parker Place	East Shore	26	0.2534893	102.5684160	Tree Trimming
Elm Street	Edgewood	84	0.8212605	102.2818000	Tree Trimming
Alston Avenue	Westville	25	0.2456260	101.7807635	Tree Trimming
Elm Street	Dwight	74	0.7384336	100.2121189	Tree Trimming
West Ivy Street	Newhallville	19	0.1913715	99.2833374	Tree Trimming
Ann Street	Hill	15	0.1514036	99.0729412	Tree Trimming
Read Street	Newhallville	43	0.4366729	98.4718663	Tree Trimming
Alden Avenue	Westville	41	0.4243344	96.6219161	Tree Trimming
Foster Street	East Rock	35	0.3627332	96.4896538	Tree Trimming

street_name	neighborhood	n_issues	street_length	issues_per_mile	request_type
Dover Street	Fair Haven	33	0.3421907	96.4374577	Tree Trimming
Linden Street	East Rock	49	0.5086579	96.3319448	Tree Trimming
Warren Street	Wooster Square/Mill River	6	0.0626054	95.8384076	Tree Trimming
Willis Street	Newhallville	24	0.2512949	95.5053204	Tree Trimming
Beers Street	Dwight	13	0.1368874	94.9685361	Tree Trimming
Davis Street	Amity	12	0.1265928	94.7921120	Tree Trimming
Osborn Avenue	Beaver Hills	34	0.3592668	94.6371956	Tree Trimming
Hotchkiss Street	Edgewood	6	0.0634358	94.5838404	Tree Trimming
Nicoll Street	East Rock	33	0.3493867	94.4512318	Tree Trimming
Vine Street	Hill	2	0.0211825	94.4176066	Tree Trimming
Vine Street	Hill	2	0.0211825	94.4176066	Tree Trimming
Ellsworth Avenue	Beaver Hills	40	0.4252091	94.0713645	Tree Trimming
Marvel Road	Westville	12	0.1276762	93.9877550	Tree Trimming
Victory Drive	Amity	15	0.1596160	93.9755157	Tree Trimming
Carmel Street	Beaver Hills	12	0.1279147	93.8125337	Tree Trimming
Greenwood Street	Hill	3	0.0320115	93.7161791	Tree Trimming
Stimson Road	Beaver Hills	15	0.1601223	93.6784123	Tree Trimming
Nelson Street	East Shore	12	0.1281936	93.6084229	Tree Trimming
Kimberly Avenue	Hill	37	0.3958840	93.4617112	Tree Trimming
Horsley Avenue	East Shore	4	0.0430220	92.9756548	Tree Trimming
Norton Parkway	Beaver Hills	88	0.9471054	92.9146836	Tree Trimming
Everit Street	East Rock	26	0.2798885	92.8941446	Tree Trimming
Dickerman Street	Dixwell	22	0.2394817	91.8650403	Tree Trimming
West Rock Avenue	Westville	36	0.4035379	89.2109516	Tree Trimming
Watson Street	Newhallville	7	0.0784900	89.1833680	Tree Trimming
Livingston Street	East Rock	45	0.5061122	88.9130897	Tree Trimming
Orchard Street	Hill	13	0.1466833	88.6263345	Tree Trimming
Downing Street	Fair Haven	15	0.1697196	88.3810835	Tree Trimming
Howe Street	Downtown	5	0.0571212	87.5332320	Tree Trimming
Orchard Street	Dwight	18	0.2057226	87.4964432	Tree Trimming
Sherman Avenue	West River	15	0.1714407	87.4937949	Tree Trimming
Barnett Street	Westville	12	0.1385054	86.6392161	Tree Trimming
Avon Street	East Rock	28	0.3236677	86.5084711	Tree Trimming
Bellevue Road	Beaver Hills	27	0.3176761	84.9922258	Tree Trimming
Spring Street	Hill	2	0.0237186	84.3218352	Tree Trimming
Spring Street	Hill	2	0.0237186	84.3218352	Tree Trimming
Pendleton Street	Edgewood	17	0.2065789	82.2930249	Tree Trimming
Central Avenue	Westville	40	0.4902698	81.5877320	Tree Trimming
Lakeview Terrace	Westville	13	0.1600388	81.2302954	Tree Trimming
Palmieri Avenue	Quinnipiac	9	0.1117958	80.5039122	Tree Trimming
Concord Street	East Shore	40	0.4973774	80.4218235	Tree Trimming
Downes Street	Hill	3	0.0378231	79.3165943	Tree Trimming
Hervey Street	East Shore	19	0.2409162	78.8655900	Tree Trimming
Kossuth Street	Hill	8	0.1016035	78.7374585	Tree Trimming
County Street	Dixwell	18	0.2289977	78.6033979	Tree Trimming
State Street	East Rock	25	0.3186086	78.4661762	Tree Trimming
Bradley Street	East Rock	3	0.0382562	78.4186910	Tree Trimming
Carlisle Street	Hill	26	0.3322039	78.2651785	Tree Trimming
Ferry Street	Annex	1	0.0128029	78.1074460	Tree Trimming
Fiore Street	Quinnipiac	7	0.0896859	78.0501489	Tree Trimming
Miller Street	West River	2	0.0258352	77.4137160	Tree Trimming
Miller Street	West River	2	0.0258352	77.4137160	Tree Trimming
Sheldon Terrace	Prospect Hill	9	0.1184801	75.9621124	Tree Trimming
Fountain Terrace	Westville	12	0.1580052	75.9468825	Tree Trimming
Young Street	Beaver Hills	7	0.0923668	75.7848288	Tree Trimming
Upson Terrace	Annex	6	0.0804239	74.6047031	Tree Trimming
Garden Street	Dwight	4	0.0539010	74.2101140	Tree Trimming
Hopkins Drive	East Shore	3	0.0405178	74.0414740	Tree Trimming
Mead Street	West River	5	0.0682377	73.2733087	Tree Trimming
Farren Avenue	Annex	9	0.1280419	70.2895011	Tree Trimming
Norton Street	Beaver Hills	11	0.1578577	69.6829965	Tree Trimming
Poplar Street	Fair Haven	22	0.3208611	68.5655007	Tree Trimming
Cassius Street	Hill	10	0.1461879	68.4051197	Tree Trimming
Diamond Street	Beaver Hills	26	0.3817897	68.1003130	Tree Trimming

street_name	neighborhood	n_issues	street_length	issues_per_mile	request_type
Pond Street	Newhallville	18	0.2664687	67.5501476	Tree Trimming
Eld Street	Downtown	12	0.1776704	67.5408038	Tree Trimming
Monroe Street	Fair Haven	14	0.2076276	67.4284197	Tree Trimming
West Park Avenue	Edgewood	18	0.2679796	67.1692992	Tree Trimming
Maltby Street	Fair Haven	7	0.1048278	66.7761941	Tree Trimming
Beacon Avenue	Annex	11	0.1649036	66.7056374	Tree Trimming
Howard Avenue	Hill	50	0.7518806	66.4999238	Tree Trimming
Anthony Street	Amity	10	0.1532072	65.2710900	Tree Trimming
Roydon Road	Beaver Hills	11	0.1686189	65.2358583	Tree Trimming
Prospect Street	Prospect Hill	25	0.3842830	65.0562203	Tree Trimming
Mansfield Street	Dixwell	7	0.1081169	64.7447249	Tree Trimming
Ridge Street	East Rock	7	0.1081251	64.7398274	Tree Trimming
Vernon Street	Hill	10	0.1548000	64.5995008	Tree Trimming
Judson Avenue	West River	22	0.3439035	63.9714246	Tree Trimming
Pardee Place	Amity	1	0.0156728	63.8048027	Tree Trimming
Westerleigh Road	Amity	18	0.2838442	63.4150793	Tree Trimming
Oakley Street	Annex	9	0.1421289	63.3227978	Tree Trimming
View Street	East Rock	7	0.1120052	62.4970998	Tree Trimming
Greenwood Street	Hill	2	0.0320115	62.4774527	Tree Trimming
Spencer Place	Westville	5	0.0806654	61.9844691	Tree Trimming
Myron Street	East Shore	20	0.3229276	61.9333940	Tree Trimming
Lexington Avenue	Fair Haven Heights	37	0.5997140	61.6960797	Tree Trimming
Kneeland Road	Annex	3	0.0486570	61.6561303	Tree Trimming
Elaine Terrace	Annex	6	0.0973232	61.6502421	Tree Trimming
Artizan Street	Downtown	4	0.0650558	61.4856867	Tree Trimming
Ira Street	East Shore	3	0.0490369	61.1784465	Tree Trimming
Russell Street	Fair Haven Heights	64	1.0493334	60.9911030	Tree Trimming
Woodward Avenue	Annex	26	0.4303357	60.4179419	Tree Trimming
Goffe Street	Dixwell	43	0.7134917	60.2669958	Tree Trimming
Girard Avenue	East Shore	22	0.3667646	59.9839719	Tree Trimming
Cleveland Road	Westville	29	0.4858063	59.6945708	Tree Trimming
James Street	Fair Haven	22	0.3708896	59.3168491	Tree Trimming
Morris Avenue	East Shore	7	0.1185613	59.0411880	Tree Trimming
Nash Street	East Rock	14	0.2373071	58.9952836	Tree Trimming
Auburn Street	West River	2	0.0339810	58.8564555	Tree Trimming
Whittlesey Avenue	Beaver Hills	6	0.1033689	58.0445278	Tree Trimming
Prospect Avenue	Annex	3	0.0517134	58.0120339	Tree Trimming
Nicoll Street	East Rock	20	0.3493867	57.2431708	Tree Trimming
Willard Street	Westville	30	0.5263154	57.0000408	Tree Trimming
Redfield Street	Hill	7	0.1229751	56.9220981	Tree Trimming
Admiral Street	Dixwell	15	0.2637342	56.8754502	Tree Trimming
Chatham Street	Fair Haven	43	0.7696219	55.8715903	Tree Trimming
Townsend Avenue	Annex	19	0.3407540	55.7586923	Tree Trimming
Whitney Avenue	East Rock	21	0.3779844	55.5578451	Tree Trimming
Park Street	Downtown	17	0.3078484	55.2219906	Tree Trimming
Nash Street	East Rock	13	0.2373071	54.7813347	Tree Trimming
Lander Street	Newhallville	4	0.0732855	54.5810870	Tree Trimming
Bradley Street	Downtown	18	0.3305096	54.4613573	Tree Trimming
Lines Street	Hill	4	0.0736415	54.3171739	Tree Trimming
Winthrop Avenue	Edgewood	10	0.1845038	54.1994188	Tree Trimming
Hervey Street	East Shore	13	0.2409162	53.9606668	Tree Trimming
Hillside Avenue	Annex	8	0.1500292	53.3229428	Tree Trimming
Sheffield Avenue	Prospect Hill	10	0.1877586	53.2598781	Tree Trimming
Saint Ronan Street	Prospect Hill	14	0.2629210	53.2479438	Tree Trimming
Maltby Place	Fair Haven	2	0.0377200	53.0222980	Tree Trimming
Cora Street	East Shore	3	0.0566914	52.9181184	Tree Trimming
Ashmun Street	Dixwell	13	0.2479984	52.4196940	Tree Trimming
Lenox Street	Fair Haven Heights	23	0.4395843	52.3221584	Tree Trimming
Ellsworth Avenue	Edgewood	14	0.2692809	51.9903120	Tree Trimming
Roosevelt Street	Quinnipiac	4	0.0770411	51.9203721	Tree Trimming
Exchange Street	Fair Haven	51	0.9840836	51.8248629	Tree Trimming
Academy Street	Wooster Square/Mill River	2	0.0387836	51.5682325	Tree Trimming
Clark Street	East Rock	13	0.2535524	51.2714479	Tree Trimming
Grand Avenue	Fair Haven	69	1.3560422	50.8833726	Tree Trimming

street_name	neighborhood	n_issues	street_length	issues_per_mile	request_type
Green Hill Terrace	Amity	11	0.2174093	50.5958151	Tree Trimming
Hawthorne Road	Quinnipiac	3	0.0593300	50.5646734	Tree Trimming
Barnett Street	Westville	7	0.1385054	50.5395428	Tree Trimming
Russell Street	Annex	3	0.0595369	50.3888882	Tree Trimming
Prospect Street	Downtown	12	0.2393937	50.1266300	Tree Trimming
Clinton Avenue	Fair Haven	14	0.2820954	49.6285923	Tree Trimming
Greenwich Avenue	Hill	11	0.2219064	49.5704604	Tree Trimming
Hall Street	East Shore	24	0.4851018	49.4741493	Tree Trimming
Atwater Street	Fair Haven	12	0.2431367	49.3549526	Tree Trimming
Blake Street	Beaver Hills	13	0.2650407	49.0490679	Tree Trimming
Stevenson Road	Westville	28	0.5723197	48.9237035	Tree Trimming
Townsend Avenue	East Shore	44	0.9019680	48.7822173	Tree Trimming
Winchester Avenue	Prospect Hill	10	0.2070795	48.2906430	Tree Trimming
Roger White Drive	Beaver Hills	15	0.3109555	48.2384206	Tree Trimming
Autumn Street	Prospect Hill	6	0.1244107	48.2273781	Tree Trimming
Winchester Avenue	Dixwell	10	0.2075273	48.1864224	Tree Trimming
County Street	Dixwell	11	0.2289977	48.0354098	Tree Trimming
Pearl Street	East Rock	13	0.2708955	47.9889816	Tree Trimming
Hamilton Street	Wooster Square/Mill River	8	0.1671504	47.8610768	Tree Trimming
Elm Street	Downtown	41	0.8568449	47.8499661	Tree Trimming
Shelton Avenue	Newhallville	19	0.3973607	47.8154987	Tree Trimming
Dell Drive	Quinnipiac	3	0.0636038	47.1670074	Tree Trimming
Farren Avenue	Annex	6	0.1280419	46.8596674	Tree Trimming
Norton Street	Edgewood	11	0.2352372	46.7613125	Tree Trimming
Earl Street	Amity	5	0.1072484	46.6207298	Tree Trimming
Olive Street	Downtown	9	0.1956954	45.9898386	Tree Trimming
Hillhouse Avenue	Downtown	7	0.1525345	45.8912562	Tree Trimming
Fairmont Avenue	Annex	13	0.2844030	45.7097828	Tree Trimming
Glenview Terrace	Amity	16	0.3508537	45.6030504	Tree Trimming
Cedar Hill Avenue	East Rock	5	0.1098873	45.5011824	Tree Trimming
Edgewood Avenue	Dwight	31	0.6831305	45.3793268	Tree Trimming
Cave Street	Prospect Hill	2	0.0442740	45.1732532	Tree Trimming
Whitney Avenue	Prospect Hill	10	0.2216697	45.1121748	Tree Trimming
Hubinger Street	Edgewood	7	0.1560082	44.8694222	Tree Trimming
Rock Hill Road	Fair Haven Heights	4	0.0901047	44.3927944	Tree Trimming
Elizabeth Ann Drive	East Shore	6	0.1353908	44.3161520	Tree Trimming
Huntington Road	Annex	2	0.0451659	44.2812335	Tree Trimming
Burwell Street	Annex	17	0.3840501	44.2650614	Tree Trimming
Valley Street	West Rock	9	0.2039795	44.1220749	Tree Trimming
Hughes Place	Wooster Square/Mill River	1	0.0227045	44.0441317	Tree Trimming
Stimson Road	Beaver Hills	7	0.1601223	43.7165924	Tree Trimming
West Hills Road	Amity	1	0.0228917	43.6840037	Tree Trimming
Canner Street	East Rock	27	0.6225430	43.3704947	Tree Trimming
Rock Creek Road	Amity	17	0.3951398	43.0227509	Tree Trimming
Hemingway Place	Quinnipiac	7	0.1631046	42.9172450	Tree Trimming
Hyde Street	East Shore	6	0.1399378	42.8762060	Tree Trimming
Wellington Road	Beaver Hills	5	0.1168574	42.7872100	Tree Trimming
Robertson Street	Fair Haven Heights	4	0.0935506	42.7576064	Tree Trimming
Edgewood Avenue	Downtown	5	0.1173954	42.5911156	Tree Trimming
Norton Street	West River	2	0.0471190	42.4456929	Tree Trimming
Olive Street	Wooster Square/Mill River	1	0.0236420	42.2976744	Tree Trimming
Olive Street	Wooster Square/Mill River	1	0.0236420	42.2976744	Tree Trimming
Pearl Street	Downtown	2	0.0473597	42.2299756	Tree Trimming
Stanley Street	Edgewood	10	0.2378528	42.0428150	Tree Trimming
Dickerman Street	Dixwell	10	0.2394817	41.7568365	Tree Trimming
Butler Street	Newhallville	6	0.1445040	41.5213380	Tree Trimming
West Division Street	Newhallville	5	0.1204707	41.5038824	Tree Trimming
Benton Street	Amity	3	0.0723354	41.4734891	Tree Trimming
Scranton Street	West River	13	0.3139225	41.4115008	Tree Trimming
Wilcox Place	Fair Haven	4	0.0969035	41.2781812	Tree Trimming
Cottage Street	East Rock	20	0.4867059	41.0925767	Tree Trimming
Whitney Avenue	Downtown	7	0.1703607	41.0892775	Tree Trimming
Stone Street	West Rock	3	0.0731121	41.0328617	Tree Trimming
Ramsdell Place	Amity	2	0.0492755	40.5880954	Tree Trimming

street_name	neighborhood	n_issues	street_length	issues_per_mile	request_type
Mill Street	Fair Haven	2	0.0493048	40.5640096	Tree Trimming
Poplar Street	Fair Haven	13	0.3208611	40.5159777	Tree Trimming
Emerson Street	Westville	3	0.0744940	40.2716848	Tree Trimming
Pine Street	Fair Haven	36	0.8963490	40.1629278	Tree Trimming
Boston Avenue	Annex	2	0.0503483	39.7233055	Tree Trimming
Soundview Terrace	East Shore	8	0.2018778	39.6279310	Tree Trimming
Lloyd Street	Fair Haven	8	0.2019659	39.61006400	Tree Trimming
Pardee Street	Annex	3	0.0757384	39.6100375	Tree Trimming
Arch Street	Hill	6	0.1525654	39.3274057	Tree Trimming
Wooster Street	Wooster Square/Mill River	19	0.4859004	39.1026646	Tree Trimming
Carmel Street	Beaver Hills	5	0.1279147	39.0885557	Tree Trimming
Lawncrest Road	Amity	16	0.4109376	38.9353515	Tree Trimming
Hallock Street	Hill	8	0.2060594	38.8237582	Tree Trimming
Pendleton Street	Edgewood	8	0.2065789	38.7261294	Tree Trimming
Miller Street	West River	1	0.0258352	38.7068580	Tree Trimming
Sherman Avenue	Dixwell	13	0.3360421	38.6856343	Tree Trimming
Anita Street	Beaver Hills	9	0.2326573	38.6835012	Tree Trimming
Winchester Avenue	Prospect Hill	8	0.2070795	38.6325144	Tree Trimming
East Street	Wooster Square/Mill River	12	0.3109830	38.5873170	Tree Trimming
Howard Avenue	Hill	29	0.7518806	38.5699558	Tree Trimming
Kensington Street	Dwight	5	0.1297747	38.5283077	Tree Trimming
Rosette Street	Hill	21	0.5461249	38.4527418	Tree Trimming
Pine Rock Road	Beaver Hills	4	0.1047157	38.1986797	Tree Trimming
Perkins Street	Fair Haven	3	0.0789482	37.9996071	Tree Trimming
Perkins Street	Fair Haven	3	0.0789482	37.9996071	Tree Trimming
Jefferson Street	Wooster Square/Mill River	2	0.0527551	37.9110565	Tree Trimming
Alfred Street	East Shore	5	0.1322927	37.7949892	Tree Trimming
Ellsworth Avenue	Beaver Hills	16	0.4252091	37.6285458	Tree Trimming
College Street	Downtown	16	0.4274058	37.4351490	Tree Trimming
Sheffield Avenue	Prospect Hill	7	0.1877586	37.2819147	Tree Trimming
Bishop Street	East Rock	22	0.5907038	37.2437104	Tree Trimming
York Street	Downtown	15	0.4029923	37.2215587	Tree Trimming
Rock View Terrace	Beaver Hills	4	0.1081605	36.9820875	Tree Trimming
Kneeland Road	East Shore	9	0.2473367	36.3876493	Tree Trimming
Main Street	Fair Haven	3	0.0829057	36.1856789	Tree Trimming
Clarendon Street	East Shore	3	0.0830785	36.1104393	Tree Trimming
Englewood Drive	Westville	8	0.2216909	36.0862737	Tree Trimming
Townsend Terrace	East Shore	15	0.4158746	36.0685630	Tree Trimming
Assumption Street	Quinnipiac	5	0.1386947	36.0504015	Tree Trimming
Eastern Street	Fair Haven Heights	13	0.3622149	35.8902985	Tree Trimming
Dwight Street	Dwight	12	0.3353290	35.7857513	Tree Trimming
Donna Drive	Quinnipiac	5	0.1401044	35.6876645	Tree Trimming
Munson Street	Newhallville	11	0.3089743	35.6016609	Tree Trimming
Edwards Street	East Rock	23	0.6522110	35.2646593	Tree Trimming
Orchard Place	Dixwell	5	0.1419223	35.2305553	Tree Trimming
Peat Meadow Road	Annex	12	0.3410343	35.1870795	Tree Trimming
Huntington Street	Newhallville	14	0.3980714	35.1695717	Tree Trimming
Howe Street	Downtown	2	0.0571212	35.0132928	Tree Trimming
Revere Street	Fair Haven Heights	4	0.1153553	34.6754909	Tree Trimming
Beecher Place	East Shore	5	0.1448896	34.5090282	Tree Trimming
Whalley Avenue	Westville	19	0.5515371	34.4491769	Tree Trimming
Ivy Street	Newhallville	19	0.5532220	34.3442573	Tree Trimming
Lombard Street	Fair Haven	40	1.1650639	34.3328802	Tree Trimming
Lake Place	Downtown	3	0.0874829	34.2924046	Tree Trimming
Davenport Avenue	Hill	20	0.5847153	34.2046804	Tree Trimming
Ocean View Street	East Shore	4	0.1174109	34.0683796	Tree Trimming
Upton Terrace	East Shore	15	0.4403664	34.0625438	Tree Trimming
State Street	Wooster Square/Mill River	12	0.3524380	34.0485442	Tree Trimming
Lewis Street	Fair Haven	1	0.0293926	34.0221347	Tree Trimming
Ramsdell Street	Amity	10	0.2945843	33.9461386	Tree Trimming
Huntington Avenue	Annex	4	0.1180665	33.8792013	Tree Trimming
Elizabeth Street	Newhallville	9	0.2659132	33.8456324	Tree Trimming
Byron Place	Westville	4	0.1203152	33.2460185	Tree Trimming
Ashland Place	Annex	10	0.3010779	33.2139957	Tree Trimming

street_name	neighborhood	n_issues	street_length	issues_per_mile	request_type
Arden Street	East Shore	4	0.1206380	33.1570459	Tree Trimming
Harrison Street	Westville	3	0.0920679	32.5846596	Tree Trimming
Wolcott Street	Fair Haven	22	0.6762547	32.5321238	Tree Trimming
James Street	Fair Haven	12	0.3708896	32.3546450	Tree Trimming
Dixwell Avenue	Newhallville	9	0.2788937	32.2703640	Tree Trimming
Roger White Drive	Beaver Hills	10	0.3109555	32.1589470	Tree Trimming
Filmore Street	Fair Haven	6	0.1878707	31.9368672	Tree Trimming
Grafton Street	Fair Haven	17	0.5334183	31.8699218	Tree Trimming
Winchester Avenue	Newhallville	6	0.1883980	31.8474701	Tree Trimming
Willis Street	Newhallville	8	0.2512949	31.8351068	Tree Trimming
Whitney Avenue	East Rock	12	0.3779844	31.7473401	Tree Trimming
Hine Place	East Rock	3	0.0946126	31.7082422	Tree Trimming
Porter Street	West River	3	0.0951061	31.5437081	Tree Trimming
Hotchkiss Street	Edgewood	2	0.0634358	31.5279468	Tree Trimming
Hurlburt Street	Hill	4	0.1269610	31.5057446	Tree Trimming
Chestnut Street	Wooster Square/Mill River	2	0.0645434	30.9868935	Tree Trimming
Day Street	West River	2	0.0647112	30.9065560	Tree Trimming
Winthrop Avenue	Beaver Hills	10	0.3315126	30.1647687	Tree Trimming
East Rock Road	Prospect Hill	15	0.5000661	29.9960363	Tree Trimming
Chapel Street	West River	6	0.2004394	29.9342299	Tree Trimming
Elmer Street	East Shore	4	0.1336956	29.9187182	Tree Trimming
Dwight Street	Dwight	10	0.3353290	29.8214594	Tree Trimming
Norton Street	Edgewood	7	0.2352372	29.7571989	Tree Trimming
Phillip Street	Westville	3	0.1009346	29.7222087	Tree Trimming
Yale Avenue	Westville	16	0.5402933	29.6135436	Tree Trimming
Summit Street	Fair Haven Heights	8	0.2704750	29.5776001	Tree Trimming
Irving Street	West River	7	0.2368298	29.5570929	Tree Trimming
Fairfield Street	Amity	26	0.8798249	29.5513358	Tree Trimming
Maple Street	Edgewood	19	0.6464157	29.3928516	Tree Trimming
Lowin Avenue	Westville	2	0.0683579	29.2577721	Tree Trimming
Hallock Avenue	Hill	5	0.1719505	29.0781299	Tree Trimming
Whittlesey Avenue	Beaver Hills	3	0.1033689	29.0222639	Tree Trimming
Chapel Street	Westville	29	1.0007034	28.9796149	Tree Trimming
Emerson Street	Amity	1	0.0346027	28.8994982	Tree Trimming
Daniel Drive	Quinnipiac	6	0.2079802	28.8489003	Tree Trimming
King Place	Hill	2	0.0695949	28.7377565	Tree Trimming
Florence Avenue	East Shore	5	0.1747578	28.6110184	Tree Trimming
Chapel Street	Dwight	16	0.5592869	28.6078571	Tree Trimming
Donna Drive	Quinnipiac	4	0.1401044	28.5501316	Tree Trimming
Auburn Street	Hill	1	0.0350755	28.5099309	Tree Trimming
Glen Haven Road	Quinnipiac	15	0.5271026	28.4574599	Tree Trimming
Sherman Avenue	Dwight	5	0.1757774	28.4450711	Tree Trimming
Hudson Street	Dixwell	2	0.0710989	28.1298165	Tree Trimming
Gilbert Avenue	West River	13	0.4632152	28.0647109	Tree Trimming
Anderson Street	East Rock	4	0.1429500	27.9818076	Tree Trimming
Ellsworth Avenue	West River	2	0.0715905	27.9366542	Tree Trimming
Starr Street	Newhallville	12	0.4301960	27.8942621	Tree Trimming
Burns Street	East Rock	3	0.1078643	27.8127246	Tree Trimming
East Rock Road	East Rock	9	0.3259498	27.6116151	Tree Trimming
Winthrop Avenue	West River	4	0.1448926	27.6066608	Tree Trimming
Ward Street	Hill	5	0.1817997	27.5027911	Tree Trimming
Wright Avenue	Amity	5	0.1820279	27.4683176	Tree Trimming
Orange Street	East Rock	21	0.7671879	27.3726946	Tree Trimming
Temple Street	Downtown	17	0.6225582	27.3066834	Tree Trimming
Maplewood Road	Westville	2	0.0734031	27.2467986	Tree Trimming
University Place	Dwight	3	0.1104890	27.1520355	Tree Trimming
Dwight Street	West River	1	0.0370083	27.0209352	Tree Trimming
Sea Street	Hill	14	0.5185995	26.9957862	Tree Trimming
Lafayette Street	Hill	3	0.1112534	26.9654762	Tree Trimming
Lynwood Place	Downtown	2	0.0741889	26.9582061	Tree Trimming
Ferry Street	Fair Haven	15	0.5579110	26.8860064	Tree Trimming
Rosewood Avenue	Fair Haven Heights	3	0.1120488	26.7740486	Tree Trimming
George Street	West River	18	0.6727236	26.7569047	Tree Trimming
Rowe Street	Fair Haven	4	0.1500757	26.6532221	Tree Trimming

street_name	neighborhood	n_issues	street_length	issues_per_mile	request_type
Henry Street	Dixwell	17	0.6402459	26.5522974	Tree Trimming
Tyler Street	West River	2	0.0755413	26.4755676	Tree Trimming
Downes Street	Hill	1	0.0378231	26.4388648	Tree Trimming
Valley Street	Westville	3	0.1141193	26.2882782	Tree Trimming
Sylvan Avenue	Hill	15	0.5747179	26.0997597	Tree Trimming
Fort Hale Road	East Shore	19	0.7290797	26.0602505	Tree Trimming
Humphrey Street	East Rock	14	0.5382259	26.0113841	Tree Trimming
Academy Street	Wooster Square/Mill River	1	0.0387836	25.7841162	Tree Trimming
Whalley Avenue	Edgewood	15	0.5833796	25.7122459	Tree Trimming
Wooster Place	Wooster Square/Mill River	1	0.0389794	25.6545574	Tree Trimming
Gilbert Street	Hill	3	0.1170367	25.6329864	Tree Trimming
Edgewood Avenue	Downtown	3	0.1173954	25.5546693	Tree Trimming
Lawrence Street	East Rock	18	0.7099764	25.3529547	Tree Trimming
Sheldon Terrace	Prospect Hill	3	0.1184801	25.3207041	Tree Trimming
Townsend Street	Dixwell	1	0.0396589	25.2150208	Tree Trimming
Victory Drive	Amity	4	0.1596160	25.0601375	Tree Trimming
Dixwell Avenue	Dixwell	7	0.2801822	24.9837442	Tree Trimming
Chapel Street	West River	5	0.2004394	24.9451916	Tree Trimming
Westwood Road	Westville	12	0.4833635	24.8260389	Tree Trimming
Hopkins Drive	East Shore	1	0.0405178	24.6804913	Tree Trimming
Ley Street	East Shore	7	0.2839210	24.6547467	Tree Trimming
Brown Street	Wooster Square/Mill River	1	0.0407280	24.5531501	Tree Trimming
Lake Place	Dixwell	4	0.1629253	24.5511288	Tree Trimming
Woodbridge Avenue	Westville	7	0.2858210	24.4908501	Tree Trimming
Trumbull Street	Downtown	13	0.5370371	24.2068936	Tree Trimming
Main Street	Fair Haven	2	0.0829057	24.1237859	Tree Trimming
Ogden Street	Prospect Hill	12	0.5026422	23.8738394	Tree Trimming
Melrose Drive	Quinnipiac	4	0.1694201	23.6099473	Tree Trimming
Valley Street	Amity	15	0.6360963	23.5813354	Tree Trimming
Alden Avenue	Westville	10	0.4243344	23.5663210	Tree Trimming
Vista Terrace	Westville	3	0.1280661	23.4253961	Tree Trimming
College Street	Downtown	10	0.4274058	23.3969681	Tree Trimming
English Street	Fair Haven	8	0.3424198	23.3631357	Tree Trimming
Marvelwood Drive	Westville	7	0.3018278	23.1920320	Tree Trimming
Lombard Street	Fair Haven	27	1.1650639	23.1746941	Tree Trimming
Goodyear Street	Newhallville	2	0.0872803	22.9146817	Tree Trimming
Front Street	Fair Haven	19	0.8335743	22.7934091	Tree Trimming
Shepard Street	Newhallville	2	0.0877542	22.7909269	Tree Trimming
Shepard Street	Newhallville	2	0.0877542	22.7909269	Tree Trimming
Colony Road	Beaver Hills	7	0.3082192	22.7111085	Tree Trimming
Highland Street	Prospect Hill	16	0.7115617	22.4857508	Tree Trimming
Chapel Street	Fair Haven	20	0.8931023	22.3938522	Tree Trimming
Marion Street	East Shore	2	0.0894947	22.3476845	Tree Trimming
Division Street	Prospect Hill	7	0.3133297	22.3406840	Tree Trimming
Irvington Street	Annex	7	0.3137160	22.3131715	Tree Trimming
Frank Street	Hill	9	0.4057516	22.1810602	Tree Trimming
Huntington Road	East Shore	1	0.0451659	22.1406167	Tree Trimming
Huntington Road	East Shore	1	0.0451659	22.1406167	Tree Trimming
Huntington Road	East Shore	1	0.0451659	22.1406167	Tree Trimming
Foster Street	East Rock	8	0.3627332	22.0547780	Tree Trimming
Saltonstall Avenue	Fair Haven	15	0.6818528	21.9988824	Tree Trimming
Adeline Street	Hill	6	0.2741505	21.8857877	Tree Trimming
Harrison Street	Westville	2	0.0920679	21.7231064	Tree Trimming
1st Avenue	Fair Haven Heights	3	0.1381223	21.7198769	Tree Trimming
Beverly Road	Amity	5	0.2312253	21.6239293	Tree Trimming
Stevens Street	Hill	3	0.1393639	21.5263787	Tree Trimming
Edgewood Avenue	Edgewood	34	1.5831569	21.4760780	Tree Trimming
Loomis Place	Prospect Hill	2	0.0933225	21.4310490	Tree Trimming
Castle Street	Fair Haven	4	0.1871949	21.3681072	Tree Trimming
West Read Street	Newhallville	3	0.1405527	21.3443074	Tree Trimming
Pearl Street	Downtown	1	0.0473597	21.1149878	Tree Trimming
Pearl Street	Downtown	1	0.0473597	21.1149878	Tree Trimming
Fairmont Avenue	Annex	6	0.2844030	21.0968228	Tree Trimming
Allen Place	Annex	3	0.1425128	21.0507426	Tree Trimming

street_name	neighborhood	n_issues	street_length	issues_per_mile	request_type
Hilltop Road	Amity	3	0.1426086	21.0365944	Tree Trimming
Whittier Road	Westville	6	0.2876263	20.8604040	Tree Trimming
Waverly Street	West River	1	0.0479484	20.8557356	Tree Trimming
Haven Street	Fair Haven	2	0.0959963	20.8341394	Tree Trimming
Oak Ridge Drive	Quinnipiac	2	0.0960753	20.8170131	Tree Trimming
Court Street	Wooster Square/Mill River	2	0.0963123	20.7657852	Tree Trimming
Marin Road	East Shore	1	0.0482321	20.7330629	Tree Trimming
Beecher Place	East Shore	3	0.1448896	20.7054169	Tree Trimming
Woodward Avenue	East Shore	12	0.5838340	20.5537884	Tree Trimming
Kneeland Road	Annex	1	0.0486570	20.5520434	Tree Trimming
Kneeland Road	Annex	1	0.0486570	20.5520434	Tree Trimming
Morris Street	Hill	4	0.1949966	20.5131754	Tree Trimming
Liberty Street	Hill	3	0.1466821	20.4523998	Tree Trimming
Munson Street	Dixwell	12	0.5891622	20.3679062	Tree Trimming
Whalley Avenue	Dwight	13	0.6390170	20.3437482	Tree Trimming
Woodside Terrace	Westville	1	0.0493074	20.2809457	Tree Trimming
Mechanic Street	East Rock	4	0.1973588	20.2676540	Tree Trimming
Kneeland Road	East Shore	5	0.2473367	20.2153607	Tree Trimming
Willow Street	East Rock	21	1.0397909	20.1963683	Tree Trimming
East Grand Avenue	Fair Haven Heights	13	0.6438653	20.1905570	Tree Trimming
Oliver Road	Westville	10	0.4975069	20.1002252	Tree Trimming
Taylor Avenue	Amity	2	0.0997098	20.0582087	Tree Trimming
Barnes Avenue	Quinnipiac	9	0.4487888	20.0539766	Tree Trimming
Foote Street	Dixwell	7	0.3498312	20.0096512	Tree Trimming
Chapel Street	Edgewood	12	0.5999659	20.0011377	Tree Trimming
Boston Avenue	Annex	1	0.0503483	19.8616528	Tree Trimming
Boston Avenue	Annex	1	0.0503483	19.8616528	Tree Trimming
Ann Street	Hill	3	0.1514036	19.8145882	Tree Trimming
Lloyd Street	Fair Haven	4	0.2019659	19.8053200	Tree Trimming
Providence Street	Quinnipiac	2	0.1016090	19.6832900	Tree Trimming
Whalley Avenue	Beaver Hills	9	0.4593522	19.5928113	Tree Trimming
West Prospect Street	Amity	1	0.0511811	19.5384717	Tree Trimming
Bassett Street	Newhallville	18	0.9234430	19.4922702	Tree Trimming
Pond Lily Avenue	Amity	6	0.3099553	19.3576285	Tree Trimming
Prospect Avenue	Annex	1	0.0517134	19.3373446	Tree Trimming
Monroe Street	Fair Haven	4	0.2076276	19.2652628	Tree Trimming
Portland Street	Quinnipiac	2	0.1041879	19.1960904	Tree Trimming
Houston Street	Fair Haven	2	0.1052527	19.0018941	Tree Trimming
Fountain Terrace	Westville	3	0.1580052	18.9867206	Tree Trimming
Bellevue Road	Beaver Hills	6	0.3176761	18.8871613	Tree Trimming
Davenport Avenue	Hill	11	0.5847153	18.8125742	Tree Trimming
Plant Street	Amity	2	0.1075060	18.6036068	Tree Trimming
Milton Street	Annex	3	0.1617583	18.5461940	Tree Trimming
Mansfield Street	Dixwell	2	0.1081169	18.4984928	Tree Trimming
Ashmun Street	Downtown	1	0.0540948	18.4860699	Tree Trimming
Summit Street	Fair Haven Heights	5	0.2704750	18.4860001	Tree Trimming
Cave Street	Newhallville	2	0.1085096	18.4315567	Tree Trimming
Laurel Road	Westville	3	0.1630568	18.3984982	Tree Trimming
Central Avenue	Westville	9	0.4902698	18.3572397	Tree Trimming
West Elm Street	Westville	13	0.7095281	18.3220370	Tree Trimming
South Water Street	Hill	5	0.2730207	18.3136308	Tree Trimming
Douglass Avenue	East Shore	3	0.1639597	18.2971769	Tree Trimming
Kohary Drive	Westville	5	0.2739793	18.2495517	Tree Trimming
Chatham Street	Fair Haven	14	0.7696219	18.1907503	Tree Trimming
Morris Cove Road	East Shore	1	0.0550963	18.1500481	Tree Trimming
Springside Avenue	West Rock	8	0.4417680	18.1090518	Tree Trimming
University Place	Dwight	2	0.1104890	18.1013570	Tree Trimming
Raynham Road	East Shore	4	0.2223489	17.9897460	Tree Trimming
Palmieri Avenue	Quinnipiac	2	0.1117958	17.8897583	Tree Trimming
Chapel Street	Dwight	10	0.5592869	17.8799107	Tree Trimming
Everit Street	East Rock	5	0.2798885	17.8642586	Tree Trimming
Rosewood Avenue	Fair Haven Heights	2	0.1120488	17.8493657	Tree Trimming
Level Street	West Rock	1	0.0560711	17.8345014	Tree Trimming
Lamberton Street	Hill	12	0.6740861	17.8018801	Tree Trimming



street_name	neighborhood	n_issues	street_length	issues_per_mile	request_type
Percival Street	Beaver Hills	2	0.1125132	17.7756936	Tree Trimming
Downing Street	Fair Haven	3	0.1697196	17.6762167	Tree Trimming
Cora Street	East Shore	1	0.0566914	17.6393728	Tree Trimming
Cora Street	East Shore	1	0.0566914	17.6393728	Tree Trimming
Curtis Drive	Westville	8	0.4545375	17.6003083	Tree Trimming
Welton Street	East Rock	2	0.1136363	17.6000047	Tree Trimming
Howe Street	Downtown	1	0.0571212	17.5066464	Tree Trimming
Hazel Street	Newhallville	10	0.5753380	17.3810876	Tree Trimming
Orange Street	Downtown	10	0.5766699	17.3409440	Tree Trimming
Ruby Street	Beaver Hills	2	0.1155855	17.3032041	Tree Trimming
Sherland Avenue	Fair Haven Heights	2	0.1156844	17.2884130	Tree Trimming
Arthur Street	Hill	1	0.0578624	17.2823810	Tree Trimming
Long Hill Terrace	Westville	2	0.1158467	17.2641913	Tree Trimming
Long Hill Terrace	Westville	2	0.1158467	17.2641913	Tree Trimming
Emily Road	Quinnipiac	4	0.2318818	17.2501714	Tree Trimming
Lawncrest Road	Amity	7	0.4109376	17.0342163	Tree Trimming
State Street	Downtown	11	0.6486321	16.9587662	Tree Trimming
Edwards Street	Downtown	1	0.0590633	16.9309892	Tree Trimming
Eld Street	Downtown	3	0.1776704	16.8852010	Tree Trimming
Cold Spring Street	East Rock	6	0.3557521	16.8656765	Tree Trimming
Hawthorne Road	Quinnipiac	1	0.0593300	16.8548911	Tree Trimming
Stanley Street	Edgewood	4	0.2378528	16.8171260	Tree Trimming
Russell Street	Annex	1	0.0595369	16.7962961	Tree Trimming
Chambers Street	Fair Haven	4	0.2399235	16.6719809	Tree Trimming
Cedar Street	Hill	6	0.3605580	16.6408742	Tree Trimming
Genesee Street	Amity	1	0.0601193	16.6335915	Tree Trimming
Bristol Street	Dixwell	6	0.3610569	16.6178780	Tree Trimming
Wilson Street	Hill	1	0.0601915	16.6136336	Tree Trimming
West Division Street	Newhallville	2	0.1204707	16.6015530	Tree Trimming
Arden Street	East Shore	2	0.1206380	16.5785229	Tree Trimming
Putnam Street	Hill	7	0.4254057	16.4548820	Tree Trimming
Cottage Street	East Rock	8	0.4867059	16.4370307	Tree Trimming
Stewart Street	East Shore	1	0.0608551	16.4324779	Tree Trimming
Alston Avenue	Westville	4	0.2456260	16.2849222	Tree Trimming
Woodward Avenue	Annex	7	0.4303357	16.2663690	Tree Trimming
Tour Avenue	Westville	1	0.0615012	16.2598449	Tree Trimming
Tour Avenue	Westville	1	0.0615012	16.2598449	Tree Trimming
Colony Road	Beaver Hills	5	0.3082192	16.2222204	Tree Trimming
Pierpont Street	Fair Haven	5	0.3100685	16.1254701	Tree Trimming
Autumn Street	Prospect Hill	2	0.1244107	16.0757927	Tree Trimming
Autumn Street	Prospect Hill	2	0.1244107	16.0757927	Tree Trimming
Daisy Street	Newhallville	3	0.1874729	16.0023130	Tree Trimming
East Rock Road	Prospect Hill	8	0.5000661	15.9978860	Tree Trimming
Frederick Street	Amity	4	0.2507044	15.9550455	Tree Trimming
Goffe Terrace	Beaver Hills	10	0.6295469	15.8844395	Tree Trimming
Livingston Street	East Rock	8	0.5061122	15.8067715	Tree Trimming
Quinnipiac Avenue	Annex	4	0.2533323	15.7895411	Tree Trimming
Carroll Street	Fair Haven Heights	1	0.0639655	15.6334279	Tree Trimming
Carroll Street	Fair Haven Heights	1	0.0639655	15.6334279	Tree Trimming
Nelson Street	East Shore	2	0.1281936	15.6014038	Tree Trimming
Seneca Road	Amity	4	0.2570471	15.5613519	Tree Trimming
Newhall Street	Newhallville	4	0.2573993	15.5400573	Tree Trimming
Humphrey Street	Wooster Square/Mill River	7	0.4534891	15.4358710	Tree Trimming
Huntington Street	Prospect Hill	12	0.7780186	15.4237962	Tree Trimming
Pawtucket Street	Quinnipiac	2	0.1297521	15.4140096	Tree Trimming
Fulton Terrace	Annex	3	0.1947800	15.4019948	Tree Trimming
Edwards Street	East Rock	10	0.6522110	15.3324606	Tree Trimming
Bishop Street	East Rock	9	0.5907038	15.2360633	Tree Trimming
Alfred Street	East Shore	2	0.1322927	15.1179957	Tree Trimming
Woodland Street	Dixwell	2	0.1331103	15.0251371	Tree Trimming
Crescent Street	Dixwell	1	0.0668454	14.9598993	Tree Trimming
Hobart Street	Edgewood	3	0.2008622	14.9356163	Tree Trimming
West Rock Avenue	Westville	6	0.4035379	14.8684919	Tree Trimming
Ellsworth Avenue	Edgewood	4	0.2692809	14.8543749	Tree Trimming

street_name	neighborhood	n_issues	street_length	issues_per_mile	request_type
Pope Street	East Shore	4	0.2720676	14.7022266	Tree Trimming
Lowin Avenue	Westville	1	0.0683579	14.6288860	Tree Trimming
Dover Street	Fair Haven	5	0.3421907	14.6117360	Tree Trimming
Elm Street	Edgewood	12	0.8212605	14.6116857	Tree Trimming
Edgehill Road	Prospect Hill	2	0.1378383	14.5097523	Tree Trimming
Winchester Avenue	Dixwell	3	0.2075273	14.4559267	Tree Trimming
Hall Street	East Shore	7	0.4851018	14.4299602	Tree Trimming
Townsend Avenue	East Shore	13	0.9019680	14.4129278	Tree Trimming
Blake Street	Westville	2	0.1393396	14.3534166	Tree Trimming
Howe Street	Dwight	4	0.2791614	14.3286280	Tree Trimming
Hyde Street	East Shore	2	0.1399378	14.2920687	Tree Trimming
Everit Street	East Rock	4	0.2798885	14.2914069	Tree Trimming
Albert Street	East Rock	2	0.1403287	14.2522540	Tree Trimming
West Hills Road	West Rock	1	0.0702095	14.2430814	Tree Trimming
Prince Street	Hill	1	0.0704045	14.2036437	Tree Trimming
Forest Road	Westville	6	0.4252357	14.1098218	Tree Trimming
Woolsey Street	Fair Haven	6	0.4261201	14.0805383	Tree Trimming
Concord Street	East Shore	7	0.4973774	14.0738191	Tree Trimming
Hudson Street	Dixwell	1	0.0710989	14.0649082	Tree Trimming
Hudson Street	Dixwell	1	0.0710989	14.0649082	Tree Trimming
Ellsworth Avenue	West River	1	0.0715905	13.9683271	Tree Trimming
Peck Street	Fair Haven	15	1.0892966	13.7703544	Tree Trimming
Whalley Avenue	Edgewood	8	0.5833796	13.7131978	Tree Trimming
Stone Street	West Rock	1	0.0731121	13.6776206	Tree Trimming
Girard Avenue	East Shore	5	0.3667646	13.6327209	Tree Trimming
Lines Street	Hill	1	0.0736415	13.5792935	Tree Trimming
Lines Street	Hill	1	0.0736415	13.5792935	Tree Trimming
Englewood Drive	Westville	3	0.2216909	13.5323526	Tree Trimming
Lynwood Place	Downtown	1	0.0741889	13.4791030	Tree Trimming
Strong Street	Amity	1	0.0743265	13.4541506	Tree Trimming
Emerson Street	Westville	1	0.0744940	13.4238949	Tree Trimming
Chamberlain Place	Annex	1	0.0748297	13.3636733	Tree Trimming
Portsea Street	Hill	6	0.4491265	13.3592639	Tree Trimming
Hillside Avenue	Annex	2	0.1500292	13.3307357	Tree Trimming
Rowe Street	Fair Haven	2	0.1500757	13.3266110	Tree Trimming
Tyler Street	West River	1	0.0755413	13.2377838	Tree Trimming
Dorman Street	Newhallville	3	0.2283221	13.1393327	Tree Trimming
Smith Avenue	Quinnipiac	5	0.3818222	13.0950995	Tree Trimming
Anthony Street	Amity	2	0.1532072	13.0542180	Tree Trimming
Anthony Street	Amity	2	0.1532072	13.0542180	Tree Trimming
Birch Drive	Westville	1	0.0767624	13.0272081	Tree Trimming
Quinnipiac Avenue	Quinnipiac	18	1.3831448	13.0138214	Tree Trimming
Roosevelt Street	Quinnipiac	1	0.0770411	12.9800930	Tree Trimming
Fulton Street	Annex	6	0.4629776	12.9595914	Tree Trimming
Platt Street	Dwight	1	0.0771797	12.9567812	Tree Trimming
Lilac Street	Newhallville	4	0.3101706	12.8961278	Tree Trimming
William Street	Wooster Square/Mill River	3	0.2332586	12.8612637	Tree Trimming
Hubinger Street	Edgewood	2	0.1560082	12.8198349	Tree Trimming
Dewitt Street	Hill	2	0.1568889	12.7478782	Tree Trimming
Watson Street	Newhallville	1	0.0784900	12.7404811	Tree Trimming
Tuttle Drive	East Shore	3	0.2358752	12.7185900	Tree Trimming
Irving Street	West River	3	0.2368298	12.6673255	Tree Trimming
Kimberly Avenue	Hill	5	0.3958840	12.6299610	Tree Trimming
Frances Hunter Drive	Dixwell	2	0.1585803	12.6119088	Tree Trimming
Clay Street	Fair Haven	8	0.6344901	12.6085502	Tree Trimming
Bellevue Road	Beaver Hills	4	0.3176761	12.5914409	Tree Trimming
Marlin Drive	Westville	1	0.0798312	12.5264235	Tree Trimming
Myron Street	East Shore	4	0.3229276	12.3866788	Tree Trimming
Rock Street	East Rock	3	0.2431253	12.3393168	Tree Trimming
Lake Place	Dixwell	2	0.1629253	12.2755644	Tree Trimming
Sherman Avenue	Newhallville	4	0.3258840	12.2743065	Tree Trimming
Wallace Street	Wooster Square/Mill River	2	0.1633061	12.2469424	Tree Trimming
Stuyvesant Avenue	East Shore	5	0.4115464	12.1492980	Tree Trimming
Mansfield Street	Prospect Hill	3	0.2473215	12.1299595	Tree Trimming

street_name	neighborhood	n_issues	street_length	issues_per_mile	request_type
Constance Baker Motley Street	West River	1	0.0825397	12.1153785	Tree Trimming
Bright Street	Fair Haven	1	0.0828362	12.0720112	Tree Trimming
Bright Street	Fair Haven	1	0.0828362	12.0720112	Tree Trimming
Winthrop Avenue	Beaver Hills	4	0.3315126	12.0659075	Tree Trimming
Concord Street	East Shore	6	0.4973774	12.0632735	Tree Trimming
Bassett Street	Newhallville	11	0.9234430	11.9119429	Tree Trimming
Roydon Road	Beaver Hills	2	0.1686189	11.8610651	Tree Trimming
Day Street	Dwight	1	0.0849743	11.7682695	Tree Trimming
Winthrop Avenue	Hill	3	0.2556894	11.7329847	Tree Trimming
East Pearl Street	Fair Haven	2	0.1705197	11.7288474	Tree Trimming
Sherman Avenue	West River	2	0.1714407	11.6658393	Tree Trimming
Hallock Avenue	Hill	2	0.1719505	11.6312520	Tree Trimming
Norton Parkway	Beaver Hills	11	0.9471054	11.6143354	Tree Trimming
Pleasant Street	East Rock	1	0.0862263	11.5973877	Tree Trimming
Burton Street	Westville	2	0.1730150	11.5596937	Tree Trimming
Goodyear Street	Newhallville	1	0.0872803	11.4573409	Tree Trimming
Goodyear Street	Newhallville	1	0.0872803	11.4573409	Tree Trimming
Lake Place	Downtown	1	0.0874829	11.4308015	Tree Trimming
Saint Ronan Street	Prospect Hill	3	0.2629210	11.4102737	Tree Trimming
Willard Street	Westville	6	0.5263154	11.4000082	Tree Trimming
Plymouth Street	Hill	2	0.1755070	11.3955575	Tree Trimming
Shepard Street	Newhallville	1	0.0877542	11.3954634	Tree Trimming
Blake Street	West Rock	4	0.3511233	11.3920112	Tree Trimming
Terrace Street	Annex	2	0.1756267	11.3877903	Tree Trimming
Sherman Avenue	Dwight	2	0.1757774	11.3780285	Tree Trimming
Sherman Avenue	Dwight	2	0.1757774	11.3780285	Tree Trimming
Admiral Street	Dixwell	3	0.2637342	11.3750900	Tree Trimming
Blake Street	Beaver Hills	3	0.2650407	11.3190157	Tree Trimming
Springside Avenue	West Rock	5	0.4417680	11.3181574	Tree Trimming
Chapel Street	Downtown	12	1.0692090	11.2232500	Tree Trimming
Morse Place	East Shore	3	0.2678499	11.2003016	Tree Trimming
West Park Avenue	Edgewood	3	0.2679796	11.1948832	Tree Trimming
Marion Street	East Shore	1	0.0894947	11.1738423	Tree Trimming
Humphrey Street	East Rock	6	0.5382259	11.1477360	Tree Trimming
Barnes Avenue	Quinnipiac	5	0.4487888	11.1410981	Tree Trimming
Osborn Avenue	Beaver Hills	4	0.3592668	11.1337877	Tree Trimming
Cooper Place	Westville	3	0.2697198	11.1226527	Tree Trimming
Brownell Street	Edgewood	2	0.1814070	11.0249349	Tree Trimming
Valley Street	Amity	7	0.6360963	11.0046232	Tree Trimming
Wright Avenue	Amity	2	0.1820279	10.9873270	Tree Trimming
Wright Avenue	Amity	2	0.1820279	10.9873270	Tree Trimming
May Street	East Rock	1	0.0910233	10.9861929	Tree Trimming
Greenwood Street	West River	1	0.0912420	10.9598641	Tree Trimming
Greenwood Street	West River	1	0.0912420	10.9598641	Tree Trimming
Lyon Street	Wooster Square/Mill River	2	0.1832697	10.9128771	Tree Trimming
Cabot Street	Annex	1	0.0918249	10.8902967	Tree Trimming
Winthrop Avenue	Edgewood	2	0.1845038	10.8398838	Tree Trimming
Quinnipiac Avenue	Fair Haven Heights	6	0.5547728	10.8152389	Tree Trimming
Howe Street	Dwight	3	0.2791614	10.7464710	Tree Trimming
4th Street	Hill	2	0.1878715	10.6455717	Tree Trimming
George Street	Downtown	9	0.8539665	10.5390556	Tree Trimming
Webster Street	Dixwell	6	0.5700412	10.5255552	Tree Trimming
Weybosset Street	Quinnipiac	6	0.5705584	10.5160142	Tree Trimming
West Ivy Street	Newhallville	2	0.1913715	10.4508776	Tree Trimming
Dean Street	East Shore	3	0.2898090	10.3516444	Tree Trimming
Compton Street	Dixwell	1	0.0967958	10.3310236	Tree Trimming
Compton Street	Dixwell	1	0.0967958	10.3310236	Tree Trimming
Austin Street	West Rock	1	0.0969879	10.3105689	Tree Trimming
Austin Street	West Rock	1	0.0969879	10.3105689	Tree Trimming
Chapel Street	Downtown	11	1.0692090	10.2879792	Tree Trimming
Elaine Terrace	Annex	1	0.0973232	10.2750404	Tree Trimming
Union Avenue	Hill	2	0.1949188	10.2606841	Tree Trimming
Charles Street	Dixwell	2	0.1972455	10.1396496	Tree Trimming
Judwin Avenue	Westville	6	0.5927162	10.1228878	Tree Trimming

street_name	neighborhood	n_issues	street_length	issues_per_mile	request_type
Glen Road	Beaver Hills	6	0.5973037	10.0451412	Tree Trimming
Asylum Street	Hill	1	0.0997058	10.0295081	Tree Trimming
Lexington Avenue	Fair Haven Heights	6	0.5997140	10.0047697	Tree Trimming
Fournier Street	Newhallville	1	0.1000247	9.9975345	Tree Trimming
Lloyd Street	Fair Haven	2	0.2019659	9.9026600	Tree Trimming
Norwood Road	Quinnipiac	1	0.1023418	9.7711771	Tree Trimming
Lawncrest Road	Amity	4	0.4109376	9.7338379	Tree Trimming
Orchard Street	Dwight	2	0.2057226	9.7218270	Tree Trimming
Middletown Avenue	East Rock	1	0.1029544	9.7130362	Tree Trimming
Shoreham Road	East Shore	1	0.1030789	9.7013105	Tree Trimming
Howard Street	Fair Haven Heights	2	0.2066037	9.6803697	Tree Trimming
Lilac Street	Newhallville	3	0.3101706	9.6720958	Tree Trimming
East Street	Wooster Square/Mill River	3	0.3109830	9.6468293	Tree Trimming
Monroe Street	Fair Haven	2	0.2076276	9.6326314	Tree Trimming
Humphrey Street	Fair Haven	1	0.1040214	9.6134040	Tree Trimming
Division Street	Newhallville	5	0.5201737	9.6121733	Tree Trimming
Portland Street	Quinnipiac	1	0.1041879	9.5980452	Tree Trimming
Division Street	Prospect Hill	3	0.3133297	9.5745788	Tree Trimming
Scranton Street	West River	3	0.3139225	9.5565002	Tree Trimming
Pine Rock Road	Beaver Hills	1	0.1047157	9.5496699	Tree Trimming
Alden Street	East Shore	1	0.1047700	9.5447132	Tree Trimming
Alden Street	East Shore	1	0.1047700	9.5447132	Tree Trimming
Russell Street	Fair Haven Heights	10	1.0493334	9.5298598	Tree Trimming
Hemlock Road	Westville	3	0.3148510	9.5283161	Tree Trimming
Field Street	Amity	1	0.1050174	9.5222342	Tree Trimming
Houston Street	Fair Haven	1	0.1052527	9.5009471	Tree Trimming
Park Street	Hill	1	0.1057916	9.4525432	Tree Trimming
State Street	East Rock	3	0.3186086	9.4159411	Tree Trimming
Ellsworth Avenue	Beaver Hills	4	0.4252091	9.4071365	Tree Trimming
College Street	Downtown	4	0.4274058	9.3587873	Tree Trimming
Poplar Street	Fair Haven	3	0.3208611	9.3498410	Tree Trimming
Elm Street	Downtown	8	0.8568449	9.3365787	Tree Trimming
Earl Street	Amity	1	0.1072484	9.3241460	Tree Trimming
East Grand Avenue	Fair Haven Heights	6	0.6438653	9.3187186	Tree Trimming
Plant Street	Amity	1	0.1075060	9.3018034	Tree Trimming
Myron Street	East Shore	3	0.3229276	9.2900091	Tree Trimming
Yale Avenue	Westville	5	0.5402933	9.2542324	Tree Trimming
Ridge Street	East Rock	1	0.1081251	9.2485468	Tree Trimming
Argonne Street	Edgewood	1	0.1081750	9.2442759	Tree Trimming
East Rock Road	East Rock	3	0.3259498	9.2038717	Tree Trimming
Richmond Avenue	Westville	1	0.1094124	9.1397321	Tree Trimming
Crown Street	Downtown	8	0.8791276	9.0999304	Tree Trimming
Upson Terrace	East Shore	4	0.4403664	9.0833450	Tree Trimming
University Place	Dwight	1	0.1104890	9.0506785	Tree Trimming
Hemingway Street	Fair Haven Heights	4	0.4424296	9.0409864	Tree Trimming
Englewood Drive	Westville	2	0.2216909	9.0215684	Tree Trimming
Cross Street	Quinnipiac	1	0.1111660	8.9955574	Tree Trimming
Page Street	Annex	1	0.1112455	8.9891279	Tree Trimming
Winter Street	Dixwell	1	0.1115701	8.9629777	Tree Trimming
Palmieri Avenue	Quinnipiac	1	0.1117958	8.9448791	Tree Trimming
Elmwood Road	Westville	2	0.2258883	8.8539340	Tree Trimming
Elmwood Road	Westville	2	0.2258883	8.8539340	Tree Trimming
Barclay Street	Hill	2	0.2268349	8.8169841	Tree Trimming
Townsend Avenue	Annex	3	0.3407540	8.8040041	Tree Trimming
Moreland Road	Beaver Hills	3	0.3408103	8.8025518	Tree Trimming
Welton Street	East Rock	1	0.1136363	8.8000023	Tree Trimming
York Street	Hill	1	0.1138096	8.7866085	Tree Trimming
Bank Street	Amity	1	0.1141008	8.7641766	Tree Trimming
Valley Street	Westville	1	0.1141193	8.7627594	Tree Trimming
Valley Street	Westville	1	0.1141193	8.7627594	Tree Trimming
Dorman Street	Newhallville	2	0.2283221	8.7595552	Tree Trimming
Congress Avenue	Hill	11	1.2573469	8.7485798	Tree Trimming
County Street	Dixwell	2	0.2289977	8.7337109	Tree Trimming
Judson Avenue	West River	3	0.3439035	8.7233761	Tree Trimming

street_name	neighborhood	n_issues	street_length	issues_per_mile	request_type
Whalley Avenue	Beaver Hills	4	0.4593522	8.7079161	Tree Trimming
Ruby Street	Beaver Hills	1	0.1155855	8.6516021	Tree Trimming
Beverly Road	Amity	2	0.2312253	8.6495717	Tree Trimming
Sherland Avenue	Fair Haven Heights	1	0.1156844	8.6442065	Tree Trimming
Market Street	Fair Haven	3	0.3474226	8.6350156	Tree Trimming
Brewster Street	Newhallville	2	0.2337633	8.5556613	Tree Trimming
Button Street	Hill	1	0.1170219	8.5454090	Tree Trimming
Ocean View Street	East Shore	1	0.1174109	8.5170949	Tree Trimming
Huntington Avenue	Annex	1	0.1180665	8.4698003	Tree Trimming
Lawrence Street	East Rock	6	0.7099764	8.4509849	Tree Trimming
Sheldon Terrace	Prospect Hill	1	0.1184801	8.4402347	Tree Trimming
High Street	Downtown	3	0.3592231	8.3513565	Tree Trimming
Byron Place	Westville	1	0.1203152	8.3115046	Tree Trimming
Byron Place	Westville	1	0.1203152	8.3115046	Tree Trimming
Hervey Street	East Shore	2	0.2409162	8.3016411	Tree Trimming
Arden Street	East Shore	1	0.1206380	8.2892615	Tree Trimming
Eastern Street	Fair Haven Heights	3	0.3622149	8.2823766	Tree Trimming
Hall Street	East Shore	4	0.4851018	8.2456915	Tree Trimming
Wooster Street	Wooster Square/Mill River	4	0.4859004	8.2321399	Tree Trimming
Rock Street	East Rock	2	0.2431253	8.2262112	Tree Trimming
Fountain Street	Westville	10	1.2172971	8.2149211	Tree Trimming
Girard Avenue	East Shore	3	0.3667646	8.1796325	Tree Trimming
Central Avenue	Westville	4	0.4902698	8.1587732	Tree Trimming
Clarendon Street	Annex	1	0.1227949	8.1436622	Tree Trimming
Redfield Street	Hill	1	0.1229751	8.1317283	Tree Trimming
Lancraft Street	Annex	2	0.2463691	8.1179003	Tree Trimming
Mansfield Street	Prospect Hill	2	0.2473215	8.0866397	Tree Trimming
Ashmun Street	Dixwell	2	0.2479984	8.0645683	Tree Trimming
Elliot Street	Hill	1	0.1242936	8.0454694	Tree Trimming
Canner Street	East Rock	5	0.6225430	8.0315731	Tree Trimming
Frederick Street	Amity	2	0.2507044	7.9775227	Tree Trimming
Cranston Street	Quinnipiac	3	0.3765051	7.9680197	Tree Trimming
Willis Street	Newhallville	2	0.2512949	7.9587767	Tree Trimming
Grove Street	Downtown	5	0.6299576	7.9370422	Tree Trimming
Union Street	Downtown	1	0.1261527	7.9269011	Tree Trimming
Union Street	Downtown	1	0.1261527	7.9269011	Tree Trimming
Davis Street	Amity	1	0.1265928	7.8993427	Tree Trimming
Cart Road	East Shore	1	0.1270066	7.8736083	Tree Trimming
Blatchley Avenue	Fair Haven	3	0.3811083	7.8717787	Tree Trimming
Linden Street	East Rock	4	0.5086579	7.8638322	Tree Trimming
Diamond Street	Beaver Hills	3	0.3817897	7.8577284	Tree Trimming
Chester Street	Annex	2	0.2551335	7.8390331	Tree Trimming
Marvel Road	Westville	1	0.1276762	7.8323129	Tree Trimming
George Street	Dwight	2	0.2555403	7.8265546	Tree Trimming
Carmel Street	Beaver Hills	1	0.1279147	7.8177111	Tree Trimming
Pine Street	Fair Haven	7	0.8963490	7.8094582	Tree Trimming
Vista Terrace	Westville	1	0.1280661	7.8084654	Tree Trimming
Nelson Street	East Shore	1	0.1281936	7.8007019	Tree Trimming
Crescent Street	Beaver Hills	6	0.7721049	7.7709646	Tree Trimming
Newhall Street	Newhallville	2	0.2573993	7.7700287	Tree Trimming
Clifton Street	Fair Haven Heights	6	0.7734665	7.7572853	Tree Trimming
Audubon Street	Downtown	2	0.2578558	7.7562743	Tree Trimming
Audubon Street	Downtown	2	0.2578558	7.7562743	Tree Trimming
Sea Street	Hill	4	0.5185995	7.7130818	Tree Trimming
Truman Street	Hill	2	0.2601054	7.6891898	Tree Trimming
Hard Street	West Rock	1	0.1307072	7.6506898	Tree Trimming
Edgewood Avenue	Westville	7	0.9198778	7.6097061	Tree Trimming
Willard Street	Westville	4	0.5263154	7.6000054	Tree Trimming
Grand Avenue	Wooster Square/Mill River	6	0.7896551	7.5982536	Tree Trimming
Admiral Street	Dixwell	2	0.2637342	7.5833934	Tree Trimming
Shelton Avenue	Newhallville	3	0.3973607	7.5498156	Tree Trimming
Huntington Street	Newhallville	3	0.3980714	7.5363368	Tree Trimming
Woodland Street	Dixwell	1	0.1331103	7.5125685	Tree Trimming
Woodland Street	Dixwell	1	0.1331103	7.5125685	Tree Trimming

street_name	neighborhood	n_issues	street_length	issues_per_mile	request_type
Pond Street	Newhallville	2	0.2664687	7.5055720	Tree Trimming
Elmer Street	East Shore	1	0.1336956	7.4796795	Tree Trimming
York Street	Downtown	3	0.4029923	7.4443117	Tree Trimming
Pearl Street	East Rock	2	0.2708955	7.3829202	Tree Trimming
Starr Street	Prospect Hill	2	0.2714071	7.3690049	Tree Trimming
Alton Street	Fair Haven	1	0.1357114	7.3685766	Tree Trimming
Kohary Drive	Westville	2	0.2739793	7.2998207	Tree Trimming
Adeline Street	Hill	2	0.2741505	7.2952626	Tree Trimming
White Street	Hill	1	0.1377638	7.2588018	Tree Trimming
Whalley Avenue	Westville	4	0.5515371	7.2524583	Tree Trimming
1st Avenue	Fair Haven Heights	1	0.1381223	7.2399590	Tree Trimming
Barnett Street	Westville	1	0.1385054	7.2199347	Tree Trimming
Townsend Terrace	East Shore	3	0.4158746	7.2137126	Tree Trimming
Assumption Street	Quinnipiac	1	0.1386947	7.2100803	Tree Trimming
Blake Street	Westville	1	0.1393396	7.1767083	Tree Trimming
Dixwell Avenue	Dixwell	2	0.2801822	7.1382126	Tree Trimming
Derby Avenue	West River	5	0.7036537	7.1057684	Tree Trimming
Mumford Road	Westville	1	0.1409902	7.0926903	Tree Trimming
Clinton Avenue	Fair Haven	2	0.2820954	7.0897989	Tree Trimming
Woolsey Street	Fair Haven	3	0.4261201	7.0402691	Tree Trimming
Foxon Street	Fair Haven Heights	1	0.1420720	7.0386827	Tree Trimming
Allen Place	Annex	1	0.1425128	7.0169142	Tree Trimming
Hilltop Road	Amity	1	0.1426086	7.0121981	Tree Trimming
Anderson Street	East Rock	1	0.1429500	6.9954519	Tree Trimming
Whittier Road	Westville	2	0.2876263	6.9534680	Tree Trimming
Orange Street	Downtown	4	0.5766699	6.9363776	Tree Trimming
Spring Avenue	Hill	4	0.5782223	6.9177548	Tree Trimming
Washington Avenue	Hill	6	0.8682067	6.9107968	Tree Trimming
Beecher Place	East Shore	1	0.1448896	6.9018056	Tree Trimming
Winthrop Avenue	West River	1	0.1448926	6.9016652	Tree Trimming
Dean Street	East Shore	2	0.2898090	6.9010963	Tree Trimming
Read Street	Newhallville	3	0.4366729	6.8701302	Tree Trimming
Fort Hale Road	East Shore	5	0.7290797	6.8579607	Tree Trimming
Woodward Avenue	East Shore	4	0.5838340	6.8512628	Tree Trimming
Cassius Street	Hill	1	0.1461879	6.8405120	Tree Trimming
Lenox Street	Fair Haven Heights	3	0.4395843	6.8246294	Tree Trimming
Liberty Street	Hill	1	0.1466821	6.8174666	Tree Trimming
Orchard Street	Hill	1	0.1466833	6.8174103	Tree Trimming
Ramsdell Street	Amity	2	0.2945843	6.7892277	Tree Trimming
Hemingway Street	Fair Haven Heights	3	0.4424296	6.7807398	Tree Trimming
Elm Street	Dwight	5	0.7384336	6.7710891	Tree Trimming
Hillside Avenue	Annex	1	0.1500292	6.6653678	Tree Trimming
Townsend Avenue	East Shore	6	0.9019680	6.6521205	Tree Trimming
Dyer Street	Beaver Hills	5	0.7525483	6.6440917	Tree Trimming
Marvelwood Drive	Westville	2	0.3018278	6.6262948	Tree Trimming
Quinnipiac Avenue	Quinnipiac	9	1.3831448	6.5069107	Tree Trimming
Park Street	Downtown	2	0.3078484	6.4967048	Tree Trimming
Munson Street	Newhallville	2	0.3089743	6.4730293	Tree Trimming
Vernon Street	Hill	1	0.1548000	6.4599501	Tree Trimming
Vernon Street	Hill	1	0.1548000	6.4599501	Tree Trimming
Wall Street	Downtown	4	0.6197135	6.4545956	Tree Trimming
Pierpont Street	Fair Haven	2	0.3100685	6.4501881	Tree Trimming
Huntington Street	Prospect Hill	5	0.7780186	6.4265817	Tree Trimming
Hubinger Street	Edgewood	1	0.1560082	6.4099175	Tree Trimming
Norton Parkway	Beaver Hills	6	0.9471054	6.3350921	Tree Trimming
Norton Street	Beaver Hills	1	0.1578577	6.3348179	Tree Trimming
Frances Hunter Drive	Dixwell	1	0.1585803	6.3059544	Tree Trimming
Victory Drive	Amity	1	0.1596160	6.2650344	Tree Trimming
Whalley Avenue	Dwight	4	0.6390170	6.2596148	Tree Trimming
Kingswood Drive	Fair Haven Heights	1	0.1600969	6.2462153	Tree Trimming
Stimson Road	Beaver Hills	1	0.1601223	6.2452275	Tree Trimming
Westwood Road	Westville	3	0.4833635	6.2065097	Tree Trimming
Westwood Road	Westville	3	0.4833635	6.2065097	Tree Trimming
Grand Avenue	Downtown	1	0.1613423	6.1980042	Tree Trimming

street_name	neighborhood	n_issues	street_length	issues_per_mile	request_type
Maple Street	Edgewood	4	0.6464157	6.1879688	Tree Trimming
Cleveland Road	Westville	3	0.4858063	6.1753004	Tree Trimming
Ford Street	Newhallville	1	0.1625887	6.1504904	Tree Trimming
Hemingway Place	Quinnipiac	1	0.1631046	6.1310350	Tree Trimming
Wallace Street	Wooster Square/Mill River	1	0.1633061	6.1234712	Tree Trimming
Douglass Avenue	East Shore	1	0.1639597	6.0990590	Tree Trimming
Lincoln Street	Downtown	1	0.1644848	6.0795878	Tree Trimming
Beacon Avenue	Annex	1	0.1649036	6.0641489	Tree Trimming
Beacon Avenue	Annex	1	0.1649036	6.0641489	Tree Trimming
Bradley Street	Downtown	2	0.3305096	6.0512619	Tree Trimming
Winthrop Avenue	Beaver Hills	2	0.3315126	6.0329537	Tree Trimming
Roydon Road	Beaver Hills	1	0.1686189	5.9305326	Tree Trimming
Chapel Street	Wooster Square/Mill River	6	1.0136879	5.9189817	Tree Trimming
Downing Street	Fair Haven	1	0.1697196	5.8920722	Tree Trimming
Whitney Avenue	Downtown	1	0.1703607	5.8698968	Tree Trimming
Whitney Avenue	Downtown	1	0.1703607	5.8698968	Tree Trimming
Saltonstall Avenue	Fair Haven	4	0.6818528	5.8663686	Tree Trimming
East Pearl Street	Fair Haven	1	0.1705197	5.8644237	Tree Trimming
Edgewood Avenue	Dwight	4	0.6831305	5.8553970	Tree Trimming
English Street	Fair Haven	2	0.3424198	5.8407839	Tree Trimming
Daggett Street	Hill	1	0.1712316	5.8400436	Tree Trimming
Hallock Avenue	Hill	1	0.1719505	5.8156260	Tree Trimming
Burton Street	Westville	1	0.1730150	5.7798468	Tree Trimming
Market Street	Fair Haven	2	0.3474226	5.7566771	Tree Trimming
Florence Avenue	East Shore	1	0.1747578	5.7222037	Tree Trimming
Foote Street	Dixwell	2	0.3498312	5.7170432	Tree Trimming
Glenview Terrace	Amity	2	0.3508537	5.7003813	Tree Trimming
Terrace Street	Annex	1	0.1756267	5.6938952	Tree Trimming
Tuttle Street	East Shore	1	0.1772491	5.6417768	Tree Trimming
Tuttle Street	East Shore	1	0.1772491	5.6417768	Tree Trimming
Parmelee Avenue	West River	2	0.3564732	5.6105193	Tree Trimming
Warren Place	East Rock	1	0.1787128	5.5955687	Tree Trimming
High Street	Downtown	2	0.3592231	5.5675710	Tree Trimming
Foster Street	East Rock	2	0.3627332	5.5136945	Tree Trimming
Cliff Street	Prospect Hill	2	0.3634294	5.5031315	Tree Trimming
Cliff Street	Prospect Hill	2	0.3634294	5.5031315	Tree Trimming
Rosette Street	Hill	3	0.5461249	5.4932488	Tree Trimming
Lyon Street	Wooster Square/Mill River	1	0.1832697	5.4564386	Tree Trimming
Winthrop Avenue	Edgewood	1	0.1845038	5.4199419	Tree Trimming
Quinnipiac Avenue	Fair Haven Heights	3	0.5547728	5.4076194	Tree Trimming
Jewell Street	Beaver Hills	1	0.1851202	5.4018951	Tree Trimming
Foxon Hill Road	Quinnipiac	2	0.3707466	5.3945202	Tree Trimming
West Street	Hill	2	0.3710308	5.3903886	Tree Trimming
Castle Street	Fair Haven	1	0.1871949	5.3420268	Tree Trimming
Sheffield Avenue	Prospect Hill	1	0.1877586	5.3259878	Tree Trimming
4th Street	Hill	1	0.1878715	5.3227859	Tree Trimming
Cranston Street	Quinnipiac	2	0.3765051	5.3120131	Tree Trimming
Winchester Avenue	Newhallville	1	0.1883980	5.3079117	Tree Trimming
Whitney Avenue	East Rock	2	0.3779844	5.2912233	Tree Trimming
Eldert Street	Edgewood	1	0.1894956	5.2771665	Tree Trimming
Stevenson Road	Westville	3	0.5723197	5.2418254	Tree Trimming
Wilmont Road	West Rock	2	0.3841517	5.2062772	Tree Trimming
Prospect Street	Prospect Hill	2	0.3842830	5.2044976	Tree Trimming
Orange Street	Downtown	3	0.5766699	5.2022832	Tree Trimming
Columbus Avenue	Hill	7	1.3543179	5.1686536	Tree Trimming
Whalley Avenue	Edgewood	3	0.5833796	5.1424492	Tree Trimming
Morris Street	Hill	1	0.1949966	5.1282938	Tree Trimming
Olive Street	Downtown	1	0.1956954	5.1099821	Tree Trimming
Exchange Street	Fair Haven	5	0.9840836	5.0808689	Tree Trimming
Bishop Street	East Rock	3	0.5907038	5.0786878	Tree Trimming
Mechanic Street	East Rock	1	0.1973588	5.0669135	Tree Trimming
Rock Creek Road	Amity	2	0.3951398	5.0615001	Tree Trimming
Chapel Street	Edgewood	3	0.5999659	5.0002844	Tree Trimming
Ray Road	Westville	2	0.4009101	4.9886496	Tree Trimming

street_name	neighborhood	n_issues	street_length	issues_per_mile	request_type
Ray Road	Westville	2	0.4009101	4.9886496	Tree Trimming
West Rock Avenue	Westville	2	0.4035379	4.9561640	Tree Trimming
Lloyd Street	Fair Haven	1	0.2019659	4.9513300	Tree Trimming
Forbes Avenue	Annex	7	1.4139329	4.9507300	Tree Trimming
Lighthouse Road	East Shore	3	0.6076743	4.9368549	Tree Trimming
Stuyvesant Avenue	East Shore	2	0.4115464	4.8597192	Tree Trimming
Howard Street	Fair Haven Heights	1	0.2066037	4.8401848	Tree Trimming
Winchester Avenue	Prospect Hill	1	0.2070795	4.8290643	Tree Trimming
Winchester Avenue	Prospect Hill	1	0.2070795	4.8290643	Tree Trimming
Townsend Terrace	East Shore	2	0.4158746	4.8091417	Tree Trimming
Willow Street	East Rock	5	1.0397909	4.8086591	Tree Trimming
Union Avenue	Long Wharf	1	0.2096616	4.7695907	Tree Trimming
Fountain Street	Amity	5	1.0550222	4.7392368	Tree Trimming
Clay Street	Fair Haven	3	0.6344901	4.7282063	Tree Trimming
Alden Avenue	Westville	2	0.4243344	4.7132642	Tree Trimming
Sachem Street	Downtown	2	0.4251019	4.7047546	Tree Trimming
Whalley Avenue	Dwight	3	0.6390170	4.6947111	Tree Trimming
Woodward Avenue	Annex	2	0.4303357	4.6475340	Tree Trimming
Eagle Street	East Rock	1	0.2153659	4.6432616	Tree Trimming
State Street	Downtown	3	0.6486321	4.6251180	Tree Trimming
Edwards Street	East Rock	3	0.6522110	4.5997382	Tree Trimming
Green Hill Terrace	Amity	1	0.2174093	4.5996196	Tree Trimming
Green Hill Terrace	Amity	1	0.2174093	4.5996196	Tree Trimming
Gibbs Street	Newhallville	1	0.2178462	4.5903955	Tree Trimming
Peck Street	Fair Haven	5	1.0892966	4.5901181	Tree Trimming
Church Street	Downtown	2	0.4395389	4.5502233	Tree Trimming
Lenox Street	Fair Haven Heights	2	0.4395843	4.5497529	Tree Trimming
Fairfield Street	Amity	4	0.8798249	4.5463594	Tree Trimming
Mountain Road	Amity	1	0.2216511	4.5115946	Tree Trimming
Whitney Avenue	Prospect Hill	1	0.2216697	4.5112175	Tree Trimming
Whitney Avenue	Prospect Hill	1	0.2216697	4.5112175	Tree Trimming
Raynham Road	East Shore	1	0.2223489	4.4974365	Tree Trimming
George Street	West River	3	0.6727236	4.4594841	Tree Trimming
2nd Street	Hill	1	0.2257039	4.4305845	Tree Trimming
Elmwood Road	Westville	1	0.2258883	4.4269670	Tree Trimming
Warwick Street	Annex	1	0.2263308	4.4183107	Tree Trimming
Barclay Street	Hill	1	0.2268349	4.4084920	Tree Trimming
Edgewood Avenue	Dwight	3	0.6831305	4.3915478	Tree Trimming
Whalley Avenue	Beaver Hills	2	0.4593522	4.3539581	Tree Trimming
Legion Avenue	West River	4	0.9213382	4.3415113	Tree Trimming
William Street	Wooster Square/Mill River	1	0.2332586	4.2870879	Tree Trimming
Brewster Street	Newhallville	1	0.2337633	4.2778307	Tree Trimming
Brewster Street	Newhallville	1	0.2337633	4.2778307	Tree Trimming
Whalley Avenue	Amity	4	0.9397124	4.2566215	Tree Trimming
Highland Street	Prospect Hill	3	0.7115617	4.2160783	Tree Trimming
Prospect Street	Downtown	1	0.2393937	4.1772192	Tree Trimming
Chambers Street	Fair Haven	1	0.2399235	4.1679952	Tree Trimming
Rock Street	East Rock	1	0.2431253	4.1131056	Tree Trimming
Atwater Street	Fair Haven	1	0.2431367	4.1129127	Tree Trimming
Burr Street	East Shore	3	0.7299805	4.1096991	Tree Trimming
Burr Street	East Shore	3	0.7299805	4.1096991	Tree Trimming
Edwards Street	Prospect Hill	1	0.2442891	4.0935102	Tree Trimming
Lancraft Street	Annex	1	0.2463691	4.0589501	Tree Trimming
Westminster Street	Quinnipiac	1	0.2470325	4.0480505	Tree Trimming
Westminster Street	Quinnipiac	1	0.2470325	4.0480505	Tree Trimming
East Rock Road	Prospect Hill	2	0.5000661	3.9994715	Tree Trimming
Chapel Street	Westville	4	1.0007034	3.9971883	Tree Trimming
Chapel Street	Westville	4	1.0007034	3.9971883	Tree Trimming
Frederick Street	Amity	1	0.2507044	3.9887614	Tree Trimming
Quinnipiac Avenue	Annex	1	0.2533323	3.9473853	Tree Trimming
Quinnipiac Avenue	Annex	1	0.2533323	3.9473853	Tree Trimming
Parker Place	East Shore	1	0.2534893	3.9449391	Tree Trimming
Clark Street	East Rock	1	0.2535524	3.9439575	Tree Trimming
Chester Street	Annex	1	0.2551335	3.9195165	Tree Trimming



street_name	neighborhood	n_issues	street_length	issues_per_mile	request_type
George Street	Dwight	1	0.2555403	3.9132773	Tree Trimming
George Street	Dwight	1	0.2555403	3.9132773	Tree Trimming
Harper Avenue	Amity	1	0.2555486	3.9131507	Tree Trimming
Seneca Road	Amity	1	0.2570471	3.8903380	Tree Trimming
Seneca Road	Amity	1	0.2570471	3.8903380	Tree Trimming
Clifton Street	Fair Haven Heights	3	0.7734665	3.8786426	Tree Trimming
Huntington Street	Prospect Hill	3	0.7780186	3.8559490	Tree Trimming
Division Street	Newhallville	2	0.5201737	3.8448693	Tree Trimming
Truman Street	Hill	1	0.2601054	3.8445949	Tree Trimming
Cove Street	East Shore	2	0.5240122	3.8167048	Tree Trimming
Glen Haven Road	Quinnipiac	2	0.5271026	3.7943280	Tree Trimming
Humphrey Street	East Rock	2	0.5382259	3.7159120	Tree Trimming
Cooper Place	Westville	1	0.2697198	3.7075509	Tree Trimming
Yale Avenue	Westville	2	0.5402933	3.7016929	Tree Trimming
Summit Street	Fair Haven Heights	1	0.2704750	3.6972000	Tree Trimming
Fowler Street	Amity	1	0.2711998	3.6873179	Tree Trimming
Fowler Street	Amity	1	0.2711998	3.6873179	Tree Trimming
Grand Avenue	Fair Haven	5	1.3560422	3.6872009	Tree Trimming
Pope Street	East Shore	1	0.2720676	3.6755567	Tree Trimming
South Water Street	Hill	1	0.2730207	3.6627262	Tree Trimming
South Water Street	Hill	1	0.2730207	3.6627262	Tree Trimming
Kohary Drive	Westville	1	0.2739793	3.6499103	Tree Trimming
Dixwell Avenue	Newhallville	1	0.2788937	3.5855960	Tree Trimming
Ferry Street	Fair Haven	2	0.5579110	3.5848009	Tree Trimming
East Ramsdell Street	Amity	1	0.2837564	3.5241492	Tree Trimming
Westerleigh Road	Amity	1	0.2838442	3.5230600	Tree Trimming
Westerleigh Road	Amity	1	0.2838442	3.5230600	Tree Trimming
Ley Street	East Shore	1	0.2839210	3.5221067	Tree Trimming
Ley Street	East Shore	1	0.2839210	3.5221067	Tree Trimming
Webster Street	Dixwell	2	0.5700412	3.5085184	Tree Trimming
Woodbridge Avenue	Westville	1	0.2858210	3.4986929	Tree Trimming
Sylvan Avenue	Hill	2	0.5747179	3.4799680	Tree Trimming
Hazel Street	Newhallville	2	0.5753380	3.4762175	Tree Trimming
Farnham Avenue	West Rock	1	0.2881945	3.4698790	Tree Trimming
Woodward Avenue	East Shore	2	0.5838340	3.4256314	Tree Trimming
Knollwood Drive	Westville	1	0.2937009	3.4048246	Tree Trimming
Judwin Avenue	Westville	2	0.5927162	3.3742959	Tree Trimming
Saint John Street	Wooster Square/Mill River	1	0.2985548	3.3494691	Tree Trimming
Glen Road	Beaver Hills	2	0.5973037	3.3483804	Tree Trimming
Essex Street	Fair Haven Heights	1	0.2987891	3.3468424	Tree Trimming
Essex Street	Fair Haven Heights	1	0.2987891	3.3468424	Tree Trimming
Ashland Place	Annex	1	0.3010779	3.3213996	Tree Trimming
Marvelwood Drive	Westville	1	0.3018278	3.3131474	Tree Trimming
Orchard Street	Dixwell	1	0.3026640	3.3039933	Tree Trimming
Orchard Street	Dixwell	1	0.3026640	3.3039933	Tree Trimming
Edgewood Avenue	Westville	3	0.9198778	3.2613026	Tree Trimming
Roger White Drive	Beaver Hills	1	0.3109555	3.2158947	Tree Trimming
Canner Street	East Rock	2	0.6225430	3.2126292	Tree Trimming
Temple Street	Downtown	2	0.6225582	3.2125510	Tree Trimming
Division Street	Prospect Hill	1	0.3133297	3.1915263	Tree Trimming
Irvington Street	Annex	1	0.3137160	3.1875959	Tree Trimming
Hemlock Road	Westville	1	0.3148510	3.1761054	Tree Trimming
Fitch Street	Beaver Hills	2	0.6306368	3.1713974	Tree Trimming
State Street	East Rock	1	0.3186086	3.1386470	Tree Trimming
Henry Street	Dixwell	2	0.6402459	3.1237997	Tree Trimming
Poplar Street	Fair Haven	1	0.3208611	3.1166137	Tree Trimming
Avon Street	East Rock	1	0.3236677	3.0895883	Tree Trimming
Sherman Avenue	Newhallville	1	0.3258840	3.0685766	Tree Trimming
Carlisle Street	Hill	1	0.3322039	3.0101992	Tree Trimming
Kendall Street	Annex	1	0.3344871	2.9896516	Tree Trimming
Sherman Avenue	Dixwell	1	0.3360421	2.9758180	Tree Trimming
Townsend Avenue	Annex	1	0.3407540	2.9346680	Tree Trimming
Moreland Road	Beaver Hills	1	0.3408103	2.9341839	Tree Trimming
Saltonstall Avenue	Fair Haven	2	0.6818528	2.9331843	Tree Trimming

street_name	neighborhood	n_issues	street_length	issues_per_mile	request_type
Peat Meadow Road	Annex	1	0.3410343	2.9322566	Tree Trimming
Mitchell Drive	East Rock	1	0.3423740	2.9207828	Tree Trimming
Mitchell Drive	East Rock	1	0.3423740	2.9207828	Tree Trimming
Mitchell Drive	East Rock	1	0.3423740	2.9207828	Tree Trimming
English Street	Fair Haven	1	0.3424198	2.9203920	Tree Trimming
Bailey Street	Fair Haven	1	0.3439334	2.9075393	Tree Trimming
Willow Street	East Rock	3	1.0397909	2.8851955	Tree Trimming
Court Street	Downtown	1	0.3482619	2.8714022	Tree Trimming
Nicoll Street	East Rock	1	0.3493867	2.8621585	Tree Trimming
Glenview Terrace	Amity	1	0.3508537	2.8501906	Tree Trimming
State Street	Wooster Square/Mill River	1	0.3524380	2.8373787	Tree Trimming
Highland Street	Prospect Hill	2	0.7115617	2.8107188	Tree Trimming
Goffe Street	Dixwell	2	0.7134917	2.8031161	Tree Trimming
High Street	Downtown	1	0.3592231	2.7837855	Tree Trimming
High Street	Downtown	1	0.3592231	2.7837855	Tree Trimming
Osborn Avenue	Beaver Hills	1	0.3592668	2.7834469	Tree Trimming
Cedar Street	Hill	1	0.3605580	2.7734790	Tree Trimming
Bristol Street	Dixwell	1	0.3610569	2.7696463	Tree Trimming
Kenny Drive	Quinnipiac	1	0.3701722	2.7014453	Tree Trimming
Meadow View Road	East Shore	1	0.3738438	2.6749141	Tree Trimming
Dyer Street	Beaver Hills	2	0.7525483	2.6576367	Tree Trimming
Orange Street	East Rock	2	0.7671879	2.6069233	Tree Trimming
Burwell Street	Annex	1	0.3840501	2.6038271	Tree Trimming
Burwell Street	Annex	1	0.3840501	2.6038271	Tree Trimming
Prospect Street	Prospect Hill	1	0.3842830	2.6022488	Tree Trimming
Chatham Street	Fair Haven	2	0.7696219	2.5986786	Tree Trimming
Crescent Street	Beaver Hills	2	0.7721049	2.5903215	Tree Trimming
Water Street	Downtown	1	0.3868025	2.5852984	Tree Trimming
Grand Avenue	Wooster Square/Mill River	2	0.7896551	2.5327512	Tree Trimming
Rock Creek Road	Amity	1	0.3951398	2.5307501	Tree Trimming
Edgewood Avenue	Edgewood	4	1.5831569	2.5265974	Tree Trimming
Edgewood Avenue	Edgewood	4	1.5831569	2.5265974	Tree Trimming
Huntington Street	Newhallville	1	0.3980714	2.5121123	Tree Trimming
Huntington Street	Newhallville	1	0.3980714	2.5121123	Tree Trimming
Middletown Avenue	Fair Haven	1	0.4019779	2.4876990	Tree Trimming
York Street	Downtown	1	0.4029923	2.4814372	Tree Trimming
Frank Street	Hill	1	0.4057516	2.4645622	Tree Trimming
Stuyvesant Avenue	East Shore	1	0.4115464	2.4298596	Tree Trimming
Front Street	Fair Haven	2	0.8335743	2.3993062	Tree Trimming
Forest Road	Westville	1	0.4252357	2.3516370	Tree Trimming
Woolsey Street	Fair Haven	1	0.4261201	2.3467564	Tree Trimming
Woolsey Street	Fair Haven	1	0.4261201	2.3467564	Tree Trimming
Elm Street	Downtown	2	0.8568449	2.3341447	Tree Trimming
Starr Street	Newhallville	1	0.4301960	2.3245218	Tree Trimming
Starr Street	Newhallville	1	0.4301960	2.3245218	Tree Trimming
Read Street	Newhallville	1	0.4366729	2.2900434	Tree Trimming
Church Street	Downtown	1	0.4395389	2.2751117	Tree Trimming
Church Street	Downtown	1	0.4395389	2.2751117	Tree Trimming
Crown Street	Downtown	2	0.8791276	2.2749826	Tree Trimming
Crown Street	Downtown	2	0.8791276	2.2749826	Tree Trimming
Upson Terrace	East Shore	1	0.4403664	2.2708363	Tree Trimming
Springside Avenue	West Rock	1	0.4417680	2.2636315	Tree Trimming
Hemingway Street	Fair Haven Heights	1	0.4424296	2.2602466	Tree Trimming
Canner Street	Prospect Hill	1	0.4435559	2.2545071	Tree Trimming
Canner Street	Prospect Hill	1	0.4435559	2.2545071	Tree Trimming
Chapel Street	Fair Haven	2	0.8931023	2.2393852	Tree Trimming
Grand Avenue	Fair Haven	3	1.3560422	2.2123205	Tree Trimming
Curtis Drive	Westville	1	0.4545375	2.2000385	Tree Trimming
Bassett Street	Newhallville	2	0.9234430	2.1658078	Tree Trimming
Gilbert Avenue	West River	1	0.4632152	2.1588239	Tree Trimming
Gilbert Avenue	West River	1	0.4632152	2.1588239	Tree Trimming
Whalley Avenue	Amity	2	0.9397124	2.1283108	Tree Trimming
Cleveland Road	Westville	1	0.4858063	2.0584335	Tree Trimming
Wooster Street	Wooster Square/Mill River	1	0.4859004	2.0580350	Tree Trimming

street_name	neighborhood	n_issues	street_length	issues_per_mile	request_type
Oliver Road	Westville	1	0.4975069	2.0100225	Tree Trimming
Livingston Street	East Rock	1	0.5061122	1.9758464	Tree Trimming
Chapel Street	Wooster Square/Mill River	2	1.0136879	1.9729939	Tree Trimming
Linden Street	East Rock	1	0.5086579	1.9659581	Tree Trimming
Cove Street	East Shore	1	0.5240122	1.9083524	Tree Trimming
Russell Street	Fair Haven Heights	2	1.0493334	1.9059720	Tree Trimming
Grafton Street	Fair Haven	1	0.5334183	1.8747013	Tree Trimming
Chapel Street	Downtown	2	1.0692090	1.8705417	Tree Trimming
Trumbull Street	Downtown	1	0.5370371	1.8620687	Tree Trimming
Trumbull Street	Downtown	1	0.5370371	1.8620687	Tree Trimming
Thompson Street	Newhallville	1	0.5397572	1.8526847	Tree Trimming
Thompson Street	Newhallville	1	0.5397572	1.8526847	Tree Trimming
Rosette Street	Hill	1	0.5461249	1.8310829	Tree Trimming
Whalley Avenue	Westville	1	0.5515371	1.8131146	Tree Trimming
Tower Parkway	Downtown	1	0.5594571	1.7874470	Tree Trimming
Middletown Avenue	Quinnipiac	3	1.6784178	1.7873977	Tree Trimming
Brewery Street	Long Wharf	1	0.5629973	1.7762075	Tree Trimming
Weybosset Street	Quinnipiac	1	0.5705584	1.7526690	Tree Trimming
Weybosset Street	Quinnipiac	1	0.5705584	1.7526690	Tree Trimming
Sylvan Avenue	Hill	1	0.5747179	1.7399840	Tree Trimming
Woodward Avenue	East Shore	1	0.5838340	1.7128157	Tree Trimming
Munson Street	Dixwell	1	0.5891622	1.6973255	Tree Trimming
Glen Road	Beaver Hills	1	0.5973037	1.6741902	Tree Trimming
Lexington Avenue	Fair Haven Heights	1	0.5997140	1.6674616	Tree Trimming
Chapel Street	Edgewood	1	0.5999659	1.6667615	Tree Trimming
Lighthouse Road	East Shore	1	0.6076743	1.6456183	Tree Trimming
Lighthouse Road	East Shore	1	0.6076743	1.6456183	Tree Trimming
Wall Street	Downtown	1	0.6197135	1.6136489	Tree Trimming
Wall Street	Downtown	1	0.6197135	1.6136489	Tree Trimming
Temple Street	Downtown	1	0.6225582	1.6062755	Tree Trimming
Congress Avenue	Hill	2	1.2573469	1.5906509	Tree Trimming
Grove Street	Downtown	1	0.6299576	1.5874084	Tree Trimming
Fitch Street	Beaver Hills	1	0.6306368	1.5856987	Tree Trimming
Clay Street	Fair Haven	1	0.6344901	1.5760688	Tree Trimming
Henry Street	Dixwell	1	0.6402459	1.5618998	Tree Trimming
Maple Street	Edgewood	1	0.6464157	1.5469922	Tree Trimming
River Street	Fair Haven	1	0.6485869	1.5418134	Tree Trimming
State Street	Downtown	1	0.6486321	1.5417060	Tree Trimming
Lamberton Street	Hill	1	0.6740861	1.4834900	Tree Trimming
Lamberton Street	Hill	1	0.6740861	1.4834900	Tree Trimming
Wolcott Street	Fair Haven	1	0.6762547	1.4787329	Tree Trimming
Columbus Avenue	Hill	2	1.3543179	1.4767582	Tree Trimming
Wintergreen Avenue	West Rock	2	1.3965765	1.4320734	Tree Trimming
Derby Avenue	West River	1	0.7036537	1.4211537	Tree Trimming
South Frontage Road	Hill	1	0.7092947	1.4098511	Tree Trimming
West Elm Street	Westville	1	0.7095281	1.4093875	Tree Trimming
West Elm Street	Westville	1	0.7095281	1.4093875	Tree Trimming
Conrad Drive	Westville	1	0.7235530	1.3820688	Tree Trimming
Conrad Drive	Westville	1	0.7235530	1.3820688	Tree Trimming
Elm Street	Dwight	1	0.7384336	1.3542178	Tree Trimming
Howard Avenue	Hill	1	0.7518806	1.3299985	Tree Trimming
Howard Avenue	Hill	1	0.7518806	1.3299985	Tree Trimming
Dyer Street	Beaver Hills	1	0.7525483	1.3288183	Tree Trimming
Crescent Street	Beaver Hills	1	0.7721049	1.2951608	Tree Trimming
Clifton Street	Fair Haven Heights	1	0.7734665	1.2928809	Tree Trimming
Grand Avenue	Wooster Square/Mill River	1	0.7896551	1.2663756	Tree Trimming
Elm Street	Edgewood	1	0.8212605	1.2176405	Tree Trimming
Front Street	Fair Haven	1	0.8335743	1.1996531	Tree Trimming
George Street	Downtown	1	0.8539665	1.1710062	Tree Trimming
Crown Street	Downtown	1	0.8791276	1.1374913	Tree Trimming
Fairfield Street	Amity	1	0.8798249	1.1365898	Tree Trimming
Pine Street	Fair Haven	1	0.8963490	1.1156369	Tree Trimming
Pine Street	Fair Haven	1	0.8963490	1.1156369	Tree Trimming
Whalley Avenue	Amity	1	0.9397124	1.0641554	Tree Trimming

street_name	neighborhood	n_issues	street_length	issues_per_mile	request_type
Exchange Street	Fair Haven	1	0.9840836	1.0161738	Tree Trimming
Chapel Street	Wooster Square/Mill River	1	1.0136879	0.9864970	Tree Trimming
Fountain Street	Amity	1	1.0550222	0.9478474	Tree Trimming
Peck Street	Fair Haven	1	1.0892966	0.9180236	Tree Trimming
Peck Street	Fair Haven	1	1.0892966	0.9180236	Tree Trimming
Long Wharf Drive	Long Wharf	1	1.2041590	0.8304551	Tree Trimming
Quinnipiac Avenue	Quinnipiac	1	1.3831448	0.7229901	Tree Trimming
Alden Avenue	East Shore	1	NA	NA	Tree Trimming
Alden Street	Westville	2	NA	NA	Tree Trimming
Ashland Place	Downtown	1	NA	NA	Tree Trimming
Bassett Street	Downtown	7	NA	NA	Tree Trimming
Bassett Street	Downtown	2	NA	NA	Tree Trimming
Bristol Place	Dixwell	1	NA	NA	Tree Trimming
Carmel Street	Annex	1	NA	NA	Tree Trimming
College Street	Westville	1	NA	NA	Tree Trimming
Colonial Place	Downtown	1	NA	NA	Tree Trimming
Colony Road	Downtown	1	NA	NA	Tree Trimming
Colony Road	Edgewood	1	NA	NA	Tree Trimming
Congress Avenue	Downtown	1	NA	NA	Tree Trimming
County Street	Downtown	9	NA	NA	Tree Trimming
Crescent Street	Newhallville	1	NA	NA	Tree Trimming
Crescent Street	Newhallville	2	NA	NA	Tree Trimming
East Grand Avenue	Downtown	1	NA	NA	Tree Trimming
East Grand Avenue	Wooster Square/Mill River	2	NA	NA	Tree Trimming
Edwards Street		1	NA	NA	Tree Trimming
Elm Street	Beaver Hills	1	NA	NA	Tree Trimming
Emerson Street	Long Wharf	1	NA	NA	Tree Trimming
Englewood Drive	Downtown	1	NA	NA	Tree Trimming
Farnham Avenue	Downtown	1	NA	NA	Tree Trimming
Ferry Street	Edgewood	1	NA	NA	Tree Trimming
Ferry Street	Fair Haven Heights	1	NA	NA	Tree Trimming
Fitch Street		1	NA	NA	Tree Trimming
Fountain Street	Downtown	1	NA	NA	Tree Trimming
Fountain Terrace	Downtown	1	NA	NA	Tree Trimming
Goffe Street	Beaver Hills	1	NA	NA	Tree Trimming
Hazel Street	Prospect Hill	1	NA	NA	Tree Trimming
Hemlock Road	Hill	1	NA	NA	Tree Trimming
Howard Avenue	Long Wharf	3	NA	NA	Tree Trimming
Howard Avenue	Long Wharf	5	NA	NA	Tree Trimming
Judwin Avenue	Edgewood	1	NA	NA	Tree Trimming
Livingston Street	Downtown	1	NA	NA	Tree Trimming
Main Street	Annex	5	NA	NA	Tree Trimming
Main Street	Annex	4	NA	NA	Tree Trimming
Main Street	Annex	2	NA	NA	Tree Trimming
Marvel Road	Hill	1	NA	NA	Tree Trimming
Marvel Road	West River	1	NA	NA	Tree Trimming
Massachusetts Avenue	Annex	1	NA	NA	Tree Trimming
Mechanic Street	Downtown	1	NA	NA	Tree Trimming
Morris Street	East Shore	1	NA	NA	Tree Trimming
Munson Street		2	NA	NA	Tree Trimming
Norton Parkway	Downtown	11	NA	NA	Tree Trimming
Norton Parkway	Edgewood	1	NA	NA	Tree Trimming
Norton Parkway	West River	2	NA	NA	Tree Trimming
Norton Parkway	West River	1	NA	NA	Tree Trimming
Ocean View Street	Downtown	1	NA	NA	Tree Trimming
Osborn Avenue	Hill	1	NA	NA	Tree Trimming
Osborn Street	Beaver Hills	3	NA	NA	Tree Trimming
Saint Ronan Street	East Rock	1	NA	NA	Tree Trimming
Saint Ronan Street	Hill	1	NA	NA	Tree Trimming
Sea Street	Long Wharf	1	NA	NA	Tree Trimming
Sea Street	Long Wharf	2	NA	NA	Tree Trimming
Sea Street	Long Wharf	1	NA	NA	Tree Trimming
Sherman Avenue	Beaver Hills	2	NA	NA	Tree Trimming
Sherman Avenue	Downtown	1	NA	NA	Tree Trimming

street_name	neighborhood	n_issues	street_length	issues_per_mile	request_type
Sherman Avenue	Edgewood	2	NA	NA	Tree Trimming
Sherman Avenue	Edgewood	4	NA	NA	Tree Trimming
Shoreham Road	Downtown	1	NA	NA	Tree Trimming
Spring Street	East Rock	1	NA	NA	Tree Trimming
Stanley Street	Hill	1	NA	NA	Tree Trimming
State Street		2	NA	NA	Tree Trimming
Stevenson Road	Hill	1	NA	NA	Tree Trimming
Stevenson Road	Wooster Square/Mill River	1	NA	NA	Tree Trimming
Stewart Street	Downtown	1	NA	NA	Tree Trimming
West Elm Street	Downtown	3	NA	NA	Tree Trimming
West Elm Street	Dwight	1	NA	NA	Tree Trimming
West Ivy Street	Annex	1	NA	NA	Tree Trimming
West Ivy Street	Downtown	1	NA	NA	Tree Trimming
West Ivy Street	Hill	1	NA	NA	Tree Trimming
West Park Avenue	Downtown	1	NA	NA	Tree Trimming
West Park Avenue	Hill	1	NA	NA	Tree Trimming
West Rock Avenue	Downtown	1	NA	NA	Tree Trimming
West Rock Avenue	Fair Haven	1	NA	NA	Tree Trimming
Whalley Avenue		1	NA	NA	Tree Trimming
Whalley Avenue	Dixwell	2	NA	NA	Tree Trimming
Whalley Avenue	Dixwell	5	NA	NA	Tree Trimming
Whalley Avenue	Dixwell	3	NA	NA	Tree Trimming
Whittlesey Avenue	Long Wharf	1	NA	NA	Tree Trimming
Willis Street	Downtown	24	NA	NA	Tree Trimming
Willow Street	Beaver Hills	1	NA	NA	Tree Trimming
Winthrop Avenue	Downtown	16	NA	NA	Tree Trimming
Woodward Avenue	Hill	1	NA	NA	Tree Trimming
Yale Avenue	Edgewood	1	NA	NA	Tree Trimming